# Kern Water Bank Authority Habitat Conservation Plan/ Natural Community Conservation Plan 2019 Compliance Report and 2020 Management Plan



May, 2020



### Contents

Executive Summary	
1.0 Introduction	
2.0 Minor Amendment to the KWB HCP/NCCP	7
3.0 Summary of 2019 Activities	9
3.1 Water Banking Operations and Maintenance Activities	9
2.2 Construction Activities	9
2.3 Security	9
2.4 Third Party Activities	
4.0 Take, Mitigation Measures, and Avoidance and Minimization	
5.0 Adaptive Management, Monitoring Programs and Studies	
5.1 Adaptive Management and Vegetation Monitoring	
5.1.1 Livestock Grazing	
5.1.2 Mowing	
5.1.3 Burning	
5.1.4 Herbicide Use	
5.1.5 Observation Monitoring Site Program	
5.2 Ornithological Studies	
5.2.1 Water Bird Surveys	
5.2.2 Upland and Raptor Surveys	
5.3 Sensitive Species Monitoring	
5.5 Miscellaneous Studies	
6.0 Conservation Bank Report	
7.0 Management Plan	
7.1 Water Bank Operations and Construction	

7.2 Vegetation Management	
7.3 Hunting Programs	
8.0 Viability Fund Status and Financial Report	
9.0 Certification	
10.0 Contact Information and Distribution List	

# Figures

Figure 1.	Kern Water Bank location	4
Figure 2.	Areas grazed by cattle in 20191	4
Figure 3.	Areas mowed in 20191	5
Figure 4.	Areas sprayed in 20191	6
Figure 5.	Conservation bank easements	2
Figure 6.	Rainfall in the 2019 – 2020 winter season	4

# Tables

Table 1.	Habitat Disturbance Summary in Acres1	0
Table 2.	Report Distribution List	9

# Appendices

Appendix A – Minor Amendment to the HCP/NCCP
Appendix B - Exhibit H to Implementation Agreement - Minimization of Impacts Requirements
Appendix C – Vegetation Monitoring Program Observation Monitoring Sites and Livestock Grazing Summary for the Kern Water Bank
Appendix D – Waterbird, Raptor and Upland Bird Survey Report: October 2011 – May 2020
Appendix E – Annual Wildlife Monitoring Report for the Kern Water Bank
Appendix F – Audubon Survey Report
Appendix G – Conservation Easement Legal Description and Preliminary Title Report
Appendix H – 2019 Conservation Bank Transactions
Appendix I – Draft Conservation Easement
Appendix J – Financial Statements

#### **Executive Summary**

The Kern Water Bank (KWB) occupies approximately 20,600<sup>1</sup> acres in the southern San Joaquin Valley. It is operated under a Habitat Conservation Plan/Natural Community Conservation Plan (HCP/NCCP) which prescribes reporting and planning requirements, adaptive management methodologies, and avoidance and mitigation measures.

The KWB is well located to provide significant benefits to wildlife in the southern San Joaquin Valley. The water banking activities of the Kern Water Bank have re-established a thriving intermittent wetland habitat along the Pacific Flyway that is ideal for water birds, and the areas outside of the recharge basins provide excellent upland habitat for raptors, other migratory birds, terrestrial wildlife, and rare and endangered plants. Ornithological studies completed during the fall and winter of 2011, throughout 2017, and in 2019 indicate 89 different species of water birds were present with populations reaching 35,000 individuals. The studies conclude that: "Overall, in terms of bird abundance, species diversity, acreage, location and habitat diversity, [the KWB] is one of the most important freshwater wetlands in California, especially when compared to other privately managed wetlands." A study of the ecology of the recharge basins in 2017 indicates they provide a productive, healthy environment for aquatic wildlife.

Upland habitat has also been re-established on lands once farmed using the adaptive management methods prescribed in the HCP/NCCP. These lands support many special-status species, including Tipton kangaroo rats, burrowing owls, tricolored blackbirds, and San Joaquin woolly threads. The careful implementation of adaptive management techniques has significantly improved upland habitat value – follow-up ornithological studies indicate that even when basins are dry, the KWB is an important area of upland habitat in terms of bird abundance, species diversity (130 species have been identified), and habitat diversity. Overall, the KWB has become a very important wildlife resource of regional significance.

<sup>&</sup>lt;sup>1</sup> This includes approximately 655 acres in the Cheng and Nikkel parcels added to the property with a minor amendment to the KWB HCP/NCCP (see section 2.0).

This report documents water banking activities in 2019, provides a management plan for 2020, summarizes Conservation Bank transactions, and describes other HCP/NCCP compliance measures.



#### **1.0 Introduction**

The Kern Water Bank (KWB) occupies approximately 20,600<sup>2</sup> acres in the southern San Joaquin Valley of California (Figure 1). The Water Bank is operated by the Kern Water Bank Authority (KWBA) under a Habitat Conservation Plan/Natural Community Conservation Plan (HCP/NCCP) executed on October 2, 1997. The HCP/NCCP provides for the overall management of Water Bank lands with the stated purpose of "accomplish[ing] both water conservation and environmental objectives. The primary water conservation objective is the storage of water in the aquifer during times of surplus for recovery during times of shortage. The primary environmental objective is to set aside large areas of the KWB for threatened, endangered, and sensitive species and to implement a program to protect and enhance the habitat." The keystone of the HCP/NCCP is balanced achievement of both goals, and issuance of "incidental take permits" by USFWS and "management authorizations" by CDFW applied to specific activities and use of the KWB.

Since the implementation of the HCP/NCCP, KWBA has complied with its' preservation, construction and operational, monitoring, adaptive management, and reporting requirements. The Implementation Agreement (IA) requires the submittal of an Annual Report of the previous year's activities and a Management Plan describing the coming year's activities. Specifically, the Annual Report is to provide the following information:<sup>3</sup>

- Summary of all activities that have taken place on the Kern Water Bank in the previous year, including construction, operation and maintenance of water recharge and water extraction facilities;
- Summary of all Take that has occurred within the previous year, including Take of Covered Species and Covered Habitat;
- 3) Summary of all mitigation measures implemented in the previous year;
- 4) Results of completed studies;
- 5) Status of ongoing activities;

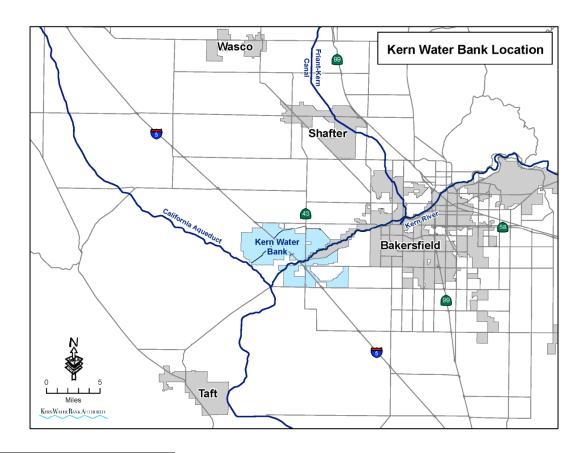
<sup>&</sup>lt;sup>2</sup> This includes approximately 655 acres in the Cheng and Nikkel parcels added to the property with a minor amendment to the KWB HCP/NCCP (see section 2.0).

<sup>&</sup>lt;sup>3</sup> Implementation Agreement, Section 3.3.4.

- 6) Results from the implementation of monitoring programs;
- 7) Results from the implementation of avoidance and minimization measures;
- 8) Report regarding the status of the Viability Fund;
- 9) Copy of KWBA's annual financial report; and
- 10) Certification by KWBA officer that the information in the report is "true, accurate and complete."

The Management Plan is to describe the operational activities contemplated for the KWB during the next year, including construction, maintenance and repair of the infrastructure, and a description of the adaptive management activities to be carried out.<sup>4</sup>

In addition to the reporting requirement in the IA, the Conservation Bank Agreement (CBA) requires the submittal of an annual report detailing Conservation Bank transactions.



<sup>&</sup>lt;sup>4</sup> Implementation Agreement, Section 3.3.5.

Figure 1. Kern Water Bank location.

This report is intended to meet the reporting requirements of the IA and CBA. It consists of eight sections:

- Section 1 is this introduction, which reviews the objectives of the HCP/NCCP and describes the basis for the report;
- Section 2 discusses a Minor Amendment to the HCP/NCCP;
- Section 3 includes a summary of activities completed in the 2019 reporting year (May 1, 2019 April 30, 2020) and the status of ongoing activities;
- Section 4 provides a summary of take, a summary of mitigation measures implemented during the reporting year, and the results of avoidance and minimization measures;
- Section 5 discusses adaptive management and the results of monitoring programs and completed studies;
- Section 6 is the Conservation Bank Report for the calendar year 2019;
- Section 7 is the Management Plan;
- Section 8 discusses the Viability Fund and the annual financial report for the calendar year 2019; and
- Section 9 is the certification regarding the accuracy of the report.





#### 2.0 Minor Amendment to the KWB HCP/NCCP

A minor amendment to the HCP/NCCP was fully executed on October 1, 2019. The amendment provided for the inclusion of additional property into the Permit Area (the Cheng and Nikkel parcels, approximately 655 acres), an increase in the Recharge Basin area, a modification of the Threatened/Endangered Species Viability Fund, and the construction of a bike path by the County of Kern on a portion of KWB lands. A copy of the amendment is included in Appendix A.



Pie-billed Grebe (*Podilymbus podiceps*)



Golden Eagle (Aquila chrysaetos) and Osprey (Pandion haliaetus)



#### 3.0 Summary of 2019 Activities

Water bank operations in 2019 were focused on recharge activities throughout the year. Construction included building recharge basins as provided for in the Minor Amendment, replacing and rehabilitating wells, replacing failing recharge basin control structures, and graveling existing roads. Routine maintenance activities included clearing brush from fence lines and facilities. These activities are discussed below.

#### 3.1 Water Banking Operations and Maintenance Activities

Recharge operations continued throughout 2019 as a result of wet conditions in the winter of 2018/2019. During that time approximately 338,000 AF of water was stored. Maintenance activities focused on supporting recharge operations and initiating recovery operations in early 2020. In anticipation of recovery operations, well enclosures were cleared of vegetation. These activities were conducted on existing facilities and none resulted in new habitat disturbance.

#### 3.2 Construction Activities

Construction activities in 2019 and early 2020 included:

- Replacement of three wells (30S/25E-21G1, 30S/25E-15C1 and 30S/25E 9J1);
- Rehabilitating two wells (30S/25E-17M01 & 13J01);
- Recharge basin construction;
- Replacing recharge-basin control structures; and
- Graveling existing roads.

The replacement wells resulted in 0.9 acres of permanent disturbance and 2.3 acres of temporary disturbance. Approximately 179 acres of recharge basins were constructed. The other listed activities were all conducted on existing facilities on previously disturbed lands. A summary of all project disturbance is shown on Table 1. The 0.25 acres of temporary disturbance discussed in the 2018 report have reverted to habitat.

#### 3.3 Security

Security patrols are conducted daily on KWB lands. The purpose of the patrols is to protect the property from trespassers, poachers, and thieves. Security issues included illegal dumping, trespassing, and illegal hunting. The illegal hunters were identified, and the incident was reported to CDFW for possible enforcement actions.

#### 3.4 Third Party Activities

Recharge Basins

Third party activities that occurred on the property in 2019 included:

- Ongoing oil recovery activities Grayson Service, Inc., Crimson Resource Management Corporation, Target Drilling, and California Resources Corporation;
- Pipeline maintenance activities by SoCalGas; and
- Minor pole-line maintenance activities conducted by PG&E.

One of the oil wells operated by Grayson Services, Inc. leaked crude oil in January 2020. KWBA staff reported the release to CDFW and USFWS and a CalOES report was filed (#20-0288). The leak and subsequent clean-up were inspected by CDFW-OSPR personnel, and a no further clean-up required report was issued. KWBA is not aware of any take associated with these activities.

Table 1. Habitat Disturbance Summary in Acres.

Actual Disturbance as of 12/31/19 5,837 Actual Disturbance as of 12/31/19 40
Actual Disturbance as of 12/31/19
as of 12/31/19
as of 12/31/19
40
40
195
0
23
257
Current Disturbance as of 12/31/19
0
2.3
0
•
-

<sup>1</sup> Updated to includes the basins provided for in the minor amendment. Does not include emergency basins in the farming area.

#### 4.0 Take, Mitigation Measures, and Avoidance and Minimization

The replacement wells resulted in 0.9 acres of permanent disturbance and 2.3 acres of temporary disturbance, and 179 acres of recharge basins were constructed, all in the Compatible Habitat Sector. No take of covered species occurred because of these activities. The amount of total project disturbance is listed in Table 1. The temporary disturbance areas are expected to revert to habitat in the near future. The permanent disturbance recorded for the replaced wells may also revert to habitat.

Mitigation measures for the minimization of impacts are prescribed in the IA<sup>5</sup>. They include: the use of a biological monitor, specific construction practices, practices for ongoing activities, notification requirements regarding listed animals, and special requirements for actions which might threaten fully protected species. All of the requirements are provided in Appendix B for reference.

The specific measures implemented in 2019 (and more fully described in Appendix B) for the activities described in Section 2.0 included:

- Use of a biological monitor prior to construction and maintenance activities that would disturb habitat;
- Oversight of construction and maintenance activities by KWBA personnel;
- Delineation of disturbance areas prior and during construction;
- Construction site review to ensure that no animals including kit foxes are trapped in pipes, culverts, or other like structures;
- Employee orientation in which endangered species concerns were explained;
- Equipment storage in non-habitat areas;
- Limiting traffic to existing roads and speeds of no more than 25 mph;
- Proper disposal of food-related trash and scraps;
- Prohibiting dogs (except for hunting) from the property; and
- Use of herbicides only in accordance with the Vegetation Management Plan.

<sup>&</sup>lt;sup>5</sup> Implementation Agreement, Exhibit H, Minimization of Impacts Requirements.



#### 5.0 Adaptive Management, Monitoring Programs and Studies

The HCP/NCCP's Vegetation Management Plan (VMP) describes vegetation management and restoration practices for the long-term adaptive habitat management and enhancement of Kern Water Bank lands. The priorities of the adaptive management program are protection of sensitive habitat areas and control of exotic pest plants; the primary tools of the program are livestock grazing, mowing, and burning.

Section IV.B.1. of the HCP/NCCP requires rare plant surveys and monitoring of San Joaquin kit fox and Tipton kangaroo rat populations. The plant surveys are to be conducted at least every other year; the population monitoring is to be conducted annually. KWBA has also developed additional surveys and monitoring not required or described in the HCP/NCCP which includes an ongoing ornithological study and the development of an observation monitoring grid. These topics are discussed in more detail below.

#### 5.1 Adaptive Management and Vegetation Monitoring

The primary tools available under the VMP, livestock grazing, mowing, and prescribed burning, are used to varying degrees in response to ever-changing conditions on KWB lands. Herbicide use for exotic pest plant control is also provided for in the VMP. South Valley Biology (SVB) oversees much of the adaptive management measures undertaken throughout the year on the KWB and also documents conditions at the Observation Monitoring Sites (see report in Appendix C).

#### 5.1.1 Livestock Grazing

The primary goal of the grazing program is to minimize tumbleweeds and manage excessive growth. Tumbleweeds are an exotic pest which crowd out native species and create significant maintenance problems after windstorms. Cattle will graze on young palatable plants and in some cases trample older plants helping to minimize this problem.

Excessive growth of other plants can exacerbate mosquito problems and diminish habitat value for some species. Mosquitos prefer to breed in vegetation choked portions of basins rather than in open water. Heavy vegetation can also make it difficult to reach areas for abatement purposes. Grazing helps to minimize vegetation in basin bottoms before recharge events and along basin margins during recharge events, thereby diminishing areas favorable to mosquito breeding and providing access for abatement.

Heavy vegetation can also diminish habitat value for many species. Long-term studies of carefully managed grazing programs have indicated reducing herbaceous cover to about 500 lbs per acre Residual Dry Matter (RDM) is beneficial to many native vertebrate species. This RDM value has been an informal goal of the grazing program on the KWB.

Precipitation in the winter of 2019-2020 approached average conditions, and over 17,700 acres were grazed at some time. Cattle numbers by area and month are shown with the graphs on Figure 2. The 2019 grazing program is discussed in detail in Appendix C.

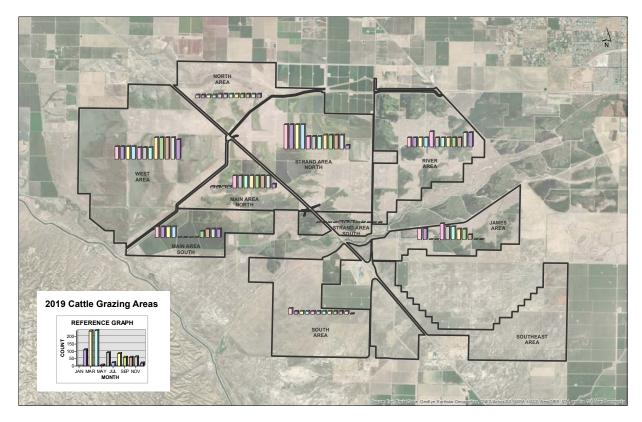


Figure 2. Areas grazed by cattle in 2019.

#### 5.1.2 Mowing

Mowing was conducted primarily along existing roads and canals to manage plant encroachment and in areas covered by tumbleweed drifts or in basin bottoms choked with stands of dead cattails (Figure 3). The drifts of dead tumbleweeds prevent the germination of desirable native plants and can create significant maintenance issues when they blow into canals. The dead cattails can provide breeding sites for mosquitoes when basins are filled. Canal mowing was only used sparingly so that plant cover remained in place during nesting seasons and so that cover was available for animals using the canals as a water source. Approximately 1,080 acres, exclusive of areas along roads, were mowed in 2019.

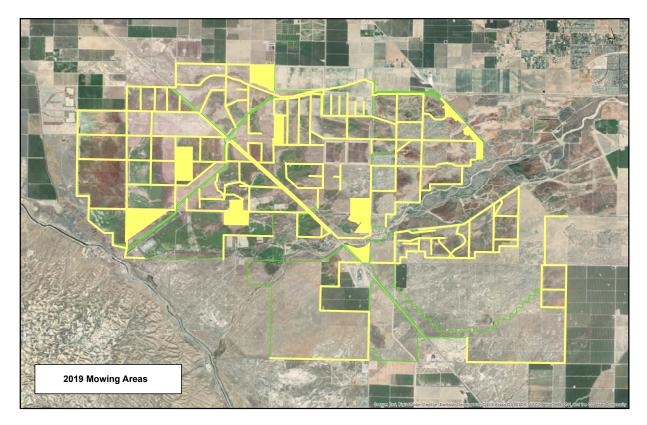


Figure 3. Areas mowed in 2019.

#### 5.1.3 Burning

No burning was conducted in 2019.

#### 5.1.4 Herbicide Use

Herbicides (Diuron and Round-Up) were used to control weeds at well sites, along roads and fences, and at water control structures (Figure 4).

#### 5.1.5 Observation Monitoring Site Program

In 1999, KWBA conceived of and developed an observation monitoring program. This is a voluntary program not required by the HCP/NCCP. Eight sites, referred to as Observation Monitoring Sites (OMS) and representing different aspects of KWB habitat (e.g., canal, ditch, basin, uplands, conservation bank), were selected for surveys and the development of photographic records. Quarterly, staff and/or consultants have observed each site and collected data on weather conditions, general vegetation conditions, and any other pertinent information. Also, photographs were taken looking north, east, south, and west, to be compared with prior and future images to identify changes. KWBA will continue the quarterly OMS program, building a photographic record and informational database, which will help provide insight for adaptive management of different sectors of the KWB. The OMS report is provided in Appendix C.

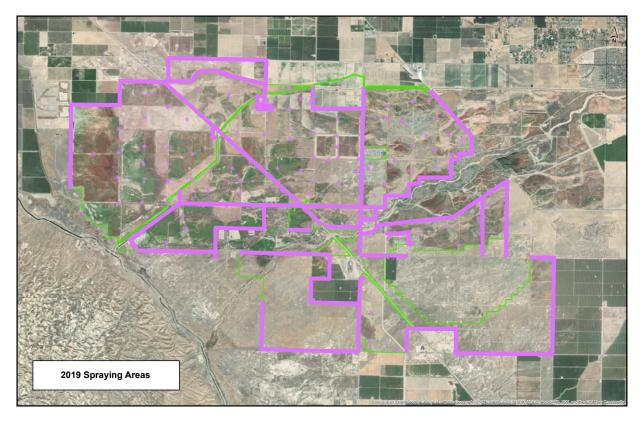


Figure 4. Areas sprayed in 2019.

#### 5.2 Ornithological Studies

The Kern Water Bank Authority has commissioned ornithological surveys since 2011 to help document the benefits KWB lands provide to the region. This is another voluntary program not required by the HCP/NCCP. Surveys conducted during the wet winter and spring of 2011-2012 2016-2017, and 2018-2019 have documented substantial benefits to water birds provided by KWB recharge programs. These surveys also document significant benefits to upland birds and raptors in both wet and dry years. All told, these surveys have identified 219 species of birds on KWB lands.

#### 5.2.1 Water Bird Surveys

Prior to the development of Kern County's water infrastructure, much of the area was intermittently flooded by the Kern River and other minor streams. This flooding supported extensive wetlands, marshes, and Kern and Buena Vista Lakes, all along the Pacific Flyway. Numerous canals and Isabella Dam were constructed during the 20<sup>th</sup> century to capture and regulate waters for beneficial uses. However, this redirection also resulted in a reduction in wetland and marsh habitats by as much as 90%.<sup>6</sup> The development of the Kern Water Bank (and other banking projects in Kern County) has re-established thousands of acres of intermittent wetlands in the region and provide much-needed habitat for migrating water birds.

Sterling Wildlife Biology has been contracted to complete bird surveys since October 2011 (see report in Appendix D). During that period, there have been three significant recharge events: December 2010 through January 2012, January 2017 through February 2018, and January 2019 through January 2020. Overall water bird numbers reached 35,000 for the 2011/2012 event, nearly 34,000 in December 2017, and nearly 12,000 water birds in the spring of 2019. Seventy-nine water bird species have been identified during these surveys, 10 of which are special-status species.

After the 2011/2012 survey, Sterling concluded that: "Overall, in terms of bird abundance,

<sup>&</sup>lt;sup>6</sup> Hundley, Norris, Jr., The Great Thirst, Californians and Water, A History, University of California Press, Berkley, CA.

species diversity, acreage, location and habitat diversity, [the KWB] is one of the most important freshwater wetlands in California, especially when compared to other privately managed wetlands." For the 2017/2018 survey, he concluded that: "The watering of many recharge ponds from January 2017 to January 2018 had created exceptional conditions for most water birds. Forster's terns, Clark's and western grebes and several duck species had re-established breeding populations. A large white-faced ibis breeding colony of several hundred pairs also formed in M1 for spring 2017. Although peak population levels for some groups did not reach those of 2011-2012, there was still a sizeable population for all groups of water birds including some that exceeded the 2011-12 population peaks. As fish populations grew into late 2017, fish-eating birds, including herons, egrets, terns, gulls, grebes, double-crested cormorant and American white pelican numbers increased dramatically to take advantage of their fish prey. Ducks and American coots also boosted their populations in response to the increased aquatic vegetation and invertebrate prey. As ponds were drying in late winter and spring 2018, much mudflat was exposed creating ideal conditions for shorebird habitat. Shorebird numbers peaked at close to 8,000 by early spring." Sterling's full report is located in Appendix D.

#### 5.2.2 Upland and Raptor Surveys

Further ornithological studies were initiated in August 2012 to document bird use of the project area absent recharge activities during the winter, spring migration and the start of the breeding seasons. Upland bird surveys were conducted on 9 fixed transects, whereas raptor surveys were conducted by driving most water bank roads. A detailed report through May 2020 is provided in Appendix D. The results of the surveys can be summarized as follows:

- One hundred and thirty species of birds were identified during the upland surveys;
- Upland species richness did not vary significantly through time, but populations did;
- A comprehensive survey for raptors and loggerhead shrikes (Lanius ludovicianus) on the entire project area indicated the presence of high numbers of raptors including red-tailed hawks (Buteo jamaicensis) and loggerhead shrikes;
- Raptor and loggerhead shrike numbers declined significantly during drought conditions and increase dramatically during wet years;
- The surveys documented 16 species of raptors including: American kestrels, bald eagles, Cooper's hawks, ferruginous hawks, golden eagles, merlins, northern harriers, osprey,

peregrine falcons, prairie falcons, red-shouldered hawks, red-tailed hawks, sharp-shinned hawks, Swainson's hawks, turkey vultures, and white-tailed kites;

• Twenty-five special-status bird species (not including the 10 waterbird species) have been identified during the raptor and upland bird surveys since the project began.

Several rare birds have also been identified during the surveys including: a black-throated sparrow, a clay-colored sparrow, eight Brewer's sparrows which were wintering, sage thrashers, a chesnut-collared longspur, an eastern phoebe, Cassin's kingbirds, a purple martin, Lucy's and Virginia's warblers, a little stint, a glossy sided ibis, a glaucous gull, a sandhill crane, and a neotropic cormorant.

Sterling states that: "The Kern Water Bank has exceptional habitats for birds and many rare birds will likely be found and documented in the future dependent upon survey efforts... The bird use of property managed by the Kern Water Bank Authority is clearly very high in accordance to the large acreages of upland habitats. Overall, in terms of bird abundance, species diversity, acreage, location and habitat diversity, it is an important area of upland habitat, especially when compared to surrounding agricultural lands."

#### **5.3 Sensitive Species Monitoring**

As discussed above, the HCP/NCCP requires rare plant surveys and the monitoring of San Joaquin kit fox and Tipton kangaroo rat populations. South Valley Biology Consulting LLC (SVB) was contracted to conduct these activities in 2019 (see report in Appendix E). Some key points from their report are presented below.

SVB utilized four methods to complete sensitive species monitoring:

- Nighttime spotlighting surveys to determine San Joaquin kit fox populations;
- Infrared motion camera stations to further determine San Joaquin kit fox populations;
- Small mammal trapping to determine Tipton kangaroo rat populations; and
- Site surveys for special-status plant species.

Two San Joaquin kit fox were identified during the spotlighting surveys. Other mammals that

were identified during the surveys included: coyotes, a bobcat, an American badger, striped skunks, desert cottontails, black-tailed jackrabbits, and kangaroo rats. Raptors included barn owls, great-horned owls, a burrowing owl, American kestrel and a prairie falcon. Species identified with the infrared cameras included San Joaquin kit fox, black-tailed jackrabbit, desert cottontail, and striped skunk.

Small mammal trapping was conducted on two grids. One grid is located north of the Kern River in Sensitive Habitat (the "Strand" grid) and the other is located south of the Kern River in the Conservation Bank Area (the "Southeast" grid). Six Tipton kangaroo rats were captured at the Southeast grid – a decrease from the previous two years. No Tipton kangaroo rats were captured at the Strand grid. Other animals captured included Heermann's kangaroo rats, San Joaquin pocket mice and deer mice.

Special-status plants identified on the KWB in 2019 included San Joaquin woolly threads (federally endangered), Kern mallow, and recurved larkspur. Precipitation in 2019 was high resulting in vigorous growth of all species.

The SVB report provides a detailed discussion of factors that may have contributed to the changes seen in the populations of both wildlife and plants (Appendix E).

#### **5.4 Miscellaneous Studies**

Local members of the Audubon Society conducted a bird survey on May 15, 2019. Fifty-eight species were identified (Appendix F).

#### 6.0 Conservation Bank Report

The Kern Water Bank Authority Conservation Bank was established concurrently with the HCP/NCCP by the Conservation Bank Agreement (CBA). The CBA provides for 3,267 Conservation Credits (Credits) representing one-acre each. These Credits are provided by the KWBA as mitigation for impacts to Covered Species in the Permit Area as authorized by USFWS and CDFW. The Agreement requires that KWBA file an Annual Report to the CDFW Agencies each year documenting:

- The number of Credits available, sold, used, eliminated, and suspended, both cumulatively and in the preceding year;
- The name and address of each party purchasing Credits and the number of Credits that were sold, optioned, or transferred in the preceding year;
- A map showing the portion of the KWB Conservation Bank for which KWBA has delivered a Conservation Easement to the Department, and the portion of the KWB Conservation Bank unencumbered by a Conservation Easement; and
- Copies of the annual reports submitted by the Included Parties.

Annual conservation credit transactions as required by the agreement are summarized in Table 2. In 2017, the KWBA provided 118 conservation credits for six projects; to date 1,467 of the 3,267 credits have been sold. These transactions provided \$44,250 (\$375 per credit) to the Endowment Fund held by CDFW.<sup>7</sup>

Figure 5 shows the portions of the Conservation Bank encumbered by Conservation Easements and the proposed Conservation Easement for 2019 transactions. Preliminary title reports for the proposed parcels are included in Appendix G. Pertinent correspondence related to Conservation Bank transactions, including the names and addresses of parties purchasing credits, is provided in Appendix H. A draft conservation easement is provided in Appendix I.

<sup>&</sup>lt;sup>7</sup> Conservation Bank Agreement, Section 6.

Credit			Number of
Certificate	Recipient	Project	Credits
2019-01*		Bakersfield State Route 99	
(rescinded)	Caltrans	Rehabilitation Project	9
2019-02	Caltrans	State Route 119/43/Enos Lane	5
2019-03	Caltrans	State Route 190 Lairds Rehab Project	21
2019-04	Caltrans	Tulare to Goshen 6 Lane Project on SR 99	80
2019-05	Valley Resources	Shideler Oil Exploratory Drilling Project	2
2019-06	Torrance Logistics Company LLC	M55 Integrity Repairs Project	1
		Total	118

Table 2. Conservation Bank Transaction Summary.

\*The credits for this project were transferred to State Route 46 Conv/Exwy Widening Project in 2020.

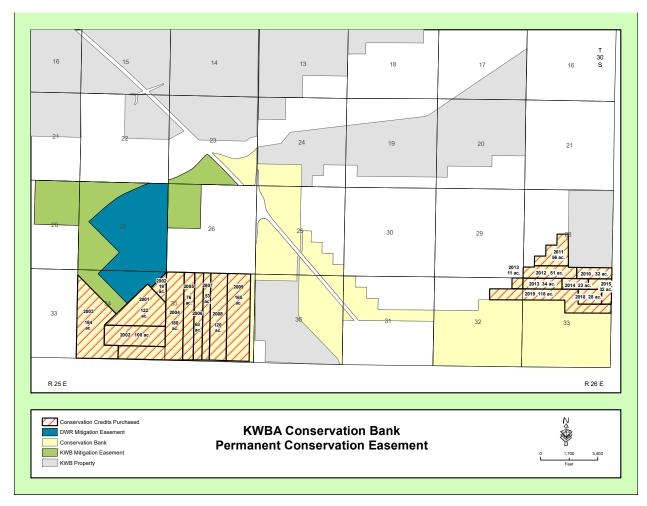


Figure 5. Proposed Conservation Bank Easements.

#### 7.0 Management Plan

The Management Plan is to describe the operational activities contemplated for the Kern Water Bank during the next year, including construction, maintenance and repair of the infrastructure, and a description of the adaptive management activities to be carried out.<sup>8</sup>

#### 7.1 Water Bank Operations and Construction

Precipitation levels in the 2019/2020 season have been low and recovery operations are underway. These operations began January 28, 2020, and an estimated 32,400 acre-feet have been recovered through April 30. It is expected that recovery operations will continue through July. These recovery operations entail routine canal maintenance and well repairs as needed. These activities are conducted on existing facilities, and no new habitat disturbance occurred or is contemplated.

In addition to the activities associated with recovery operations, the following construction activities will continue:

- Recharge basin construction and associated lift pumps;
- Construction of pumping facilities on the Kern Water Bank Canal; and
- Replacement of recharge basin control structures and road crossings.

In all cases, the appropriate Minimization of Impacts Requirements described in detail in Appendix B will be carried out.

#### 7.2 Vegetation Management

KWBA expects to continue to graze portions of the KWB lands again in 2020 in response to precipitation in the winter of 2019-2020 (Figure 6). Mowing, burning (when permissible), and herbicide applications will also be used where appropriate.

#### 7.3 Hunting Programs

Very limited bird-hunting programs may be undertaken on KWB land.

<sup>&</sup>lt;sup>8</sup> Implementation Agreement, Section 3.3.5.

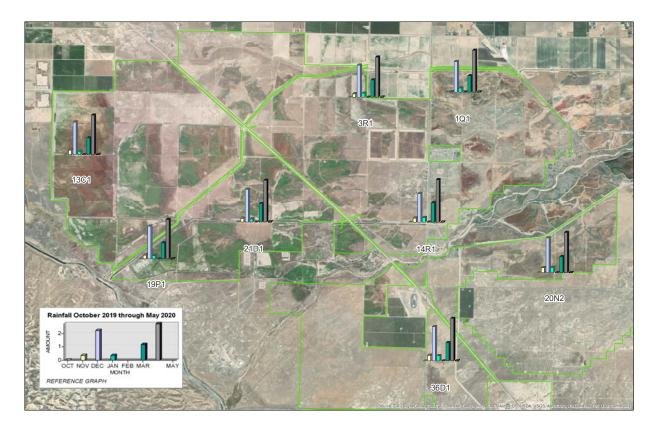



Figure 6. Rainfall for the 2019-2020 winter season.

#### 8.0 Viability Fund Status and Financial Report

The KWBA Minor Amendment to the HCP/NCCP provided that the KWBA will provide funds to the Resource Agencies up to a total commitment of \$75,000. No funds have been provided through December 31, 2019.

A copy of the "Kern Water Bank Authority Financial Statements - December 31, 2019 and 2018" is included in Appendix J. The independent accounting firms of Barbich Hooper, King, Dill & Hoffman and Brown Armstrong Accountancy Corporation prepared the financial statements and auditor's report, respectively. Total assets on December 31, 2019 were \$71,460,894, current liabilities were \$5,139,160, and long-term liabilities (debt) were \$10,721,000.





#### 9.0 Certification

Under penalty of law, I certify that, to the best of my knowledge, after appropriate inquiries of all relevant persons involved in the preparation of this report, the information submitted is true, accurate and complete.


Kern Water Bank Authority

By:

William D. Phillimore, Chairman, Board of Directors

Date: June 19, 2020







### **10.0 Contact Information and Distribution List**

The contact person for the KWBA is:

Jonathan Parker Kern Water Bank Authority 1620 Mill Rock Way, Suite 500 Bakersfield, CA 93311 661-398-4900

Binder	Download	Name	Address
		Patricia Cole	USFWS
1	1	San Joaquin Branch Chief	2800 Cottage Way #W2605
		•	Sacramento CA 95825
		Julie Vance	CDFW
0	1	Regional Manager	1234 East Shaw Avenue
			Fresno, CA 93710
		Craig Bailey	CDFW
1	1		1234 East Shaw Avenue
			Fresno, CA 93710
		Dave Hacker	CDFW
0	1		3196 S. Higuera St. Ste. A
			San Luis Obispo, CA 93401
		Justin Sloan	USFWS
0	1		1130 E. Shaw Ave, Suite 206
			Fresno, CA 93710
		Steve Torigiani	Young Wooldridge
0	1		1800 - 30 <sup>th</sup> Street, 4 <sup>th</sup> Floor
			Bakersfield, CA 93301
		Robert Thornton	Nossaman, Guthner, Knox, Elliott
0	1		Lakeshore Towers #1800
			18101 Van Karman Avenue
			Irvine, CA 92623-9772
0	1	Steve Jackson	Dudley Ridge Water District
0	1	David Beard	KCWA Improvement District 4
0	1	Jason Gianquinto	Semitropic Water Storage District
0	1	Dennis Atkinson	Tejon-Castac Water District
0	1	William Phillimore	Westside Mutual Water Co.
0	1	Kimberly Brown	Westside Mutual Water Co.
0	1	Rob Yraceburu	Westside Mutual Water Co.
0	1	Sheridan Nicholas	Wheeler-Ridge Maricopa Water Storage District
		Jim Jones	South Valley Biology
1	1		6510 Montagna Drive
			Bakersfield, CA 93306

This page intentionally left blank.

# Appendix A

# Minor Amendment to the KWB HCP/NCCP



This page intentionally left blank.



August 6, 2019

Charlton H. Bonham, Director California Department of Fish and Wildlife 1416 Ninth Street, 12<sup>th</sup> Floor Sacramento, CA 95814

RECEIVED OCT 1 4 2019

Jennifer Norris, Ph.D Field Supervisor U.S. Fish and Wildlife Service 2800 Cottage Way, W2605 Sacramento, CA 95825

# Re: Minor Amendment Number 3 to Kern Water Bank Habitat Conservation Plan/Natural Community Conservation Plan

Dear Director Bonham and Field Supervisor Norris:

This letter agreement ("Letter Agreement") evidences an agreement by and among the California Department of Fish and Wildlife ("Department"), United States Fish and Wildlife Service ("Service"), and the Kern Water Bank Authority ("Authority") (collectively referred to as the "Parties") to adopt a minor amendment ("Minor Amendment No. 3") to the above-referenced Habitat Conservation Plan/Natural Communities Conservation Plan dated October 2, 1997 ("KWB HCP/NCCP") as described below.

# RECITALS

A. Effective July 16, 2019, the Department and the Authority agree that the January 17, 2002, ("Minor Amendment No. 2, 2002 Amendment") regarding 1) the Grant, aka Cheng Property and 2) the Powers Property referenced as the "Exchange Property" was never fully executed because it was not signed by the Service.

B. Effective June 23, 2004, the Department and the Service both approved and signed an amendment ("Minor Amendment No. 3, 2004 Amendment") to the KWB HCP/NCCP to increase the KWB Master Permit credit area according to the Revised Map 3 showing all of Kings County and a greater extent of the valley floor in both Tulare and Kern Counties.

C. Effective July 16, 2019, all Parties agree that Amendment 3 signed and executed by all Parties in 2004 to expand the Master Permit credit area is now effectively Amendment 2, 2002.

D. Effective July 16, 2019, all Parties agree that the Amendment signed by the Service in 2018, but not by the Department, was also never fully executed, making this Amendment 3, 2019.

E. Effective July 16, 2019, all Parties agree that the Authority entered into a California Wildlife Conservation Board Grant Agreement for Acquisition of Fee Interest, dated September

7, 2001, ("Grant Agreement") (attached hereto as Exhibit A) with the California Wildlife Conservation Board ("WCB") in which the Authority has acquired fee interest of approximately 495 acres of land in Kern County, California ("Grant Property") (legal description attached hereto as Exhibit B) for the purpose of wildlife habitat preservation, restoration and management, wildlife-oriented education and research, and for compatible public uses, all as may be consistent with wildlife habitat preservation. Up to five "withdrawal wells" and specified infrastructure may be installed on up to a limit of ten acres, however Recharge Basins are precluded on this property as it would be incompatible with wildlife habitat preservation for the species it is best suited, in this case upland sensitive and listed species.

F. The Authority has not reached the 481-acre limit on permanent disturbance for Facilities which the 635-acre Kern Water Bank Authority Mitigation Parcel ("KWBA Mitigation Parcel") was conveyed to compensate in the Grant of Conservation Easement - KWBA Mitigation Parcel, executed October 2, 1997 by KWBA and the California Department of Fish and Wildlife ("Department"), and agreed to by the Service ("Mitigation Parcel Grant"), attached hereto as Exhibit C, and with which the Authority desires to mitigate for limited water well construction.

G. The KWB HCP/NCCP Implementation Agreement states under Section 6.2 that Minor Amendments include, but are not limited to, the following:

(a) An increase in the size of the Recharge Basins and Other Water Banking Facilities Sector, so long as (1) the related diminution in acreage is taken from the Compatible Habitat Sector, Sensitive Habitat Sector, Farming Sector and/or Conservation Bank Land Sector; and (2) the increase in size does not exceed, in the aggregate with all previous increases, fifteen percent (15%) of the original size of the Recharge Basins and Other Water Banking Facilities Sector. A diminution of the Conservation Bank Land Sector shall require an amendment to the Conservation Bank Agreement to reflect the reduced number of Conservation Credits (as such term is defined in the Conservation Bank Agreement) available for use or sale by KWBA. Areas on which a Conservation Easement has been recorded pursuant to the Conservation Bank Agreement may not be reduced in size as a result of a Minor Amendment.

H. The KWB HCP/NCCP Implementation Agreement Section 6.2 on page 64 also authorizes the parties to approve "any proposed amendment which all Parties agree is a Minor Amendment". Therefore, provided <u>all</u> Parties, have determined and agree that Minor Amendment No. 3 described in this Agreement qualifies as a minor amendment as shown by signing this document, then it may be executed as a Minor Agreement under the Implementation Agreement.

I. The Authority acquired approximately 160 acres directly east of the Grant Property known as the "Nikkel Property". Because the northern 140 acres were used for agricultural lands, this area is suitable for Recharge Basins. Both Properties are shown on Exhibit D.

J. The Parties desire to amend the KWB HCP/NCCP mapping including Map 2, showing the boundaries of the Project Permit Area (Exhibit E) and Map 4, showing the land uses within the KWB (Exhibit F) to include the Grant Property and the Nikkel Property.

K. The County of Kern proposes to extend the Kern River Parkway Bike Path across a portion of Kern Water Bank lands including Conservation Bank lands and the KWB Mitigation Easement, but not across lands under Conservation Easement for already allocated Conservation Bank credits, shown on Exhibit G.

L. The Parties desire to amend the KWB HCP/NCCP to:

(1) include the Grant Property and the Nikkel Property in the Permit Area increasing the area from 19,900 acres to 20,555 acres;

(2) authorize the incidental take of Covered Species as a result of Permitted Uses in accordance with the applicable provisions of the HCP/NCCP, and this Minor Amendment No. 3;

(3) designate 495 acres of the Grant Property as Compatible Habitat;

(4) designate 140 acres of the Nikkel Property as Recharge Basin, and designate 20 acres of the Nikkel Property as Compatible Habitat;

(5) increase the cumulative total acreage of Recharge Basin within the boundaries of the Permit Area, as expanded by this Minor Amendment No. 3, from 5,900 acres to 6,925 acres (consisting of an addition of 885 acres within the original boundaries of the Permit Area plus 140 acres within the Nikkel Property);

(6) modify the Threatened/Endangered Species Viability Fund;

(7) authorize the take of Covered Species incidental to the construction, operation, maintenance and use of the Kern River Bikeway Path on KWB lands as described in this Letter Agreement.

NOW, THEREFORE, the Parties hereby agree as follows:

1. The KWB HCP/NCCP is hereby amended as follows:

(a) Section II.D ("CONSTRUCTION OF FACILITIES") of the KWB HCP is hereby amended to add at the end thereof the following:

"Activities Within Wildlife Conservation Board Grant Property. KWBA may install and maintain up to 5 " withdrawal wells" on the property ("Grant Property") that is the subject of the Wildlife Conservation Board Grant Agreement dated September 7, 2001, between KWBA and the Wildlife Conservation Board, including any necessary pipelines, roadways and electrical connections to operate within the water bank system as designed by KWBA. Wells shall be designed and installed to minimize the disruption of existing habitat and under no circumstances shall the areas permanently disturbed for construction of wells, roads, pipelines and other improvements on the Grant Property exceed ten (10) acres. Recharge Basins shall be prohibited on this Property."

(b) All references in the HCP/NCCP to the total acreage of Compatible Habitat shall be changed from 5,592 acres to 5,222 acres with the addition of 495 acres from the Grant Property and 20 acres from the Nikkel Property and the reduction of 885 acres for

the added recharge within the original boundaries of the Permit Area. All references in the HCP/NCCP to acreage of Recharge Basins shall be changed from 5,900 acres to 6,925 acres.

(c) Map 2 of the KWB HCP/NCCP, showing the boundaries of the Project Permit Area and Map 4, showing the land uses within the KWB, are hereby amended to incorporate the Grant Property and the Nikkel Property. All references in the KWB HCP/NCCP to the Permit Area in the KWB HCP/NCCP are revised to include the Grant Property and the Nikkel Property. All references in the KWB HCP/NCCP to the total acreage in the Permit Area shall be changed from 19,900 acres to 20,555 acres. Map 2 of the KWB HCP/NCCP, is replaced with "Map 2 Permit Area Revised" attached hereto as Exhibit E.

(d) Map 4 of the KWB/NCCP, is replaced with "Map 4 – Land Use Plan Revised" attached hereto as Exhibit F.

(e) The incidental take authorizations provided pursuant to the KWB HCP/NCCP shall be deemed to include (i) the authority to conduct the Permitted Activities described in this Minor Amendment No. 3 subject to the applicable restrictions in the HCP/NCCP as amended by this Minor Amendment No. 3, and (ii) the construction, maintenance, operation and use of the Kern River Bikeway Path on KWB land shown on Exhibit G.

(f) The first paragraph of Section V.C.3 of the HCP/NCCP is amended to read as follows:

### "3. Threatened/Endangered Species Viability Fund

The fund will be funded over time in the sum of \$75,000. The KWBA will provide funds to the Resource Agencies up to a total commitment of \$75,000. The KWBA will send periodic statements for this fund to the Resource Agencies."

(g) The first bullet point in the first paragraph of Section V.E.1.a. of the HCP/NCCP is amended to read as follows:

"An increase in the size of the Recharge Basins and Other Water Banking Facilities Sector, so long as (1) the related diminution in acreage is taken from the Compatible Habitat Sector, Sensitive Habitat Sector, Farming Sector or Conservation Bank Land Sector; and (2) the increase in size does not exceed, in the aggregate with all previous increases, 15% of the original 6,381acre size of the Recharge Basins and Other Water Banking Facilities Sector.

A reduction in the size of the Recharge Basins and Other Water Banking Facilities Sector, so long as (1) the related increase is added to the Compatible Habitat Sector, Sensitive Habitat Sector

or Conservation Bank Land Sector; and (2) the decrease in size does not exceed, in the aggregate with all previous decreases, 15% of the original 6,381-acre size of the Recharge Basins and Other Water Banking Facilities Sector."

2. All terms of the KWB HCP/NCCP as amended, and all exhibits thereto, not expressly amended by this Letter Agreement shall remain in full force and effect.

3. Minor Amendment No. 3 to the KWB HCP/NCCP described herein shall take effect upon the execution of this Letter Agreement by all the Parties.

4. Unless otherwise specified herein, all capitalized terms in this Letter Agreement shall have the same meaning as provided in the KWB HCP/NCCP. This Letter Agreement may be executed in counterparts.

If the foregoing is acceptable to you, please execute this Letter Agreement in the space indicated below and return a copy to the undersigned.

Very truly yours, William D. Phillimore, Chairman

CALIFORNIA DEPARTMENT OF FISH AND WILDLIFE By:

Date: <u>9/5/19</u>

Charlton H. Bonham, Director

UNITED STATES FISH AND WILDLIFE SERVICE

Jennifer Norris, Field Supervisor By:

Date: 10/1/19

cc:

Robert Thornton Nossaman LLP Lakeshore Towers, Suite 1800 18101 Van Karman Avenue Irvine, CA 92623-9772

# List of Exhibits

- Exhibit A: California Wildlife Conservation Board Grant Agreement for Acquisition of Fee Interest dated September 7, 2001.
- Exhibit B: 495 Acre ("Grant Property") Legal Description
- Exhibit C: Grant of Kern Water Bank Conservation Easement-KWBA Mitigation Parcel dated October 2, 1997.

9

- Exhibit D: Map showing the Grant Property and the Nikkel Property
- Exhibit E: Map 2 Revised
- Exhibit F: Map 4 Revised
- Exhibit G: Map of Kern River Bikeway Path on KWB land



# CALIFORNIA WILDLIFE CONSERVATION BOARD GRANT AGREEMENT FOR ACQUISITION OF FEE INTEREST

# Grantee's Full, Legal Name: KERN WATER BANK AUTHORITY

Grantee's Address: P. O. Box 80607 Bakersfield, California 93380-0067

Project Name: Kern Valley Floor Habitat Conservation Plan (VFHCP)

Grant Agreement Number: WC-1049WG

### Notices to be delivered to:

For Grantee:	Project Manager Kern Water Bank Authority P. O. Box 80607 Bakersfield, California 93380-0607
For Grantor	Executive Director Wildlife Conservation Board 1807 13th Street, Suite 103 Sacramento, CA 95814-7117
With courtesy copy to	Director Department of Fish and Game 1416 Ninth Street Sacramento, CA 95814

Pursuant to Chapter 4, Division 2 (commencing with Section 1300) of the California Fish and Game Code, the Wildlife Conservation Board ("Grantor") hereby grants to KERN WATER BANK AUTHORITY (KWB) ("Grantee"), the sum of SIX HUNDRED AND FIVE \* THOUSAND Dollars (\$605,000.00) ("Grant Funds"), on the following terms and conditions of this Grant Agreement for Acquisition of Fee Interest ("Agreement").

# EXHIBIT A

### TERMS AND CONDITIONS OF GRANT

### 1. PURPOSE OF GRANT

Grantor is making this Grant for the purpose of facilitating the Grantee's acquisition of 495± acres of land, more or less, located southwest of the City of Bakersfield, Kern County, California (the "Property"). The Property is more particularly described in **Exhibit** A, which is attached hereto and made a part hereof by this reference.

Grantee agrees that if the Grant Funds are received and it acquires the Property, such acquisition will be for the purposes of wildlife habitat preservation, restoration and management, wildlife-oriented education and research, and for compatible public uses, all as may be consistent with wildlife habitat preservation and the operation of the Kern Water Bank.

### 2. CONDITIONS OF GRANT

2,1.Conditions Precedent. As conditions precedent to Grantor's obligation to deposit the Grant Funds in escrow:

i. Grantee and Grantor understand and agree that Grant Funds will be used as purchase money only, which excludes escrow and title fees and any other fees and costs incurred to accomplish the transaction and the conveyance of the Property

ii. Grantee includes as **Exhibit B** hereof a true copy of such resolution or other formal action of Grantee's governing Board as will provide evidence that the signatory hereto has been duly authorized to execute this Agreement on behalf of Grantee; and

iii. Grantor shall have reviewed and approved all documents pertaining to Grantee's acquisition of the Property, including any appraisals, preliminary title reports, agreements for purchase and sale, escrow instructions and the instruments of conveyance. Such review and approval by Grantor shall be timely and shall not be unreasonably withheld.

2.2. Essential Conditions. Upon the last to occur of (1) receipt of the Grant Funds and (2) acquisition of the Property, Grantee agrees:

i. that it will use, operate, maintain and manage the Property consistent with the "PURPOSE OF GRANT" as stated in Article 1 hereof.

ii. that, subject to mutual agreement of Grantor and Grantee regarding text and design, it will post signs on the Property to indicate the participation of Grantor and Department of Fish and Game (DFG) in the purchase of the Property, provided however, that the sign shall display Grantor's logo, as shown on **Exhibit C**, which is attached hereto and made a part hereof by this reference

iii. that the Property (including any portion of it or any interest in it) may not be sold or exchanged without the written approval of the State of California, through the Executive Director of the Wildlife Conservation Board (WCB), or its successor, provided that such approval shall not be unreasonably withheld as long as the purposes for which the Grant was awarded are maintained and all the Grant conditions must be passed on to any successor in interest.

iv. that the Property (including any portion of it or interest in it) may not be used as security for any debt without the written approval of the State of California, acting through the Executive Director of WCB, or its successor, provided that such approval shall not be unreasonably withheld as long as the purposes for which the Grant was awarded are maintained.

v. that Grantee shall record, concurrently with close of escrow in the purchase of the Property, a Memorandum of Unrecorded Grant Agreement, incorporating by reference this Agreement and giving public notice that Grantee received funds under this Agreement in order to assist Grantee in acquiring the Property and that, in consideration for the receipt of the Grant Funds, Grantee has agreed to the terms of this Agreement. The Memorandum shall be in the form attached hereto as **Exhibit D**.

# 3. BREACH OF ESSENTIAL CONDITIONS

16

•10

3.1. In the event of Grantee's breach of any of the Grant conditions in section 2.2, Grantor shall give written notice to Grantee, describing such breach. Notice shall be deemed given when deposited in the U.S. Post Office, postage prepaid, addressed to Grantee, or by personal delivery to Grantee's place of business.

3.2. If Grantee does not, within ninety (90) days of notice given, cure the breach described in Grantor's section 3.1 notice or, in the event the breach is not curable within said ninety (90) days, Grantee fails to commence such cure, then Grantee shall be in default ("Default") under this Agreement.

# 4. REMEDIES

In the event of a Default under this Agreement, Grantor shall be entitled to receive, at Grantor's election, one of the following as the remedy for Grantee's Default:

a. Reimbursement to Grantor of the entire sum granted to Grantee pursuant to this Agreement, together with interest compounded semi-annually starting from the date of this Agreement to and including the date of default, at a rate equivalent to that which is being earned at the time of default on deposits in the State of California's Pooled Money Investment Account.

b. Conveyance by Grantee of a conservation easement in favor of the State, or at the election of Grantor, in favor of a qualified non-profit organization, together with a sum to Grantor which, when combined with the fair market value of the conservation easement, equals the sum granted to Grantee pursuant to this Agreement, together with interest payable at a rate equivalent to that which is being earned at the time of default on deposits in the State of California's Pooled Money Investment Account. The conservation easement shall be for the purposes of wildlife habitat preservation, restoration and management, wildlife-oriented education and research, and for compatible public uses, all as may be consistent with wildlife habitat preservation. The value of the conservation easement shall be determined by a fair market appraisal, as approved by Grantor and the State Department of General Services, to the extent required by law.

# 5. ADDITIONAL TERMS

5.1. Disbursement Procedure. Grantor shall disburse the Grant Funds according to the following procedure. When Grantee is ready to complete acquisition of the Property, Grantee shall request the disbursement of the Grant Funds by sending a letter to the Executive Director of the Wildlife Conservation Board. The letter shall be signed by an authorized representative of Grantee and shall contain all of the following:

a. Name and address of Grantee;

....

b. Number of Grant Agreement;

c. Dollar amount of Disbursement;

d. Name, address and telephone number of the title company or escrow holder, and the escrow account number to which the Grant Funds will be disbursed; and

e. A statement by Grantee that all funds (exclusive of the Grant Funds to be provided under this Agreement) needed for completion of acquisition of the Property have been secured and have been or will be deposited to escrow at or about the same date as the requested Grant Funds. In making this statement, Grantee shall be entitled to reasonably rely on the representations of the transferor of the Property.

After approval of this Agreement by WCB, and upon receipt of the letter from Grantee requesting the disbursement of Grant Funds, Grantor will promptly and timely [estimated to be sixty (60) working days from the date the request is received] disburse Six Hundred and Five Thousand Dollars (\$605,000) into the designated escrow account.

5.2. Liability. Grantee agrees to indemnify, hold harmless and defend Grantor, the State of California, its officers, agents, and employees against any and all claims, demands, damages, costs, expenses or liability based solely on Grantee's use or ownership of the Property.

5.3. Amendment. This Agreement may be modified only with the written approval of Grantor and Grantee. No oral understanding or agreement not incorporated in this Agreement shall be binding on either of the parties.

5.4. Expiration.

5.4.1. Unless it has been terminated earlier as provided in section 5.5.1. hereof, this Agreement shall expire on June 30, 2002, if Grantee has not, on or before such date, closed escrow for the acquisition of the Property.

5.4.2. After close of escrow for the acquisition of the Property, unless this Agreement has previously expired or been terminated, this Agreement shall remain

in full force and effect for the purpose of securing compliance with the "PURPOSE OF GRANT" provisions set forth above.

5.5. Termination.

20

5.5.1. Prior to the last to occur of (1) Grantor's deposit of the Grant Funds into escrow and (2) Grantee's close of escrow for acquisition of the Property, either party may terminate this Agreement for any reason or for no reason, by providing the other party with a minimum of fifteen (15) days' written notice of such termination.

5.5.2. Any time after the close of escrow for the acquisition of the Property, Grantee shall have the right to terminate the Agreement by:

i. providing written notice to Grantor of Grantee's election to terminate this Agreement; and

ii. reimbursing Grantor the entire sum granted to Grantee pursuant to this Agreement, together with interest payable at the rate equivalent to that which is being earned at the time of termination on deposits in the State of California's Pooled Money Investment Account, or at the election of Grantor, the granting of a conservation easement to the State, or at Grantor's election, to a qualified nonprofit organization, together with a sum to Grantor which, when combined with the fair market value of the conservation easement, has a value equal to the entire sum granted to Grantee pursuant to this Agreement, together with interest compounded senii-annually, starting from the date of this Agreement to and including the date of termination, at a rate equivalent to that which is being earned on deposits in the State of California's Pooled Money Investment Account at the time of termination. The conservation easement must be for the purposes of wildlife habitat preservation, restoration and management, wildlife-oriented education and research, and for compatible public uses, all as may be consistent with wildlife habitat preservation. The fair market value of the conservation easement shall be determined by an appraisal, as approved by Grantor and the State Department of General Services, to the extent required by law.

5.5.3. In the event of any termination of this Agreement in accordance with its terms, neither party will have any right or remedies against the other party except as provided herein, and each party shall cooperate with the other party to execute such documents as may be necessary to clear title to the Property

4

5.6. Authorization. This Agreement shall be deemed executed and effective when signed by both authorized representatives of each party and then received in the respective offices of Grantor and Grantee. An authorized representative of Grantor and Grantee shall sign four originals of this Agreement. Grantor shall receive three completely executed originals and Grantee shall receive one completely executed original.

5.7. Designee. All references herein to "Grantee" are intended to refer to Grantee or its designee, successor or assignee as may be approved by Grantor to the extent such approval is required under this Agreement.

# 6. <u>AUDIT</u>

4.2

Grantee shall maintain complete and accurate records of its actual project costs and shall retain said records throughout the term of the Agreement and for a period of three (3) years after final disbursement. During such time, said records shall be made available to the State of California for audit purposes during normal business hours. Expenditures not documented, and expenditures not allowed under the Agreement or otherwise authorized by Grantor shall be borne by Grantee. The audit shall be confined to those matters connected with the Agreement, including but not limited to, the administration and overhead costs.

# 7 Kern Water Bank Authority - Wells

The Kern Water Bank Authority shall have the right to install and maintain up to 5 "withdrawal wells" on the above described property. Each well shall have necessary piping, roadways and electrical connections to operate within the water bank system as designed by KWB. KWB shall design and install such wells to minimize the disruption and or destruction of existing habitat and under no circumstances shall the permanent disturbance of the "well areas", roads and or pipeline corridors exceed a total of 10 (ten) acres.

The signature of the Executive Director certifies that at the Board meeting held on August 30, 2001, the Wildlife Conservation Board authorized the award of an acquisition grant to Grantee as provided herein.

This Agreement is made and entered into this <u>7</u> day of <u>September</u>, <u>2001</u>, in the State of California, by and between the Wildlife Conservation Board and Kern Water Bank Authority, each of which does hereby agree to the terms and conditions referenced on pages 1 through 12, along with Exhibits, of this Agreement.

(Grant Agreement (Acquisition of Conservation Easement Grant Agreement) revised July 2, 2001)

16)

KERN COUNTY VAL / FLOOR HABITAT CONSERV. JN PLAN (VFHCP)

# **CERTIFICATION:**

I hereby certify that sufficient funds are available to award this Grant.

Poxanne Woodward 8/23/01 Fiscal Officer

Date

FUNDING/CERTIFICATION

Grantee: Kern Water Bank Authority

WCB Grant Agreement: WC-1049WG

WCB Grant Amount: \$605,000.00

Fund Source: Special Deposit Fund

Appropriation Item: Chapter 121, Statutes of 1945, 3640-601-0942

Expenditure Code: 01-1000-811-61100 (\$302,500.00)

Fund Source: United States Fish and Wildlife Service, Section 6 Funds Assignment of portion of Cooperative Agreement 114208J198 (\$302,500.00)

# EXHIBIT B

.

.

### LEGAL DESCRIPTION

The land referred to herein is situated in the State of California, County of Kern, Unincorporated Area, described as follows:

Parcel 1:

The Northwest Quarter of Fractional Section 4, Township 30 South, Range 25 East, Mount Diablo Meridian, in the unincorporated area of the County of Kern, State of California, according to the Official Plat thereof.

Except all interest conveyed to Tenneco Oil Company, a Delaware corporation, in Assignment and Conveyance thereof recorded November 18, 1988 in the office of the Kern County Recorder, in Book 6183 of Official Records, at Page 1167, which interest can be briefly summarized as all oil, gas and other liquid and gaseous hydrocarbons, and in addition thereto carbon dioxide, hydrogen, belium, nicrogen, methane, sulfur (in each case in either liquid or gaseous form) and any other liquid or gaseous substances, inert or otherwise. or any of them, and any minerals or other substances produced in association therewith ("hydrocarbons") in, on or under the premises, together with all rights, privileges, duties and responsibilities in any way related thereto. Grantee acknowledges that this reservation is fully set forth in the conveyance referred to above and that it takes title subject to that conveyance and not subject to this summary which is for convenience only. Said Assignment and Conveyance was clarified by First Amendment thereof recorded January 17, 1989 in Book 6200 of Official Records, at Page 1908

Also except all other minerals of whatever kind or character. all merein collectively called 'minerals' not conveyed to Tenneco Oil Company whether such minerals are now known to exist or hereafter discovered ()t being intended that the word "minerals" as used herein shall be defined in the broadest sense of the word) which are in, under or may be produced from the premises, all sait water, brines and geothermal resources, in, under or may be produced from said real property; the exclusive right, by whatever methods now of nereafter know, as granter or its successors of assigns may deem advisable, to prospect for, investigate for, explore for, drill for, produce, extract, remove and reduce to possession and ownership, all such minerals, sait water, brines and geothermal resources, which are in, under or may be produced from the premises; the exclusive right to drill into and through the premises to explore for and thereafter produce and extract minerals, sait water, brines and geothermal resources which may be produced from adjacent property; the right to lay, construct, erect and Continued on next page

- 2--

# EXHIBIT B

place upon and in the premises, and use, maintain and operate thereon and thereafter remove, all machinery, fixtures, equipment, pipelines, telephone lines, electric power lines. roads, and other structures and facilities as grantor or its successors or assigns may deem advisable, for the exercise and enjoyment of the rights herein excepted and reserved; the exclusive right to treat, process, (but not refine), store upon and remove from the premises such minerals, salt water, brines and geothermal resources; the exclusive right to produce and extract such minerals by such method or methods as grantor or its successors or assigns may deem advisable; the right at all times, without charge, to investigate for, explore for, drill for, produce, remove and reduce to possession and ownership, those quantities of fresh water from aquifers underlying said real property deemed necessary by grantor or its successors or assigns to use in prospecting, exploring, drilling, producing, extracting and removing or other operations in connection with the full enjoyment and exercise of the rights herein excepted and reserved and any and all other rights upon said real property as grantor or its successors or assigns deems necessary, incidental to. or convenient, whether alone or cojointly with neighboring lands, in exploring for, producing and extracting the minerals, salt water, brines and geothermal resources herein excepted and reserved; and the unlimited and unrestricted rights of access to said minerals, salt water, brines and geothermal resources and of ingress and egress to and from, over and across said real property for all purposes deemed advisable by grantor or its successors or assigns in the exercise of the rights excepted and reserved herein; provided, however, that grantor, or its successors and assigns, upon being provided proof thereof, shall compensate grantee or its successors and assigns (a) for any and all actual damage to improvements and growing crops upon said real property which is causes by the exercise of the rights excepted and reserved herein, and (b) the reasonable value of the lands used for actual development and extraction of such mineral rights, as reserved by Kuang Shui Cheng and Yin Ray Cheng, husband and wife, as joint tenants, in deed recorded April 30, 1991 of Official Records.

Parcel 2:

.

The Northeast quarter of Section 5. Township 30 South, Range 28 East, Mount Diablo Meridian, in the unincorporated area of the County of Kern, State of California, according to the Official Plat thereof

Except all interest conveyed to Tenneco Oil Company, a Delaware corporation, in Assignment and Conveyance thereof recorded November 18, 1988 in the office of the Kern County Recorder, in Continued on next page

- 3 =

Book 6183 of Official Records, at Page 1167, which interest can be briefly summarized as all oil, gas and other liquid and gaseous hydrocarbons, and in addition thereto carbon dioxide, hydrogen, helium, nitrogen, methane, sulfur (in each case in either liquid or gaseous form) and any other liquid or gaseous substances, inert or otherwise, or any of them, and any minerals or other substances produced in association therewith ("hydrocarbons") in, on or under the premises, together with all rights, privileges, duties and responsibilities in any way related thereto. Grantee acknowledges that this reservation is fully set forth in the conveyance referred to above and that it takes title subject to that conveyance and not subject to this summary which is for convenience only. Said Assignment and Conveyance was clarified by First Amendment thereof recorded January T7, 1989 in Book 6200 of Official Records, at Page 1908.

Also except all other minerals of whatever kind or character, all herein collectively called "minerals" not conveyed to Tenneco-Oil -Company whether such minerals are now known to exist or hereafter discovered (it being intended that the word "minerals" as used herein shall be defined in the broadest sense of the word) which are in, under or may be produced from the premises; all salt water, brines and geothermal resources, in, under or may be produced from said real property; the exclusive right, by whatever methods now or hereafter know, as grantor or its successors or assigns may deem advisable, to prospect for, investigate for. explore for, drill for, produce, extract, remove and reduce to possession and ownership, all such minerals, salt water, brines and geothermal resources, which are in, under or may be produced from the premises, the exclusive right to drill into and through the premises to explore for and thereafter produce and extract minerals, salt water, brines and geothermal resources which may be produced from adjacent property; the right to lay, construct, erect and place upon and in the premises, and use, maintain and operate thereafter remove, all machinery, fixtures, and thereon equipment, pipelines, telephone lines, electric power lines, roads, and other structures and facilities as grantor or its successors or assigns may deem advisable, for the exercise and enjoyment of the rights herein excepted and reserved; the exclusive right to treat, process, (but not refine), store "upon and remove from the premises such minerals, salt water, brines and geothermal resources; the exclusive right to produce and extract such minerals by such method or methods as grantor or its successors or assigns may deem advisable; the right at all times, without charge, to investigate for, explore for, drill for, produce, remove and reduce to possession and ownership, those quantities of fresh water from aquifers underlying said real property deemed necessary by grantor or its successors or assigns to use in prospecting, exploring, drilling, producing, Continued on next page

extracting and removing or other operations in connection with the full enjoyment and exercise of the rights herein excepted and reserved and any and all other rights upon said real property as grantor or its successors or assigns deems necessary, incidental to. or convenient, whether alone or cojointly with neighboring lands, in exploring for, producing and extracting the minerals, salt water, brines and geothermal resources herein excepted and reserved; and the unlimited and unrestricted rights of access to said minerals, salt water, brines and geothermal resources and of ingress and egress to and from, over and across said real property for all purposes deemed advisable by grantor or its successors or assigns in the exercise of the rights excepted and reserved herein; provided, however, that grantor, or its successors and assigns, upon being provided proof thereof, shall compensate grantee or its successors and assigns (a) for any and all actual damage to improvements and growing crops upon said real property which is causes by the exercise of the rights excepted and reserved herein, and (b) the reasonable value of the lands used for actual development and extraction of such mineral rights, as reserved by Kuang Shui Cheng and Yin Ray Cheng, husband and wife, as joint tenants, in deed recorded April 30, 1991 of Official Records.

#### Parcel 3:

The Northwest quarter of Section 5, Township 30 South, Range 25 East, Mount Diablo Meridian, in the unincorporated area of the County of Kern, State of California, according to the Official Plat thereof

Except all interest conveyed to Tenneco Gil Company, a Delaware corporation, in Assignment and Conveyance thereof recorded November 18 1988 in the office of the Kern County Recorder, in BOOK 6183 of Official Records, at Page 1157, which interest can be briefly summarized as all cil. gas and other liquid and gaseous hydrocirbons, and in addition thereto carbon dioxide. hydrogen hellum, nitrogen, methane sulfur (in each case in either liquid or gaseous form) and any other liquid or gaseous substances, inert or otherwise, or any of them, and any minerals or other substances produced in association therewith ("hydrocarbons") in, on or under the premises, together with all rights, privileges, duties and responsibilities in any way related thereto. Grantee acknowledges that this reservation is fully set forth in the conveyance referred to above and that 10 takes title subject to that conveyance and not subject to this summary which is for convenience only. Said Assignment and Conveyance was clarified by First Amendment thereof recorded January 17. 1989 in Book 6200 of Official Records, at Page 1908

Continued on next page

Also except all other minerals of whatever kind or character, all herein collectively called "minerals" not conveyed to Tenneco Oil Company whether such minerals are now known to exist or hereafter discovered (it being intended that the word "minerals" as used herein shall be defined in the broadest sense of the word) which are in, under or may be produced from the premises; all salt water, brines and geothermal resources, in, under or may be produced from said real property; the exclusive right, by whatever methods now or hereafter know, as grantor or its successors or assigns may deem advisable, to prospect for, investigate for, explore for, drill for, produce, extract, remove and reduce to possession and ownership, all such minerals, salt water, brines and geothermal resources, which are in, under or may be produced from the premises; the exclusive right to drill into and through the premises to explore for and thereafter produce and extract minerals, salt water, brines and geothermal resources which may be produced from adjacent property; the right to lay, construct, erect and place upon and in the premises, and use, maintain and operate thereon and thereafter remove, all machinery, fixtures, equipment, pipelines, telephone lines, electric power lines, roads, and other structures and facilities as grantor or its successors or assigns may deem advisable, for the exercise and enjoyment of the rights herein excepted and reserved; the exclusive right to treat, process, (but not refine), store upon and remove from the premises such minerals, salt water, brines and geothermal resources; the exclusive right to produce and extract such minerals by such method or methods as grantor or its successors or assigns may deem advisable; the right at all times, without charge, to investigate for, explore for, drill for, produce, remove and reduce to possession and ownership, those quantities of fresh water from aguifers underlying said real property deemed necessary by granter or its successors or assigns to use in prospecting, exploring, drilling, producing, extracting and removing or other operations in connection with the full enjoyment and exercise of the rights herein excepted and reserved and any and all other rights upon said real property as grantor or its successors or assigns deems necessary, incidental to, or convenient, whether alone or cojointly with neighboring lands, in exploring for, producing and extracting the minerals, salt water, brines and geothermal resources herein excepted and reserved; and the unlimited and unrestricted rights of access to said minerals, salt water, brines and geothermal resources and of ingress and egress to and from, over and across said real property for all purposes deemed advisable by grantor or its successors or assigns in the exercise of the rights excepted and reserved herein; provided, however, that grantor, or its successors and assigns, upon being provided proof thereof, shall compensate grantee or its successors and assigns (a) for any and all actual damage to Continued on next page improvements and growing crops upon said real property which is causes by the exercise of the rights excepted and reserved herein, and (b) the reasonable value of the lands used for actual development and extraction of such mineral rights, as reserved by Kuang Shui Cheng and Yin Ray Cheng, husband and wife; as joint tenants, in deed recorded April 30, 1991 of Official Records.

\_

End of Legal Description

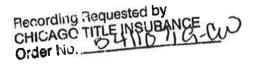
-----

.

----

Continued on next page

.....



# RECORDING REQUESTED BY AND WHEN RECORDED MAIL TO:

General Counsel California Department of Fish and Game 1416 Ninth Street Sacramento, California 94814

# James W. Fitch, Assessor-Recorder Kern County Official Records

SR 5/23/2011 10:17 AM

Recorded at the request of CG Chicago Title

DOC#: 000211066977

	Stat Types: 1	Pages: 24
	FEES	78.00
	TAXES	. 00
	OTHER	. 00
Contract (	PAD -	78.00

The undersigned declares that this document is recorded for the benefit of the California Department of Fish and Game, an agency of the State of California, and is therefore exempt from the payment of the recording fee pursuant to Government Code Section 6103 and from the payment of the documentary transfer tax pursuant to Revenue and Taxation Code Section 11922.

Authorized Representative for Agency

(Space above this line for Recorder's use only)

# GRANT OF KERN WATER BANK CONSERVATION EASEMENT

# (KWBA Mitigation Parcel)

THIS PERMANENT CONSERVATION EASEMENT ("Grant") is made this 2nd day of October, 1997 by and between the Kern Water Bank Authority, a joint powers authority ("Grantor"), the State of California, acting by and through its Department of Fish and Game, a subdivision of the California Resources Agency ("Grantee"), and the United States Fish and Wildlife Service ("FWS") with reference to the following facts:

### RECITALS:

A. Grantor is the sole owner in fee simple of certain real property in the County of Kern, State of California, more particularly described in <u>Exhibit A</u> attached hereto and incorporated by this reference (the "Conservation Easement Property"). The Conservation Easement Property totals approximately 635 acres.

B. The Conservation Easement Property possesses open space and other habitat values which are important to the conservation of the certain sensitive species and also possesses attributes (collectively, "conservation values") of great importance to Grantee and the people of the State of California. Such conservation values provide habitat for threatened and endangered, and other sensitive species. The Conservation Easement Property is immediately adjacent to a certain approximately 530-acre parcel owned by Grantor, on which Grantor is concurrently conveying a conservation easement to Grantee (the "DWR Mitigation Parcel").

C. Grantor is a joint powers authority formed by certain public agencies and other entities in the County of Kern pursuant to California Government Code section 6500 et seq. for the purpose of operating a water bank project.

D. Under the California Endangered Species Act ("CESA") and other State law, Grantee has jurisdiction over the conservation, protection, restoration, enhancement and management of fish, wildlife, native plants, and habitat necessary for biologically sustainable populations of those species. Grantee is also the manager and trustee of fish and wildlife resources and their habitat pursuant to California Fish and Game Code section 1802.

E. FWS has jurisdiction over the conservation, protection, restoration, enhancement and management of fish, wildlife, native plants, and habitat to the extent set forth in the federal Endangered Species Act of 1973 ("FESA"), the Fish and Wildlife Coordination Act (16 U.S.C. section 661 et seq.), the Fish and Wildlife Act of 1956 (16 U.S.C. section 742a et seq.), and other federal laws.

F. Grantor intends to convey to Grantee and FWS the right to preserve, enhance and protect the conservation values of the Conservation Easement Property in perpetuity subject to the terms of this Grant.

G. Grantor has prepared and Grantee, along with the FWS, has approved a long-term habitat conservation plan ("Habitat Conservation Plan") dated the date hereof with regard to the Conservation Easement Property and other property. The Habitat Conservation Plan identifies uses of the Conservation Easement Property that are consistent with preserving the conservation values of the Conservation Easement Property. While the Habitat Conservation Plan is in effect (for an initial period of 75 years), Grantor shall have the right to use the Conservation Easement Property for the uses set forth in the Habitat Conservation Plan and accompanying Implementation Agreement. A memorandum of the Habitat Conservation Plan shall be recorded in the Official Records of Kern County prior to the recordation of this Grant.

H. Pursuant to the Implementation Agreement, Grantor is required to develop and have approved by Grantee and FWS a Permanent Management Plan for the Conservation Easement Property prior to the expiration of the Habitat Conservation Plan. After the Habitat Conservation Plan, related Implementation Agreement, and associated permits and authorizations have expired, the Conservation Easement Property shall be managed in accordance with this Grant and the Permanent Management Plan in perpetuity.

NOW, THEREFORE, in consideration of the above and mutual covenants, terms, conditions and restrictions contained herein, Grantor, Grantee and FWS agree as follows, and Grantor hereby grants and conveys to Grantee an easement in perpetuity over the Conservation Easement Property of the nature and character and to the extent hereinafter set forth (the "Easement").

1. <u>Purpose</u>. It is the purpose of the Easement to assure that the Conservation Easement Property will be retained forever in an open space condition (subject to those uses permitted in Sections 2 and 4 of this Grant) and for the conservation of threatened, endangered and other sensitive species and related purposes and to prevent any use of the Conservation Easement Property that will impair or interfere with the conservation values of the Conservation Easement Property other than as set forth herein. Grantor intends and agrees that the Easement shall limit the use of the Conservation Easement Property, subject to the uses permitted in this Grant, to such activities, including, without limitation, those involving the management of the Conservation Easement Property, that protect or enhance the conservation values of the Conservation Easement Property. While the Habitat Conservation Plan is in force, the Conservation Easement Property may be subject to the additional uses and limitations imposed by the Habitat Conservation Plan. Since the Easement is in perpetuity, nothing in the Habitat Conservation Plan shall be construed to impose a limit on the duration of the Easement. When the Permanent Mitigation Plan is put in place, the Conservation Easement Property may be subject to additional uses and/or limitations imposed by the Permanent Mitigation Plan.

### 2. Rights of Grantee and Character of Easement.

(a) <u>Rights Conveyed</u>. To accomplish the purpose of the Easement, the following rights and obligations are hereby conveyed to and accepted by Grantee by the grant contained herein:

(i) To preserve, enhance and protect the conservation values of the Conservation Easement Property; and

(ii) To enter upon the Conservation Easement Property to carry out the purposes of the Easement.

(b) <u>Use of Surface and Subsurface</u>. The use of the surface of the Conservation Easement Property for conservation values is the exclusive use for the Conservation Easement Property subject to those other purposes set forth in Section 4 below. With respect to the subsurface of the property comprising the Conservation Easement Property, Grantor retains the right to reasonable access to and use thereof for the use and maintenance of Grantor's existing wells and waterlines and canals, so long as Grantor's exercise of such retained

rights does not materially disturb, disrupt or interfere with the Easement; provided, however, that any such access and use shall be consistent with the purposes set forth herein. Grantee recognizes that this Grant is not binding upon the third-party owners of the mineral rights underlying the Conservation Easement Property.

(c) <u>Prohibited Uses</u>. The following uses by Grantor, its agents, and all third parties, are expressly prohibited, unless specifically authorized in the Habitat Conservation Plan while it is in effect, the Permanent Management Plan while it is in effect, or necessarily incident to the exercise by Grantor of its reserved rights under Section 4 below:

(i) Unseasonal watering, use of herbicides and/or rodenticides, weed abatement activities, incompatible fire protection activities and any and all other uses which may adversely affect the purposes of the Easement;

- (ii) Use of off-road vehicles;
- (iii) Erecting of any building, billboard or sign;

(iv) Depositing of soil, trash, ashes, garbage, waste, bio-solids or any other material;

(v) Excavating, dredging or removing of soil, loam, gravel, rock, sand or other material;

(vi) Altering the general topography of the Conservation Easement Property, including construction of roads; and

(vii) Removing, destroying, or cutting of trees, shrubs or other vegetation, except as required by law for (1) fire breaks, (2) maintenance of existing foot trails or roads, or (3) prevention or treatment of disease.

(d) Use By General Public. No use of the Conservation Easement Property by the general public is authorized hereunder without the express prior written consent of Grantor, Grantee and FWS, or their respective successors in interest in the Conservation Easement Property, and Grantor, Grantee and FWS shall not encourage or permit the general public to use or enter upon the Conservation Easement Property. For purposes of this subparagraph, the term "general public" shall not include persons accompanied by Grantor, Grantee or FWS or their employees, agents, representatives, contractors or subcontractors and entering onto the Conservation Easement Property for purposes related to the conservation values of the Conservation Easement Property and the purposes set forth in Section 4. Notwithstanding the foregoing, Grantor, Grantee and FWS acknowledge that representatives of the Grantee and FWS shall have a right of access onto the Conservation Easement Property for purposes associated with the conservation values hereof upon 24 hours notice to Grantor. In addition, so long as Grantee is a subdivision of the State of California, it shall have the right to administer a managed hunting program ("Hunting Program") on the Conservation Easement Property, provided that Grantee submits to FWS and Grantor for approval by Grantor and FWS, a description of such Hunting Program and specifying measures to insure that such Hunting Program will not interfere with, or damage, the Reserved Rights and Uses described in Section 4 or create a hazard to Grantor's officers, employees or agents. Without limiting in any way California Civil Code section 846, in the event that Grantor approves the Hunting Program, such approval, or any actions of Grantor pursuant to such approval, does not thereby (a) extend any assurance by Grantor that the Conservation Easement Property is safe for hunting purposes, or (b) impute or otherwise establish any person to whom access is provided pursuant to the Hunting Program to be an invite or license to whom a duty of due care is owed by Grantor, or (c) assume responsibility by Grantor for, or incur liability by Grantor for, any injury to person or property caused by any act of such person to whom permission has been granted pursuant to the Hunting Program. The approval of the Hunting Program by Grantor does not create a duty of care for Grantor or a ground for liability against Grantor for injury to person or property.

(e) <u>Reservation of Rights</u>. Grantee's rights under this Easement are expressly made subject to Grantor's reserved rights under Section 4 and all other easements, covenants, conditions, restrictions, reservations, rights and rights-of-way of record, apparent or of which Grantee has actual notice as of the date of recordation of this Grant.

(f) Assignment by Grantee. Grantee may assign its rights and obligations under this Grant only to an organization that is (1) approved by the Grantor and FWS which approval shall not be unreasonably withheld, and (2) a public agency or a qualified organization at the time of transfer under section 170(h) of the Internal Revenue Code of 1986, as amended (26 U.S.C. § 170(h) or any successor provision applicable), and the applicable regulations thereunder, and (3) authorized to acquire and hold a conservation easement under California Civil Code Section 815 et seq. (or any successor provision then applicable).

(g) No Abandonment. Grantee shall not abandon its rights and obligations under this Grant. In the event Grantee is unwilling or unable to carry out Grantee's obligations under this Grant, then Grantee shall transfer the Easement to a public entity or qualified organization willing to assume Grantee's rights and obligations, in accordance with Section 2(f)(1), (2) and (3). Any transfer of the Easement shall be approved by Grantor and FWS.

# 3. <u>No Encumbrances</u>.

Neither Grantor nor Grantee shall suffer or permit to be enforced against the Conservation Easement Property, or any portions thereof, any mechanics', materialmen's, contractors' or subcontractors' liens or any claim for damage arising from any services, supplies, labor or materials furnished or alleged to have been furnished to or for Grantor or Grantee at or for use on the Conservation Easement Property, and each party shall promptly pay or cause to be paid all of said liens, claims or demands caused by such party before any action is brought to enforce the same. If any such lien shall at any time be recorded against the Conservation Easement Property as a result of the foregoing, and the party causing the same shall fail, within 60 days after such recording, to either (i) pay and discharge the underlying claim and cause a lien release to be recorded or (ii) furnish to the other party a surety bond or other security reasonably satisfactory to the other party protecting the other party against liability for such lien and holding the Conservation Easement Property free from the effect of such lien, then the other party may, but shall not be obligated to, take such action or pay such amounts as may be necessary to remove such lien, and the failing party shall immediately pay to the other party the amount so expended, together with interest thereon at the rate of 10% per annum accruing from the date of such payment until paid in full. Notwithstanding the foregoing, for so long as Grantee is the State of California, nothing herein shall be deemed to affect Grantor's obligation or duty to pay any claims for money or damages that are governed by the Tort Claims Act, Government Code section 810 et seq.

### Reserved Rights and Uses and Responsibilities of Grantor.

(a) <u>Utilities and Uses</u>. The Easement is subject to the easements, covenants, conditions, restrictions, reservations, rights and rights-of-way of record, apparent or of which Grantee has actual notice, and Grantor's use and maintenance of existing wells, appurtenant structures, waterlines, canals and roadways as of the date this Grant is recorded in the Official Records of the County of Kern, and such additional easements, wells, appurtenant structures, waterlines, canals and roadways as Grantor shall designate at any time after the date of recordation of this Grant, subject to the prior written approval of Grantee and FWS, which approval shall not be unreasonably withheld, and compliance with all applicable laws and regulations.

(b) Water Storage and Extraction. Grantor shall have the right to install, construct, repair, maintain, and operate water recharge, water recovery, and water conveyance facilities, including, but not limited to, recharge ponds, levees, water wells, pipelines, recharge canals, recovery canals, pumps, and appurtenant facilities such as pump sheds, fences and access roads, as permitted under the Habitat Conservation Plan. Grantor shall have the right to store water in the subsurface of the Conservation Easement Property. Grantor shall have the right to drill additional extraction wells in the Conservation Easement Property, and build the improvements and infrastructure necessary to support the additional extraction wells, as permitted under the Habitat Conservation Plan. KWBA shall have the right to install, construct, repair, maintain, and operate the Kern River Reverse Flow Channel Project with all necessary appurtenances thereto, including without limitation pump stations.

(c) Grazing. Grantor shall have the right to use the Conservation Easement Property for grazing purposes, or to permit grazing, if permitted by, and in accordance with the Habitat Conservation Plan while it is in effect and in accordance with the Permanent Management Plan while it is in effect.

(d) <u>Prevention of Trespass: Fencing</u>. Grantor shall undertake all reasonable actions to prevent the unlawful entry or trespass by persons whose activities may degrade or harm the conservation values of the Conservation Easement Property. Fencing shall be installed and maintained only in accordance with the Habitat Conservation Plan while it is in effect and in accordance with the Permanent Management Plan while it is in effect.

(e) Costs of Management. Grantor retains all responsibilities and shall bear all costs of any kind relating to the ownership, operation, upkeep, and maintenance of the Conservation Easement Property. The obligation to provide adequate funding to maintain the conservation values of the Conservation Easement Property shall be perpetual. Grantor, Grantee and FWS have entered into a Security Agreement whereby Grantor has issued to Grantee a note and deed of trust securing Grantor's management obligation during the term of the Habitat Conservation Plan and a further note and deed of trust securing Grantor's management obligation in perpetuity. The Implementation Agreement requires Grantor to commence preparing five years prior to the termination of the associated permits and authorizations, and have approved by Grantee and FWS, a Permanent Management Plan for the Conservation Easement Property and certain other property. After the Habitat Conservation Plan, Implementation Agreement and associated permits and authorizations have expired, the Conservation Easement Property will be managed in accordance with the terms of this Grant and the Permanent Management Plan.

### 5. Sale of Fee Interest.

(a) Grantor may transfer the fee title interest or grant a security interest in the Conservation Easement Property provided it gives Grantee and FWS not less than 30 days prior written notice of its intent to transfer such fee title interest. Notice shall be given in the manner required in this Grant. Grantor agrees to incorporate the terms of this Grant in any deed or other legal instrument by which Grantor divests itself of any interest in all or a portion of the Conservation Easement Property. The failure of Grantor to perform any act required by this section shall not impair the viability of this Grant or limit its enforceability in any way. Grantor may lease the Conservation Easement Property, or any portion thereof, for grazing purposes and may convey other interests in such lands only as expressly permitted by the Habitat Conservation Plan and related Implementation Agreement by and among FWS, Grantee and Grantor, and related Conservation Bank Agreement by and among FWS, Grantee and Grantor.

# 6. Insurance.

Requisite Coverages. For so long as Grantor is KWBA, Grantee (a) shall, at all times during Grantor's ownership of the Conservation Easement Property, at its sole cost and expense, obtain and thereafter maintain comprehensive general liability and automobile insurance (including non-owned auto), which shall provide a 30-day notice to Grantor in the event of cancellation or any material change in coverage. The foregoing insurance policies shall reflect that the policy is primary insurance as respects any claim, loss or liability arising directly or indirectly from any of Grantee's activities on the Conservation Easement Property, and any other insurance maintained by Grantor shall be considered noncontributing. This liability insurance must be in a form satisfactory to Grantor and written with limits of liability not less than \$1,000,000 combined single limit bodily injury and property damage liability per occurrence covering the activities and obligations contemplated of Grantee under this Grant. Grantee shall furnish a Certificate of Insurance (or, if requested by Grantor, copy of the policy) evidencing the foregoing coverage to Grantor for approval. Grantee shall also maintain worker's compensation insurance in an amount required by law, together with employers' liability insurance. Grantee shall provide Grantor with evidence of the worker's compensation and employer's liability insurance coverage, with a waiver of subrogation agreement by the insurance carrier as respects Grantor. Nothing in this paragraph shall limit Grantee's obligations under the other provisions of this Grant. Any policies required hereunder may be made a part of a blanket policy of insurance, so long as such blanket policy contains all of the provisions required herein and does not in any way reduce the coverage, impair the rights of Grantor hereunder or negate the requirements of this Grant.

(b) Self-Insurance. So long as Grantee is a subdivision of the State of California and the State of California self-insures, Grantee's liability shall be governed by the laws of the State of California relating to the payment of claims against the State, and Grantee shall not be required to obtain insurance or furnish evidence of insurance. If at any time Grantee is not a subdivision of the State of California, Grantee shall not self-insure any portion of the insurance required under this section without the express written consent of Grantor, which consent may be withheld by Grantor in its sole and absolute discretion.

(c) <u>Release/Waiver of Subrogation</u>. Grantee, for itself and its successors, hereby releases and discharges Grantor from all claims and liabilities arising from or caused by any hazard covered by the insurance coverage required herein in connection with the activities conducted by Grantee on the Conservation Easement Property pursuant to this Grant, regardless of the cause of the damage or loss.

(d) <u>Obligations</u>. Nothing herein shall limit Grantee's obligations under the other provisions of this Grant. The insurance required to be maintained hereunder shall insure against any acts or omissions of Grantee, provided nothing herein shall be interpreted to waive any rights Grantor may have as to any of Grantee's insurance nor shall Grantor be required to make a claim against any such Grantor's insurance.

(e) <u>Grantor's Obligations</u>. To the extent Grantor enters the Conservation Easement Property under the Easement, then Grantor shall comply with the insurance provisions of this section 6 applicable to Grantee prior to its entry onto the Conservation Easement Property.

7. Taxes. Grantor shall pay before delinquency all taxes, assessments, fees, and charges of whatever description levied on or assessed against the Conservation Easement Property by competent authority (collectively "taxes"), except that Grantor shall have no obligation to pay any taxes or assessments which may be levied against the Easement itself, as opposed to the underlying fee and Grantor shall furnish Grantee with satisfactory evidence of payment of taxes and assessments upon request. Grantee shall be responsible regarding the imposition of any taxes or assessments levied against the Easement itself, it being understood that while the Easement is held

by a governmental entity for public benefit purposes, such Easement should be exempt from all such taxes and assessments.

8. Notices. Any notice, demand, request, covenant, approval, or other communication to be given by a party to the other(s) shall be given by personal service, telegram, or express mail, Federal Express, DHL or any other similar form of airborne/overnight delivery service, or mailing in the United States mail, postage prepaid, certified and return receipt requested, addressed to the parties at their respective addresses as follows:

To Grantor:	Kern Water Bank Authority
	P.O. Box 80607
	Bakersfield, CA 93380-0607
With a copy to:	Robert D. Thornton, Esq.
	Nossaman, Guthner, Knox & Elliott, LLP
	18101 Von Karman, Suite 1800
	Irvine, California 92612
To Grantee:	California Department of Fish and Game
	Regional Manager, Region 4
	1234 East Shaw Avenue
	Fresno, California 93710
	Attention: Director
With a copy to:	General Counsel
	California Department of Fish and Game
	1416 Ninth Street
	Sacramento, California 94814
To FWS:	U.S. Fish and Wildlife Service
	3310 El Camino, Suite 130
	Sacramento, CA 95821-6340
With a copy to:	Regional Solicitor
	2800 Cottage Way
	Sacramento, CA 95825
	,

Any such notice shall be deemed to have been given upon delivery or forty-eight (48) hours after deposit in the mail as aforesaid. Either party may change the address at which it desires to receive notice upon giving written notice of such request to the other parties.

9. Recordation. Grantee shall promptly record this instrument in the official records of Kern County, California.

# 10. Miscellaneous Provisions.

(a) <u>Controlling Law</u>. This Grant shall be governed by and interpreted in accordance with the laws of the State of California and applicable Federal laws.

(b) Liberal Construction. Any general rule of construction to the contrary notwithstanding, this Grant shall be liberally construed in favor of the grant to effect the purpose of this Grant and the policy and purpose of Civil Code Section 815 et seq. If any provision in this instrument is found to be ambiguous, an interpretation consistent with the purposes of this Grant that would render the provision valid shall be favored over any interpretation that would render it invalid.

(c) <u>Severability</u>. If any provision of this Grant, or the application thereof to any person or circumstances, is found to be invalid, the remainder of the provisions of this Grant, or the application of such provision to persons or circumstances other than those as to which it is found to be invalid, as the case may be, shall not be affected thereby.

(d) <u>No Rights in Public</u>. Nothing herein contained shall be deemed to be a gift or dedication of any portion of the Conservation Easement Property to or for the general public, it being the intention of the parties hereto that this Grant shall be strictly limited to and for the purposes herein expressed.

(e) <u>Waiver: Remedies</u>. No delay on the part of any party hereto in exercising any right, power or privilege hereunder shall operate as a waiver thereof, nor shall any waiver on the part of any party hereto of any right, power or privilege hereunder operate as a waiver of any other right, power or privilege hereunder, nor shall any single or partial exercise of any right, power or privilege hereunder preclude any other or further exercise thereof or the exercise of any other right, power or privilege hereunder.

(f) <u>Successors</u>. The covenants, terms, conditions and restrictions of this Grant shall be binding upon and inure to the benefit of the parties hereto and each of their respective successors and assigns, and shall continue as a servitude running in perpetuity with the Conservation Easement Property. This Grant shall be binding upon and shall inure to the benefit of Grantor and its successors and assigns and Grantee and its assigns.

(g) Captions. The captions in this Grant have been inserted solely for convenience of reference and are not a part of this Grant and shall have no effect upon construction or interpretation.

(h) <u>Counterparts</u>. The parties may execute this Grant in two or more counterparts, which shall, in the aggregate, be signed by all parties; each counterpart shall be deemed an original.

(i) <u>No Other Obligations</u>. This Grant imposes no other obligations or restrictions on Grantor and neither its successors nor any person or entity claiming under them shall be in any way restricted from using the Conservation Easement Property in a customary manner except as provided herein.

(j) Entire Agreement. This instrument sets forth the entire agreement of the parties with respect to the grant of easement and supersedes all prior discussions, negotiations, understandings or agreements relating to the grant.

11. Remedies. If Grantee or FWS determines that Grantor is in violation of the terms of this Grant or that a violation is threatened, Grantee or FWS shall give written notice to Grantor of such violation and demand corrective action sufficient to cure the violation and, where the violation involves injury to the easement resulting from any use or activity inconsistent with the purpose of this Grant, to restore the portion of the Easement so injured. If Grantor fails to cure the violation within 15 days, or fails to continue diligently to cure such violation until finally cured,

Grantee and/or FWS may bring an action at law or in equity in a court of competent jurisdiction to enforce the terms of this Grant, to enjoin the violation ex parte as necessary, by temporary or permanent injunction to recover any damages to which Grantee and/or FWS may be entitled for violation of the terms of this Grant, or injury to any conservation values protected by this Grant, including adverse impacts to any threatened or endangered species, or sensitive species, and to require the restoration of the Easement to the condition that existed prior to any such injury. If Grantee and/or FWS determines that circumstances require immediate action to prevent or to mitigate significant damage to the conservation values of the Easement, Grantee and/or FWS may pursue its remedies under this paragraph without prior notice to Grantor or without waiting for the period provided for cure to expire. The rights of Grantee and FWS under this paragraph apply equally in the event of either actual or threatened violations of the terms of this Grant, and Grantor agrees that Grantee's and FWS's remedies at law for any violation of the terms of this Grant are inadequate and that Grantee and/or FWS shall be entitled to the injunctive relief described in this section, both prohibitive and mandatory, in addition to such other relief to which Grantee and/or FWS may be entitled, including specific performance of the terms of this Grant, without the necessity of proving either actual damages or the inadequacy of otherwise available legal remedies. Grantee's and FWS's remedies described in this paragraph shall be cumulative and shall be in addition to all remedies now or hereafter existing at law or in equity. Furthermore, the provision of Civil Code Section 815 et seq. are incorporated herein by this reference and this Grant is made subject to all of the rights and remedies set forth therein. If at any time in the future, Grantor or its successors and assigns or any subsequent transferee uses or threatens to use such lands for purposes not in conformance with the stated conservation purposes contained herein, notwithstanding Civil Code Section 815 et seq., California Attorney General and FWS each have standing as an interested party in any proceeding affecting this Grant. If Grantor or if Grantee and/or FWS fails to exercise any right or fails to enforce any obligation of this Grant, such failure shall not be deemed to waive any other right which Grantor or Grantee and/or FWS may hold, including subsequent exercise of the same right to subsequent enforcement of the same obligation. Nothing contained in this Grant shall be construed to entitle Grantee and/or FWS to bring any action against Grantor for any injury to or change in the easement resulting from causes beyond Grantor's control, including, without

limitation, fire, flood, storm, earth movement or from any prudent action taken by Grantor under emergency conditions to prevent, abate or mitigate significant injury to the Easement resulting from such causes.

IN WITNESS WHEREOF, Grantor and Grantee have entered into this Grant as of the day and year first above written.

**GRANTOR:** 

KERN WATER BANK AUTHORITY, a joint powers authority

By:

William D. Phillimore Chairman

APPROVED AS TO FORM: Nossaman, Guthner, Knox & Elliott, LLP

By:

Robert D. Thornton Authority Counsel

AGREED:

UNITED STATES FISH AND WILDLIFE SERVICE

By: Michael J. Spear

**Regional Director** 

APPROVED AS TO FORM: By:

Dana Jacobsen Agency Counsel

Execution Copy Conservation Easement - KWBA Mitigation Parcel OC\962960018 16

# CALIFORNIA ALL-PURPOSE ACKNOWLEDGMENT

State of <u>California</u>	
County of Kern	
On <u>10-2-97</u> be	fore me, MARY & Hough, Notary Naryo and Title of Officer (e.g., "and Doe, Notary Public")
personally appeared Michael J.	Speares, Williams. Phillinge, Robert, D Name(s) of Signer(s)
prov	red to me on the basis of satisfactory evidence to be the person(s
	whose name(s) is/are subscribed to the within instrumer and acknowledged to me that he/she/they executed the
	same in his/her/their authorized capacity(ies), and that b his/her/their signature(s) on the instrument the person(s)
Commission # 1136810	or the entity upon behalf of which the person(s) acted
Notary Public - California S Ken County	executed the instrument.
My Comm. Expires May 3, 2001	WITNESS my hand and official seal.
	man alle
	Mary E Hough
Though the information below is not required by la	OPTIONAL     OPTIONAL     or the document and could prevent     w, it may prove valuable to persons relying on the document and could prevent
fraudulent removal an	nd reattachment of this form to another document.
<b>Description of Attached Docume</b>	
Title or Type of Document:	top lasenant
Title or Type of Document:	top lasonant
0	
Title or Type of Document:	top lasonant
Title or Type of Document:	Number of Pages: 19
Title or Type of Document:	Number of Pages: 19
Title or Type of Document:	top       Cassement         7          7          (s)           Signer's Name:
Title or Type of Document:	Number of Pages: 19
Title or Type of Document:	Image: Signer's Name:
Title or Type of Document:	Image: Signer's Name:
Title or Type of Document:	Image: Signer's Name:
Title or Type of Document:	Image: Signer's Name:
Title or Type of Document:	Image: Signer's Name:
Title or Type of Document:	Image: Signer's Name:
Title or Type of Document:	Image: Signer's Name:
Title or Type of Document:	Image: Signer's Name:
Title or Type of Document:	Image: Signer's Name:

State of <u>California</u>	}
County of <u>Sacramento</u>	}
On October 24, 1997 DATE	_ before me, <u>Cathy Galletta. Notary Public</u> NAME, TITLE OF OFFICER - E.G., "JANE DOE, NOTARY PUBLIC"
personally appeared Da	na Jacobsen ,
	NAME(S) OF SIGNER(S)
acknowledged to me th capacity(ies) and that by	name(s) is/are subscribed to the within instrument and at he/she/they executed the same in his/her/their authorized his/her/their signature(s) on the instrument the person(s), or the ich the person(s) acted, executed the instrument.
	Witness my hand and official seal.
	Calky S. Gallette SIGNATURE OF NOTARY
Cathy 8	Galletta

J

....

# Exhibit C

#### EXHIBIT A

### KERN WATER BANK AUTHORITY MITIGATION CONSERVATION EASEMENT

#### PARCEL 1

**COMMENCING** at Northeast Corner of Section 27, Township 30 South, Range 25 East, M.D.B. & M. in the County of Kern, State of California, as shown "Survey Investigation and Perpetuation Map No. 7-1, Book 7 Page 62," dated May-Oct of 1978, per map thereof recorded in the Office of the County Surveyor of Kern County; thence North 88° 31' 17" West a distance of 1,185.87 feet along the North Line of said Section 27, to a point on a non-tangent curve, concave Southeasterly, and having a radius of 5,476.00 feet, a radial to which point bears North 12° 15' 17" West, said point being also the **TRUE POINT OF BEGINNING**. Thence:

- 1) Westerly and Southerly along said non-tangent curve, through a central angle of 26° 10' 00", an arc distance of 2,500.87 feet, thence;
- 2) South 51° 34' 42" West a distance of 1,839.92 feet, thence;
- 3) South 43° 43' 26" East a distance of 2,661.46 feet, thence;
- 4) South 45° 56' 52" West a distance of 1,796.39 feet, thence;
- 5) South 43° 53' 32" East a distance of 2,586.09 feet, thence;
- 6) South  $46^{\circ}$  25' 33" West a distance of 903.51 feet, thence;
- 7) North 43° 53' 32" West a distance of 3,195.60 feet to a point on the West Line of Section 34, Township 30 South, Range 25 East M.D.B. & M. in the County of Kern, State of California, as shown on Survey Investigation and Perpetuation Map No. 7-1, Book 7 Page 62, per map thereof recorded in the Office of the County Surveyor of Kern County, thence;
- 8) North 01° 06' 34" East a distance of 397.75 feet along the West Line of said Section 34 to the Northwest Corner of said Section 34, thence;
- 9) North 01° 14' 45" East a distance of 2,634.74 feet along the West Line of said Section 27 to the West Quarter Corner of said Section 27, thence;
- North 88° 36' 21" West a distance of 2,637.82 feet along the South Line of the Northwest Quarter of Section 28, Township 30 South, Range 25 East M.D.B. & M. in the County of Kern, State of California, as shown on Survey Investigation and Perpetuation Map No. 7-1, Book 7 Page 62, per map thereof

recorded in the Office of the County Surveyor of Kern County; to the Center of said Section 28, thence;

- North 01° 13' 35" East a distance of 2,635.58 feet along the West Line of the Northeast Quarter of said Section 28 to the North Quarter Corner of said Section 28, thence;
- 12) South 88° 35' 15" East a distance of 2,638.72 feet along the North Line of the Northeast Quarter of said Section 28 to the Northeast Corner of said Section 28, thence;
- 13) South 88° 31' 17" East along the North line of said Section 27, a distance of 4,089.97 feet to the **TRUE POINT OF BEGINNING**.

Said Parcel 1 contains 435.2 acres, more or less.

#### PARCEL 2

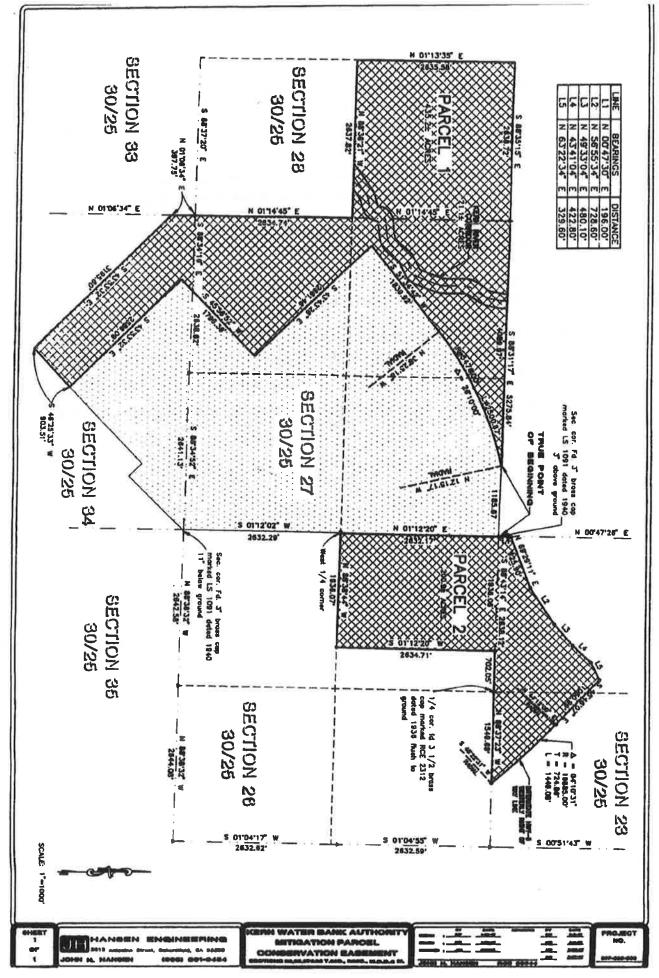
**COMMENCING** at the Northwest Corner of Section 26, Township 30 South, Range 25 East, M.D.B. & M. in the County of Kern, State of California, as shown "Survey Investigation and Perpetuation Map No. 7-1, Book 7 Pages 62 and 64," dated May-Oct of 1978, per map thereof recorded in the Office of the County Surveyor of Kern County; said point being also the **TRUE POINT OF BEGINNING**. Thence:

- 1) North 00° 47' 30" East a distance of 196.00 feet, thence;
- 2) North 69° 29' 11" East a distance of 925.90 feet, thence;
- 3) North 56° 55' 34" East a distance of 728.60 feet, thence;
- 4) North 49° 33' 04" East a distance of 480.10 feet, thence;
- 5) North 43° 41' 04" East a distance of 422.80 feet, thence;
- 6) North 63° 22' 34" East a distance of 329.60 feet to a point on the Westerly Right of Way Line of Interstate Highway 5, thence;
- 7) South 45° 46' 07" East a distance of 1,050.99 feet along the Westerly Right of Way Line of Interstate Highway 5 to a point on a non-tangent curve, concave Southwesterly, and having a radius of 19,885.00 feet, a radial to which point bears North 44° 12' 00" East, thence;

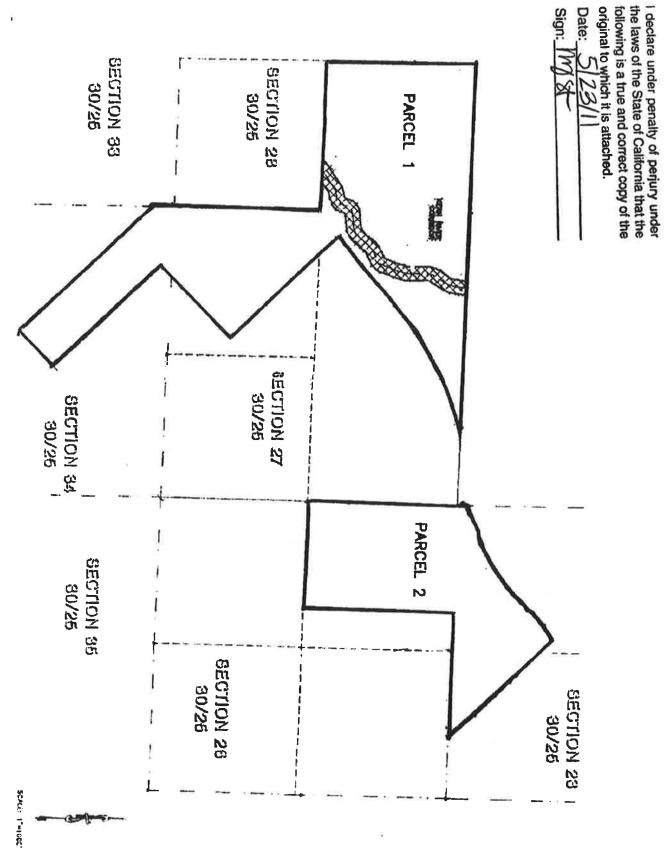
- 8) Easterly and Southerly along said non-tangent curve, through a central angle of 04° 10' 31", an arc distance of 1,449.08 feet along the Westerly Right of Way Line of Interstate Highway 5 to a point on the North Line of said Section 26, thence;
- 9) North 88° 37' 23" West a distance of 1,549.69 feet along the North Line of Section 26 to the North Quarter Corner of said Section, thence:
- 10) North 88° 43' 14" West a distance of 702.05 feet along and to a point on the North Line of said Section 26, thence;
- 11) South 01° 12' 20" West a distance of 2,634.71 feet to a point on the South Line of the Northwest Quarter of said Section 26, thence;
- 12) North 88° 38' 44" West a distance of 1,936.07 feet along the South Line of the Northwest Quarter of Section 26, to the West Quarter Corner of said Section 26, thence;
- 13) North 01° 12' 20" East along the West Line of said Section 26, a distance of 2,632.17 feet to the TRUE POINT OF BEGINNING.

Said Parcel 2 contains 200.9 acres, more or less.

:



X.



Kern Water Bank Authority Kern County

# **CERTIFICATE OF ACCEPTANCE**

THIS IS TO CERTIFY that the interest in real property conveyed by the deed, dated October 2, 1997, from KERN WATER BANK AUTHORITY, a joint powers authority to the STATE OF CALIFORNIA, is hereby accepted by the undersigned officer on behalf of the State of California, pursuant to authority conferred by authorization of the Wildlife Conservation Board, Department of Fish and Game, Natural Resources Agency, State of California, adopted on November 7, 1996, and the grantee consents to the recordation thereof by its duly authorized officer.

I hereby certify that all conditions for exemption have been complied with and this document is exempt from Department of General Services approval.

WILDLIFE CONSERVATION BOARD

By:

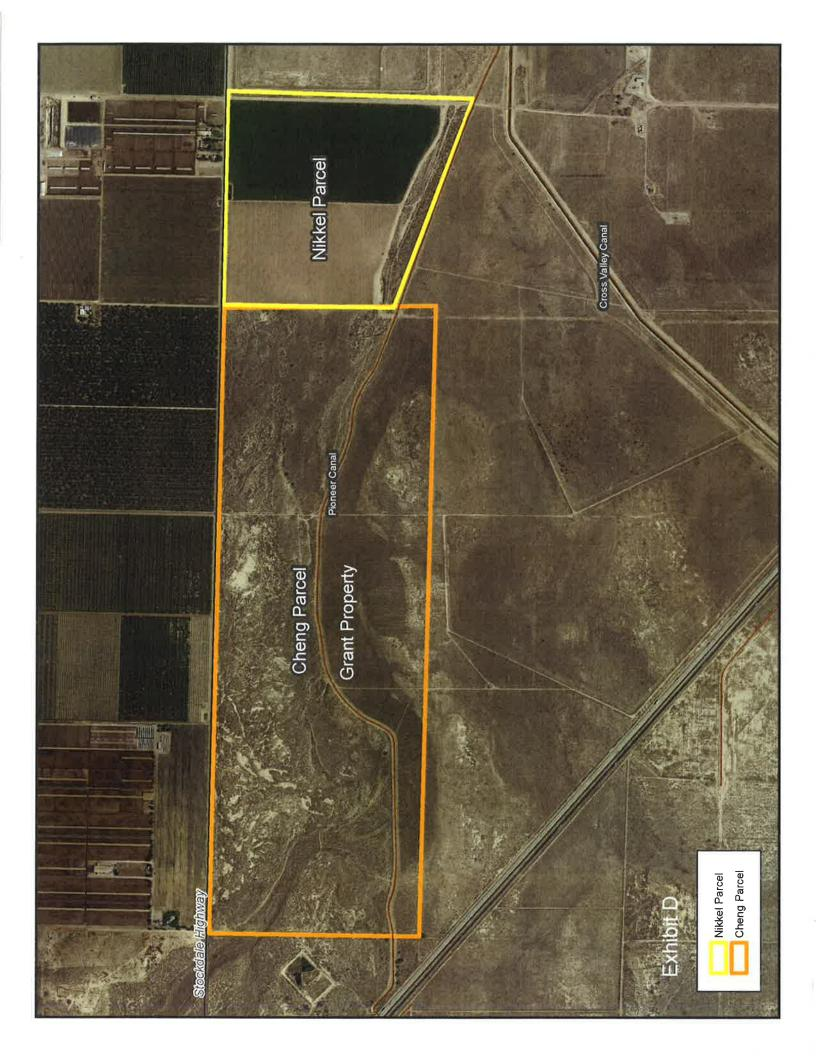
(authorized signatory)

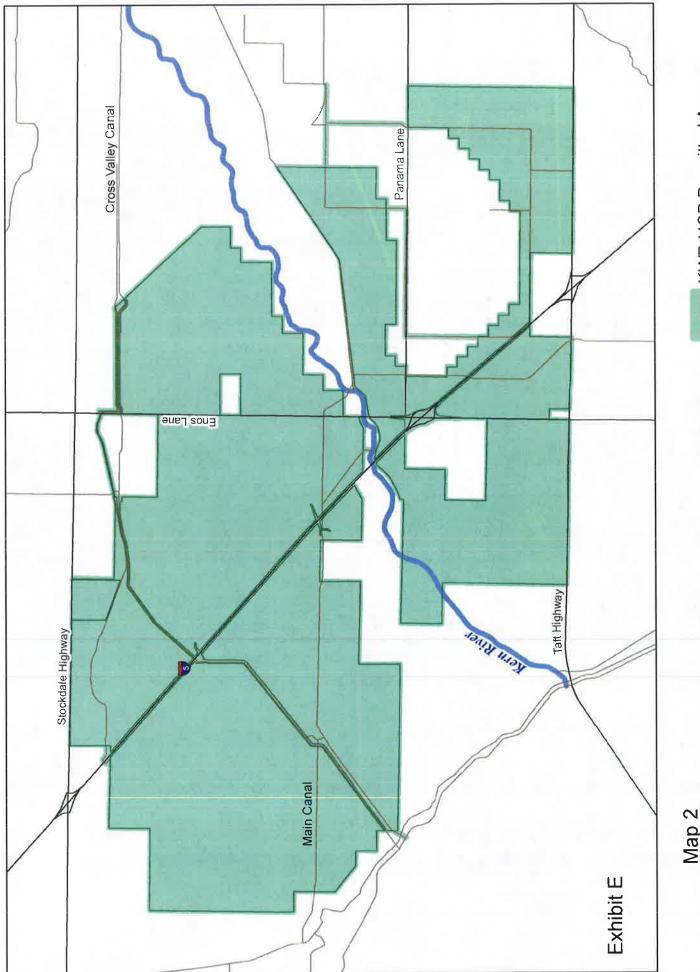
STATE OF CALIFORNIA Natural Resources Agency Department of Fish and Game

By:

John P. Donnelly Executive Director Wildlife Conservation Board

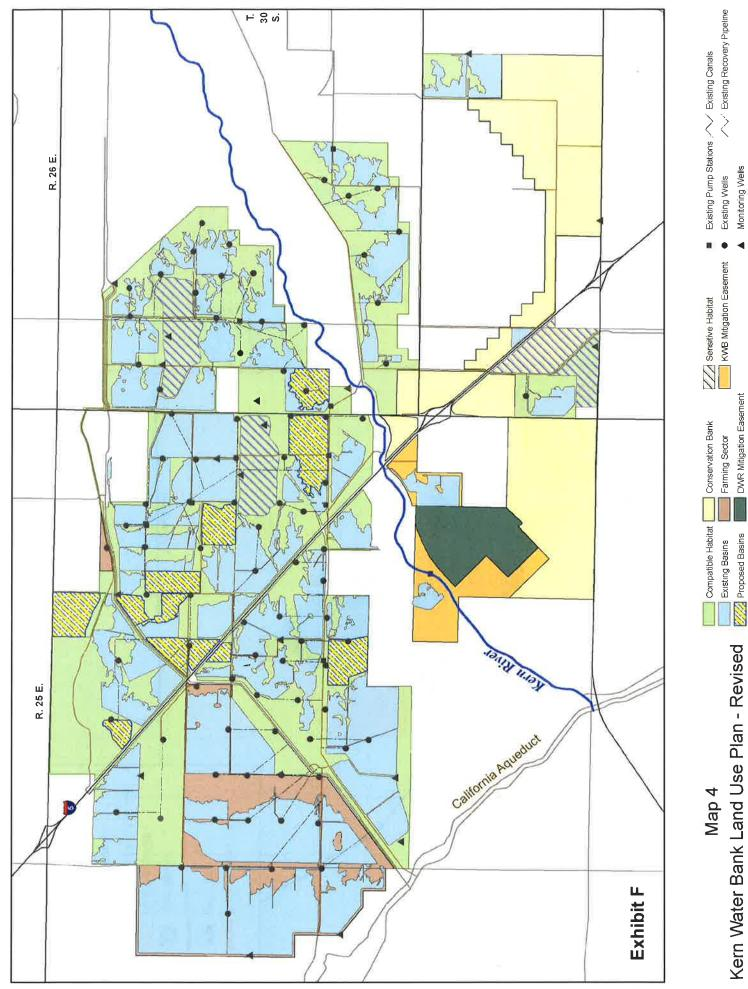
429/2011 Date:

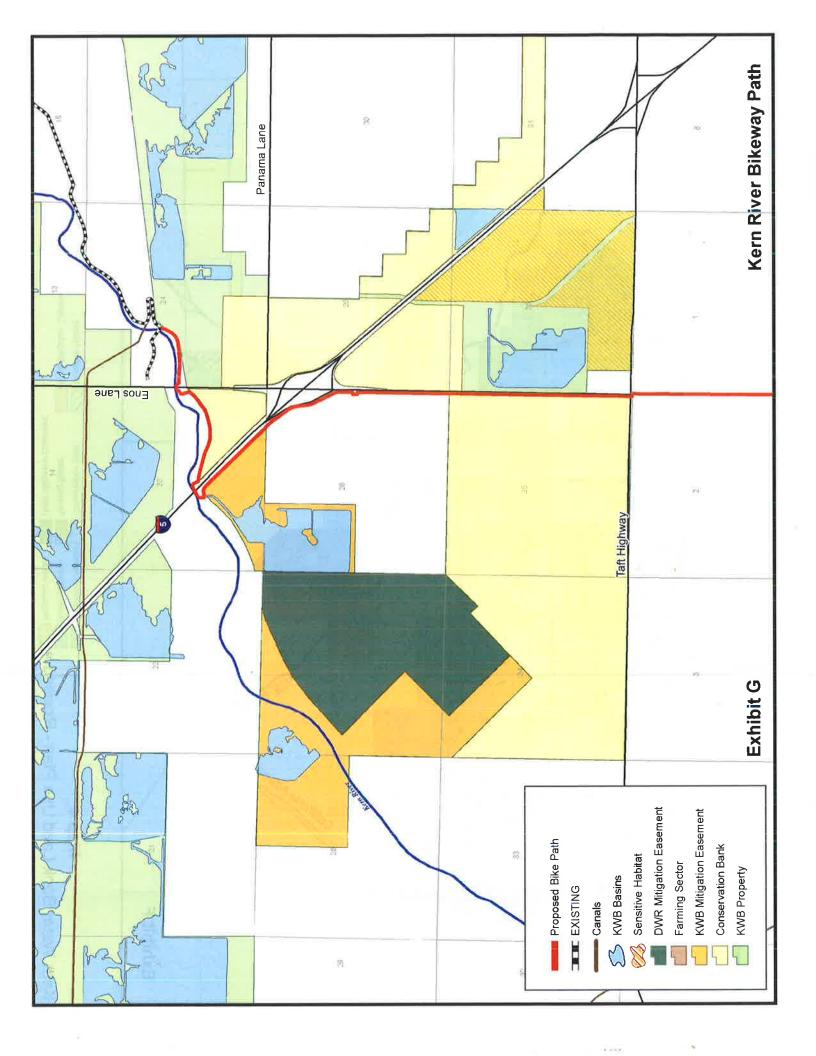




KWB HCP Permitted Area

Map 2 Permit Area - Revised





# **Appendix B**

# Exhibit H to Implementation Agreement - Minimization of Impacts Requirements



This page intentionally left blank.

#### Exhibit H to Implementation Agreement

#### **Minimization of Impacts Requirements**

1. Biological Monitor

A qualified biologist shall monitor all ground-disturbing activities prior and during construction in the Sensitive Habit Sector and will oversee measures undertaken to reduce Incidental Take of Covered Species.

#### 2. Construction Practices

#### a. KWBA Oversight

During construction a representative of the company with the authority to assure compliance with these Required Management obligations, and adequately trained to understand the obligations imposed hereby and to notice the presence of Covered Species shall be present on the construction site at all times that construction work is ongoing.

#### b. Delineation of Disturbance Areas Prior and during construction

KWBA shall clearly delineate disturbance area boundaries by stakes, flagging, or by reference to terrain features, as directed by the Department and the Service, to minimize degradation or loss of adjacent wildlife habitats during operation.

#### c. Signage

Prior and during construction, KWBA shall post signs and/or place fencing around construction sites to restrict access of vehicles and equipment unrelated to site operations.

#### d. Resource Agency Notification

At least 20 working days prior to initiating ground disturbance for project facilities in designated salvage/relocation areas, KWBA shall notify the Fresno Field Office of the Department and the Sacramento Field Office of the Service of their intention to begin construction activities at a specific location and on a specific date. The Agencies will have 10 working days to notify the KWBA of their intention to salvage or relocate Covered Species in the construction area. If KWBA is notified, they will wait an additional five days to allow the salvage/relocation to take place.

#### e. Salvage and Relocation

KWBA will allow time and access to the Service and/or the Department, or their designees, to relocate Covered Species, at the Resource Agencies' expense, from construction areas prior to disturbance of areas that have been identified by the Resource Agencies as having known populations of the Covered Species they wish to salvage or relocate.

#### f. Construction Site Review

All construction pipes, culverts, or similar structures with a diameter of three inches or greater that are stored at a construction site on the Kern Water Bank for one or more overnight periods shall be thoroughly inspected for trapped kit foxes and other animals before the subject pipe is subsequently buried, capped, or otherwise used or moved in any way. Pipes laid in trenches overnight shall be capped. If during construction a kit fox or other animal is discovered inside a pipe, that section of pipe will not be moved or, if necessary, will be moved only once to remove it from the path of construction activity until the animal has escaped.

#### g. Employee Orientation

An employee orientation program for construction crews, and others who will work on-site during construction, shall be conducted and shall consist of a brief consultation in which persons knowledgeable in endangered species biology and legislative protection explain endangered species concerns. The education program shall include a discussion of the biology of the Covered Species, the habitat needs of these species, their status under FESA and CESA, and measures being taken for the protection of these species and their habitats as a part of the project. The orientation program will be conducted on a as needed basis prior to any new employees commencing work on the Kern Water Bank. Every two years or at the beginning of construction for the Supply/Recovery canal a refresher course will be conducted for employees previously trained. A fact sheet conveying this information shall also be prepared for distribution to all employees. Upon completion of the orientation, employees shall sign a form stating that they attended the program and understand all protection measures. These forms shall be filed at KWBA's offices and shall be accessible by the Department and the Service.

#### h. Standards for Construction of Concrete Canals

Concrete lined canals will have a side slope of 1.5 to 1 or less and the sides will have a concrete finish which will assist in the escape of animals. If canals are determined by the Department or the Service to be substantial impediments to kit fox movement, plank or pipe crossings will be provided across concrete canals in areas identified by the Resource Agencies as having high kit fox activity.

#### i. Standards for Construction of Earthen Canals

Earthen canals will have a side slope of 1.5 to 1 or less. With the exception of the supply/recovery canal, interconnected earthen canals may be as wide as 40 feet. If canals are determined by the Department or the Service to be substantial impediments to kit fox movement, plank or pipe crossings will be provided across the canals in areas identified by the Resource Agencies as having high kit fox activity.

#### 3. On-Going Practices

#### a. Equipment Storage

All equipment storage and parking during site development and operation shall be confined to the construction site or to previously disturbed off-site areas that are not habitat for covered species.

#### b. Traffic Control

KWBA's project representative shall establish and issue traffic restraints and signs to minimize temporary disturbances. All construction related vehicle traffic shall be restricted to established roads, construction areas, storage areas, and staging and parking areas. Project related vehicles shall observe a 25 MPH speed limit in all project areas except on county roads and state and federal highways.

#### c. Food Control

All food-related trash items such as wrappers, cans, bottles, and food scraps generated both during construction and during subsequent facility operation shall be disposed of in closed containers and shall be regularly removed from the site. Food items may attract kit foxes onto a project site, consequently exposing such animals to increased risk of injury or mortality.

#### d. Dog Control

To prevent harassment or mortality of kit foxes or destruction of kit fox dens or predation on this species, no domestic dogs or cats, other than hunting dogs, shall be permitted on-site.

#### e. Pesticide Use

Use of rodenticides and herbicides on the site shall be permitted only in accordance with the Vegetation Management Plan approved by the Department and the Service or if such use is otherwise approved by the Department and the Service on a case-by-case basis. This is necessary to prevent primary or secondary poisoning of Covered Species utilizing adjacent habitats, and the depletion of prey upon which kit foxes depend.

#### 4. Project Representatives

KWBA shall designate a specific individual as a contact representative between KWBA, the Service, and the Department to oversee compliance with protection measures detailed in this Exhibit. KWBA shall provide written notification of the contact representative to the Department and the Service within 30 days of issuance of the Section 10(a) Permit and Section 2081/2835 Management Authorization. Written notification shall also be provided by KWBA to the Department and the Service in the event that the designee is changed.

#### 5. Notification Regarding Dead, Injured or Entrapped Listed Animals

Any employee who kills or injures a San Joaquin kit fox, blunt-nosed leopard lizard, Tipton kangaroo rat, San Joaquin antelope squirrel, or other Covered Species listed as a threatened or endangered animal under FE SA or CESA, or who finds any such animal either dead, injured, or entrapped shall report the incident immediately to KWBA's representative who shall, in turn, report the incident or finding to the Service and the Department. In the event that such observations are of entrapped animals, escape ramps or structures shall be installed immediately to allow the animal(s) to escape unimpeded. In the event that such observations are of injured or dead animals, KWBA shall immediately notify the Service and the Department by telephone or other expedient means. KWBA shall then provide formal notification to the Service, and the Department, in writing, within three working days of the finding of any such animal(s). Written notification shall include the date, time, location, and circumstances of the incident. The Service contact for this information shall be the Chief, Endangered Species Division, Sacramento Field Office. The Department contact shall be the Environmental Services Supervisor at the San Joaquin Valley-Southern Sierra Region Headquarters. The Service or the Department will be notified if any other animal which is otherwise a Covered Species is found dead or injured.

#### 6. Construction of Supply/Recovery Canal

Within sixty days prior to the construction of the supply/recovery canal within the zone marked within the Map of the Kern Water Bank, KWBA shall conduct a limited survey within the area of the Kern Water Bank which will be affected by that construction, with the sole goal of identifying potential San Joaquin kit fox dens and/or burrows occupied by burrowing owls. KWBA shall contact the Service and the Department pursuant to the salvage procedures set forth above if any kit fox dens are found.

#### 7. Fully-Protected Species

KWBA, the Service and the Department recognize that certain species found on the Kern Water Bank, including the blunt-nosed leopard lizard, have certain special statutory protections ("Fully-Protected Species") pursuant to sections 3511, 4700,5050 and 5515 of the California Fish and Game Code (the "Fully Protected Species Statutes"). The Department agrees that compliance by KWBA with the following procedures shall constitute compliance with the Fully Protected Species Statutes: (A) KWBA will review with the Resource Agencies all actions which risk causing the Take of a Fully-Protected Species prior to engaging in any such action. (B) KWBA will review the project site, adjacent area and existing survey information to determine the likelihood of the presence of Fully-Protected Species. (C) If the review indicates the presence of Fully-Protected Species in the project site or adjacent area, KWBA will engage in project-specific measures to assure that no Take of such Fully-Protected Species occurs. Measures include monitoring, avoidance, hand excavation and relocation, trapping, enclosures, inspection of trenches, project timing, and modification of project site disturbance areas. Any relocation, trapping or other activity which would be considered a "take" of the species under CESA shall be done either by the Service or at the direction of the Service by individuals who possess their own incidental take permits for scientific purposes from the Service.

# Appendix C

# Vegetation Monitoring Program Observation Monitoring Sites and Livestock Grazing Summary for the Kern Water Bank



This page intentionally left blank.

# 2019 Vegetation Monitoring Program Observation Monitoring Sites and Livestock Grazing Summary for the Kern Water Bank



SUBMITTED TO: KernWater Bank Authority

PREPARED BY:



June 10, 2020

# 2019 VEGETATION MONITORING PROGRAM OBSERVATION MONITORING SITES AND LIVESTOCK GRAZING SUMMARY for the KERN WATER BANK

Submitted to:

Kern Water Bank Authority 1620 Mill Rock Way, Suite 500 Bakersfield, CA 93311

Prepared by:

South Valley Biology Consulting LLC 4900 California Avenue, Suite 201B Bakersfield, CA 93309

June 10, 2020

# Vegetation Monitoring Program Observation Monitoring Sites and Livestock Grazing Summary

### INTRODUCTION

The Kern Water Bank (KWB) vegetation monitoring program consists of eight permanently established vegetation Observation Monitoring Sites (OMS), each one located in a representative habitat on the KWB (e.g., canal, ditch, pond, uplands, old farm lands, and conservation lands). The locations of monitoring sites have been unchanged since their establishment in the late 1990's. Their locations are shown in Figure 1. The primary purpose of monitoring these sites is to provide a qualitative evaluation and documentation of the dynamic nature of the vegetation on the KWB. Data collected, and observations made at the monitoring sites are used to help guide vegetation management decisions, particularly in regards to livestock grazing strategies in an attempt to help improve and maintain habitat quality, control invasive plants, and to facilitate the application of successful adaptive management strategies for the KWB.

# METHODS

All eight of the vegetation monitoring sites are visited each quarter by one or two biologists. The biologists collect data such as the observed plant and animal species, basic weather conditions, general vegetation conditions, and other pertinent information. Lastly, photographs from all four cardinal directions (North, East, West, and South) are taken to provide a visual representation of the conditions encountered at each site. The only modification made to the photographic methodology is when recharge is occurring and an OMS site is inundated, making it unfeasible to access the site. In these cases, a single photograph is taken showing the OMS location post. This approach has resulted in many years of successive photographic data that help to illustrate the dynamic nature of the KWB. The data collected from each observation monitoring site is provided as Attachment 1.

# **RESULTS AND DISCUSSION**

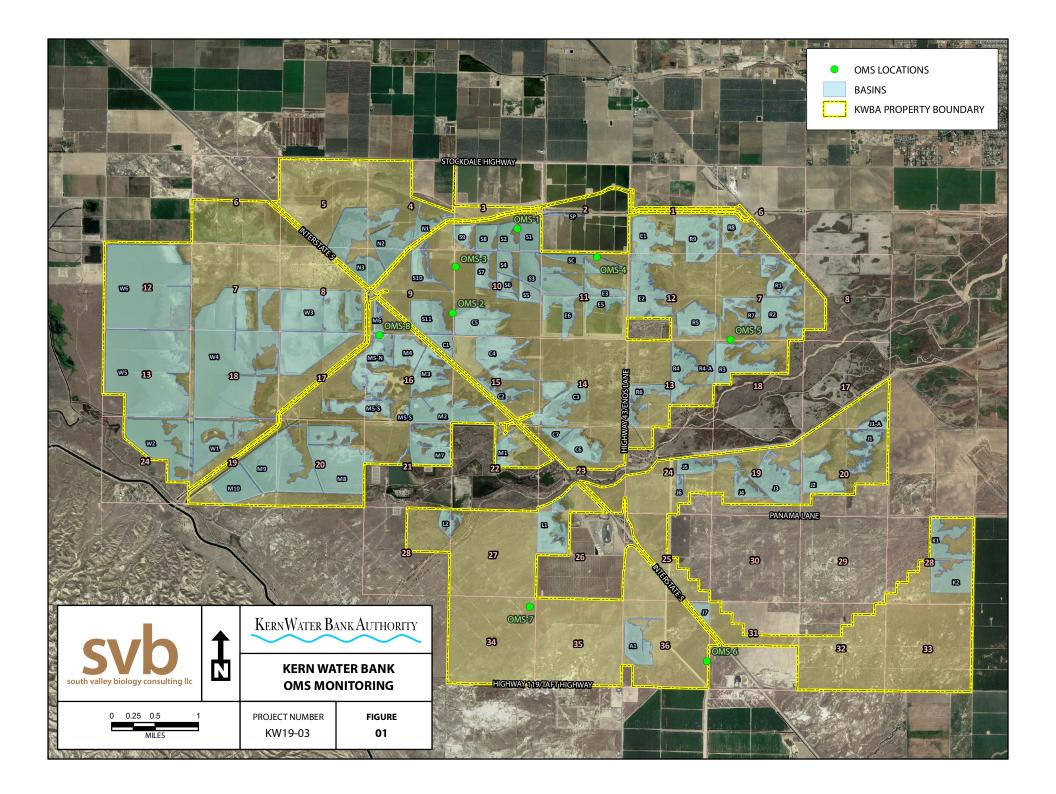
Rainfall during the 2019 rain year (October 1, 2018 – September 30, 2019) for the KWB and surrounding vicinity was approximately 7.82 inches, which represents a sharp increase (98%) from the 2018 rain year that brought just 3.95 inches. The long-term average rainfall for the Bakersfield area is approximately 6.12 inches annually, making the 2019 rain year nearly 122% of the long term average. Due to the abundant rainfall and also because the KWB was still in a ground water recharge cycle, the KWB lands experienced significant primary production which in turn led to vigorous plant growth in most areas. Cattle were used in all areas at the beginning of January and throughout most of the remaining part of the year in most areas to help thin out some of this growth and help open up the habitats. Photographs 1 - 3 show a nice progression of how the OMS 5 area within the Compatible Habitat sector in the River Area experienced

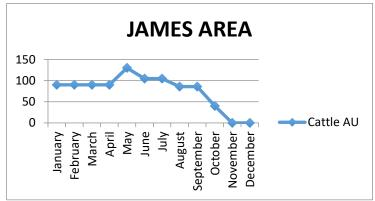
substantial early growth from the abundant rains and how the cattle were effective at helping to control the growth so that the area was made much more suitable for species such as the federal and State endangered Tipton kangaroo rat (*Dipodomys nitratoides nitratoides*). Additionally, this area has traditionally been a frequent victim of Russian thistle (*Salsola tragus*) infestations; however, as Photographs 1 - 3 illustrate, the area did not experience any such infestation in 2019. Many active kangaroo rat burrows were seen throughout the third and fourth quarters at this OMS 5 area.

In addition to the abundant herbaceous growth produced from the abundant precipitation during the 2018 - 2019 rain year, the KWB was still undergoing significant recharge activities during 2019. Whenever there is abundant water present during a recharge cycle, there is always an explosion of vegetation that occurs within the recharge pond basins as they begin to dry. This growth can continue for several weeks or even months. In anticipation to these conditions manifesting themselves in 2019, cattle grazing was continued throughout all of the latter part of the 2019 season and into 2020. Figures 2 - 8 provide graphic representations of the number of cattle, expressed as Animal Units (AU, defined as one adult cow and her calf) that were present during each month in areas that were grazed in 2019. Cattle grazing was used in all areas of the KWB in 2019 to help remove the dense growth of vegetation in the pond basins and other areas resulting from the above-normal precipitation and a robust ground water recharge cycle. Photographs 4 -6 provide an illustration of the S2 Groundwater Recharge Basin where OMS 1 is located. As can be seen in the photographs, the vegetation gets progressively taller and more dense as the basin begins to dry, especially into the third and fourth quarters of the year. Sometimes these conditions can provide breeding habitats for mosquitoes if there will be another recharge cycle the following season if the vegetation is not first controlled while the basins are dry. Cattle are helpful in this endeavor; however, cattle alone do not normally provide sufficient control in most cases and other adaptive management techniques such as mowing in some of the more densely effected basins is necessary to achieve adequate control.

The battle against Russian thistle infestations is a frequent effort at the KWB. There is always some degree of infestation of this noxious weed in at least some areas of the KWB in most years. Although there were areas of infestation in 2019, there was a noticeable improvement from 2018 in many areas. In 2019, infestations appeared to be more closely related to areas of disturbance along roadways and fence lines, with substantially less stands of this species in the upland habitats at the KWB. Photographs 7 and 8 from OMS 7 within the Conservation Bank in the South Area provide an example of Russian thistle along the roads, but largely absent from the surrounding grassland habitat.

In conclusion, the 2018 – 2019 rain year was a mostly well balanced seasonal input that helped to provide the foundation for healthy and vigorous plant growth to the benefit of all wildlife at the KWB. Despite some late-season rains in May and June, adaptive management techniques along with good stewardship of the land helped minimize the adverse effects that often result in opportunistic summer weeds such as Russian thistle dominating the landscape. The 2019 season was an exceptional year for wildlife species at the KWB.







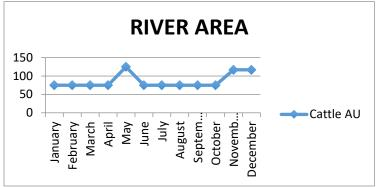


Figure 3. Cattle AU for the River Area during 2019.

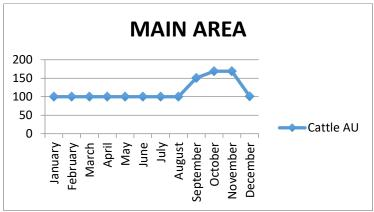


Figure 4. Cattle AU for the Main Area during 2019.

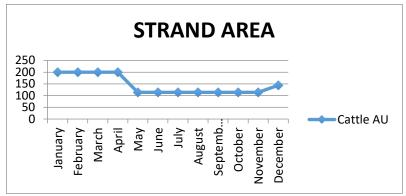


Figure 5. Cattle AU for the Strand Area during 2019.

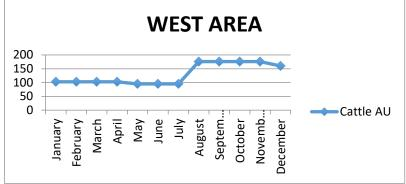


Figure 6. Cattle AU for the West Area during 2019.

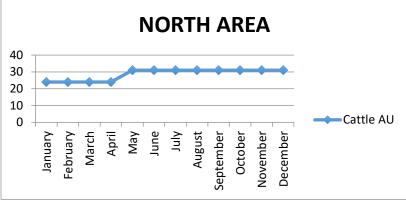
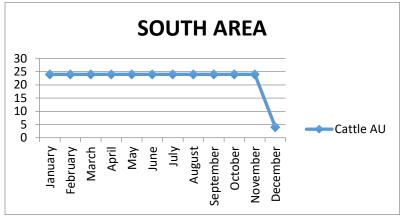
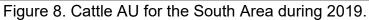


Figure 7. Cattle AU for the North Area during 2019.







# Photograph 1.

Vegetation conditions at OMS 5 in the Compatible Habitat sector of the River Area on May 29, 2019 showing the abundant herbaceous vegetation growth from abundant winter and spring rainfall.



### Photograph 2.

Same site as Photograph 1 on September 5, 2019 showing improved conditions from cattle grazing. Area has numerous active kangaroo rat burrows.



# Photograph 3.

Same site as Photographs 1 and 2 on December 5, 2019 showing open habitat with abundant kangaroo rat burrows and germinating herbaceous plants.



Photograph 4.

OMS 1 site in the S2 Recharge Pond as it appeared on May 29, 2019. The pond is still inundated from groundwater recharge, but the water is infiltrating and the surface is drying.



# Photograph 5.

Same area as in photograph 4 as it appeared on September 5, 2019. Area is very densely vegetated with a wide variety of herbaceous plants. The site is still wet at the surface, but rapidly drying.



Photograph 6.

Same area as in Photograph 5 as it appeared on December 5, 2019 showing the drying vegetation in the pond basin and evidence of cattle grazing and trampling which aids in controlling mosquito breeding habitats.



# Photograph 7.

OMS 7 site the Conservation Bank within the South area as it appeared on September 5, 2019. Note the Russian thistle plants along the roadway only, and a relative lack of Russian thistle in the surrounding grassland habitat.



### Photograph 8.

Same area as shown in Photographs 7 as it appeared on December 2, 2019 showing the Russian thistle still limited primarily to the roadway edge and the open grassland habitats surrounding the area nearly free of all Russian thistle plants.

# ATTACHMENT 1

Kern Water Bank 2019 Observation Monitoring Site Program Observations

#### LOCATION INFORMATION

LOCATION: OMS-1 SECTION: 3 TOWNSHIP/RANGE: 30S/25E COORDINATES (CA5-NAD83): 6181490, 2313744 NUMBER OF ACRES: 40 VEGETATION TYPE: EMERGENT WETLAND SPECIES PRESENT SITE TYPE: POND BASIN/POND LITTORAL ZONES

	SURVEY DATE: 03/13/2019	NORTH	EAST	SOUTH	WEST
	TIME: 10:00 AM				
	MONITOR(S): J. JONES, Z. BRISCO				
~	RAINFALL TO DATE: 3.88 IN				the second se
벁	WIND DIRECTION: N				and the state of the second
R	WIND VELOCITY: 4.1 MPH				we we we
٦,	TEMPERATURE: 54.7 F			e 2	the state of the s
ST QUARTER	HUMIDITY: 41.4%				Consulta and the
ST					The second second second
-	NOTES: PARTIALLY FLOODED.				
	WILDLIFE PRESENT: COTTONTAIL, MO				
	PLANTS PRESENT: AMSINCKIA MENZIE			HIRSCHFELDIA INCANA, MEL	LOTUS INDICA, RUMEX
	CRISPUS, SALIX GOODDINGII, TYPHA LA	TIFOLIA, XANTHIUM STRUMAR	IUM.		
		NORTH	EAST	SOUTH	WEST
	SURVEY DATE: 05/29/2019	North		500111	WEST
					4
e	MONITOR(S): J. JONES				
Ë	RAINFALL TO DATE: 7.57 IN			1	1 4 5 W 1 4 4 4 4 4 4 4 4 4 4 4 4 4 4 4 4 4 4
R	WIND DIRECTION: NW WIND VELOCITY: 1.5 MPH				A CONTRACTOR OF A CONTRACTOR O
U N	TEMPERATURE: 80.0 F				and the second second second
Ø	HUMIDITY: 37.3%				and the second
2ND QUARTER					
2	NOTES: SITE IS FLOODED.				
	WILDLIFE PRESENT: CALIFORNIA GROUP	ND SQUIRREL, GREAT EGRET. REC	-WINGED BLACKBIRD.		
	PLANTS PRESENT: CONYZA COULTERI,			MUS TRITICOIDES, MELILOT	JS INDICA, POLYPOGON
	MONSPELIENSIS, RUMEX CRISPUS, SALI				
		NODTU		COLITY	WECT
	SURVEY DATE: 09/05/2019	NORTH	EAST	SOUTH	WEST
	TIME: 11:35 AM				
~	MONITOR(S): J. JONES				the state of the second
Ē	RAINFALL TO DATE: 7.82 IN				
R	WIND DIRECTION: NW				The second states and the
A	WIND VELOCITY: 1.5 MPH				A State of the
QUARTER	TEMPERATURE: 89.0 F				A BATTANAL T
	HUMIDITY: 44.8%				
3RD	NOTES: SITE IS FLOODED.				
	WILDLIFE PRESENT: LOGGERHEAD SHR	IKE, GLOSSY IBIS, GREAT FGRET	Γ. RAVEN.		
	PLANTS PRESENT: BIDENS SP., CONYZA			LEOCHARIS MACROSTACHYA	, GNAPHALIUM PALUSTRE.
	HELIANTHUS ANNUUS, JUNCUS BALTICU				
			FACT	SOUTH	WEST
		NODTU			WEST
	SURVEY DATE: 12/05/2019	NORTH	EAST	3001H	
	TIME: 11:08 AM	NORTH	EAST	30011	
~	TIME: 11:08 AM MONITOR(S): J. JONES	NORTH	EAST	30011	A
ER	TIME: 11:08 AM MONITOR(S): J. JONES RAINFALL TO DATE: 7.82 IN	NORTH		30011	Stores.
	TIME: 11:08 AM MONITOR(S): J. JONES RAINFALL TO DATE: 7.82 IN WIND DIRECTION: NW	NORTH	EAST	30011	
	TIME: 11:08 AM MONITOR(S): J. JONES RAINFALL TO DATE: 7.82 IN WIND DIRECTION: NW WIND VELOCITY: 2.0 MPH	NORTH		30011	
	TIME: 11:08 AM MONITOR(S): J. JONES RAINFALL TO DATE: 7.82 IN WIND DIRECTION: NW WIND VELOCITY: 2.0 MPH TEMPERATURE: 64.6 F	NORTH		30011	
	TIME: 11:08 AM MONITOR(S): J. JONES RAINFALL TO DATE: 7.82 IN WIND DIRECTION: NW WIND VELOCITY: 2.0 MPH	NORTH	EASI	JOIN	
4TH QUARTER	TIME: 11:08 AM MONITOR(S): J. JONES RAINFALL TO DATE: 7.82 IN WIND DIRECTION: NW WIND VELOCITY: 2.0 MPH TEMPERATURE: 64.6 F HUMIDITY: 66.8%	NORTH		JOIN	
	TIME: 11:08 AM MONITOR(S): J. JONES RAINFALL TO DATE: 7.82 IN WIND DIRECTION: NW WIND VELOCITY: 2.0 MPH TEMPERATURE: 64.6 F HUMIDITY: 66.8% NOTES:			John	
	TIME: 11:08 AM MONITOR(S): J. JONES RAINFALL TO DATE: 7.82 IN WIND DIRECTION: NW WIND VELOCITY: 2.0 MPH TEMPERATURE: 64.6 F HUMIDITY: 66.8% NOTES: WILDLIFE PRESENT: RED-TAILED HAWK	K, WHITE-CROWNED SPARROW.			
	TIME: 11:08 AM MONITOR(S): J. JONES RAINFALL TO DATE: 7.82 IN WIND DIRECTION: NW WIND VELOCITY: 2.0 MPH TEMPERATURE: 64.6 F HUMIDITY: 66.8% NOTES:	C, WHITE-CROWNED SPARROW. SIS, CYPERUS SP., ELEOCHARIS J	MACROSTACHYA, HELIANTH	US ANNUUS, LYTHRUM CALI	



#### **KERN WATER BANK 2019 VEGETATION MONITORING PROGRAM SITE OBSERVATIONS** LOCATION INFORMATION LOCATION: OMS-2 SECTION: 9 TOWNSHIP/RANGE: 30S/25E COORDINATES (CA5-NAD83): 6177540, 2308574 NUMBER OF ACRES: >1 VEGETATION TYPE: EMERGENT WETLAND SPECIES PRESENT/MOSTLY DOMINATED BY ANNUAL GRASSES AND WEEDS SITE TYPE: DITCH BANK/DITCH BOTTOM SURVEY INFORMATION AND PHOTOGRAPHS NORTH EAST SOUTH WEST SURVEY DATE: 03/13/2019 TIME: 09:30 AM MONITOR(S): J. JONES RAINFALL TO DATE: 3.88 IN QUARTER WIND DIRECTION: N WIND VELOCITY: 1.3 MPH TEMPERATURE: 60.8 F HUMIDITY: 37.8% S NOTES: FLOODED. WILDLIFE PRESENT: MALLARD. PLANTS PRESENT: AMSINCKIA MENZIESII, BROMUS RUBENS, ERODIUM CICUTARIUM, HIRSCHFELDIA INCANA, HORDEUM MURINUM SSP LEPORINUM, LEYMUS TRITICODES, MELILOTUS INDICA, RUMEX CRISPUS, SALIX GOODDINGII, SCHISMUS ARABICUS, SISYMBRIUM IRIO. NORTH EAST SOUTH WEST SURVEY DATE: 05/31/2019 TIME: 11:55 AM MONITOR(S): J. JONES QUARTER RAINFALL TO DATE: 7.57 IN WIND DIRECTION: NW WIND VELOCITY: 3.8 MPH TEMPERATURE: 79.1 F HUMIDITY: 41.1% 2ND ( NOTES: WILDLIFE PRESENT: RAVEN, RED-WINGED BLACKBIRD. PLANTS PRESENT: ATRIPLEX SERENANA, ELEOCHARIS MACROSTACHYA, HELIANTHUS ANNUUS, HELIOTROPIUM CURASSAVICUM, HIRSCHFELDIA INCANA, LEYMUS TRITICOIDES, MELILOTUS INDICA, RUMEX CRISPUS, SALIX GOODDINGII. NORTH EAST SOUTH WEST SURVEY DATE: 09/05/2019 TIME: 10:33 AM MONITOR(S): J. JONES OUARTER RAINFALL TO DATE: 7.82 IN WIND DIRECTION: NW WIND VELOCITY: 3.5 MPH TEMPERATURE: 90.2 F HUMIDITY: 36.1% **3RD** NOTES: DITCH IS FLOODED. WILDLIFE PRESENT: GREAT EGRET. PLANTS PRESENT: BASSIA HYSSOPIFOLIA, BIDENS SP., CONYZA CANADENSIS, HELIANTHUS ANNUUS, HELIOTROPIUM CURASSAVICUM, JUNCUS BALTICUS, LEYMUS TRITICOIDES, LUDWIGIA PEPLOIDES, LYTHRUM CALIFORNICUM, POLYGONUM LAPATHIFOLIUM, SALIX GOODDINGII. NORTH EAST SOUTH WEST SURVEY DATE: 12/05/2019 TIME: 11:26 AM MONITOR(S): J. JONES RAINFALL TO DATE: 7.82 IN QUARTER WIND DIRECTION: -WIND VELOCITY: 0.0 MPH TEMPERATURE: 68.1 F HUMIDITY: 61.1% 4TH NOTES: WILDLIFE PRESENT: LOGGERHEAD SHRIKE, NORTHERN HARRIER, RAVEN, WHITE-CROWNED SPARROW. PLANTS PRESENT: BASSIA HYSSOPIFOLIA, BIDENS SP., CONYZA CANADENSIS, CONYZA COULTERI, CYPERUS SP., HELIANTHUS ANNUUS, HIRSCHFELDIA INCANA, ISOCOMA ACRADENIA, JUNCUS BALTICUS, LEYMUS TRITICOIDES, MELILOTUS INDICA, RUMEX CRISPUS, SALIX GOODDINGII, XANTHIUM STRUMARIUM.



#### LOCATION INFORMATION

LOCATION: OMS-3 SECTION: 10 TOWNSHIP/RANGE: 30S/25E COORDINATES (CA5-NAD83): 6177656, 2311449 NUMBER OF ACRES: 80 VEGETATION TYPE: MOSTLY DOMINATED BY ANNUAL GRASSES AND WEEDS/DOMINATED BY RUSSIAN THISTLE AND/OR PRICKLY LETTUCE SITE TYPE: UPLAND-OLD FARM FIELD

	SURVEY DATE: 03/13/2019	NORTH	EAST	SOUTH	WEST
	TIME: 09:20 AM				
~	MONITOR(S): Z. BRISCO			Ŧ	
臣	RAINFALL TO DATE: 3.88 IN	Ŧ	the state of the s	and a second of the	
RT	WIND DIRECTION: N	Will Land		the second se	
A	WIND VELOCITY: 2.2 MPH	AND REAL PROPERTY OF THE REAL PROPERTY OF	a superior and the second second	The second second second second	and the second se
2	TEMPERATURE: 58.7 F	" Hart of a start of the second start of the start of the second start of the	A STREET STREET	and the second se	The second states and the second states
ST QUARTER	HUMIDITY: 93.3%	A Strange Stranger 1	and the second	and the second s	The state of particular
1S					
	NOTES: KANGAROO RAT ACTIVITY. WILDLIFE PRESENT: RAVEN, RED-WING				
	PLANTS PRESENT: AMSINCKIA MENZI				
	PARVIFLORA, SCHISMUS ARABICUS, SI			THEEDIA INCANA, EASTHEND	A CALII ONNICA, MALVA
	SURVEY DATE: 05/31/2019	NORTH	EAST	SOUTH	WEST
	TIME: 11:45 AM				
	MONITOR(S): J. JONES				
2	RAINFALL TO DATE: 7.57 IN			in the second second	
끹	WIND DIRECTION: NW		and affer any color and any color and a second at the seco		and the second sec
Ľ.	WIND VELOCITY: 4.7 MPH	and the second se	and the second se	And the second s	and the second se
٦,	TEMPERATURE: 78.4 F	a second s		the stand of the second stand	A STATE OF A
Ø	HUMIDITY: 40.8%			and the second	and the second s
2ND QUARTER	<b>HOMIDITI:</b> 40.870				and the second s
2	NOTES: MODERATE AMOUNT OF KAN	GABOO BAT BUBBOWS			
	WILDLIFE PRESENT:				
	PLANTS PRESENT: AMSINCKIA MENZI	ESII, BROMUS RUBENS, HELIANT	HUS ANNUUS, HIRSCHFELD	IA INCANA, HORDEUM MURII	NUM SSP. LEPORINUM.
	SCHISMUS ARABICUS.				
	SURVEY DATE: 09/05/2019	NORTH	EAST	SOUTH	WEST
	SURVEY DATE: 09/05/2019 TIME: 10:51 AM	NORTH	EAST	SOUTH	WEST
		NORTH	EAST	SOUTH	WEST
R	TIME: 10:51 AM	NORTH	EAST	SOUTH	WEST
RTER	TIME: 10:51 AM MONITOR(S): J. JONES	NORTH	EAST	SOUTH	WEST
ARTER	TIME: 10:51 AM MONITOR(S): J. JONES RAINFALL TO DATE: 7.82 IN	NORTH	EAST	SOUTH	WEST
QUARTER	TIME: 10:51 AM MONITOR(S): J. JONES RAINFALL TO DATE: 7.82 IN WIND DIRECTION: N	NORTH	EAST	SOUTH	WEST
QUARTER	TIME: 10:51 AM MONITOR(S): J. JONES RAINFALL TO DATE: 7.82 IN WIND DIRECTION: N WIND VELOCITY: 3.8 MPH	NORTH	EAST	SOUTH	WEST
RD QUARTER	TIME: 10:51 AM MONITOR(S): J. JONES RAINFALL TO DATE: 7.82 IN WIND DIRECTION: N WIND VELOCITY: 3.8 MPH TEMPERATURE: 89.7 F	NORTH	EAST	SOUTH	WEST
3RD QUARTER	TIME: 10:51 AM MONITOR(S): J. JONES RAINFALL TO DATE: 7.82 IN WIND DIRECTION: N WIND VELOCITY: 3.8 MPH TEMPERATURE: 89.7 F HUMIDITY: 32.4% NOTES: GRAZING SHOULD BEGIN DRA	WING DOWN.	EAST	SOUTH	WEST
<b>3RD QUARTER</b>	TIME: 10:51 AM MONITOR(S): J. JONES RAINFALL TO DATE: 7.82 IN WIND DIRECTION: N WIND VELOCITY: 3.8 MPH TEMPERATURE: 89.7 F HUMIDITY: 32.4% NOTES: GRAZING SHOULD BEGIN DRA WILDLIFE PRESENT: RED-TAILED HAW	WING DOWN. K.			WEST
3RD QUARTER	TIME: 10:51 AM MONITOR(S): J. JONES RAINFALL TO DATE: 7.82 IN WIND DIRECTION: N WIND VELOCITY: 3.8 MPH TEMPERATURE: 89.7 F HUMIDITY: 32.4% NOTES: GRAZING SHOULD BEGIN DRA	WING DOWN. K.			WEST
3RD QUARTER	TIME: 10:51 AM MONITOR(S): J. JONES RAINFALL TO DATE: 7.82 IN WIND DIRECTION: N WIND VELOCITY: 3.8 MPH TEMPERATURE: 89.7 F HUMIDITY: 32.4% NOTES: GRAZING SHOULD BEGIN DRA WILDLIFE PRESENT: RED-TAILED HAW	WING DOWN. K.			WEST
3RD QUARTER	TIME: 10:51 AM MONITOR(S): J. JONES RAINFALL TO DATE: 7.82 IN WIND DIRECTION: N WIND VELOCITY: 3.8 MPH TEMPERATURE: 89.7 F HUMIDITY: 32.4% NOTES: GRAZING SHOULD BEGIN DRA WILDLIFE PRESENT: RED-TAILED HAW PLANTS PRESENT: AMSINCKIA MENZI	WING DOWN. K. ESII, BROMUS RUBENS, SALSOLA	TRAGUS, SCHISMUS ARABI	CUS, SISYMBRIUM IRIO.	
3RD QUARTER	TIME: 10:51 AM MONITOR(S): J. JONES RAINFALL TO DATE: 7.82 IN WIND DIRECTION: N WIND VELOCITY: 3.8 MPH TEMPERATURE: 89.7 F HUMIDITY: 32.4% NOTES: GRAZING SHOULD BEGIN DRA WILDLIFE PRESENT: RED-TAILED HAW PLANTS PRESENT: AMSINCKIA MENZIN SURVEY DATE: 12/05/2019	WING DOWN. K.			WEST
3RD QUARTER	TIME: 10:51 AM MONITOR(S): J. JONES RAINFALL TO DATE: 7.82 IN WIND DIRECTION: N WIND VELOCITY: 3.8 MPH TEMPERATURE: 89.7 F HUMIDITY: 32.4% NOTES: GRAZING SHOULD BEGIN DRA WILDLIFE PRESENT: RED-TAILED HAW PLANTS PRESENT: AMSINCKIA MENZIN SURVEY DATE: 12/05/2019 TIME: 12:05 PM	WING DOWN. K. ESII, BROMUS RUBENS, SALSOLA	TRAGUS, SCHISMUS ARABI	CUS, SISYMBRIUM IRIO.	
	TIME: 10:51 AM MONITOR(S): J. JONES RAINFALL TO DATE: 7.82 IN WIND DIRECTION: N WIND VELOCITY: 3.8 MPH TEMPERATURE: 89.7 F HUMIDITY: 32.4% NOTES: GRAZING SHOULD BEGIN DRA WILDLIFE PRESENT: RED-TAILED HAW PLANTS PRESENT: RED-TAILED HAW PLANTS PRESENT: AMSINCKIA MENZIN SURVEY DATE: 12/05/2019 TIME: 12:05 PM MONITOR(S): J. JONES	WING DOWN. K. ESII, BROMUS RUBENS, SALSOLA	TRAGUS, SCHISMUS ARABI	CUS, SISYMBRIUM IRIO.	
8	TIME: 10:51 AM MONITOR(S): J. JONES RAINFALL TO DATE: 7.82 IN WIND DIRECTION: N WIND VELOCITY: 3.8 MPH TEMPERATURE: 89.7 F HUMIDITY: 32.4% NOTES: GRAZING SHOULD BEGIN DRA WILDLIFE PRESENT: RED-TAILED HAW PLANTS PRESENT: AMSINCKIA MENZIO SURVEY DATE: 12/05/2019 TIME: 12:05 PM MONITOR(S): J. JONES RAINFALL TO DATE: 7.82 IN	WING DOWN. K. ESII, BROMUS RUBENS, SALSOLA	TRAGUS, SCHISMUS ARABI	CUS, SISYMBRIUM IRIO.	
8	TIME: 10:51 AM MONITOR(S): J. JONES RAINFALL TO DATE: 7.82 IN WIND DIRECTION: N WIND VELOCITY: 3.8 MPH TEMPERATURE: 89.7 F HUMIDITY: 32.4% NOTES: GRAZING SHOULD BEGIN DRA WILDLIFE PRESENT: RED-TAILED HAW PLANTS PRESENT: AMSINCKIA MENZIO SURVEY DATE: 12/05/2019 TIME: 12:05 PM MONITOR(S): J. JONES RAINFALL TO DATE: 7.82 IN WIND DIRECTION: -	WING DOWN. K. ESII, BROMUS RUBENS, SALSOLA	TRAGUS, SCHISMUS ARABI	CUS, SISYMBRIUM IRIO.	
8	TIME: 10:51 AM MONITOR(S): J. JONES RAINFALL TO DATE: 7.82 IN WIND DIRECTION: N WIND VELOCITY: 3.8 MPH TEMPERATURE: 89.7 F HUMIDITY: 32.4% NOTES: GRAZING SHOULD BEGIN DRA WILDLIFE PRESENT: RED-TAILED HAW PLANTS PRESENT: AMSINCKIA MENZIU SURVEY DATE: 12/05/2019 TIME: 12:05 PM MONITOR(S): J. JONES RAINFALL TO DATE: 7.82 IN WIND DIRECTION: - WIND VELOCITY: 0.0 MPH	WING DOWN. K. ESII, BROMUS RUBENS, SALSOLA	TRAGUS, SCHISMUS ARABI	CUS, SISYMBRIUM IRIO.	
8	TIME: 10:51 AM MONITOR(S): J. JONES RAINFALL TO DATE: 7.82 IN WIND DIRECTION: N WIND VELOCITY: 3.8 MPH TEMPERATURE: 89.7 F HUMIDITY: 32.4% NOTES: GRAZING SHOULD BEGIN DRA WILDLIFE PRESENT: RED-TAILED HAW PLANTS PRESENT: AMSINCKIA MENZIU SURVEY DATE: 12/05/2019 TIME: 12:05 PM MONITOR(S): J. JONES RAINFALL TO DATE: 7.82 IN WIND DIRECTION: - WIND VELOCITY: 0.0 MPH TEMPERATURE: 0.0 F	WING DOWN. K. ESII, BROMUS RUBENS, SALSOLA	TRAGUS, SCHISMUS ARABI	CUS, SISYMBRIUM IRIO.	
8	TIME: 10:51 AM MONITOR(S): J. JONES RAINFALL TO DATE: 7.82 IN WIND DIRECTION: N WIND VELOCITY: 3.8 MPH TEMPERATURE: 89.7 F HUMIDITY: 32.4% NOTES: GRAZING SHOULD BEGIN DRA WILDLIFE PRESENT: RED-TAILED HAW PLANTS PRESENT: AMSINCKIA MENZIU SURVEY DATE: 12/05/2019 TIME: 12:05 PM MONITOR(S): J. JONES RAINFALL TO DATE: 7.82 IN WIND DIRECTION: - WIND VELOCITY: 0.0 MPH	WING DOWN. K. ESII, BROMUS RUBENS, SALSOLA	TRAGUS, SCHISMUS ARABI	CUS, SISYMBRIUM IRIO.	
8	TIME: 10:51 AM MONITOR(S): J. JONES RAINFALL TO DATE: 7.82 IN WIND DIRECTION: N WIND VELOCITY: 3.8 MPH TEMPERATURE: 89.7 F HUMIDITY: 32.4% NOTES: GRAZING SHOULD BEGIN DRA WILDLIFE PRESENT: RED-TAILED HAW PLANTS PRESENT: AMSINCKIA MENZII SURVEY DATE: 12/05/2019 TIME: 12:05 PM MONITOR(S): J. JONES RAINFALL TO DATE: 7.82 IN WIND DIRECTION: - WIND VELOCITY: 0.0 MPH TEMPERATURE: 0.0 F HUMIDITY: 0.0%	WING DOWN. K. ESII, BROMUS RUBENS, SALSOLA	TRAGUS, SCHISMUS ARABI	CUS, SISYMBRIUM IRIO.	
	TIME: 10:51 AM MONITOR(S): J. JONES RAINFALL TO DATE: 7.82 IN WIND DIRECTION: N WIND VELOCITY: 3.8 MPH TEMPERATURE: 89.7 F HUMIDITY: 32.4% NOTES: GRAZING SHOULD BEGIN DRA WILDLIFE PRESENT: RED-TAILED HAW PLANTS PRESENT: RED-TAILED HAW PLANTS PRESENT: AMSINCKIA MENZI SURVEY DATE: 12/05/2019 TIME: 12:05 PM MONITOR(S): J. JONES RAINFALL TO DATE: 7.82 IN WIND DIRECTION: - WIND VELOCITY: 0.0 MPH TEMPERATURE: 0.0 F HUMIDITY: 0.0% NOTES: CONSTRUCTION IS ONGOING.	WING DOWN. K. ESII, BROMUS RUBENS, SALSOLA	TRAGUS, SCHISMUS ARABI	CUS, SISYMBRIUM IRIO.	
8	TIME: 10:51 AM MONITOR(S): J. JONES RAINFALL TO DATE: 7.82 IN WIND DIRECTION: N WIND VELOCITY: 3.8 MPH TEMPERATURE: 89.7 F HUMIDITY: 32.4% NOTES: GRAZING SHOULD BEGIN DRA WILDLIFE PRESENT: RED-TAILED HAW PLANTS PRESENT: RED-TAILED HAW PLANTS PRESENT: AMSINCKIA MENZI SURVEY DATE: 12/05/2019 TIME: 12:05 PM MONITOR(S): J. JONES RAINFALL TO DATE: 7.82 IN WIND DIRECTION: - WIND VELOCITY: 0.0 MPH TEMPERATURE: 0.0 F HUMIDITY: 0.0% NOTES: CONSTRUCTION IS ONGOING. WILDLIFE PRESENT:	WING DOWN. K. ESII, BROMUS RUBENS, SALSOLA	TRAGUS, SCHISMUS ARABI	CUS, SISYMBRIUM IRIO.	
8	TIME: 10:51 AM MONITOR(S): J. JONES RAINFALL TO DATE: 7.82 IN WIND DIRECTION: N WIND VELOCITY: 3.8 MPH TEMPERATURE: 89.7 F HUMIDITY: 32.4% NOTES: GRAZING SHOULD BEGIN DRA WILDLIFE PRESENT: RED-TAILED HAW PLANTS PRESENT: RED-TAILED HAW PLANTS PRESENT: AMSINCKIA MENZI SURVEY DATE: 12/05/2019 TIME: 12:05 PM MONITOR(S): J. JONES RAINFALL TO DATE: 7.82 IN WIND DIRECTION: - WIND VELOCITY: 0.0 MPH TEMPERATURE: 0.0 F HUMIDITY: 0.0% NOTES: CONSTRUCTION IS ONGOING.	WING DOWN. K. ESII, BROMUS RUBENS, SALSOLA	TRAGUS, SCHISMUS ARABI	CUS, SISYMBRIUM IRIO.	



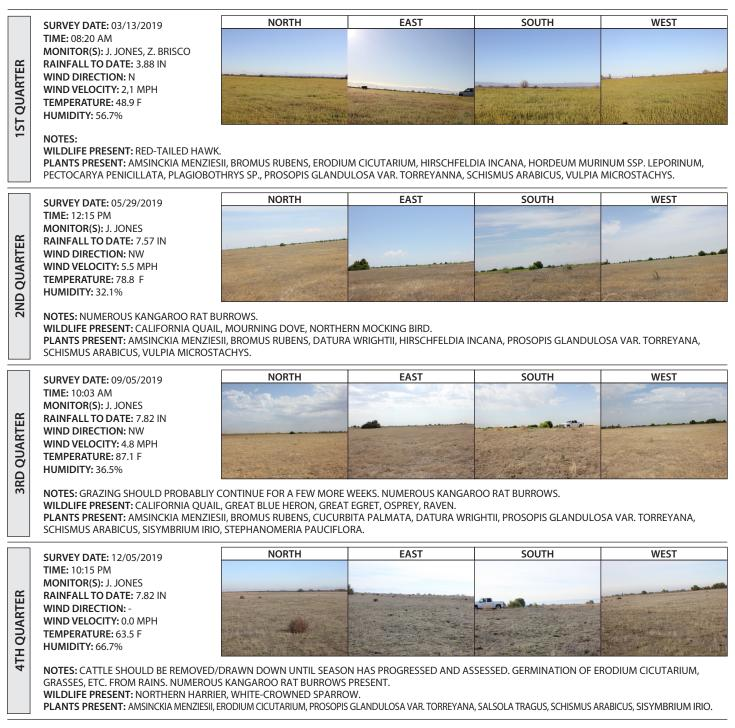
SEC TOV COC NUI VEC	CATION: OMS-4 TION: 11 VNSHIP/RANGE: 305/25E ORDINATES (CA5-NAD83): 6186254, 2 MBER OF ACRES: 10 GETATION TYPE: MOSTLY DOMINATED E TYPE: DITCH BANK/DITCH BOTTOM		WEEDS/NON-NATIVE PL	ANTS	
		SURVEY INFORMATION	ON AND PHOTOGRA	<b>NPHS</b>	
1ST QUARTER	SURVEY DATE: 03/13/2019 TIME: 08:40 AM MONITOR(S): J. JONES, Z. BRISCO RAINFALL TO DATE: 3.88 IN WIND DIRECTION: N WIND VELOCITY: 0.8 MPH TEMPERATURE: 58.9 F HUMIDITY: 37.5% NOTES: FLOODED.	NORTH	EAST	SOUTH	WEST
	WIDDIFE PRESENT: AMERICAN COOT, PLANTS PRESENT: ERODIUM CICTARIU PECTOCARYA PENICILLATA, RUMEX CRI	M, HORDEUM MURINUM SSP. LI		., LUDWIGIA PEPLOIDES, MELILC	DTUS INDICA,
2ND QUARTER	SURVEY DATE: 05/29/2019 TIME: 12:40 PM MONITOR(S): J. JONES RAINFALL TO DATE: 7.57 IN WIND DIRECTION: W WIND VELOCITY: 2.5 MPH TEMPERATURE: 79.1 F HUMIDITY: 33.4% NOTES: FLOODED. WILDLIFE PRESENT: MALLARD, RED-WI PLANTS PRESENT: ELEOCHARIS MACRO		EAST	SOUTH	WEST
3RD QUARTER	SURVEY DATE: 09/05/2019 TIME: 12:08 AM MONITOR(S): J. JONES RAINFALL TO DATE: 7.82 IN WIND DIRECTION: NW WIND VELOCITY: 3.8 MPH TEMPERATURE: 92.5 F HUMIDITY: 32.6% NOTES: FLOODED. WILDLIFE PRESENT: PLANTS PRESENT: BIDENS SP., CYPERU STRUMARIUM.	S SP., HELIANTHUS ANNUUS, LE	EAST	SOUTH	WEST
4TH QUARTER	SURVEY DATE: 12/05/2018 TIME: 10:48 PM MONITOR(S): J. JONES RAINFALL TO DATE: 7.82 IN WIND DIRECTION: - WIND VELOCITY: 0.0 MPH TEMPERATURE: 64.7 F HUMIDITY: 61.6% NOTES: FLOODED. WILDLIFE PRESENT: AMERICAN COOT, PLANTS PRESENT: BIDENS SP., CONYZA C TRITICOIDES, MALVA PARVIFLORA, MELILOTU	ANADENSIS, CONYZA COULTERI, CY	PERUS SP., HIRSCHFELDIA INC.		

LOCATION INFORMATION



#### LOCATION INFORMATION

LOCATION: OMS-5 SECTION: 7 TOWNSHIP/RANGE: 305/26E COORDINATES (CA5-NAD83): 6194387, 2306947 NUMBER OF ACRES: 50 VEGETATION TYPE: MOSTLY DOMINATED BY ANNUAL GRASSES AND WEEDS/NON-NATIVE PLANTS/RUDERAL VEGETATION SITE TYPE: UPLAND-OLD FARM FIELDS





#### LOCATION INFORMATION LOCATION: OMS-6 SECTION: 36 TOWNSHIP/RANGE: 30S/25E COORDINATES (CA5-NAD83): 6192992, 2287399 NUMBER OF ACRES: 160 VEGETATION TYPE: MIXED ANNUAL GRASSLAND WITH SCATTERED SHRUBS/SCATTERED SHRUBS-BARE SOIL SITE TYPE: UPLAND-SENSITIVE HABITAT

	SURVEY DATE: 03/13/2019	NORTH	EAST	SOUTH	WEST
TER	TIME: 10:40 AM MONITOR(S): J. JONES, Z. BRISCO RAINFALL TO DATE: 3.88 IN WIND DIRECTION: N			Î.	a a set us
ST QUARTER	WIND VELOCITY: 3.1 MPH TEMPERATURE: 62.1 F HUMIDITY: 28.4%				
1	NOTES: SAN JOAQUIN KIT FOX SCAT PR WILDLIFE PRESENT: LOGGERHEAD SHR PLANTS PRESENT: AMSINCKIA MENZIES LEPORINUM, LASTHENIA CALIFORNIA, L	IKE, WESTERN MEADOWLARK III, ATRIPLEX POLYCARPA, BRO	OMUS RUBENS, ERODIUM CIO		
	SURVEY DATE: 05/31/2019	NORTH	EAST	SOUTH	WEST
ER	TIME: 11:10 AM MONITOR(S): J. JONES RAINFALL TO DATE: 7.57 IN			T.	
ART	WIND DIRECTION: W WIND VELOCITY: 5.4 MPH		and the state	STO AND	an a construction of
2ND QUARTER	TEMPERATURE: 80.8 F HUMIDITY: 40.3%				and the second s
21	NOTES: KANGAROO RAT BURROWS PRE WILDLIFE PRESENT: CLIFF SWALLOW, L PLANTS PRESENT: AMSINCKIA MENZIES SCHISMUS ARABICUS, VULPIA MICROST	OGGERHEAD SHRIKE, WESTEI III, ATRIPLEX POLYCARPA, BRO		ANDULOSA VAR. TORREYAN	A, SCHISMUS ARABICUS,
	SURVEY DATE: 09/05/2019	NORTH	EAST	SOUTH	
				-	WEST
	TIME: 08:45 AM			All and the second second	WEST
ER	TIME: 08:45 AM MONITOR(S): J. JONES RAINFALL TO DATE: 7.82 IN				WEST
ARTER	TIME: 08:45 AM MONITOR(S): J. JONES		50-0		WEST
RD QUARTER	TIME: 08:45 AM MONITOR(S): J. JONES RAINFALL TO DATE: 7.82 IN WIND DIRECTION: -		San Marine San		WEST
3RD QUARTER	TIME: 08:45 AM MONITOR(S): J. JONES RAINFALL TO DATE: 7.82 IN WIND DIRECTION: - WIND VELOCITY: 0.0 MPH TEMPERATURE: 85.5 F	IKE, RAVEN.			
3RD QUARTER	TIME: 08:45 AM MONITOR(S): J. JONES RAINFALL TO DATE: 7.82 IN WIND DIRECTION: - WIND VELOCITY: 0.0 MPH TEMPERATURE: 85.5 F HUMIDITY: 37.1% NOTES: AREA WOULD BENEFIT FROM GI WILDLIFE PRESENT: LOGGERHEAD SHRI PLANTS PRESENT: AMSINCKIA MENZIES	IKE, RAVEN.			
3RD QUARTER	TIME: 08:45 AM MONITOR(S): J. JONES RAINFALL TO DATE: 7.82 IN WIND DIRECTION: - WIND VELOCITY: 0.0 MPH TEMPERATURE: 85.5 F HUMIDITY: 37.1% NOTES: AREA WOULD BENEFIT FROM GI WILDLIFE PRESENT: LOGGERHEAD SHR PLANTS PRESENT: AMSINCKIA MENZIES GLANDULOSA VAR. TORREYANA. SURVEY DATE: 12/02/2019 TIME: 01:03 PM	IKE, RAVEN. III, ATRIPLEX POLYCARPA, BRC	DMUS HORDEACEUS, BROMU	US RUBENS, CHAMAESYCE OC	CELLATA, PROSOPIS
3RD	TIME: 08:45 AM MONITOR(S): J. JONES RAINFALL TO DATE: 7.82 IN WIND DIRECTION: - WIND VELOCITY: 0.0 MPH TEMPERATURE: 85.5 F HUMIDITY: 37.1% NOTES: AREA WOULD BENEFIT FROM GI WILDLIFE PRESENT: LOGGERHEAD SHRI PLANTS PRESENT: AMSINCKIA MENZIES GLANDULOSA VAR. TORREYANA. SURVEY DATE: 12/02/2019 TIME: 01:03 PM MONITOR(S): J. JONES RAINFALL TO DATE: 7.82 IN	IKE, RAVEN. III, ATRIPLEX POLYCARPA, BRC	DMUS HORDEACEUS, BROMU	US RUBENS, CHAMAESYCE OC	CELLATA, PROSOPIS
3RD	TIME: 08:45 AM MONITOR(S): J. JONES RAINFALL TO DATE: 7.82 IN WIND DIRECTION: - WIND VELOCITY: 0.0 MPH TEMPERATURE: 85.5 F HUMIDITY: 37.1% NOTES: AREA WOULD BENEFIT FROM GI WILDLIFE PRESENT: LOGGERHEAD SHRI PLANTS PRESENT: AMSINCKIA MENZIES GLANDULOSA VAR. TORREYANA. SURVEY DATE: 12/02/2019 TIME: 01:03 PM MONITOR(S): J. JONES	IKE, RAVEN. III, ATRIPLEX POLYCARPA, BRC	DMUS HORDEACEUS, BROMU	US RUBENS, CHAMAESYCE OC	CELLATA, PROSOPIS
3RD	TIME: 08:45 AM MONITOR(S): J. JONES RAINFALL TO DATE: 7.82 IN WIND DIRECTION: - WIND VELOCITY: 0.0 MPH TEMPERATURE: 85.5 F HUMIDITY: 37.1% NOTES: AREA WOULD BENEFIT FROM GI WILDLIFE PRESENT: LOGGERHEAD SHRI PLANTS PRESENT: AMSINCKIA MENZIES GLANDULOSA VAR. TORREYANA. SURVEY DATE: 12/02/2019 TIME: 01:03 PM MONITOR(S): J. JONES RAINFALL TO DATE: 7.82 IN WIND DIRECTION: -	IKE, RAVEN. III, ATRIPLEX POLYCARPA, BRC	DMUS HORDEACEUS, BROMU	US RUBENS, CHAMAESYCE OC	CELLATA, PROSOPIS
4TH QUARTER 3RD QUARTER	TIME: 08:45 AM MONITOR(S): J. JONES RAINFALL TO DATE: 7.82 IN WIND DIRECTION: - WIND VELOCITY: 0.0 MPH TEMPERATURE: 85.5 F HUMIDITY: 37.1% NOTES: AREA WOULD BENEFIT FROM GI WILDLIFE PRESENT: LOGGERHEAD SHRI PLANTS PRESENT: AMSINCKIA MENZIES GLANDULOSA VAR. TORREYANA. SURVEY DATE: 12/02/2019 TIME: 01:03 PM MONITOR(S): J. JONES RAINFALL TO DATE: 7.82 IN WIND DIRECTION: - WIND VELOCITY: 0.0 MPH TEMPERATURE: 74.4 F	IKE, RAVEN. SII, ATRIPLEX POLYCARPA, BRO NORTH ENT RAINS. ONLY A FEW KAN SPARROW.	DMUS HORDEACEUS, BROMU EAST	US RUBENS, CHAMAESYCE OC SOUTH	CELLATA, PROSOPIS



#### LOCATION INFORMATION

LOCATION: OMS-7 SECTION: 34 TOWNSHIP/RANGE: 30S/25E COORDINATES (CA5-NAD83):612246, 2290740 NUMBER OF ACRES: 160 VEGETATION TYPE: MOSTLY DOMINATED BY ANNUAL GRASSES AND WEEDS SITE TYPE: UPLAND-SENSITIVE HABITAT/UPLAND-OLD FARM FIELDS

	SURVEY DATE: 03/13/2019 TIME: 10:15 AM	NORTH	EAST	SOUTH	WEST
	MONITOR(S): J. JONES, Z. BRISCO	A		-	-
ST QUARTER	RAINFALL TO DATE: 3.88 IN WIND DIRECTION: N		A day		I management of the second
AR	WIND VELOCITY: 0.7 MPH	and the second s		A BARRAN	all half the same of the part that the same
Ω	TEMPERATURE: 64.7 F	W Margaret Margaret Margaret	Contraction of the last		Contraction of the second
Ĕ	HUMIDITY: 33.2%	And the second second second	and the second second second second	And the second se	and the second
13	NOTES: MODERATE AMOUNT OF KAN	GAROO RAT BURROWS.			
	WILDLIFE PRESENT: PLANTS PRESENT: AMSINCKIA MENZIE				
	PLANTS PRESENT. AMISINCKIA MENZIE		LENIA IASIOF HOLA, LAST H	EINIA CALIFORINIA, SCHISIVIOS	
		NORTH	EAST	SOUTH	WEST
	SURVEY DATE: 05/31/2019 TIME: 10:30 AM				
	MONITOR(S): J. JONES				T
ER	RAINFALL TO DATE: 7.57 IN	A			I manufe Malantania
<b>L</b> R1	WIND DIRECTION: W WIND VELOCITY: 1.3 MPH	R	and the second strangeling and	Ballo and Ballanda	The second se
5 C	TEMPERATURE: 80.6 F	and the second s			
2ND QUARTER	HUMIDITY: 39.1%	Land and a large Mr.	the second second second	and the second that we want	
2N	NOTES: ABUNDANT KANGAROO RAT B	BURROWS.			
	WILDLIFE PRESENT:				
	PLANTS PRESENT: AMSINCKIA MENZIE	ESII, BROMUS RUBENS, SCHISMI	JS ARABICUS, VULPIA MICR	OSTACHYS.	
				COLITIL	
	SURVEY DATE: 09/05/2019	NORTH	EAST	SOUTH	WEST
	TIME: 09:28 AM	NORTH	EAST	SOUTH	WEST
R	TIME: 09:28 AM Monitor(s): J. Jones	NORTH	EAST	SOUTH	WEST
RTER	TIME: 09:28 AM	NORTH	EAST	SOUTH	WEST
JARTER	TIME: 09:28 AM MONITOR(S): J. JONES RAINFALL TO DATE: 7.82 IN WIND DIRECTION: W WIND VELOCITY: 1.0 MPH	NORTH	EAST	SOUTH	WEST
QUARTER	TIME: 09:28 AM MONITOR(S): J. JONES RAINFALL TO DATE: 7.82 IN WIND DIRECTION: W WIND VELOCITY: 1.0 MPH TEMPERATURE: 86.2 F	NORTH	EAST	SOUTH	WEST
RD QUARTER	TIME: 09:28 AM MONITOR(S): J. JONES RAINFALL TO DATE: 7.82 IN WIND DIRECTION: W WIND VELOCITY: 1.0 MPH TEMPERATURE: 86.2 F HUMIDITY: 39.4%			SOUTH	WEST
3RD QUARTER	TIME: 09:28 AM MONITOR(S): J. JONES RAINFALL TO DATE: 7.82 IN WIND DIRECTION: W WIND VELOCITY: 1.0 MPH TEMPERATURE: 86.2 F HUMIDITY: 39.4% NOTES: MANY ACTIVE KANGAROO RAT	F BURROWS. RECOMMAND TO	CONTINUE GRAZING.	SOUTH	WEST
<b>3RD QUARTER</b>	TIME: 09:28 AM MONITOR(S): J. JONES RAINFALL TO DATE: 7.82 IN WIND DIRECTION: W WIND VELOCITY: 1.0 MPH TEMPERATURE: 86.2 F HUMIDITY: 39.4%	F BURROWS. RECOMMAND TO RAVEN, SIDE-BLOTCHED LIZA	CONTINUE GRAZING. RD.		
3RD QUARTER	TIME: 09:28 AM MONITOR(S): J. JONES RAINFALL TO DATE: 7.82 IN WIND DIRECTION: W WIND VELOCITY: 1.0 MPH TEMPERATURE: 86.2 F HUMIDITY: 39.4% NOTES: MANY ACTIVE KANGAROO RAT WILDLIFE PRESENT: AMERICAN CROW	F BURROWS. RECOMMAND TO RAVEN, SIDE-BLOTCHED LIZA	CONTINUE GRAZING. RD.		
3RD QUARTER	TIME: 09:28 AM MONITOR(S): J. JONES RAINFALL TO DATE: 7.82 IN WIND DIRECTION: W WIND VELOCITY: 1.0 MPH TEMPERATURE: 86.2 F HUMIDITY: 39.4% NOTES: MANY ACTIVE KANGAROO RAT WILDLIFE PRESENT: AMERICAN CROW	F BURROWS. RECOMMAND TO RAVEN, SIDE-BLOTCHED LIZA	CONTINUE GRAZING. RD.		
3RD QUARTER	TIME: 09:28 AM MONITOR(S): J. JONES RAINFALL TO DATE: 7.82 IN WIND DIRECTION: W WIND VELOCITY: 1.0 MPH TEMPERATURE: 86.2 F HUMIDITY: 39.4% NOTES: MANY ACTIVE KANGAROO RAT WILDLIFE PRESENT: AMERICAN CROW PLANTS PRESENT: AMERICAN CROW SURVEY DATE: 12/02/2019 TIME: 12:25 AM	F BURROWS. RECOMMAND TO A RAVEN, SIDE-BLOTCHED LIZA ISII, BROMUS RUBENS, DATURA	CONTINUE GRAZING. RD. WRIGHTII, SALSOLA TRAGU	JS, SCHISMUS ARABICUS, SISYI	MBRIUM IRIO.
R 3RD	TIME: 09:28 AM MONITOR(S): J. JONES RAINFALL TO DATE: 7.82 IN WIND DIRECTION: W WIND VELOCITY: 1.0 MPH TEMPERATURE: 86.2 F HUMIDITY: 39.4% NOTES: MANY ACTIVE KANGAROO RAT WILDLIFE PRESENT: AMERICAN CROW PLANTS PRESENT: AMERICAN CROW PLANTS PRESENT: AMERICAN CROW PLANTS PRESENT: AMERICAN CROW PLANTS PRESENT: AMERICAN CROW	F BURROWS. RECOMMAND TO A RAVEN, SIDE-BLOTCHED LIZA ISII, BROMUS RUBENS, DATURA	CONTINUE GRAZING. RD. WRIGHTII, SALSOLA TRAGU	JS, SCHISMUS ARABICUS, SISYI	MBRIUM IRIO.
R 3RD	TIME: 09:28 AM MONITOR(S): J. JONES RAINFALL TO DATE: 7.82 IN WIND DIRECTION: W WIND VELOCITY: 1.0 MPH TEMPERATURE: 86.2 F HUMIDITY: 39.4% NOTES: MANY ACTIVE KANGAROO RAT WILDLIFE PRESENT: AMERICAN CROW PLANTS PRESENT: AMERICAN CROW SURVEY DATE: 12/02/2019 TIME: 12:25 AM	F BURROWS. RECOMMAND TO A RAVEN, SIDE-BLOTCHED LIZA ISII, BROMUS RUBENS, DATURA	CONTINUE GRAZING. RD. WRIGHTII, SALSOLA TRAGU	JS, SCHISMUS ARABICUS, SISYI	MBRIUM IRIO.
R 3RD	TIME: 09:28 AM MONITOR(S): J. JONES RAINFALL TO DATE: 7.82 IN WIND DIRECTION: W WIND VELOCITY: 1.0 MPH TEMPERATURE: 86.2 F HUMIDITY: 39.4% NOTES: MANY ACTIVE KANGAROO RAT WILDLIFE PRESENT: AMERICAN CROW PLANTS PRESENT CROW PLANTS PRESENT CROW PLANTS PRESENT CROW PLANTS PRESEN	F BURROWS. RECOMMAND TO A RAVEN, SIDE-BLOTCHED LIZA ISII, BROMUS RUBENS, DATURA	CONTINUE GRAZING. RD. WRIGHTII, SALSOLA TRAGU	JS, SCHISMUS ARABICUS, SISYI	MBRIUM IRIO.
R 3RD	TIME: 09:28 AM MONITOR(S): J. JONES RAINFALL TO DATE: 7.82 IN WIND DIRECTION: W WIND VELOCITY: 1.0 MPH TEMPERATURE: 86.2 F HUMIDITY: 39.4% NOTES: MANY ACTIVE KANGAROO RAT WILDLIFE PRESENT: AMERICAN CROW PLANTS PRESENT CROW PLANTS PRESENT CROW PLA	F BURROWS. RECOMMAND TO A RAVEN, SIDE-BLOTCHED LIZA ISII, BROMUS RUBENS, DATURA	CONTINUE GRAZING. RD. WRIGHTII, SALSOLA TRAGU	JS, SCHISMUS ARABICUS, SISYI	MBRIUM IRIO.
R 3RD	TIME: 09:28 AM MONITOR(S): J. JONES RAINFALL TO DATE: 7.82 IN WIND DIRECTION: W WIND VELOCITY: 1.0 MPH TEMPERATURE: 86.2 F HUMIDITY: 39.4% NOTES: MANY ACTIVE KANGAROO RAT WILDLIFE PRESENT: AMERICAN CROW PLANTS PRESENT CROW PLANTS PRESENT CROW PLANTS PRESENT CROW PLANTS PRESEN	F BURROWS. RECOMMAND TO A RAVEN, SIDE-BLOTCHED LIZA ISII, BROMUS RUBENS, DATURA	CONTINUE GRAZING. RD. WRIGHTII, SALSOLA TRAGU	JS, SCHISMUS ARABICUS, SISYI	MBRIUM IRIO.
3RD	TIME: 09:28 AM MONITOR(S): J. JONES RAINFALL TO DATE: 7.82 IN WIND DIRECTION: W WIND VELOCITY: 1.0 MPH TEMPERATURE: 86.2 F HUMIDITY: 39.4% NOTES: MANY ACTIVE KANGAROO RAT WILDLIFE PRESENT: AMERICAN CROW PLANTS PRESENT: AMERICAN CROW WIND DIRECTION: - WIND DIRECTION - WIND DIRECTIO	T BURROWS. RECOMMAND TO O , RAVEN, SIDE-BLOTCHED LIZA ESII, BROMUS RUBENS, DATURA	CONTINUE GRAZING. RD. WRIGHTII, SALSOLA TRAGU	JS, SCHISMUS ARABICUS, SISYI	MBRIUM IRIO.
R 3RD	TIME: 09:28 AM MONITOR(S): J. JONES RAINFALL TO DATE: 7.82 IN WIND DIRECTION: W WIND VELOCITY: 1.0 MPH TEMPERATURE: 86.2 F HUMIDITY: 39.4% NOTES: MANY ACTIVE KANGAROO RAT WILDLIFE PRESENT: AMERICAN CROW PLANTS PRESENT: AMERICAN MENZIE SURVEY DATE: 12/02/2019 TIME: 12:25 AM MONITOR(S): J. JONES RAINFALL TO DATE: 7.82 IN WIND DIRECTION: - WIND VELOCITY: 0.0 MPH TEMPERATURE: 70.5 F HUMIDITY: 35.6% NOTES: CATTLE HAVE DONE A GOOD J WILDLIFE PRESENT: AMERICAN KESTR	T BURROWS. RECOMMAND TO , RAVEN, SIDE-BLOTCHED LIZA ESII, BROMUS RUBENS, DATURA	CONTINUE GRAZING. RD. WRIGHTII, SALSOLA TRAGU EAST	JS, SCHISMUS ARABICUS, SISYI	MBRIUM IRIO.
R 3RD	TIME: 09:28 AM MONITOR(S): J. JONES RAINFALL TO DATE: 7.82 IN WIND DIRECTION: W WIND VELOCITY: 1.0 MPH TEMPERATURE: 86.2 F HUMIDITY: 39.4% NOTES: MANY ACTIVE KANGAROO RAT WILDLIFE PRESENT: AMERICAN CROW PLANTS PRESENT: AMERICAN CROW WIND DIRECTION: - WIND DIRECTION - WIND DIRECTIO	T BURROWS. RECOMMAND TO , RAVEN, SIDE-BLOTCHED LIZA ESII, BROMUS RUBENS, DATURA	CONTINUE GRAZING. RD. WRIGHTII, SALSOLA TRAGU EAST	JS, SCHISMUS ARABICUS, SISYI	MBRIUM IRIO.

SECT TOW COO NUM VEG	ATION: OMS-8 TION: 16 /NSHIP/RANGE: 30S/25E /RDINATES (CA5-NAD83): 6173009, 2 /IBER OF ACRES: 40 ETATION TYPE: MOSTLY DOMINATED TYPE: POND BASIN		WEEDS/NON-NATIVE PI	LANTS	
		SURVEY INFORMATI	ION AND PHOTOGRA	<b>APHS</b>	
	SURVEY DATE: 03/13/2019	NORTH	EAST	SOUTH	WEST
ST QUARTER	TIME: 09:45 AM MONITOR(S): J. JONES, Z. BRISCO RAINFALL TO DATE: 3.88 IN WIND DIRECTION: N WIND VELOCITY: 1.6 MPH TEMPERATURE: 62.0 F HUMIDITY: 36.3%				
15	NOTES: FLOODED. WILDLIFE PRESENT: RED-WINGED BLAC PLANTS PRESENT: AMSINCKIA MENZIES POLYGONUM LAPATHIFOLIUM, RUMEX	II, COYZA COULTERI, HELIANT		MURINUM SSP. LEPORINUM, ME	LILOTUS INDICA,
	SURVEY DATE: 05/31/2019	NORTH	EAST	SOUTH	WEST
2ND QUARTER	TIME: 12:15 AM MONITOR(S): J. JONES RAINFALL TO DATE: 7.57 IN WIND DIRECTION: N WIND VELOCITY: 4.6 MPH TEMPERATURE: 81.6 F HUMIDITY: 44.9%				
21	NOTES: WILDLIFE PRESENT: AMERICAN COOT, ( PLANTS PRESENT: HELIANTHUS ANNUU GOODDINGII, TYPHA LATIFOLIA.			OTUS INDICA, POLYPOGON MON	NSPELIENSIS, SALIX
	SURVEY DATE: 09/05/2019	NORTH	EAST	SOUTH	WEST
D QUARTER	TIME: 11:10 AM MONITOR(S): J. JONES RAINFALL TO DATE: 7.82 IN WIND DIRECTION: N WIND VELOCITY: 4.5 MPH TEMPERATURE: 92.3 F HUMIDITY: 30.5%				
3RD	NOTES: SITE IS FLOODED. WILDLIFE PRESENT: KILLDEER, MOURNI PLANTS PRESENT: ALISMA PLANTAGO- LUDWIGIA PEPLOIDES, PHYLA NODIFLO	AQUATICA, AMMAHIA ROBUS			
	SURVEY DATE: 12/05/2019	NORTH	EAST	SOUTH	WEST
4TH QUARTER	TIME: 11:57 PM MONITOR(S): J. JONES RAINFALL TO DATE: 7.82 IN WIND DIRECTION: - WIND VELOCITY: 0.0 MPH TEMPERATURE: 69.1 F HUMIDITY: 55.1%				
4T	NOTES: FLOODED. WILDLIFE PRESENT: AMERICAN COOT, ( PLANTS PRESENT: ALISMA PLANTAGO-AQU LUDWIGIA PEPLOIDES, LYTHRUM CALIFORNICUN	ATICA, BIDENS SP., CYNODON DACT	YLON, CYPERUS SP., ELEOCHARIS	MACROSTACHYA, JUNCUS BALTICUS, I	

Г

This page intentionally left blank.

# Appendix D

# Waterbird, Raptor, and Upland Bird Survey Report for Kern Water Bank



This page intentionally left blank.

# Kern Water Bank

Waterbird, Raptor and Upland Bird Survey Report: October 2011 - May 2020

4 June 2020

# Introduction

The property managed by the Kern Water Bank Authority supports a wealth of native wildlife, especially an abundance of upland birds and raptors attracted to the recharge ponds and/or the upland habitats. In order to document and quantify this natural resource value, John Sterling of Sterling Wildlife Biology conducted bird surveys from late August 2012 to May 2020. These surveys are intended to capture a snapshot of the bird use of the project area during the winter, spring/fall migration and the breeding seasons. The resulting data serve to document the regional importance of habitats on the Kern Water Bank for raptors and upland birds during this period. Most importantly, the data describe the baseline of existing conditions that may be used to inform range management practices with regard to productive bird habitat. This baseline data will be used to measure population trends with range management enhancement and/or unmanaged changes in habitat due to climate conditions.

# Methods

# Survey Methods

For the waterbird surveys, John Sterling visited watered ponds. The survey dates for 2011-12 were 18-19 October, 25- 26 October, 15-16 November, 30 November - 1 December, 13-14 December, 23-25 January, 10-11 February, 28-29, February, 10-11 March, and 8-9 April; for 2017 were 21-22 January, 3-4 February, 23-24 February, 14-15 March, 23-24 March, 1-2 April, 9-10 April, 21-22 April, 3-4 May, 11-12 May, 1 October, 19 October, 2 December; for 2018 were 17 January, 16 February, 20 March; and for 2019 only four visits (1 April, May 29-31, July 9-10 and August 20 2019) due to fluctuations of ponds. Each pond was labeled in the datasheet according to the name on the map provided by the Kern Water Bank Authority. One pond was not marked on the map and was labeled CX for this study. For each pond, Mr. Sterling counted all individuals for species with fewer than one hundred individuals. For species with larger numbers of individuals, he made estimates by counting in increments of ten or one hundred. All watered ponds were visited in all surveys. All data were entered into Microsoft Excel spreadsheets (See attached Appendix A excel file).

For the raptor/Loggerhead Shrike and upland bird surveys, John Sterling visited the sites approximately every two weeks for a total of 191 raptor/Loggerhead Shrike and 155-158 upland bird surveys. The dates of the surveys were approximately every two weeks starting on 31 August 2012 to 27 May 2020, with 3-4 surveys during fall and spring migration months and with breaks in June and July in some years. Raptor/Loggerhead Shrike surveys were conducted in June and July only in 2015—2019. Upland bird surveys were not conducted regularly during much of the summer period as most nesting had been completed by 31 May, and there were few birds remaining on the study area until fall migration began in September. Upland bird surveys were conducted on fixed, transects (Figure 1). Mr. Sterling conducted upland bird surveys by walking transects and recording all birds heard or seen within 200 meters of the transect line. He tabulated the numbers of each species. Transects were 0.25 to 0.5 miles long. For the raptor surveys, Mr. Sterling drove most roads to cover the entire project area and kept running tallies of numbers of individuals of all raptor species and Loggerhead Shrike. All data were compiled onto spreadsheets (See attached Appendix B & C files).

## Descriptions of Upland Bird Survey Transects

The following are brief descriptions of the bird habitat along each of the survey transects including photographs showing conditions on 7 June 2013.

#### Transect A

The transect borders a large canal that is watered and supports a few water birds. As such, it also supports tules and some sunflowers and other ruderal plants along its edge. There are several large willow trees (*Salix sp.*) but the habitat is mostly open, ruderal fields with some tumbleweed cover (*Salsola* sp.). During wet years, the ruderal vegetation is rank and relatively tall (up to 4 ft).



Figure 1. Locations of Upland Bird Survey Transects on the Kern Water Bank



## Transect B

This transect borders a canal that was watered until spring 2012. It supports several willow trees along its banks along with mulefat, thistles and other ruderal vegetation. The fields are dry ponds and support ruderal vegetation.



# Transect C

This transect is a honey mesquite (*Propospis glandulosa*) woodland with some tree tobacco, annual grasses and some ruderal vegetation.



# Transect D

The west side of this transect is a dry pond that is now an open willow woodland with moderate ruderal and annual grassland cover. The east side is a dry pond that is now a ruderal field with low, sparse vegetative cover.



## Transect E

This transect has a honey mesquite woodland on the south side, with some annual grasses, but otherwise little vegetative cover apart from the mesquite. On the north side is a dry pond that is a ruderal field.



# Transect F

This transect is relatively barren with some grasses, forbs and in some years dominated by tumbleweed.



# Transect G

This transect has several honey mesquite shrubs on the east side, but the west side is dominated by saltbush (Atriplex sp.).



# Transect H

This transect has some Fremont cottonwood saplings, along with an open honey mesquite woodland and tall ruderal vegetation on the west side. The east side is a dry pond and now a ruderal field.



#### Transect I

This transect has two small willow trees in a field dominated by tumbleweed on the south side, while the north side is an alfalfa field on property adjacent to the project area.



## Special-Status Species Criteria

In evaluating the potential presence of special-status species, the following criteria were used to determine which species should be included:

- Bird species listed, or proposed for listing, as threatened or endangered under the ESA (50 CFR 17.11 [listed animals], and various notices in the Federal Register [proposed species]);
- bird species that are candidates for possible future listing as threatened or endangered under the ESA (61 FR 40: 7596-7613, February 28, 1996);
- bird species listed, or proposed for listing, by the State of California as threatened or endangered under CESA (14 CCR 670.5);
- bird species that meet the definitions of rare or endangered under CEQA (CEQA Guidelines, Section 15380);
- bird species of special concern to CDFG (CDFG in preparation [birds, Shuford and Gardali 2008];
- bird species fully protected in California (California Fish and Game Code, Section 3511 [birds]; and
- bird species included in CDFG's list of special animals and monitored by the California Natural Diversity Database (CNDDB).

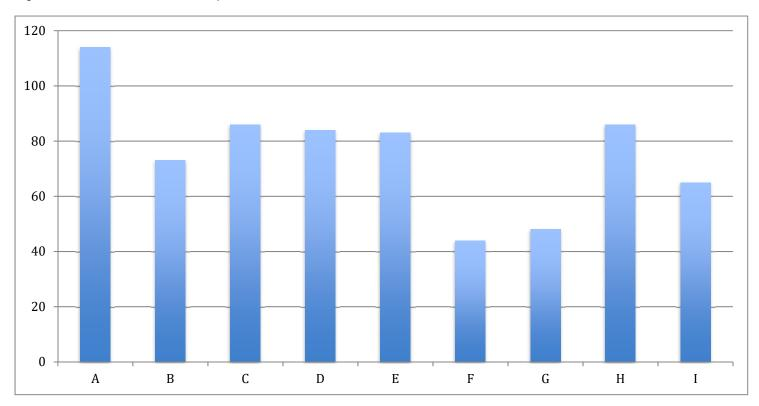
# Results

Two hundred and nineteen species of birds have been recorded thus far at the Kern Water Bank during water bird, upland bird and raptor surveys since this project began in mid October 2011 (Appendix A). Many of those are discussed below or in the previous reports (Sterling Wildlife Biology; 27 April 2012, 9 December 2013, 1 June 2015, 23 May 2016, 11 June 2017, May 2018, and May 2019).

## **Upland Birds**

One hundred and thirty species of birds were detected during the upland bird surveys. Of the nine transects, Transects A, C and H have the largest number of species with one hundred and fourteen, eighty-six and eighty-six, respectively (Figure 2). Although species richness (number of species did not vary greatly over time in each transect, numbers of birds counted fluctuated greatly (Figures 3-12). Transects with the most birds contained mesquite and/or willow trees although Transect I with its grassland and alfalfa harbored large numbers of sparrows during the winter. Each year additional species are found in each transect, so it is likely that more species will continue to be documented.

Figure 2. Cumulative Number of Species Found in Each Transect: 2012-2020



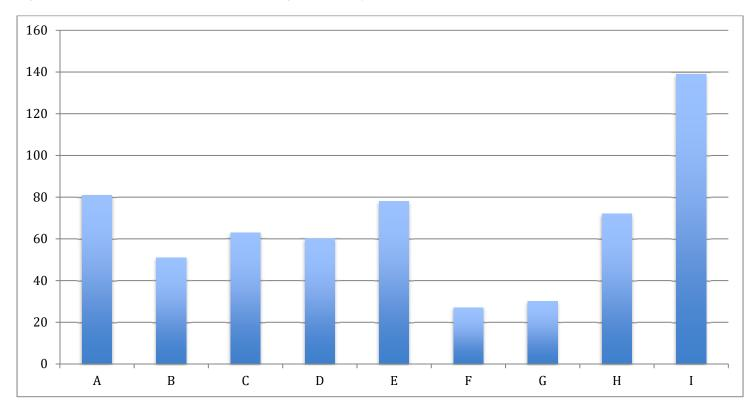
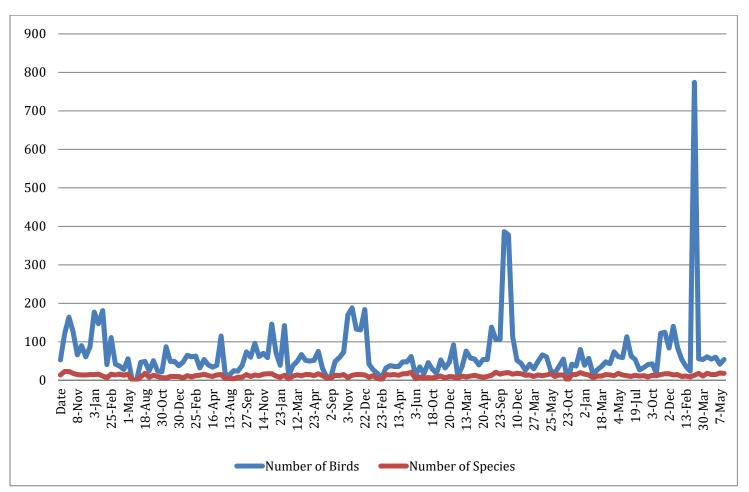


Figure 3. Mean Number of Birds Found During Each Survey in Each Transect: 2012-2020

Figure 4. Number of Birds and Bird Species: Transect A.



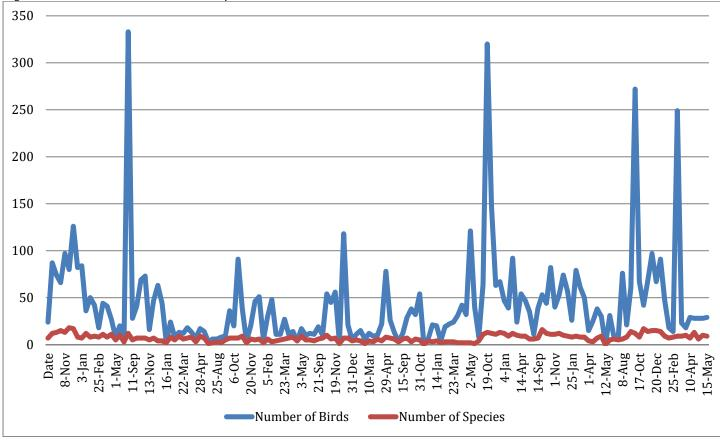
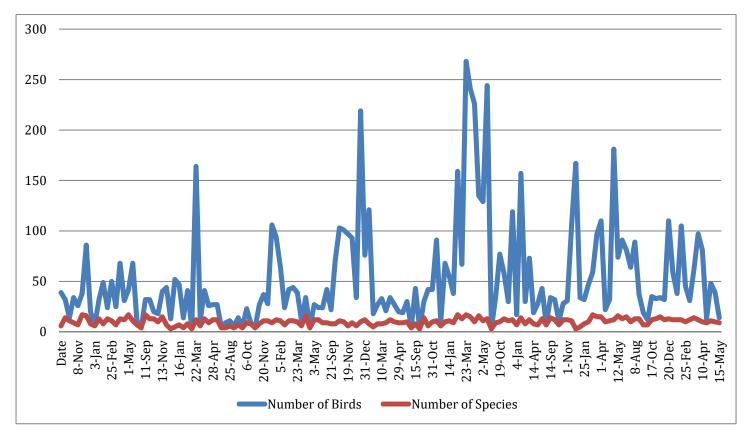


Figure 5. Number of Birds and Bird Species: Transect B.

Figure 6. Number of Birds and Bird Species: Transect C.



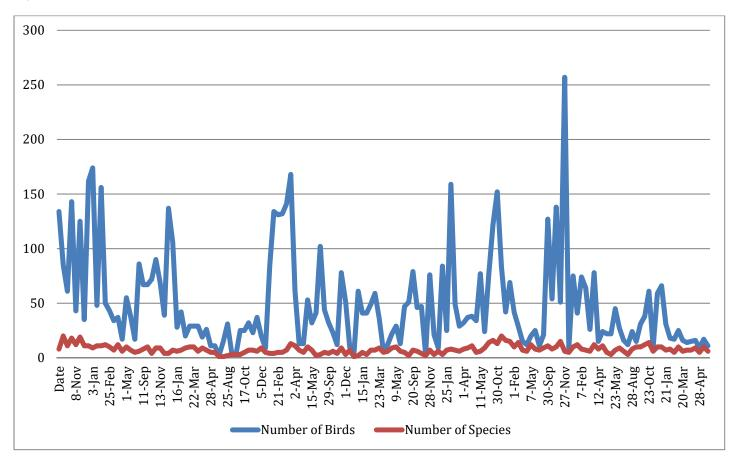
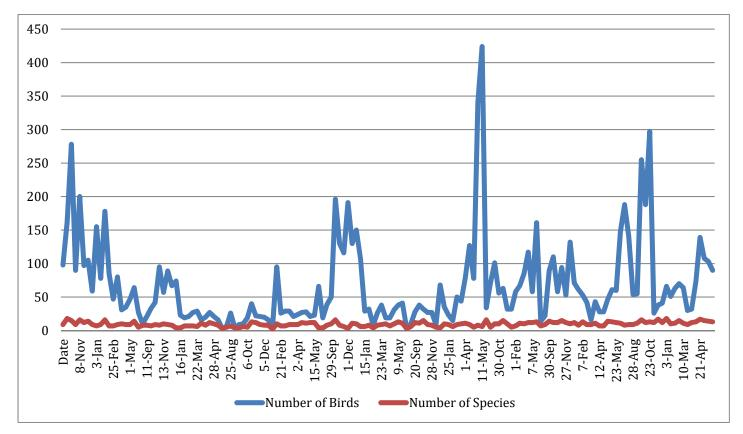


Figure 7. Number of Birds and Bird Species: Transect D.

Figure 8. Number of Birds and Bird Species: Transect E.



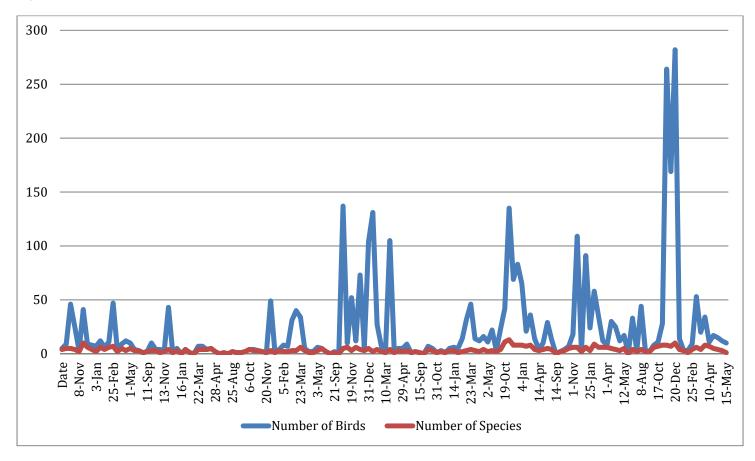
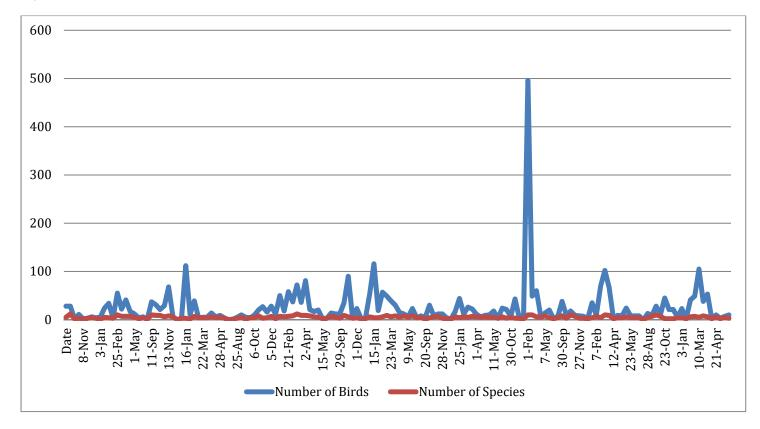


Figure 9. Number of Birds and Bird Species: Transect F.

Figure 10. Number of Birds and Bird Species: Transect G.



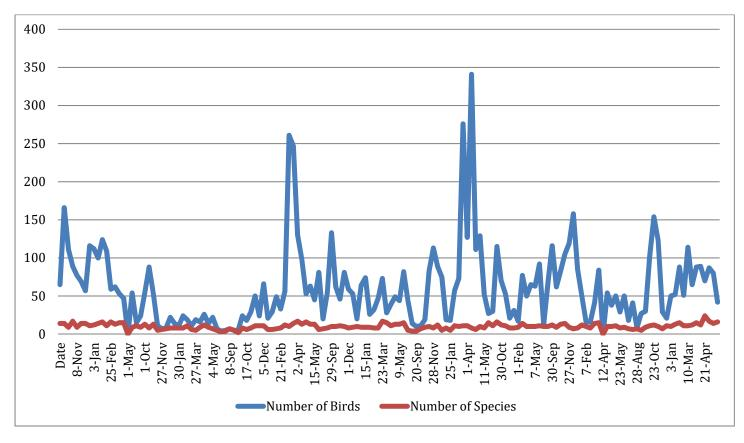
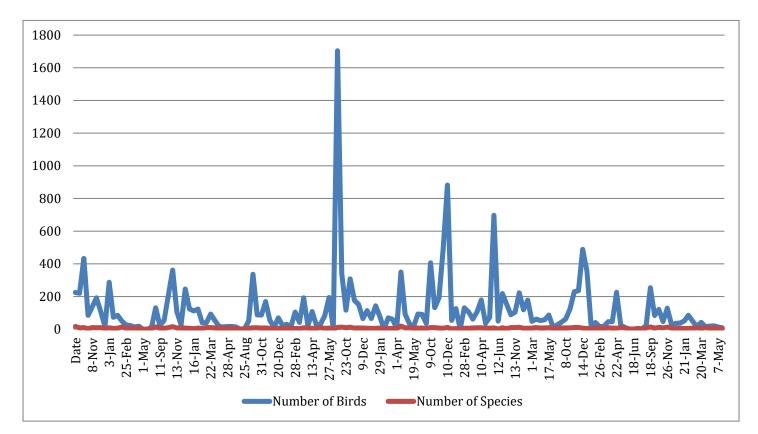


Figure 11. Number of Birds and Bird Species: Transect H.

Figure 12. Number of Birds and Bird Species: Transect I.



## **Raptors and Shrikes**

The comprehensive survey for raptors and Loggerhead Shrikes on the entire project area resulted in high numbers of raptors including Red-tailed Hawks and Loggerhead Shrikes (Figures 13-14), but also documented fifteen species of raptors using upland habitats during the surveys (Appendix B). Overall numbers of raptors dipped sharply after the winter of 2012-2013 and then steadily decline to fewer than twenty individuals from February 2014 through May 2015, then consistently over twenty from October 2015 to March 2016, and rising considerably to over sixty for much of the fall and winter of 2017-18. Conversely, Loggerhead Shrikes rebounded during the breeding season in 2015 after a similar decline (Figure 14). The increase from ten to fifty-five during a two-month period in spring 2015 was due to good reproductive success of local breeding population. The primary difference among the habitat conditions between spring of 2014 and 2015 was the lack of grasses and forbs in 2014 that resulted in low prey populations (large insects and lizards) in contrast to the tremendous amount of grasses and forbs in winter and spring of 2015. Although the amount of grasses and forbs were lower in 2016, the higher population maintained through the winter of 2015-2016 led to a higher breeding population that also had good reproductive success. The raptor and shrike populations increased dramatically during the winter of 2017-18 likely due to increased populations of prey. In 2019-2020, shrike populations fluctuated with a post-breeding high of 76 in July 2019 to a low of 26 in early October and rebounded to over sixty by January likely due to influx of migrants from the northern part of the species' range. For raptors, population levels in winter and summer mirrored those of the previous winter and breeding season, likely due to similar prey abundance moderated by good vegetation cover and watered ponds.

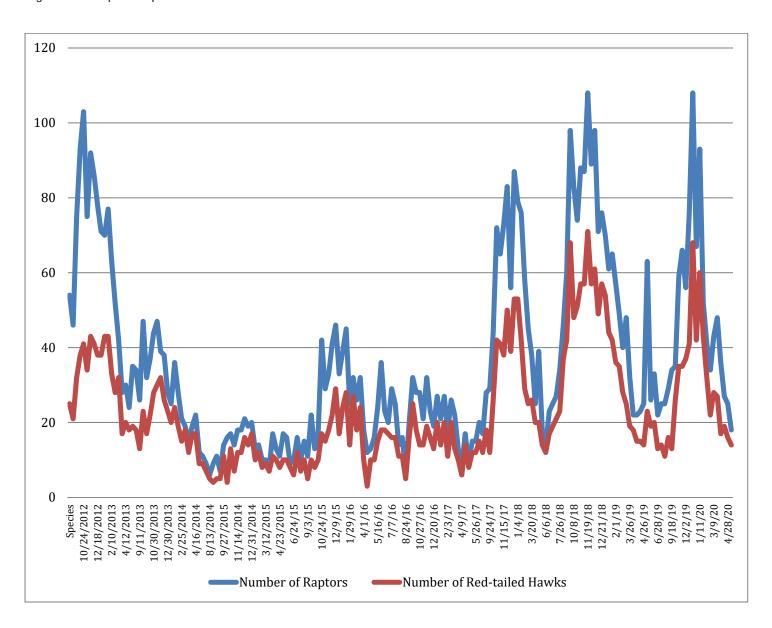


Figure 13. Raptor Population: 2012-2020

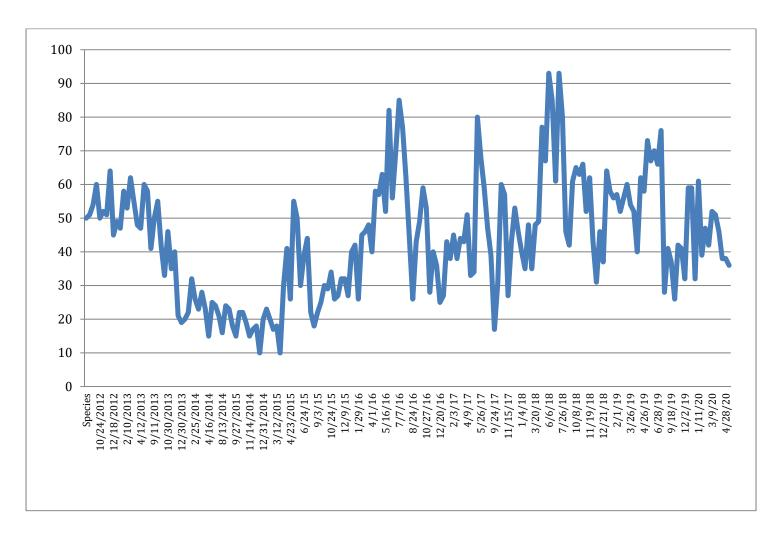


Figure 14. Loggerhead Shrike Population: 2012-2020

## Waterbirds

A total of eighty-nine native waterbird species were detected during these surveys. Overall numbers were consistently high during the first eight survey periods (mid- October through February) with 19,823 - 34945 individuals estimated in 2011-2012. However numbers were much lower overall in early 2017 when ponds were initially watered but then peaked at 33728 in December 2017 as fish and invertebrate prey as well as aquatic vegetation dramatically increased with the re-creation of wetland habitat after five years of drought (Figure 18). The ponds were dry during the fall and early winter of 2018, but water was pumped into ponds intermittently during winter and spring of 2019. Surveys on 1 April, 29-30 April and 9-10 July 2019 yielded good numbers of breeding waterbirds despite lower number of watered ponds than previous wet years (Table 1). Water was also pumped intermittently during winter of 2019-2020.

The eighty-nine species of waterbirds are grouped according to foraging ecology and taxonomic relationships. Grebes (Figure 16), gulls and terns (Figure 17), dabbling and diving ducks (Figures 18 and 19), egrets/herons (Figure 20), and shorebirds (sandpipers and plovers) (Figure 21) were classified into separate categories. American Coot (*Fulica americana*), White-faced Ibis (*Plegadis chihi*), Double-crested Cormorant (*Phalacrocorax auritas*), and White Pelican (*Pelicanus erythrorhyncos*) were treated individually in the summary data (Figures 22-25).

The ponds that were most important for high numbers of species and populations throughout the surveys were W2, W4, W5, W6, M1, M8, and M10. But many other ponds were important (for details see Appendix excel file). The variation in ponds was dramatic with several ponds consistently having over 2,000 birds and others fewer than 100.

Because of the varied topography of many of the ponds and the lack of direct measurements of water depths, it was not possible to determine average depths or the range of depths for the ponds during the surveys.

Date	1 April 2019	29-31 May 2019	9-10 July 2019	20 August 2019
Total Waterbirds	11,903	2,748	5,172	5,968
Grebes	94	550	284	468
Herons and Egret	83	327	621	399
Dabbling Ducks	3,698	233	456	293
Diving Ducks	619	266	327	266
Shorebirds	206	90	186	66
Gulls and Terns	0	72	78	58
American White Pelicans	11	194	157	1
Double-crested Cormorants	1	133	131	103
White-faced Ibis	129	40	202	96
American Coots	7,022	886	2,730	4,085

Table 1. Number of Waterbirds found in Survey During Peak Water in Spring/Summer of 2019.

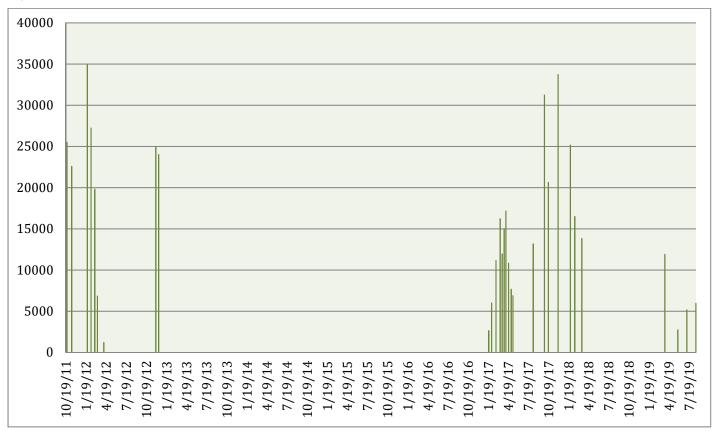
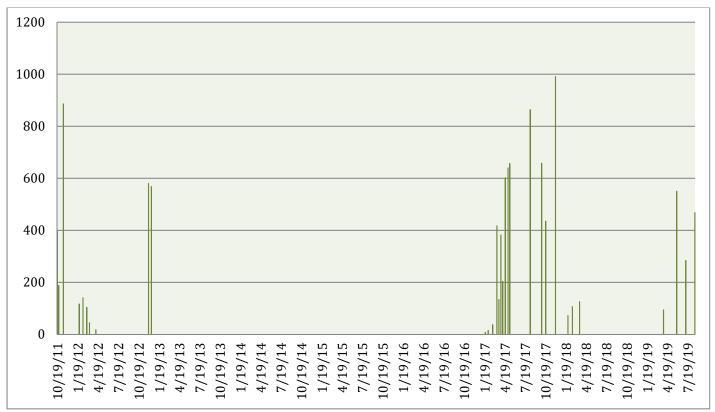


Figure 15. Total Number of Waterbirds Counted

Figure 16. Total Number of Grebes Counted



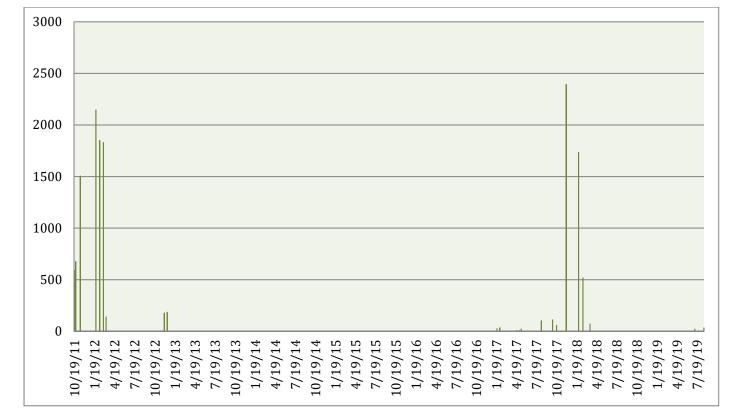
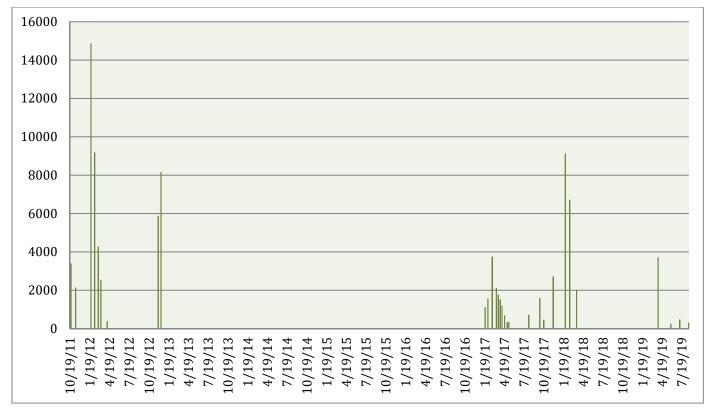


Figure 17. Total Number of Gulls and Terns Counted

Figure 18. Total Number of Dabbling Ducks Counted





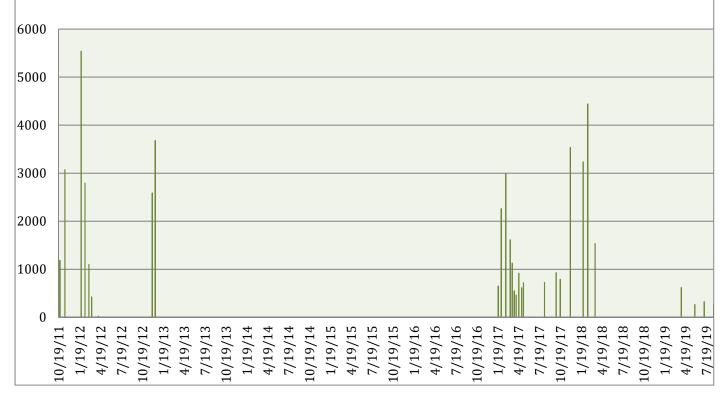
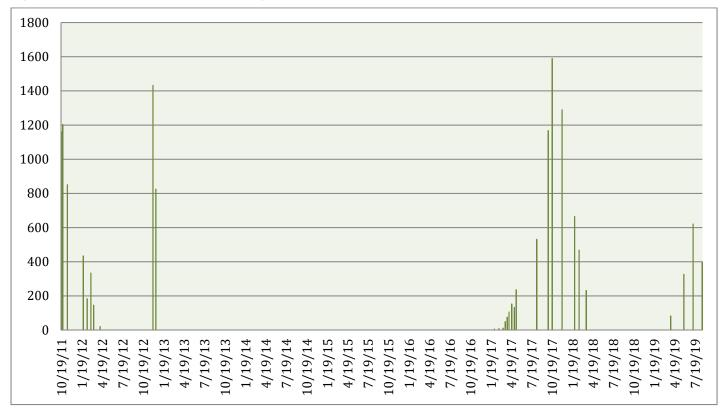


Figure 19. Total Number of Diving Ducks Counted

Figure 20. Total Number of Herons and Egrets Counted



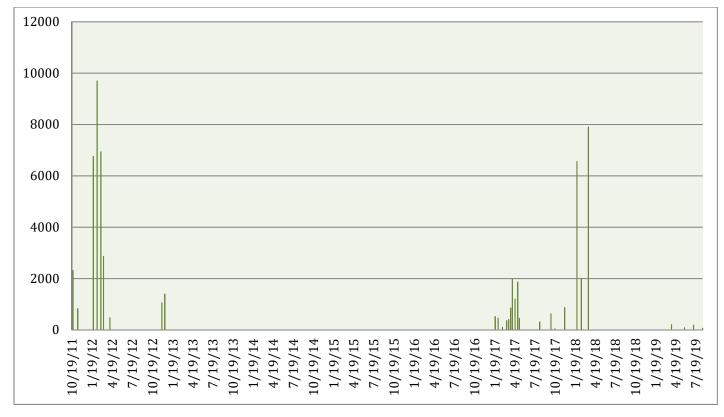
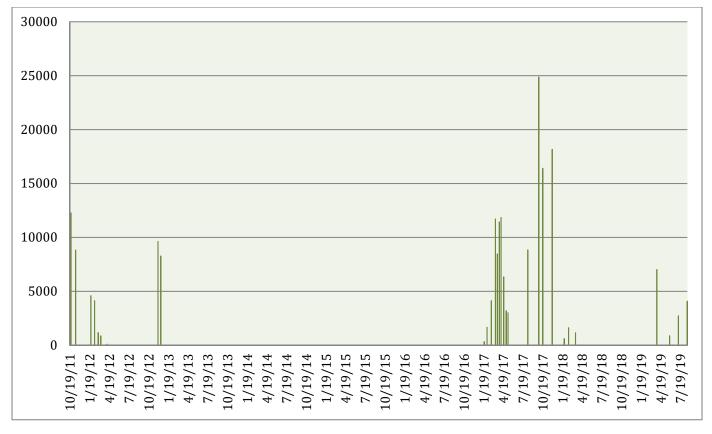


Figure 21. Total Number of Shorebirds Counted

Figure 22. Total Number of American Coots Counted



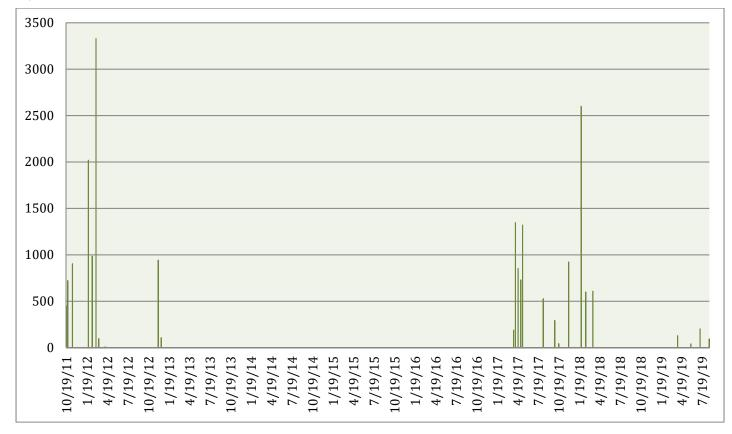
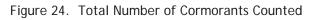
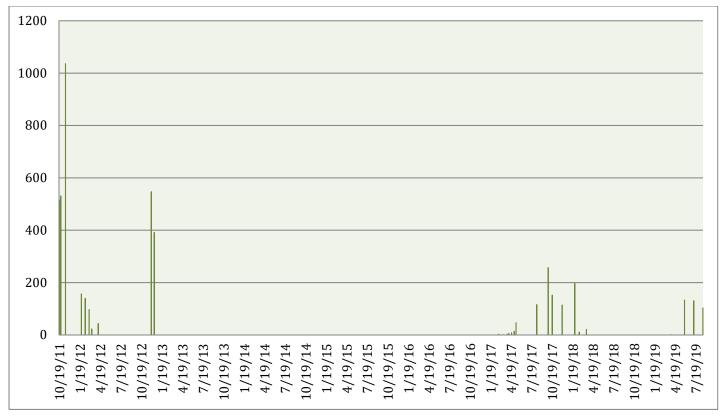
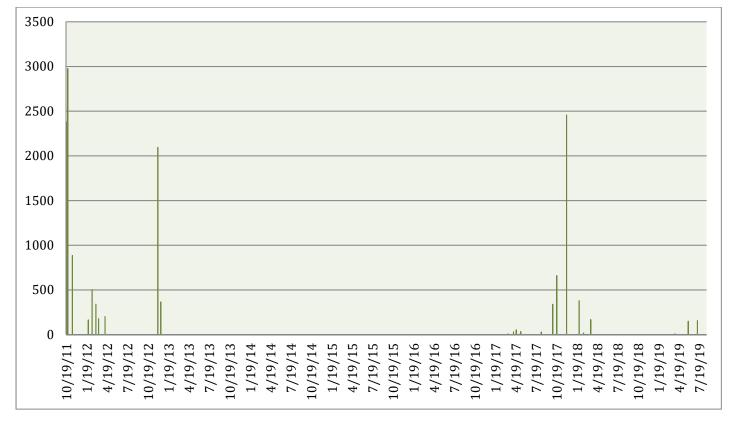


Figure 23. Total Number of Ibis Counted





5



# Figure 25. Total Number of Pelicans Counted

# Special Status Bird Species

There have been twenty-five special-status bird species found during the raptor and upland bird surveys since the project began in October 2011 (Table 2) with an additional ten species of waterbirds found during waterbird surveys.

Table 2. Species Status Bird Species (Waterbirds, Landbirds and Raptors) found on the Kern Water Bank

Species Name	Conservation/Legal Status	Seasonal Status	Habitat	Record Dates
Canvasback	IUCN Least Concern	Migration, Winter	Marshes and open ponds	Found almost daily in winter and in smaller numbers in spring when habitat is available.
Redhead	CA Species of Special Concern	Migration, Winter, Nesting	Marshes and open ponds	Found almost daily throughout year when habitat is available.
Barrow's Goldeneye	CA Species of Special Concern			One on 25 January 2012
White-faced Ibis	CA Watch List; IUCN Least Concern	Migration, Winter, Nesting	Marshes and open ponds	Found daily throughout year when habitat is available.
American White Pelican	CA Species of Special Concern	Migration, Winter	Marshes and open ponds	Found almost daily throughout year when habitat is available.
Double-crested Cormorant	IUCN Least Concern	Migration, Winter	Marshes and open ponds	Found almost daily throughout year when habitat is available.

Cooper's Hawk	CA Watch List	Migration, Winter, Potential nesting	Nests in trees, hunts in woodlands and open grasslands	Daily during migration with some in winter
White-tailed Kite	State Fully Protected	Migration, Winter, Potential nesting	Nests in trees, hunts in open grasslands	Daily during migration and winter in 2011- 2012 with up to 16 individuals, but absent during drought. Only 1-3 in winters of 2017- 18, 2018-2019 and 2019-2020.
Northern Harrier	CA Species of Special Concern	Migration, Winter, Potential nesting	Nests on the ground, hunts in wetlands and open grasslands	Daily during migration and winters in 2011- 2012, 2016-17 and 2017-18, but mostly absent in drought winters with a few scattered records of individual migrants. May be nesting in 2018-2020.
Swainson's Hawk	CA Threated Species	Nesting, Migration, Winter	Nests in trees, hunts in open grasslands	Nesting in summer 2012, scattered winter records in 2011-12; up to five individuals in Mar-May 2013; up to three individuals in Mar-May 2014; and up to four individuals in Apr/May 2015. No nest located on water bank property in 2015. Three active nests on water bank property in 2016 (Figure 14). Approximate locations: 1) 35°20'35.59"N, 119°20'27.20"W; 2) 35°20'43.52"N, 119°15'42.37"W; and 3) 35°19'11.17"N, 119°13'15.58"W. No active nests found in 2017. No active nests found in 2018, but up to fourteen individuals seen in spring 2018 so may be nesting on site. Nesting occurred in 2019 and 2020 with 2-3 pairs.
Ferruginous Hawk	CA Watch List	Winter	Hunts in open grasslands	Daily during winter except in 2017-18 with only one occurrence; rare dark morph individual in March 2016

Golden Eagle	State Fully Protected and Federal Eagle	Winter	Hunts in open grasslands	Ten winter records
Bald Eagle	Protection Act State Fully Protected and Federal Eagle Protection Act	Winter, Migration	Hunts in wetlands and open grasslands	One record of second- year old bird on 30 October 2018 and another of an adult on 9 March 2020.
Osprey	CA Watch List	Migration, Winter	Hunts in wetlands and canals	Daily during winters of 2011-12, 2016-17, 2017-2018 and 2019- 2020 with only a few sightings of migrants during other periods
Snowy Plover (inland)	CA Species of Special Concern	Migration, potentially in Winter	Open mudflats	Two on 20 March 2018
Mountain Plover	CA Species of Special Concern and Federal Proposed Threatened	Migration, Winter	Roosts and forages in grasslands	Two on 14 October 2013
Long-billed Curlew	CA Watch List and Federal Bird of Conservation Concern	Migration, Winter	Roosts and forages in grasslands and wetlands	Scattered winter and migration records
Caspian Tern	CA Watch List; Federal Bird Species of Conservation Concern	Migration, Winter, Potential nesting	Marshes and open ponds	Found almost daily throughout year when habitat is available.
Black Tern	CA Species of Special Concern	Migration	Open ponds	Two on 21 April and 3 May 2017
Burrowing Owl	CA Species of Special Concern	Nesting, Migration, Winter	Nests and hunts in grasslands	Found on most visits through year, and nested each spring
Vaux's Swift	CA Species of Special Concern	Migration	Forages over wetlands and grasslands	Found during a few spring migration visits
Merlin	CA Watch List and Federal Bird of Conservation Concern		Hunts in grasslands and wetlands	Regular during late fall to spring with 39 records.
Peregrine Falcon	Federal Bird of Conservation Concern	Migration, Winter	Hunts in grasslands and wetlands	Regular during fall and winter of 2011- 12, scattered records since then, increased sightings in 2017 and 2018. Total of 44 records.
Prairie Falcon	CA Watch List and Federal Bird of Conservation Concern	Migration, Winter	Hunts in grasslands	Found on most visits from Nov through Mar especially during the drought winters with 59 records.
Nuttall's Woodpecker	Federal Bird of Conservation Concern	Nesting, Migration, Winter	Nests in trees, forages in woodlands	Found on some survey visits on Transect C.
Willow Flycatcher	CA Endangered Species	Migration	Roosts in trees, hunts in open woodlands forages	Regular but sparse during migration
Vermilion Flycatcher	CA Species of	Migration, Winter.	Nests in trees, forages in	Several fall and

Loggerhead Shrike	Special Concern CA Species of Special Concern and Federal Bird of Conservation Concern	Potential nesting Nesting, Migration, Winter	open woodlands and scrublands Nests in trees, hunts in open woodlands and scrublands	winter records of at least ten individuals since 2011 including at least six different individuals in 2017, and two together on Transect A in winter of 2019-2020. Found during each survey visit.
California Horned Lark	CA Watch List	Nesting, Migration, Winter	Nests on ground, forages in barren fields with little grassland cover	Found during each survey visit. Many breeding during 2015- 2020.
Purple Martin	CA Species of Special Concern	Migration	Forages over wetlands and grasslands	1 Apr 2012
Lucy's Warbler	CA Species of Special Concern	Migration	Nests in trees, hunts in open woodlands and scrublands	1-4 Oct 2012; second record for the entire Central Valley
Grasshopper Sparrow	CA Species of Special Concern	Migration, Winter, Potential nesting	Nests on ground in grasslands	13 Nov, 10 Dec 2013, 23 Oct 2015
Tricolored Blackbird	CA Species of Special Concern and Federal Bird of Conservation Concern	Nesting, Migration, Winter	Nests in ruderal and marsh vegetation, forages in grasslands, fields and wetlands	Nesting in summer 2012 and 2017, found most days in migration and winter during 2011-2012; nesting off site in 2015, 2018, and 2019 but foraging on the water bank property. May have a few nests in 2020 along Kern River at Transect E.
Yellow-headed Blackbird	CA Species of Special Concern	Migration, Winter. Potential nesting	Nests in marsh vegetation, forages in grasslands, fields and wetlands	Regular during migration and winter in 2011-12, and spring 2017-2019 (may have nested in 2017)
Lawrence's Goldfinch	Federal Bird of Conservation Concern	Migration, Winter, Potential nesting	Nests in trees, forages in open woodlands and scrublands	Two late fall records in 2013, pairs on 23 Apr 2015, 1 Apr and 9 May 2016. Flocks Oct 2015-Jan 2016. Small flocks in spring 2018- 2020. Largest flock ever recorded for this species was 700 on a single field on 4 December 2018.

#### Rare Birds

A few birds were discovered during the surveys that are not special-status species, but out of their normal range. These records are very important to our understanding of vagrancy in birds and the data are archived by county editors for "North American Birds" magazine and the online eBird database (administered by Cornell University's Laboratory of Ornithology). During fall migration two Black-throated Sparrows were found on Transects A and C. This desert species is very rare in the Central Valley. A fall migrant Clay-colored Sparrow was in mesquite and cottonwoods between transects A and B. This midwestern species is rare anywhere in California and especially in the Central Valley from which there are fewer than ten documented records. Surprisingly, no fewer than eight Brewer's Sparrows were found wintering in 2012-13 and several have been found each winter thereby establishing the area as a regular wintering area. Before the project there were very few documented records of this Great Basin and desert species during winter months in the Central Valley. There have been seven records of migrant Sage Thrashers—a Great Basin species, which is a rare but annual migrant in the Central Valley. During a 2012 fall survey, a Chestnut-collared Longspur was heard calling in flight over Transect I. This is a very rare wintering bird in the San Joaquin Valley and Tulare Basin with fewer than ten records. On a Christmas Bird Count before these surveys began, an Eastern Phoebe was documented for one of very few San Joaquin Valley and Tulare Basin records of this eastern species, which rarely occurs in California. During a spring surveys on 1 April 2012 and 12 March 2015, single Cassin's Kingbirds were found establishing the only Tulare Basin records away from eastern Bakersfield (only one record from nearby Kings County). Also on 1 April 2012, a male Purple Martin was photographed migrating over grasslands for one of few records for the Tulare Basin and San Joaquin Valley. Two rare warblers, Lucy's and Virginia's were found during fall migration for only the second and third records for the Central Valley, respectively. At least six different Vermilion Flycatchers were present from fall 2017 to early spring 2018. This rare desert species has been increasing in the Central Valley in recent years and has nested in nearby Kings County at least once. Rare inland gulls include Sabine's, Glaucous, and Western found on 1 October 2017, 26 February 2019, and 27 January 2018, respectively. On 12 May 2019, the Central Valley's second Neotropic Cormorant was found and seen again on 15 May. Also the first Kern County record of Glossy Ibis was photographed on 23 April 2019, but could not be relocated. An amazingly large flock of 700 Lawrence's Goldfinches were in one dry field on 4 December 2018, which may be the largest flock on record for this species. High counts in the global database eBird were less than 350.

Highlights for June 2019 to May 2020 include a juvenile Brown Pelican on 9 August 2019, only the third or fourth record for Kern County, a Little Stint on 8 March 2020 from Europe that is rarely encountered in California and is the first record for Kern County, an adult Glaucous Gull probably the first record of an adult for Kern County and one of few records for the species, a Sandhill Crane which rarely ventures south from its wintering grounds at Pixley NWR in Tulare County on 29 January and 30 March 2020, an Eastern Phoebe that wintered along Transect H, and a Swamp Sparrow that wintered along Transect E and is the second record for the Kern Water Bank.

The Kern Water Bank has exceptional habitats for birds and many rare birds will likely be found and documented in the future dependent upon survey efforts.

#### Discussion

The bird use of property managed by the Kern Water Bank Authority is clearly very high in accordance to the large acreages of upland and wetland habitats. Overall, in terms of bird abundance, species diversity, acreage, location and habitat diversity, it is an important area of upland habitat, especially when compared to surrounding agricultural lands. And it is even more important for its wetland habitat when water is available. These surveys documented particularly large populations raptors and shrikes, sparrows, and many other species typical of native upland habitats on the San Joaquin Valley floor. Of particular interest were the differences in the effect of the drought conditions among the years. There was measureable precipitation in winter of 2014-2015 and in the spring of 2015 with lesser amounts in winter 2015-2016 and spring 2016, and again in winter 2016-2017 which resulted in much growth of grasses and forbs throughout the water bank property. This was in contrast to no new growth during spring 2014 that left the area devoid of grasses and forbs. As a result, Loggerhead Shrike populations rebounded to pre-winter 2013-2014 levels, primarily as a result of good reproductive success of local breeders. These shrikes prey upon large insects and lizards that were common during the springs of 2015, 2016, 2017 and 2018. The highest counts of Loggerhead Shrikes of the survey project were of 93 during two surveys in June and July 2018—the result of a successful breeding season for a large

nesting population. The breeding season of 2019 was also successful with a large population influx of juveniles and 2020 was moderately successful while maintaining population levels above those during the drought.

Raptor counts also rebounded to pre-drought year levels in response to relief of severe drought conditions and increase in prey in general. With the likely increase in the rodent population in 2017-2020 due to much vegetation growth especially near the newly watered ponds, raptors such as White-tailed Kites, Northern Harriers, and American Kestrels responded with increased populations.

Although peak population levels of waterbirds did not reach those of earlier wet years, there was still a sizeable population for all groups of waterbirds. Watered ponds in spring of 2019 created conditions for breeding grebes, herons, egrets, White-faced Ibis, terns, waterfowl and Black-necked Stilts. Many breeding species remained through the summer. Intermittent watering in the fall and winter of 2019-2020 created several ponds that attracted large numbers of waterfowl into the early spring.

## Sterling Wildlife Biology

Woodland CA 95695 Phone: 530 908-3836 E-Mail: jsterling@wavecable.com Web: www.sterlingbirds.com

# Kern Water Bank

Waterbird, Raptor and Upland Bird Survey Report: August 2012 - May 2020 Appendix A: Bird Species Recorded on the Kern Water Bank

4 June 2020

#### Appendix A. List of Bird Species Recorded at the Kern Water Bank Bold-faced names = species rare in the Tulare Basin

Anseriformes - Screamers, Swans, Geese, and Ducks

Anatidae - Ducks, Geese, and Swans Greater White-fronted Goose Anser albifrons **Snow Goose** Chen caerulescens Ross's Goose Chen rossii Cackling Goose Branta hutchinsii Canada Goose Branta canadensis **Tundra Swan** Cygnus columbianus Wood Duck Aix sponsa Gadwall Anas strepera Eurasian Wigeon Anas penelope American Wigeon Anas americana Mallard Anas platyrhynchos Blue-winged Teal Anas discors Cinnamon Teal Anas cyanoptera Northern Shoveler Anas clypeata Northern Pintail Anas acuta Green-winged Teal Anas crecca Canvasback *Aythya valisineria* Redhead Aythya americana Ring-necked Duck Aythya collaris Greater Scaup Aythya marila Lesser Scaup Aythya affinis Bufflehead Bucephala albeola Common Goldeneye Bucephala clangula Barrow's Goldeneye Bucephala islandica Hooded Merganser *Lophodytes cucultatus* Common Merganser Mergus merganser **Red-breasted Merganser** Mergus servator Ruddy Duck Oxyura jamaicensis

**Galliformes - Gallinaceous Birds Odontophoridae - New World Quail** California Quail *Callipepla californica* 

**Phasianidae - Partridges, Grouse, Turkeys, and Old World Quail** Ring-necked Pheasant *Phasianus colchicus* - I

#### **Podicipediformes - Grebes**

**Podicipedidae - Grebes** Pied-billed Grebe *Podilymbus podiceps* **Horned Grebe** *Podiceps auritus* Eared Grebe *Podiceps nigricollis* Western Grebe *Aechmophorus occidentalis* Clark's Grebe *Aechmophorus clarkia* 

**Pelecaniformes - Pelicans, Cormorants, Herons, Ibises, and Allies Phalacrocoracidae - Cormorants** Double-crested Cormorant *Phalacrocorax auritus* **Neotropic Cormorant** *Phalacrocorax brasilianus* 

**Pelecanidae - Pelicans** American White Pelican *Pelecanus erythrorhynchos* **Brown Pelican** *Pelecanus occidentalis* 

Ardeidae - Herons, Bitterns, and Allies

Great Blue Heron Ardea herodias Great Egret Ardea alba Snowy Egret Egretta thula Cattle Egret Bubulcus ibis Green Heron Butorides virescens Black-crowned Night-Heron Nycticorax nycticorax

**Threskiornithidae - Ibises and Spoonbills** White-faced Ibis *Plegadis chihi* **Glossy Ibis** *Plegadis falcinellus* 

Accipitriformes - Hawks, Kites, Eagles, and Allies Cathartidae - New World Vultures Turkey Vulture *Cathartes aura* 

**Pandionidae - Ospreys** Osprey *Pandion haliaetus* 

Accipitridae - Hawks, Kites, Eagles, and Allies

White-tailed Kite *Elanus leucurus* **Bald Eagle** *Haliaeetus leucocephalus* Northern Harrier *Circus cyaneus* Sharp-shinned Hawk *Accipiter striatus* Cooper's Hawk *Accipiter cooperii* Red-shouldered Hawk *Buteo lineatus* Swainson's Hawk *Buteo swainsoni* Red-tailed Hawk *Buteo jamaicensis* Ferruginous Hawk *Buteo regalis* Golden Eagle *Aquila chrysaetos* 

#### **Gruiformes - Rails, Cranes, and Allies Rallidae - Rails, Gallinules, and Coots**

Virginia Rail *Rallus limicola* Sora *Porzana carolina* Common Gallinule *Gallinula galeata* American Coot *Fulica Americana* 

Gruidae - Cranes Sandhill Crane Antigone canadensis

#### Charadriiformes - Shorebirds, Gulls, Auks, and Allies Recurvirostridae - Stilts and Avocets Black-necked Stilt *Himantopus mexicanus* American Avocet *Recurvirostra americana*

Charadriidae - Lapwings and Plovers Black-bellied Plover *Pluvialis squatarola* Snowy Plover *Charadrius nivosus* Semipalmated Plover *Charadrius semipalmat* 

Semipalmated Plover Charadrius semipalmatus Mountain Plover Charadrius montanus Killdeer Charadrius vociferus

### Scolopacidae - Sandpipers, Phalaropes, and Allies

Spotted Sandpiper Actitis macularius Solitary Sandpiper Tringa solitaria Greater Yellowlegs Tringa melanoleuca Willet Tringa semipalmata Lesser Yellowlegs Tringa flavipes Whimbrel Numenius phaeopus Long-billed Curlew Numenius americanus Marbled Godwit Limosa fedoa Dunlin Calidris alpina Least Sandpiper Calidris minutilla Little Stint Calidris minuta Western Sandpiper *Calidris mauri* Short-billed Dowitcher Limnodromus griseus Long-billed Dowitcher Limnodromus scolopaceus Wilson's Snipe Gallinago delicata Wilson's Phalarope Phalaropus tricolor Red-necked Phalarope Phalaropus lobatus

Laridae - Gulls, Terns, and Skimmers Bonaparte's Gull Chroicocephalus Philadelphia Franklin's Gull Leucophaeus pipixcan Mew Gull Larus canus Ring-billed Gull Larus delawarensis California Gull *Larus californicus* Herring Gull Larus argentatus Thayer's Gull Larus argentatus Thayer's Gull Larus thayeri Western Gull Larus occidentalis Glaucous-winged Gull Larus glaucescens Glaucous Gull Larus hyperboreus Sabine's Gull Xena sabinii Caspian Tern Hydroprogne caspia Black Tern Chlidonias niger Common Tern Sterna hirundo Forster's Tern Sterna forsteri

#### **Columbiformes - Pigeons, and Doves**

**Columbidae - Pigeons and Doves** Rock Pigeon Columba livia - I Eurasian Collared-Dove Streptopelia decaocto - I Mourning Dove Zenaida macroura

#### **Cuculiformes - Cuckoos and Allies**

Cuculidae - Cuckoos, Roadrunners, and Anis Greater Roadrunner Geococcyx californianus

#### **Strigiformes - Owls Tytonidae - Barn Owls** Barn Owl Tyto alba

**Strigidae - Typical Owls** Great Horned Owl Bubo virginianus Burrowing Owl Athene cunicularia

**Caprimulgiformes - Goatsuckers, Oilbirds, and Allies Caprimulgidae - Goatsuckers** Lesser Nighthawk Chordeiles acutipennis

#### **Apodiformes - Swifts, and Hummingbirds Apodidae - Swifts** Vaux's Swift Chaetura vauxi White-throated Swift Aeronautes saxatalis

#### **Trochilidae - Hummingbirds**

Black-chinned Hummingbird Archilochus alexandri Anna's Hummingbird Calypte anna Rufous Hummingbird Selasphorus rufus

#### **Coraciiformes - Rollers, Motmots, Kingfishers, and Allies**

Alcedinidae - Kingfishers Belted Kingfisher Megaceryle alcyon

#### **Piciformes - Puffbirds, Jacamars, Toucans, Woodpeckers, and Allies Picidae - Woodpeckers and Allies**

Nuttall's Woodpecker *Picoides nuttallii* Downy Woodpecker *Picoides pubescens* Northern Flicker *Colaptes auratus* 

#### Falconiformes - Caracaras and Falcons Falconidae - Caracaras and Falcons

American Kestrel Falco sparverius Merlin Falco columbarius Peregrine Falcon Falco peregrinus Prairie Falcon Falco mexicanus

#### Passeriformes - Passerine Birds Tyrannidae - Tyrant Flycatchers

Olive-sided Flycatcher Contopus cooperi Western Wood-Pewee Contopus sordidulus Willow Flycatcher Empidonax traillii Hammond's Flycatcher Empidonax oberholseri Gray Flycatcher Empidonax oberholseri Gray Flycatcher Empidonax wrightii Pacific-slope Flycatcher Empidonax difficilis Black Phoebe Sayornis nigricans Eastern Phoebe Sayornis phoebe Say's Phoebe Sayornis saya Vermilion Flycatcher Pyrocephalus rubinus Ash-throated Flycatcher Myiarchus cinerascens Cassin's Kingbird Tyrannus vociferans Western Kingbird Tyrannus verticalis

#### Laniidae - Shrikes

Loggerhead Shrike Lanius ludovicianus

#### Vireonidae - Vireos

Cassin's Vireo Vireo cassinii Warbling Vireo Vireo gilvus

#### **Corvidae - Crows and Jays**

Western Scrub-Jay *Aphelocoma californica* American Crow *Corvus brachyrhynchos* Common Raven *Corvus corax* 

Alaudidae - Larks Horned Lark Eremophila alpestris

#### Hirundinidae - Swallows Purple Martin Progne subis

Tree Swallow Tachycineta bicolor Violet-green Swallow Tachycineta thalassina Northern Rough-winged Swallow Stelgidopteryx serripennis Cliff Swallow Petrochelidon pyrrhonota Barn Swallow Hirundo rustica

#### Aegithalidae - Long-tailed Tits and Bushtits Bushtit *Psaltriparus minimus*

Bushin I sainiparas minima.

#### **Troglodytidae - Wrens**

Rock Wren Salpinctes obsoletus House Wren Troglodytes aedon Marsh Wren Cistothorus palustris Bewick's Wren Thryomanes bewickii

#### **Polioptilidae - Gnatcatchers and Gnatwrens**

Blue-gray Gnatcatcher Polioptila caerulea

#### **Regulidae - Kinglets**

Ruby-crowned Kinglet Regulus calendula

#### **Turdidae - Thrushes**

Western Bluebird Sialia mexicana Mountain Bluebird Sialia currucoides Swainson's Thrush Catharus ustulatus Hermit Thrush Catharus guttatus American Robin Turdus migratorius

#### Mimidae - Mockingbirds and Thrashers California Thrasher *Toxostoma redivivum*

Sage Thrasher Oreoscoptes montanus Northern Mockingbird Mimus polyglottos

#### **Sturnidae - Starlings**

European Starling Sturnus vulgaris - I

Motacillidae - Wagtails and Pipits American Pipit Anthus rubescens

#### **Bombycillidae - Waxwings**

Cedar Waxwing Bombycilla cedrorum

#### Ptiliogonatidae - Silky-flycatchers

Phainopepla Phainopepla nitens

#### Calcariidae - Longspurs and Snow Buntings Chestnut-collared Longspur *Calcarius ornatus*

#### **Parulidae - Wood-Warblers**

Orange-crowned Warbler Oreothlypis celata Lucy's Warbler Oreothlypis luciae Virginia's Warbler Oreothlypis virginiae Nashville Warbler Oreothlypis ruficapilla MacGillivray's Warbler Geothlypis tolmiei

Common Yellowthroat *Geothlypis toimet* Common Yellowthroat *Geothlypis trichas* Yellow Warbler *Setophaga petechia* Yellow-rumped Warbler *Setophaga coronata* Black-throated Gray Warbler *Setophaga nigrescens* Townsend's Warbler *Setophaga townsendi* Wilson's Warbler *Cardellina pusilla* 

#### **Emberizidae - Emberizids**

Spotted Towhee Pipilo maculatus California Towhee Melozone crissalis Chipping Sparrow Spizella passerina Clay-colored Sparrow Spizella pallida Brewer's Sparrow Spizella breweri Vesper Sparrow Pooecetes gramineus Grasshopper Sparrow Ammodramus savannorum Lark Sparrow Chondestes grammacus Black-throated Sparrow Amphispiza bilineata Bell's Sparrow Artemisiospiza belli canescens Savannah Sparrow Passerculus sandwichensis Fox Sparrow Passerella iliaca Song Sparrow Melospiza melodia Lincoln's Sparrow Melospiza lincolnii White-crowned Sparrow Zonotrichia leucophrys Golden-crowned Sparrow Zonotrichia atricapilla Dark-eyed Junco Junco hyemalis

#### **Cardinalidae - Cardinals and Allies**

Western Tanager Piranga ludoviciana Black-headed Grosbeak Pheucticus melanocephalus Blue Grosbeak Passerina caerulea Lazuli Bunting Passerina amoena

#### Icteridae - Blackbirds

Red-winged Blackbird Agelaius phoeniceus Tricolored Blackbird Agelaius tricolor Western Meadowlark Sturnella neglecta Yellow-headed Blackbird Xanthocephalus xanthocephalus Brewer's Blackbird Euphagus cyanocephalus Great-tailed Grackle Quiscalus mexicanus Brown-headed Cowbird Molothrus ater Hooded Oriole Icterus cucullatus Bullock's Oriole Icterus bullockii

#### Fringillidae - Fringilline and Cardueline Finches and Allies

House Finch Haemorhous mexicanus Purple Finch Haemorhous purpureus Pine Siskin Spinus pinus Lesser Goldfinch Spinus psaltria Lawrence's Goldfinch Spinus lawrencei American Goldfinch Spinus tristis

Passeridae - Old World Sparrows

House Sparrow Passer domesticus - I

## Appendix E

## Annual Wildlife Monitoring Report for the Kern Water Bank



This page intentionally left blank.

## 2019 ANNUAL WILDLIFE MONITORING REPORT for the KERN WATER BANK



Submitted to: KernWater Bank Authority

Prepared by:



2019 ANNUAL WILDIFE MONITORING REPORT for the KERN WATER BANK

> Submitted to: Kern Water Bank Authority 1620 Mill Rock Way, Suite 500 Bakersfield, CA93311

Prepared by: South Valley Biology Consulting LLC 4900 California Avenue, Suite 201B Bakersfield, CA 93309

## Table of Contents

Introduction1
San Joaquin Kit Fox Monitoring1
Introduction1
Methodology2
Results2
Discussion
Tipton Kangaroo Rat Monitoring5
Introduction5
Methodology6
Results6
Discussion7
Sensitive Habitat Botanical Monitoring7
Introduction7
Results and Discussion
References12

## Figures

Figure 1. Kern Water Bank Biological Monitoring	13
Figure 2. Results of 2019 Nighttime Spotlighting Surveys at the Kern Water Bank	14
Figure 3. Results of 2019 Tipton Kangaroo Rat Monitoring at the Kern Water Bank	15

## Introduction

This report documents the results of the 2019 annual wildlife monitoring activities conducted at the Kern Water Bank (KWB). On behalf of the Kern Water Bank Authority (KWBA), biologists from South Valley Biology Consulting LLC (SVB) conducted all monitoring activities contained in this report.

As identified on Page IV-6 the KWB Habitat Conservation Plan/Natural Community Conservation Plan (KWBA 1997), hereinafter referred to as HCP/NCCP, the annual and bi-annual monitoring consisted of the following activities:

• San Joaquin kit fox (Vulpes macrotis mutica) monitoring

Nighttime spotlighting surveys to document the presence of San Joaquin kit fox, its predators and competitors, such as coyote (*Canis latrans*), red fox (*Vulpes vulpes*), and bobcat (*Lynx* rufus), as well as several other nocturnal animals on the KWB.

In addition to the prescribed spotlighting surveys, infrared motion camera stations were implemented again in 2019 to provide supplemental documentation of kit fox activity on the KWB.

• Tipton kangaroo rat (Dipodomys nitratoides nitratoides) monitoring.

Trapping surveys on two established trapping grids to assess known population areas of Tipton kangaroo rats on the KWB.

• San Joaquin woollythreads (Monolopia congdonii), Kern mallow (Eremalche parryi ssp. kernensis) and other rare plant species monitoring.

## San Joaquin Kit Fox Monitoring

#### Introduction

San Joaquin kit fox monitoring at the KWB in 2019 consisted of nighttime spotlighting surveys conducted on established routes located throughout the KWB. These surveys are conducted annually to provide an index of San Joaquin kit fox presence on the property. Data collected from the surveys are useful in supplying insights into the densities of not only kit foxes, but also their predator and competitor species that occur within the KWB property. The main predator/competitor species for the San Joaquin kit fox on the KWB are coyotes (*Canis latrans*), bobcats (*Felis rufus*), and American badgers (*Taxidea taxus*). Although the non-native red fox (*Vulpes vulpes*) is also known to occur in the region, this species has not been reported for many years at the KWB.

#### Methodology

Prior to conducting the nighttime spotlighting surveys, all the lesser-travelled areas of the established nighttime spotlighting route were driven by the biologists during daylight hours. This is typically done every season in the interest of safety; however, the daylight surveys also allow for identifying areas where the most suitable habitats for San Joaquin kit fox are located and for identifying potential den locations that would be worthwhile to target during the nighttime spotlighting surveys. Although the KWB is a very dynamic place and can vary dramatically from year to year, there has not been any need to significantly alter the established spotlighting route. Figure 1 provides an illustration of the 2019 survey route.

Nighttime spotlighting surveys were conducted for six nights during the evening hours. Surveys commenced at or immediately after dusk and most surveys generally took from 3 to 3.5 hours to complete. Survey dates included November 11<sup>th</sup>, 12<sup>th</sup>, 13<sup>th</sup>, 14<sup>th</sup>, 18<sup>th</sup>, and 19<sup>th</sup>. The established survey route is just over 50 miles in length. Therefore, as has been done in prior years, the survey route was divided into two portions totaling approximately 25 miles each (Figure 1). As in prior years, the East Route consisted of all portions lying east of Enos Lane (Highway 43), and an approximately 6-mile stretch lying west of Interstate 5 and south of the Kern River. The other route, referred to as the West Route, encompassed all remaining portions of the established route that lie west of Enos Lane. Both routes were surveyed three times each over the six nights, yielding approximately 150 miles of nighttime spotlighting surveys conducted during the 2019 survey effort.

Each survey was conducted by two biologists, traveling in a vehicle at approximately 5-10 miles per hour. The biologists each used a 3-million candlepower hand-held spotlight to observe eye-shines and individual animals. A third biologist was responsible for recording the observations onto the data sheet at specified intervals throughout the survey session and to aid in safely navigating the survey route. Double counting of observations was avoided by maintaining a constant communication while surveying and determining pre-defined areas of observation for each biologist. Observations of all identified animals, paying particular attention to kit fox and their predator/competitor and prey species, were recorded onto standardized field data sheets. The data sheets were later compiled into a Microsoft Access® database. All San Joaquin kit fox observations and observations of kit fox predator and competitor species, such as coyote, bobcat, and American badger, were recorded using a hand held Global Positioning System (GPS) and later entered into the database.

#### Results

Results from the nighttime spotlighting surveys are presented in Figure 2. The locations of San Joaquin kit fox and competitor/predator species observations are presented in Figure 1.

There were two observations of San Joaquin kit fox made during the 2019 nighttime spotlighting surveys. Both observations were made during the November 18<sup>th</sup> survey session on the conservation bank lands within the Southeast Area (Figure 1).

A total of 26 coyotes were observed during the surveys on all 6 survey nights. Twenty of the observations were of one individual, while 2 individuals together were observed on three occasions. (Figure 1).

Other San Joaquin kit fox predator/competitor species observed during the 2019 nighttime spotlighting surveys included one American badger and one bobcat. These locations are also shown on Figure 1.

Other mammalian species observations made during the 2019 nighttime spotlighting surveys included: 168 desert cottontail (Sylvilagus auduboni), one deer mouse (Permyscus maniculatus), 198 black-tailed jackrabbit (Lepus californicus), 25 kangaroo rat (Dipodomys ssp.), and 3 striped skunk (Mephitus mephitis).

The Kern Water Bank is one of the most spectacular places to observe a myriad of avian species, especially when the recharge basins are full. Several avian species were observed during the 2019 nighttime spotlighting surveys. Birds of prey observations totaled 41 barn owls (Tyto alba), 2 great horned owls, one burrowing owl (Athene cunicularia), one osprey (Pandion haliaetus), one American kestrel (Falco sparverius), one red-tailed hawk (Buteo jamaicensis) and 1 prairie falcon (Falco mexicanus). Other avian species included American coot (Fulica americana), black-crowned night heron (Nycticorax nycticorax), California quail (Callipepla californica), loggerhead shrike (Lanius Iudovicanus), cattle egret (Bubulcus ibis), great egret (Ardea herodius), great blue heron (Ardea herodias), killdeer (Charadrius vociferus), and mourning dove (Zenaida macroura).

#### Discussion

Most of the mammalian species observations made during the 2019 nighttime spotlighting surveys were similar in number to what was reported in during the 2018 surveys (SVB 2018). There were 20 coyote observations reported in 2018 and 26 observations were made in 2019. Covote observations were spread throughout all areas of the KWB and this species continues to be very well represented at the KWB. A single observation of an adult bobcat and an adult American badger were made during the 2019 nighttime spotlighting surveys, while neither species was observed during the 2018 surveys. Both of these predator/competitor species are much more common at KWB than what the nighttime spotlighting data suggest. Several other observations of these species were made during other monitoring and site surveying activities in 2019. Most of the bobcat observations are associated with the lands bordering the Kern River and KWB Canal where thick cover and abundant prev are found. American badger observations were made in a variety of different habitats at KWB in 2019. This predator/competitor appears to be able to thrive in almost any area where there is abundant prey and friable soils for denning. One notable exception in observations came with the black-tailed jackrabbits at KWB. While 87 observations 2019 Annual Wildlife Monitorina Report South Valley Biology Consulting LLC 3 For the Kern Water Bank

were reported in 2018 during the nighttime spotlighting sessions, a whopping 198 observations were made in 2019. This equates to a 128% increase in observations. This species has always shown to be very capable of producing huge increases in the population when vegetation conditions are vigorous.

2019 marked the second consecutive year with San Joaquin kit fox observations made during the nighttime spotlighting surveys. Although San Joaquin kit foxes have been observed for several successive seasons during the camera station monitoring (results from the 2019 camera monitoring are discussed below), prior to 2018, the last kit fox observations during the nighttime spotlighting sessions was made in 2015 (SVB 2016). It appears that kit foxes have become well established in the conservation bank lands within the Southeast Area at KWB. SVB biologists have observed kit foxes and abundant fresh kit fox scats in this areas for several years now.

In 2019 SVB biologists placed a total of 12 cameras in several areas spread throughout the KWB. An infrared motion detection camera was placed at each station along with a perforated can of cat food that was securely fastened to the ground with a 12-inch metal stake. All cameras were operated for 6 consecutive days and nights from October 9<sup>th</sup> through October 15<sup>th</sup>. Figure 1 shows the locations of the 12 camera stations.

San Joaquin kit fox was photographed on numerous occasions at Camera Station 4 located within the Conservation Bank lands in the Southeast Area, south of the K2 Pond (Figure 1). This scent station location has been a popular site for San Joaquin kit fox visitations over the past several years. Additionally, one San Joaquin kit fox was photographed on the night of October 10<sup>th</sup> at Camera Station 5 located in the Conservation Bank north of Panama Lane, just east of the Alejandro Canal. Coyotes were plentiful once again in 2019, visiting 6 of the 12 camera stations. The number of individuals photographed ranged from one to three individuals in the same photograph. No bobcats or American badges were photographed at any of the camera stations in 2019.

One surprising visitation came at Camera Station 6 located in the southeastern margin of the River Area, just north of the Kern River. A large feral pig was photographed on the night of October 15<sup>th</sup>. No feral pigs have been reported on the KWB for many years. Feral pigs were once fairly abundant prior to the creation of the KWB; however, feral pigs, especially in large numbers, are not considered beneficial to the native wildlife and are also destructive to habitats and facilities due to their "rooting" behavior in moist environments. In 2002 a United States Department of Agriculture wildlife officer conducted an extensive trapping effort at KWB in an effort to remove the feral pigs. The trapping effort was very successful, resulting in the removal of over 90 individuals. Now that a feral pig has been sited again at KWB, it will be important to monitor any increase that may occur in the number of individuals, as feral pigs can reproduce rather quickly under favorable conditions. Other wildlife species photographed included black-tailed jackrabbit, desert cottontail, kangaroo rat, striped skunk (*Mephitis mephitis*), common raven (*Corvus corax*), greater roadrunner (*Geococcyx californianus*) and cattle egret (*Bubulcus ibis*). Representative photographs of some of the wildlife from the camera station monitoring are provided below.



San Joaquin kit fox at Camera Station 4.



Coyote at Camera Station 1.



Striped skunk at Camera Station 4.



Two coyotes at Camera Station 12.



Cattle egret at Camera Station 10.



Feral pig at Camera Station 6.

## Tipton Kangaroo Rat Monitoring

#### Introduction

Tipton kangaroo rat monitoring at the KWB is required annually at two permanently established trapping grids in accordance with the HCP/NCCP. The Strand Grid is located in the northwest ¼ of Section 7, Township 30 South, Range 26 East and the Southeast Area Grid is located in the northwest ¼ of Section 33, Township 30 South, Range 26 East.

#### Methodology

The Strand Grid and the Southeast Area Grid are both standard 110-meter by 110meter, 144-station, small mammal trapping grids. Each grid consists of twelve equidistant rows, spaced 10 meters apart. Monitoring efforts at each grid in 2019 consisted of four successive nights of trapping. Trapping was conducted at the Southeast Area Grid on August 20<sup>th</sup>, 21<sup>st</sup>, 22<sup>nd</sup>, and 23<sup>rd</sup>; while the Strand Grid was trapped on October 1<sup>st</sup>, 2<sup>nd</sup>, 3<sup>rd</sup>, and 4<sup>th</sup>. This technique yielded a total of 1,152 trap nights.

A 15-inch x 4-inch x 4.75-inch Sherman live trap was placed at each trap location. Each trap was baited using a millet-based seed mix. A wadded paper towel was also included in each trap to provide insulation and bedding material for the captured animals. The traps were baited and set in the evening and checked just prior to sunrise the following morning. Two biologists worked independently on separate trap rows and checked 72 traps each morning. This technique was utilized to help reduce the handling time and minimize stress to the captured animals. Each captured animal was identified to species and the individual's weight, age, and sex were also recorded onto a standardized data sheet. After all data were collected and recorded, the animal was temporarily marked ventrally with a non-toxic ink marker and then immediately released at the site of capture. To further minimize subsequent handling times, males were marked with a blue marker and females were marked with red. Additionally, an individual was weighed only once and no re-weighing of recaptured animals was conducted.

Deer mice (*Peromyscus maniculatus*) were not handled in the same manner as all the other species. When a deer mouse was captured, no data on sex, weight, or any other parameter was collected. Therefore, the number of deer mice reported here includes recaptures. This was a safety consideration intended to minimize potential exposure to Hantavirus.

#### Results

Results from the 2019 Tipton kangaroo rat monitoring are summarized in Figure 3.

No Tipton kangaroo rats were captured at the Strand Grid in 2019. Other animals trapped at the Strand Grid were as follows: 56 Heermann's kangaroo rats (Dipodomys heermanni), 1 Tulare grasshopper mouse (Onychomys torridus tularensis), and 9 deer mice.

The trapping effort at the Southeast Area Grid yielded a total of 6 Tipton kangaroo rats, and one Heermann's kangaroo rat.

#### Discussion



Adult Tipton kangaroo rat

The 2019 year saw a sharp decline in the number of Tipton kangaroo rats captured at KWB. Almost all of the Tipton kangaroo rats captured in any given year occur at the Southeast Area Grid. The 46 individuals captured in 2017

and 43 individuals in 2018 were the highest ever reported. It is not clear why we saw such a substantial decline, as the rainfall appeared to be quite favorable at just slightly above

normal for the season, resulting in very healthy and robust habitat conditions. There was also a sharp drop in Heermann's kangaroo rat captures in 2019, but only at the Southeast Area Grid where just one individual was captured. By contrast, the



Adult Heermann's kangaroo rat

number of Heermann's kangaroo rats captured at the Strand Grid in 2019 (n=52) was only slightly less than the 56 individuals captured at the Strand Grid in 2018 (SVB 2019). The habitats at the two grids are quite different from one another, in that the Strand Grid has become increasingly densely populated with allscale (*Atriplex polycarpa*) shrubs. Heermann's kangaroo rats tend to be better at utilizing dense shrubby areas than the Tipton kangaroo rat. The allscale shrubs were benefitted from the above normal rainfall in 2019 and the shrubs produced an abundance of seeds that were probably utilized by the Heermann's kangaroo rats at the Strand Grid. Regardless, all species of kangaroo rats in the southern San Joaquin Valley and elsewhere are well known to experience large ebbs and flows to their populations for reasons that are largely unexplained, even when their habitats appear to be in a healthy state.

## Sensitive Habitat Botanical Monitoring

#### Introduction

Six special-status plant species have been reported to occur at the KWB. These are: Hoover's woolly-star (*Eriastrum hooveri*), San Joaquin woollythreads (*Monolopia congdonii*), recurved larkspur (*Delphinium recurvatum*), Kern mallow (*Eremalche kernensis*), Horn's milk-vetch (*Astragalus hornii* var. *hornii*), and slough thistle (*Cirsium crassicaule*). Each year SVB biologists conduct site visits to known populations of the special-status species on the KWB. These site visits continue throughout the late winter and into the early summer and beyond in favorable rainfall years.

#### Results and Discussion

The 2018 - 2019 rain year (October 1, 2018 - September 30, 2019) was a favorable year for special-status plants at the KWB and throughout Kern County. Precipitation in the Bakersfield area was 7.82 inches, which represents a 98% increase from the 3.95 inches of precipitation that was recorded for the 2017 - 2018 rain year, and almost 122% of the long-term normal of 6.12 inches. As a result, all populations of special-status plants appeared healthy and vigorous, with high numbers of individuals observed at most locations at KWB.

San Joaquin woollythreads is the earliest to germinate and bloom of all the specialstatus plants at KWB. Germination is often quite variable, but in most years with adequate precipitation, individual plants begin to germinate in late January or early February. SVB commenced monitoring of known San Joaquin woollythreads populations at KWB on January 28<sup>th</sup>. The two largest populations were visited by SVB biologists and observed a few hundred plants at both populations in the early growth stages of development. Regular visits continued throughout all of the flowering period for San Joaquin woollythreads, and on each occasion living plants were observed up until April 5<sup>th</sup>, when almost all plants had reached senescence.



San Joaquin woollythreads early vegetative stage at Uhler population on Jan. 28, 2019



San Joaquin woollythreads early vegetative stage at Main population on Jan. 28, 2019



San Joaquin woollythreads flowering stage on Feb. 11, 2019



San Joaquin woollythreads late-flowering stage (Mar. 13, 2019)

SVB biologists visited several known populations of Hoover's woolly-star on the KWB in 2019 and found large numbers of several hundred or more plants in vigorous growth throughout the entire blooming season. Like most annual plants in the region, Hoover's woolly-star typically responds well to above average precipitation. This was definitely the case in 2019. SVB biologists observed plants in full bloom still on the KWB into late May.



Hoover's woolly-star in flowering stage on April. 16, 2019

Recurved larkspur occurs at the KWB within one sector of the conservation bank lands on both the eastern and western sides of the Alejandro Canal. The high quality alkali sink scrub habitat in this area of the KWB is ideal for this species. In 2018, only 5 plants were observed (SVB 2019), likely a function of the below normal precipitation last year. In 2019, several hundred plants were observed beginning in early March and continuing

2019 Annual Wildlife Monitoring Report For the Kern Water Bank South Valley Biology Consulting LLC

throughout the blooming season into early May. Most plants were relatively vigorous, producing numerous flowers and fruits.



Recurved larkspur in early flowering stage on Mar. 19, 2019

Recurved larkspur in full bloom on Apr. 19, 2019

The purple-flowered type of Kern mallow is abundant in many areas on the KWB. In 2019, SVB biologists began observing many hundreds to a few thousand plants at the larger populations on the KWB in the early "rosette" vegetative stages of development on February 11<sup>th</sup>. This species was healthy and vigorous at all populations that were visited. The first flowering plants were encountered on March 13<sup>th</sup>. Many populations of Kern mallow are found not only in the conservation bank lands, but also at several locations within the recharge areas where upland habitats are found interspersed between the recharge basins. SVB biologists observed Kern mallow plants still in bloom into early June in 2019 in some of these areas. These plants were likely benefited from an increased growing season resulting from increased soil moisture due to the adjacent recharge operations where these populations are found.



Kern mallow in early vegetative stage on Feb. 11, 2019

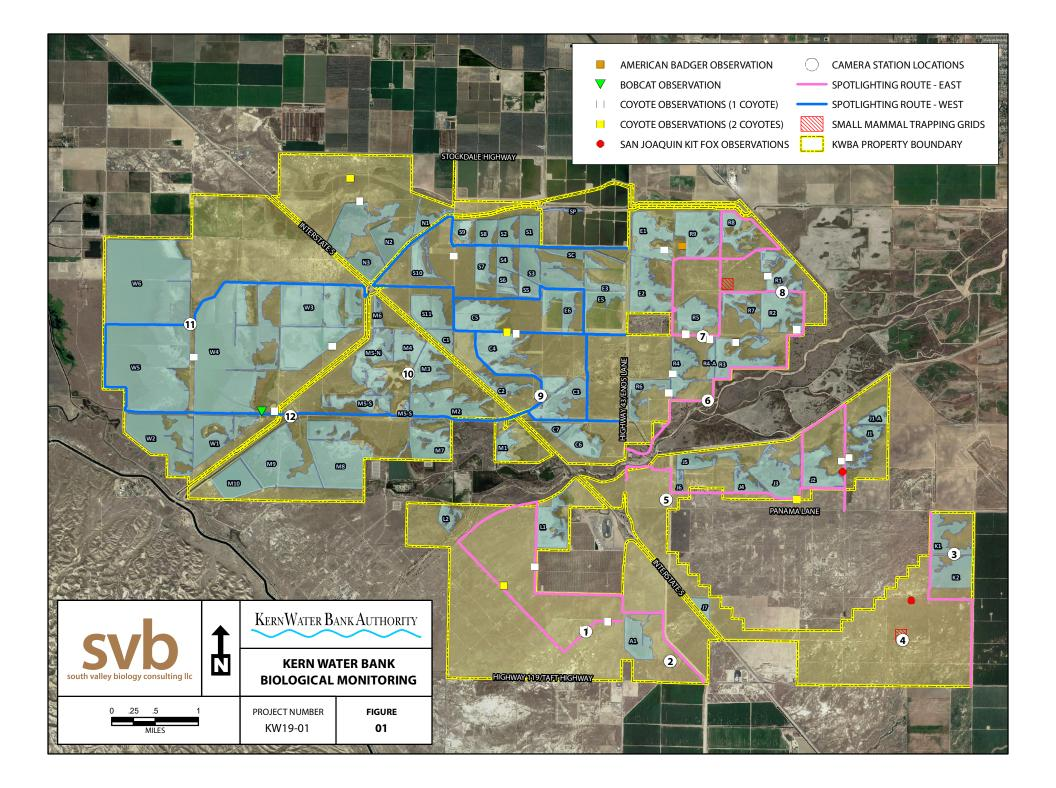


Kern mallow in full robust bloom on Apr. 5, 2019

The 2019 season was an exceptional time at the KWB. The huge variety of wetland and upland habitats were bursting with vigorous plant and animal activities. The conservation bank lands were in excellent form from the abundant precipitation and adaptive management activities that encourage and promote healthy habitats not just for threatened, endangered, and other special-status species, but for the benefit of all the native wildlife that are drawn to this unique place.

### References

- Kern Water Bank Authority. 1997. Habitat conservation plan/natural community conservation plan. Prepared by Kern Water Bank Authority. October 2, 1997.
- South Valley Biology Consulting LLC. 2019. 2018 annual wildlife monitoring report for the Kern Water Bank. Prepared by South Valley Biology Consulting LLC for the Kern Water Bank Authority. July 18, 2019.
- South Valley Biology Consulting LLC. 2016. 2015 annual wildlife monitoring report for the Kern Water Bank. Prepared by South Valley Biology Consulting LLC for the Kern Water Bank Authority. July 11, 2016.



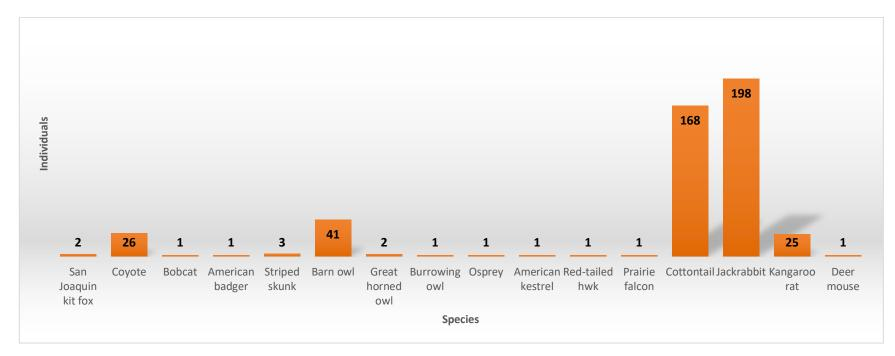


Figure 2. Results of 2019 nighttime spotlighting surveys at the Kern Water Bank.

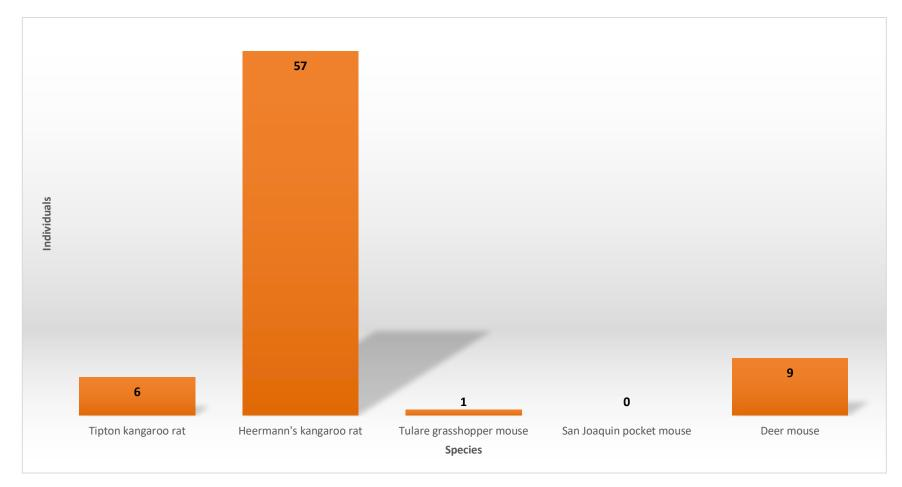


Figure 3. Results of 2019 Tipton kangaroo rat monitoring at the Kern Water Bank.

Appendix F

## Audubon Survey Report



This page intentionally left blank.

Hi Jon

Thanks for allowing us to bird watch on the water bank. I spoke with Steve and he said next weekend after some drying would be better. So Bruce, Denise, and me will be there either March 10 or 11 weather depending. Richard Rudnick might join us.

Here is the summary of birds seen on January 27, 2018. We birded the water bank for around six hours.

eBird Checklist Summary for: Jan 27, 2018 at 12:01 AM to Jan 27, 2018 at 1:59 PM

Number of Checklists: 4 Number of Taxa: 85

8 Cinnamon Teal (4)	12 Double-crested Cormorant (1),(3),(4)
730 Northern Shoveler (4)	143 American White Pelican (3),(4)
46 Gadwall (4)	42 Great Blue Heron (1),(3),(4)
76 American Wigeon (4)	73 Great Egret (3),(4)
14 Mallard (4)	27 Snowy Egret (3),(4)
60 Northern Pintail (4)	37 Black-crowned Night-Heron (3),(4)
9 Green-winged Teal (American) (4)	551 White-faced Ibis (3),(4)
41 Canvasback (4)	3 Turkey Vulture (4)
1 Lesser Scaup (4)	2 Osprey (4)
72 Bufflehead (4)	2 White-tailed Kite (3)
62 Ruddy Duck (4)	4 Northern Harrier (2),(3),(4)
13 California Quail (2),(3)	1 Sharp-shinned Hawk (3)
7 Pied-billed Grebe (4)	2 Cooper's Hawk (3)
7 Eared Grebe (4)	17 Red-tailed Hawk (1),(2),(3),(4)
4 Western Grebe (4)	1 Ferruginous Hawk (4)
14 Clark's Grebe (4)	250 American Coot (4)

2 Black-necked Stilt -- (4) 1 American Avocet -- (4) 126 Black-bellied Plover -- (4) 12 Killdeer -- (3),(4) 49 Dunlin -- (4) 280 Least Sandpiper -- (4) 4 Western Sandpiper -- (4) 400 Long-billed Dowitcher -- (4) 89 Greater Yellowlegs -- (3),(4) 4 Lesser Yellowlegs -- (4) 14 Ring-billed Gull -- (4) 1 Western Gull -- (4) 200 California Gull -- (4) 40 Herring Gull -- (4) 10 Mourning Dove --(1),(3) 6 Greater Roadrunner -- (3) 3 Great Horned Owl -- (3),(4) 4 Belted Kingfisher -- (4) 1 Nuttall's Woodpecker -- (3) 2 Northern Flicker (Red-shafted) -- (1) 10 American Kestrel -- (1),(3),(4) 1 Peregrine Falcon -- (4) 19 Black Phoebe -- (1),(2),(3),(4) 5 Say's Phoebe -- (1),(3),(4) 14 Loggerhead Shrike -- (1),(2),(3),(4) 1 California Scrub-Jay -- (1) 1 American Crow -- (3) 9 Common Raven -- (3),(4) 14 Horned Lark -- (1),(4)

10 Marsh Wren -- (1),(3),(4) 1 Bewick's Wren -- (3) 3 Blue-gray Gnatcatcher -- (3) 3 Ruby-crowned Kinglet -- (3) 1 Western Bluebird -- (3) 1 Mountain Bluebird -- (4) 2 California Thrasher -- (3) 16 Northern Mockingbird -- (1),(2),(3),(4) 3 European Starling -- (3) 261 American Pipit -- (1),(2),(3),(4) 1 Orange-crowned Warbler -- (3) 7 Yellow-rumped Warbler (Audubon's) -- (4) 3 Dark-eyed Junco -- (2) 425 White-crowned Sparrow (Gambel's) --(1),(2),(3),(4)6 Vesper Sparrow -- (3) 83 Savannah Sparrow -- (1),(2),(3),(4) 2 Song Sparrow -- (4) 6 Lincoln's Sparrow -- (3) 1 Swamp Sparrow -- (4) 74 Western Meadowlark -- (1),(2),(3),(4) 14 Red-winged Blackbird -- (1),(2),(3) 1 Brown-headed Cowbird -- (1) 124 Brewer's Blackbird -- (1),(3) 34 House Finch -- (1),(3),(4)

## Appendix G

## **Conservation Easement Legal Description and Preliminary Title Report**



This page intentionally left blank.

### LEGAL DESCRIPTION

### KERN WATER BANK AUTHORITY 2019 CONSERVATION EASEMENT PARCEL

THAT PORTION OF LAND IN THE NORTH HALF OF SECTION 33 AND THE NORTHEAST QUARTER OF SECTION 32, TOWNSHIP 30 SOUTH, RANGE 26 EAST, MOUNT DIABLO BASE AND MERIDIAN, IN THE COUNTY OF KERN, STATE OF CALIFORNIA, MORE PARTICULARLY DESCRIBED AS FOLLOWS:

THE WEST 208.16 FEET OF THE SOUTH HALF OF THE NORTHWEST QUARTER OF THE NORTHEAST QUARTER OF SAID SECTION 33; AND

THE NORTH HALF OF SOUTH HALF OF THE NORTHEAST QUARTER OF SAID SECTION 33; AND

THE EAST 290.18 FEET OF THE NORTHEAST QUARTER OF SOUTHEAST QUARTER OF THE NORTHWEST QUARTER OF SAID SECTION 33; AND

THE SOUTH HALF OF NORTH HALF OF THE NORTHWEST QUARTER OF SAID SECTION 33; AND

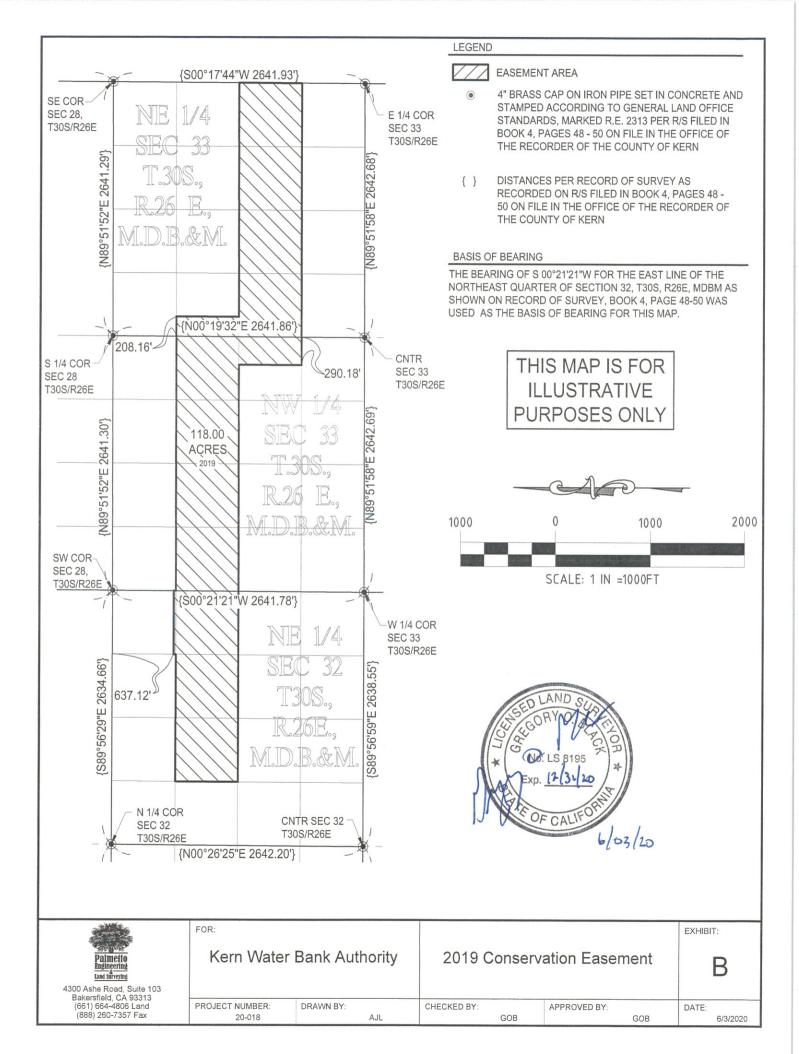
THE NORTHEAST QUARTER OF THE NORTHEAST QUARTER OF THE NORTHEAST QUARTER OF SAID SECTION 32, EXCEPTING THEREFROM THE NORTH 637.12 FEET; AND

THE SOUTH HALF OF THE NORTHEAST QUARTER OF THE NORTHEAST QUARTER OF SAID SECTION 32; AND

THE SOUTHEAST QUARTER OF THE NORTHWEST QUARTER OF THE NORTHEAST QUARTER OF SAID SECTION 32;

CONTAINING 118.00 ACRES MORE OR LESS.





1. Preliminary Report - CA

### **CLTA Preliminary Report Form**

(Rev. 11/06)

Order Number: 1503-4654663 Page Number: 1



First American Title

## **First American Title Company**

8500 Stockdale Hwy., Suite 190 Bakersfield, CA 93311

Jon Parker Kern Water Bank Authority 1620 Mill Rock Way, Suite 500 Bakersfield, CA 93311 Phone: (661)398-4900 Fax: (661)398-4959

Customer Reference: Order Number:

Title Officer: Phone: Fax No.: E-Mail: Property: Section 33 1503-4654663 (NA)

Nick Ashcraft (661)617-1471 (866)225-9007 nashcraft@firstam.com Vacant Land CA

### **PRELIMINARY REPORT**

In response to the above referenced application for a policy of title insurance, this company hereby reports that it is prepared to issue, or cause to be issued, as of the date hereof, a Policy or Policies of Title Insurance describing the land and the estate or interest therein hereinafter set forth, insuring against loss which may be sustained by reason of any defect, lien or encumbrance not shown or referred to as an Exception below or not excluded from coverage pursuant to the printed Schedules, Conditions and Stipulations of said Policy forms.

The printed Exceptions and Exclusions from the coverage and Limitations on Covered Risks of said policy or policies are set forth in Exhibit A attached. *The policy to be issued may contain an arbitration clause. When the Amount of Insurance is less than that set forth in the arbitration clause, all arbitrable matters shall be arbitrated at the option of either the Company or the Insured as the exclusive remedy of the parties.* Limitations on Covered Risks applicable to the CLTA and ALTA Homeowner's Policies of Title Insurance which establish a Deductible Amount and a Maximum Dollar Limit of Liability for certain coverages are also set forth in Exhibit A. Copies of the policy forms should be read. They are available from the office which issued this report.

Please read the exceptions shown or referred to below and the exceptions and exclusions set forth in Exhibit A of this report carefully. The exceptions and exclusions are meant to provide you with notice of matters which are not covered under the terms of the title insurance policy and should be carefully considered.

It is important to note that this preliminary report is not a written representation as to the condition of title and may not list all liens, defects, and encumbrances affecting title to the land.

This report (and any supplements or amendments hereto) is issued solely for the purpose of facilitating the issuance of a policy of title insurance and no liability is assumed hereby. If it is desired that liability be assumed prior to the issuance of a policy of title insurance, a Binder or Commitment should be requested.

First American Title Page 1 of 15

Dated as of June 23, 2014 at 7:30 A.M.

The form of Policy of title insurance contemplated by this report is:

To Be Determined

A specific request should be made if another form or additional coverage is desired.

Title to said estate or interest at the date hereof is vested in:

KERN WATER BANK AUTHORITY

The estate or interest in the land hereinafter described or referred to covered by this Report is:

A fee.

The Land referred to herein is described as follows:

(See attached Legal Description)

At the date hereof exceptions to coverage in addition to the printed Exceptions and Exclusions in said policy form would be as follows:

- 1. General and special taxes and assessments for the fiscal year 2014-2015, a lien not yet due or payable.
- 2. General and special taxes and assessments for the fiscal year 2013-2014 are exempt.
- 3. Taxes and assessments, if any, of the North Kern Water Storage District.
- 4. The lien of supplemental taxes, if any, assessed pursuant to Chapter 3.5 commencing with Section 75 of the California Revenue and Taxation Code.
- 5. Any title or claim of interest of the United States of America, the State of California, or claimants thereunder, based upon the assertion that said land was known to be mineral in character on June 1, 1855, the date the survey thereof was approved by the Surveyor General.
- 6. The effect of a map purporting to show the land and other property, filed April 9, 1937 in Book 4, Page(s) 48, 49 and 50 of Record of Surveys.
- 7. An oil and gas lease executed by Kern County Land Company, a California corporation as lessor and Richard S. Rheem, doing business under the fictitious name of Richard S. Rheem, operator as lessee, recorded November 13, 1963 in Book 3662, Page 542 of Official Records.

Defects, liens, encumbrances or other matters affecting the leasehold estate, whether or not shown by the public records.

First American Title Page 2 of 15

8. Terms, provisions, covenants, restrictions and conditions contained in a document executed pursuant to the California Land Conservation Act of 1965 (Williamson Act) and recorded February 27, 1970 as Instrument No. 10922 in Book 4372, Page 684 of Official Records.

Affects: The land and other property.

- 9. An easement for canal and incidental purposes, recorded December 6, 1978 in Book 5159, Page 2217 of Official Records.
  In Favor of: North Kern Water Storage District
  Affects: As described therein
- 10. An unrecorded license affecting the portion of said land and for the purposes stated herein, and incidental purposes

In Favor Of:	The Norwalk Company
For:	Pipeline
Disclosed By:	Second Amendment of Pipe Line License Agreement
Recorded:	February 23, 1981 in Book 5353 Page 2351, of Official Records

Affects those portions of said land more particularly described therein.

- 11. Easements, Covenants and Conditions contained in the deed from Tenneco West, Inc., as Grantor, to the State of California, as Grantee, recorded August 31, 1988 as Instrument No. 025340 in Book 6158, Page 1098 of Official Records. Reference being made to the document for full particulars, but deleting any covenant, condition, or restriction indicating a preference, limitation or discrimination based on race, color, religion, sex, sexual orientation, familial status, disability, handicap, national origin, genetic information, gender, gender identity, gender expression, source of income (as defined in California Government Code § 12955(p)) or ancestry, to the extent such covenants, conditions or restrictions violation 42 U.S.C. § 3604(c) or California Government Code § 12955. Lawful restrictions under state and federal law on the age of occupants in senior housing or housing for older persons shall not be construed as restrictions based on familial status.
- 12. A notice of assessment recorded April 17, 1996 as Instrument No. 0196049557 of Official Records, executed by the Kern Community College District.
- 13. An easement for state highway and incidental purposes, recorded August 9, 1996 as Instrument No. 0196101605 of Official Records.

In Favor of:	The State of California
Affects:	The South 30 feet of said land

14. Covenants, conditions, restrictions and easements in the document recorded August 9, 1996 as Instrument No. 0196102058 of Official Records, but deleting any covenant, condition, or restriction indicating a preference, limitation or discrimination based on race, color, religion, sex, sexual orientation, familial status, disability, handicap, national origin, genetic information, gender, gender identity, gender expression, source of income (as defined in California Government Code § 12955(p)) or ancestry, to the extent such covenants, conditions or restrictions violation 42 U.S.C. § 3604(c) or California Government Code § 12955. Lawful restrictions under state and federal law on the age of occupants in senior housing or housing for older persons shall not be construed as restrictions based on familial status.

First American Title Page 3 of 15

- 15. The terms and provisions contained in the document entitled Trust Agreement, executed by and between Westside Mutual Water Company, LLC, a California limited liability company and Kern Water Bank Authority, a public entity created pursuant to the Joint Exercise of Powers Act, recorded August 22, 1996, as Instrument No. 0196107584 of Official Records.
- 16. The terms and provisions contained in the document entitled "Memorandum of Transfer of Water in Storage" recorded August 26, 1996 as Instrument No. 0196108972 of Official Records.
- 17. An oil and gas lease executed by Enron Oil & Gas Company, a Delaware corporation as lessor and Sacramento Energy, Inc. as lessee, recorded May 28, 1997 as Instrument No. 0197070612 of Official Records.

The effect of a document entitled "Partial Surrender and Quitclaim of Oil, Gas and Mineral Lease", recorded December 31, 1998 as Instrument No. 0198185643 of Official Records.

The effect of a document entitled "Partial Surrender and Quitclaim of Oil, Gas and Mineral Lease", recorded July 31, 2008 as Instrument No. 0208121918 of Official Records.

Defects, liens, encumbrances or other matters affecting the leasehold estate, whether or not shown by the public records.

18. A deed of trust to secure the performance of an agreement or other obligation, recorded November 25, 2003 as Instrument No. 0203256936 of Official Records.

Dated:	November 1, 2003
Trustor:	Kern Water Bank Authority
Trustee:	American Securities Company, a corporation
Beneficiary:	Wells Fargo Bank, National Association

Affects: The land and other property.

- 19. The terms and provisions contained in the document entitled "Assignment and Pledge of Water and Water Rights" recorded March 31, 2004 as Instrument No. 0204070851 of Official Records.
- 20. An easement for public utilities and incidental purposes, recorded April 26, 2005 as Instrument No. 0205103812 of Official Records.

In Favor of:Pacific Gas and Electric Company, a California corporationAffects:As described therein

The location of the easement cannot be determined from record information.

Terms and provisions contained in the above document.

21. An oil and gas lease executed by Vintage Production California LLC as lessor and Compass Global Resources as lessee, recorded October 11, 2006 as Instrument No. 0206252506 of Official Records.

Defects, liens, encumbrances or other matters affecting the leasehold estate, whether or not shown by the public records.

First American Title Page 4 of 15

- 22. The terms and provisions contained in the document entitled "Notice of Intent to Preserve Mineral Rights" recorded November 17, 2006 as Instrument No. 0206286186 of Official Records.
- 23. Rights of the public in and to that portion of the land lying within any Road, Street, Alley or Highway.
- 24. Water rights, claims or title to water, whether or not shown by the public records.
- 25. Rights of parties in possession.

### Prior to the issuance of any policy of title insurance, the Company will require:

26. With respect to Kern Bank Water Authority, we will require copies of the articles of organization, bylaws, and other governing documents and any amendments thereto. Other requirements will be made following a review of such documents.

### **INFORMATIONAL NOTES**

Note: The policy to be issued may contain an arbitration clause. When the Amount of Insurance is less than the certain dollar amount set forth in any applicable arbitration clause, all arbitrable matters shall be arbitrated at the option of either the Company or the Insured as the exclusive remedy of the parties. If you desire to review the terms of the policy, including any arbitration clause that may be included, contact the office that issued this Commitment or Report to obtain a sample of the policy jacket for the policy that is to be issued in connection with your transaction.

- 1. The property covered by this report is vacant land.
- 2. According to the public records, there has been no conveyance of the land within a period of twenty-four months prior to the date of this report, except as follows:

None

The map attached, if any, may or may not be a survey of the land depicted hereon. First American expressly disclaims any liability for loss or damage which may result from reliance on this map except to the extent coverage for such loss or damage is expressly provided by the terms and provisions of the title insurance policy, if any, to which this map is attached.

First American Title Page 6 of 15

### LEGAL DESCRIPTION

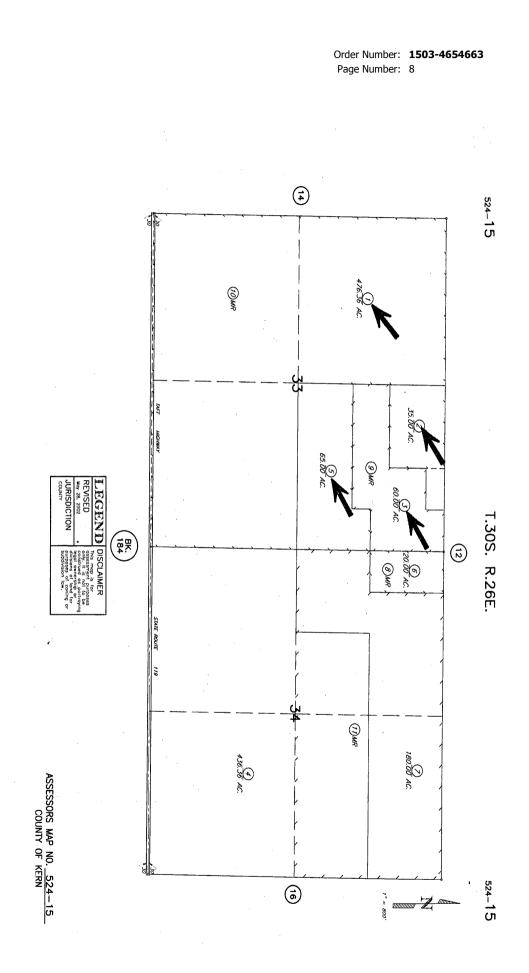
Real property in the unincorporated area of the County of Kern, State of California, described as follows:

ALL OF SECTION 33, TOWNSHIP 30 SOUTH, RANGE 26 EAST, MOUNT DIABLO MERIDIAN, IN THE UNINCORPORATED AREA OF THE COUNTY OF KERN, STATE OF CALIFORNIA, ACCORDING TO THE OFFICIAL PLAT THEREOF.

EXCEPT ALL OIL, GAS AND OTHER HYDROCARBONS AND ALL OTHER MINERALS OF WHATEVER KIND OR CHARACTER (ALL HEREIN COLLECTIVELY CALLED "MINERALS") NOW KNOWN TO EXIST OR HEREAFTER DISCOVERED (IT BEING INTENDED THAT THE WORD "MINERALS" AS USED HEREIN SHALL BE DEFINED IN THE BROADEST SENSE OF THE WORD AND SHALL INCLUDE, BUT NOT BE LIMITED TO OIL, GAS, OTHER HYDROCARBONS AND ALL OTHER MINERAL SUBSTANCES AND PRODUCTS, BOTH METALLIC AND NON-METALLIC, SOLID, LIQUID, OR GASEOUS), WHICH ARE UPON, IN, UNDER OR MAY BE PRODUCED FROM SAID REAL PROPERTY ALL SALT WATER (WATER CONTAINING OVER 10,000 P.P.M. T.D.S.) WHICH IS IN, UNDER OR MAY BE PRODUCED FROM SAID REAL PROPERTY; TOGETHER WITH THE SPECIFIC RIGHTS ENUMERATED AND MADE A PART OF THEREIN, ALL AS RESERVED BY TENNECO WEST, INC., A DELAWARE CORPORATION, IN DEED RECORDED AUGUST 31, 1988 IN BOOK 6158 PAGE 1098, OF OFFICIAL RECORDS.

APN: 524-150-01, 524-150-02, 524-150-03 and 524-150-05

First American Title Page 7 of 15



First American Title Page 8 of 15

### NOTICE

Section 12413.1 of the California Insurance Code, effective January 1, 1990, requires that any title insurance company, underwritten title company, or controlled escrow company handling funds in an escrow or sub-escrow capacity, wait a specified number of days after depositing funds, before recording any documents in connection with the transaction or disbursing funds. This statute allows for funds deposited by wire transfer to be disbursed the same day as deposit. In the case of cashier's checks or certified checks, funds may be disbursed the next day after deposit. In order to avoid unnecessary delays of three to seven days, or more, please use wire transfer, cashier's checks, or certified checks whenever possible.

First American Title Page 9 of 15

### WIRE INSTRUCTIONS

for First American Title Company, Demand/Draft Sub-Escrow Deposits Kern County, California

- PAYABLE TO: First American Title Company
- BANK: First American Trust, FSB
- ADDRESS: 5 First American Way, Santa Ana, CA 92707
- ACCOUNT NO: 3007450000
- ROUTING NUMBER: 122241255

PLEASE REFERENCE THE FOLLOWING:

- PROPERTY: Vacant Land, CA
- FILE NUMBER: 1503-4654663 (NA)
- ATTENTION: Nick Ashcraft

PLEASE USE THE ABOVE INFORMATION WHEN WIRING FUNDS TO **First American Title Company**. **FUNDS MUST BE WIRED FROM A BANK WITHIN THE UNITED STATES.** PLEASE NOTIFY **Nick Ashcraft** AT **(661)617-1471** OR **nashcraft@firstam.com** WHEN YOU HAVE TRANSMITTED YOUR WIRE.

IF YOUR FUNDS ARE BEING WIRED FROM A NON-U.S. BANK, ADDITIONAL CHARGES MAY APPLY. PLEASE CONTACT YOUR ESCROW OFFICER/CLOSER FOR INTERNATIONAL WIRING INSTRUCTIONS.

PLEASE NOTE THAT AN ACH TRANSFER IS NOT THE SAME AS A WIRE, REQUIRES ADDITIONAL TIME FOR CLEARANCE AND MAY DELAY CLOSING.

FIRST AMERICAN TRUST CONTACT INFO: Banking Services 1-877-600-9473

### ALL WIRES WILL BE RETURNED IF THE FILE NUMBER AND/OR PROPERTY REFERENCE ARE NOT INCLUDED

First American Title Page 10 of 15

#### EXHIBIT A

#### LIST OF PRINTED EXCEPTIONS AND EXCLUSIONS (BY POLICY TYPE)

### CLTA/ALTA HOMEOWNER'S POLICY OF TITLE INSURANCE (02-03-10) EXCLUSIONS

In addition to the Exceptions in Schedule B, You are not insured against loss, costs, attorneys' fees, and expenses resulting from: 1.

- Governmental police power, and the existence or violation of those portions of any law or government regulation concerning:
  - (a) building; (d) improvements on the Land;
  - (e) land division; and (b) zoning;
  - (c) land use; (f) environmental protection.

This Exclusion does not limit the coverage described in Covered Risk 8.a., 14, 15, 16, 18, 19, 20, 23 or 27.

- 2. The failure of Your existing structures, or any part of them, to be constructed in accordance with applicable building codes. This Exclusion does not limit the coverage described in Covered Risk 14 or 15.
- The right to take the Land by condemning it. This Exclusion does not limit the coverage described in Covered Risk 17. 3.
- 4. Risks:

(a) that are created, allowed, or agreed to by You, whether or not they are recorded in the Public Records;

- (b) that are Known to You at the Policy Date, but not to Us, unless they are recorded in the Public Records at the Policy Date; (c) that result in no loss to You: or
- (d) that first occur after the Policy Date this does not limit the coverage described in Covered Risk 7, 8.e., 25, 26, 27 or 28.
- Failure to pay value for Your Title. 5.
- 6. Lack of a right:

(a) to any land outside the area specifically described and referred to in paragraph 3 of Schedule A; and (b) in streets, alleys, or waterways that touch the Land.

This Exclusion does not limit the coverage described in Covered Risk 11 or 21.

The transfer of the Title to You is invalid as a preferential transfer or as a fraudulent transfer or conveyance under federal bankruptcy, state 7. insolvency, or similar creditors' rights laws.

#### LIMITATIONS ON COVERED RISKS

Your insurance for the following Covered Risks is limited on the Owner's Coverage Statement as follows: For Covered Risk 16, 18, 19, and 21 Your Deductible Amount and Our Maximum Dollar Limit of Liability shown in Schedule A.

Your Deductible Amount	<u>Our Maximum Dollar</u> Limit of Liability
Covered Risk 16: 1% of Policy Amount or \$2,500.00 (whichever is less)	\$10,000.00
Covered Risk 18: 1% of Policy Amount or \$5,000.00 (whichever is less)	\$25,000.00
Covered Risk 19: 1% of Policy Amount or \$5,000.00 (whichever is less)	\$25,000.00
Covered Risk 21: 1% of Policy Amount or \$2,500.00 (whichever is less)	\$5,000.00

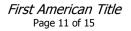
### ALTA RESIDENTIAL TITLE INSURANCE POLICY (6-1-87) **EXCLUSIONS**

In addition to the Exceptions in Schedule B, you are not insured against loss, costs, attorneys' fees, and expenses resulting from:

- Governmental police power, and the existence or violation of any law or government regulation. This includes building and zoning 1. ordinances and also laws and regulations concerning:
  - (a) and use
  - (b) improvements on the land
  - (c) and division
  - (d) environmental protection

This exclusion does not apply to violations or the enforcement of these matters which appear in the public records at Policy Date. This exclusion does not limit the zoning coverage described in Items 12 and 13 of Covered Title Risks.

2. The right to take the land by condemning it, unless:



(a) a notice of exercising the right appears in the public records on the Policy Date

(b) the taking happened prior to the Policy Date and is binding on you if you bought the land without knowing of the taking

- 3. Title Risks:
  - (a) that are created, allowed, or agreed to by you
  - (b) that are known to you, but not to us, on the Policy Date -- unless they appeared in the public records
  - (c) that result in no loss to you
    - (d) that first affect your title after the Policy Date -- this does not limit the labor and material lien coverage in Item 8 of Covered Title Risks
- 4. Failure to pay value for your title.
- 5. Lack of a right:

2.

- (a) to any land outside the area specifically described and referred to in Item 3 of Schedule A OR
- (b) in streets, alleys, or waterways that touch your land

This exclusion does not limit the access coverage in Item 5 of Covered Title Risks.

### 2006 ALTA LOAN POLICY (06-17-06) EXCLUSIONS FROM COVERAGE

The following matters are expressly excluded from the coverage of this policy, and the Company will not pay loss or damage, costs, attorneys' fees, or expenses that arise by reason of:

- 1. (a) Any law, ordinance, permit, or governmental regulation (including those relating to building and zoning) restricting, regulating, prohibiting, or relating to
  - (i) the occupancy, use, or enjoyment of the Land;
  - (ii) the character, dimensions, or location of any improvement erected on the Land;
  - (iii) the subdivision of land; or
  - (iv) environmental protection;

or the effect of any violation of these laws, ordinances, or governmental regulations. This Exclusion 1(a) does not modify or limit the coverage provided under Covered Risk 5.

(b) Any governmental police power. This Exclusion 1(b) does not modify or limit the coverage provided under Covered Risk 6.

- Rights of eminent domain. This Exclusion does not modify or limit the coverage provided under Covered Risk 7 or 8.
- 3. Defects, liens, encumbrances, adverse claims, or other matters
  - (a) created, suffered, assumed, or agreed to by the Insured Claimant;

(b) not Known to the Company, not recorded in the Public Records at Date of Policy, but Known to the Insured Claimant and not disclosed in writing to the Company by the Insured Claimant prior to the date the Insured Claimant became an Insured under this policy; (c) resulting in no loss or damage to the Insured Claimant;

(d) attaching or created subsequent to Date of Policy (however, this does not modify or limit the coverage provided under Covered Risk 11, 13, or 14); or

(e) resulting in loss or damage that would not have been sustained if the Insured Claimant had paid value for the Insured Mortgage.

- 4. Unenforceability of the lien of the Insured Mortgage because of the inability or failure of an Insured to comply with applicable doingbusiness laws of the state where the Land is situated.
- 5. Invalidity or unenforceability in whole or in part of the lien of the Insured Mortgage that arises out of the transaction evidenced by the Insured Mortgage and is based upon usury or any consumer credit protection or truth-in-lending law.
- 6. Any claim, by reason of the operation of federal bankruptcy, state insolvency, or similar creditors' rights laws, that the transaction creating the lien of the Insured Mortgage, is
  - (a) a fraudulent conveyance or fraudulent transfer, or
  - (b) a preferential transfer for any reason not stated in Covered Risk 13(b) of this policy.
- Any lien on the Title for real estate taxes or assessments imposed by governmental authority and created or attaching between Date of Policy and the date of recording of the Insured Mortgage in the Public Records. This Exclusion does not modify or limit the coverage provided under Covered Risk 11(b).

The above policy form may be issued to afford either Standard Coverage or Extended Coverage. In addition to the above Exclusions from Coverage, the Exceptions from Coverage in a Standard Coverage policy will also include the following Exceptions from Coverage:

#### **EXCEPTIONS FROM COVERAGE**

This policy does not insure against loss or damage (and the Company will not pay costs, attorneys' fees or expenses) that arise by reason of:

- 1. (a) Taxes or assessments that are not shown as existing liens by the records of any taxing authority that levies taxes or assessments on real property or by the Public Records; (b) proceedings by a public agency that may result in taxes or assessments, or notices of such proceedings, whether or not shown by the records of such agency or by the Public Records.
- 2. Any facts, rights, interests, or claims that are not shown by the Public Records but that could be ascertained by an

First American Title Page 12 of 15 3.

4.

#### Order Number: **1503-4654663** Page Number: 13

inspection of the Land or that may be asserted by persons in possession of the Land.

- Easements, liens or encumbrances, or claims thereof, not shown by the Public Records.
- Any encroachment, encumbrance, violation, variation, or adverse circumstance affecting the Title that would be disclosed by an accurate and complete land survey of the Land and not shown by the Public Records.
- 5. (a) Unpatented mining claims; (b) reservations or exceptions in patents or in Acts authorizing the issuance thereof; (c) water
- rights, claims or title to water, whether or not the matters excepted under (a), (b), or (c) are shown by the Public Records.
- 6. Any lien or right to a lien for services, labor or material not shown by the public records.

### 2006 ALTA OWNER'S POLICY (06-17-06) EXCLUSIONS FROM COVERAGE

The following matters are expressly excluded from the coverage of this policy, and the Company will not pay loss or damage, costs, attorneys' fees, or expenses that arise by reason of:

- 1. (a) Any law, ordinance, permit, or governmental regulation (including those relating to building and zoning) restricting, regulating, prohibiting, or relating to
  - (i) the occupancy, use, or enjoyment of the Land;
  - (ii) the character, dimensions, or location of any improvement erected on the Land;
  - (iii) the subdivision of land; or
  - (iv) environmental protection;

or the effect of any violation of these laws, ordinances, or governmental regulations. This Exclusion 1(a) does not modify or limit the coverage provided under Covered Risk 5.

(b) Any governmental police power. This Exclusion 1(b) does not modify or limit the coverage provided under Covered Risk 6.

2. Rights of eminent domain. This Exclusion does not modify or limit the coverage provided under Covered Risk 7 or 8.

- 3. Defects, liens, encumbrances, adverse claims, or other matters
  - (a) created, suffered, assumed, or agreed to by the Insured Claimant;

(b) not Known to the Company, not recorded in the Public Records at Date of Policy, but Known to the Insured Claimant and not disclosed in writing to the Company by the Insured Claimant prior to the date the Insured Claimant became an Insured under this policy;(c) resulting in no loss or damage to the Insured Claimant;

(d) attaching or created subsequent to Date of Policy (however, this does not modify or limit the coverage provided under Covered Risk 9 or 10); or

(e) resulting in loss or damage that would not have been sustained if the Insured Claimant had paid value for the Title.

- Any claim, by reason of the operation of federal bankruptcy, state insolvency, or similar creditors' rights laws, that the transaction vesting the Title as shown in Schedule A, is
- (a) a fraudulent conveyance or fraudulent transfer, or
- (b) a preferential transfer for any reason not stated in Covered Risk 9 of this policy.
- 5. Any lien on the Title for real estate taxes or assessments imposed by governmental authority and created or attaching between Date of Policy and the date of recording of the deed or other instrument of transfer in the Public Records that vests Title as shown in Schedule A.

The above policy form may be issued to afford either Standard Coverage or Extended Coverage. In addition to the above Exclusions from Coverage, the Exceptions from Coverage in a Standard Coverage policy will also include the following Exceptions from Coverage:

### EXCEPTIONS FROM COVERAGE

This policy does not insure against loss or damage (and the Company will not pay costs, attorneys' fees or expenses) that arise by reason of:

- 1. (a) Taxes or assessments that are not shown as existing liens by the records of any taxing authority that levies taxes or assessments on real property or by the Public Records; (b) proceedings by a public agency that may result in taxes or assessments, or notices of such proceedings, whether or not shown by the records of such agency or by the Public Records.
- 2. Any facts, rights, interests, or claims that are not shown by the Public Records but that could be ascertained by an
- inspection of the Land or that may be asserted by persons in possession of the Land.
- 3. Easements, liens or encumbrances, or claims thereof, not shown by the Public Records.
- 4. Any encroachment, encumbrance, violation, variation, or adverse circumstance affecting the Title that would be disclosed by an accurate and complete land survey of the Land and not shown by the Public Records.
- 5. (a) Unpatented mining claims; (b) reservations or exceptions in patents or in Acts authorizing the issuance thereof; (c) water rights, claims or title to water, whether or not the matters excepted under (a), (b), or (c) are shown by the Public Records.
- 6. Any lien or right to a lien for services, labor or material not shown by the public records.

First American Title Page 13 of 15

### ALTA EXPANDED COVERAGE RESIDENTIAL LOAN POLICY (07-26-10) EXCLUSIONS FROM COVERAGE

The following matters are expressly excluded from the coverage of this policy, and the Company will not pay loss or damage, costs, attorneys' fees, or expenses that arise by reason of:

- 1. (a) Any law, ordinance, permit, or governmental regulation (including those relating to building and zoning) restricting, regulating, prohibiting, or relating to
  - (i) the occupancy, use, or enjoyment of the Land;
  - (ii) the character, dimensions, or location of any improvement erected on the Land;
  - (iii) the subdivision of land; or
  - (iv) environmental protection;

or the effect of any violation of these laws, ordinances, or governmental regulations. This Exclusion 1(a) does not modify or limit the coverage provided under Covered Risk 5, 6, 13(c), 13(d), 14 or 16.

(b) Any governmental police power. This Exclusion 1(b) does not modify or limit the coverage provided under Covered Risk 5, 6, 13(c), 13(d), 14 or 16.

2. Rights of eminent domain. This Exclusion does not modify or limit the coverage provided under Covered Risk 7 or 8.

3. Defects, liens, encumbrances, adverse claims, or other matters

(a) created, suffered, assumed, or agreed to by the Insured Claimant;

(b) not Known to the Company, not recorded in the Public Records at Date of Policy, but Known to the Insured Claimant and not disclosed in writing to the Company by the Insured Claimant prior to the date the Insured Claimant became an Insured under this policy;(c) resulting in no loss or damage to the Insured Claimant;

(d) attaching or created subsequent to Date of Policy (however, this does not modify or limit the coverage provided under Covered Risk 11, 16, 17, 18, 19, 20, 21, 22, 23, 24, 27 or 28); or

(e) resulting in loss or damage that would not have been sustained if the Insured Claimant had paid value for the Insured Mortgage.

- 4. Unenforceability of the lien of the Insured Mortgage because of the inability or failure of an Insured to comply with applicable doingbusiness laws of the state where the Land is situated.
- 5. Invalidity or unenforceability in whole or in part of the lien of the Insured Mortgage that arises out of the transaction evidenced by the Insured Mortgage and is based upon usury or any consumer credit protection or truth-in-lending law. This Exclusion does not modify or limit the coverage provided in Covered Risk 26.
- 6. Any claim of invalidity, unenforceability or lack of priority of the lien of the Insured Mortgage as to Advances or modifications made after the Insured has Knowledge that the vestee shown in Schedule A is no longer the owner of the estate or interest covered by this policy. This Exclusion does not modify or limit the coverage provided in Covered Risk 11.
- 7. Any lien on the Title for real estate taxes or assessments imposed by governmental authority and created or attaching subsequent to Date of Policy. This Exclusion does not modify or limit the coverage provided in Covered Risk 11(b) or 25.
- 8. The failure of the residential structure, or any portion of it, to have been constructed before, on or after Date of Policy in accordance with applicable building codes. This Exclusion does not modify or limit the coverage provided in Covered Risk 5 or 6.
- 9. Any claim, by reason of the operation of federal bankruptcy, state insolvency, or similar creditors' rights laws, that the transaction creating the lien of the Insured Mortgage, is

(a) a fraudulent conveyance or fraudulent transfer, or

(b) a preferential transfer for any reason not stated in Covered Risk 27(b) of this policy.

First American Title Page 14 of 15



First American Title

#### Privacy Information

We Are Committed to Safeguarding Customer Information In order to better serve your needs now and in the future, we may ask you to provide us with certain information. We understand that you may be concerned about what we will do with such subsidiaries we have adopted this Privacy Policy to govern the use and handling of your personal information.

#### Applicability

This Privacy Policy governs our use of the information that you provide to us. It does not govern the manner in which we may use information we have obtained from any other source, such as information obtained from a public record or from another person or entity. First American has also adopted broader guidelines that govern our use of personal information regardless of its source. First American calls these guidelines its Fair Information Values.

#### Types of Information

- Depending upon which of our services you are utilizing, the types of nonpublic personal information that we may collect include: Information we receive from you on applications, forms and in other communications to us, whether in writing, in person, by telephone or any other means; Information about your transactions with us, our affiliated companies, or others; and

  - Information we receive from a consumer reporting agency.

Use of Information

Use of information We request information from you for our own legitimate business purposes and not for the benefit of any nonaffiliated party. Therefore, we will not release your information to nonaffiliated parties except: (1) as necessary for us to provide the product or service you have requested of us; or (2) as permitted by law. We may, however, store such information indefinitely, including the period after which any customer relationship has ceased. Such information may be used for any internal purpose, such as quality control efforts or customer analysis. We may also provide all of the types of nonpublic personal information listed above to one or more of our affiliated companies. Such affiliated companies, loude financial service providers, such as title insurers, property and casualty insurers, and trust and investment advisory companies, involved in real estate services, such as appraisal companies, how ewaranty companies and escrow companies. Furthermore, we may also provide all the information we collect, as described above, to companies that perform marketing services on our behalf, on behalf of our affiliated companies or to other financial institutions with whom we or our affiliated companies have joint marketing agreements.

#### Former Customers

Even if you are no longer our customer, our Privacy Policy will continue to apply to you.

#### Confidentiality and Security

Control we will use our best efforts to ensure that no unauthorized parties have access to any of your information. We restrict access to nonpublic personal information about you to those individuals and entities who need to know that information to provide products or services to you. We will use our best efforts to train and oversee our employees and agents to ensure that your information will be handled responsibly and in accordance with this Privacy Policy and First American's Fair Information Values. We currently maintain physical, electronic, and procedural safeguards that comply with federal regulations to guard your nonpublic personal information.

#### Information Obtained Through Our Web Site

In ormation obtained in ough our web site First American Financial Corporation is sensitive to privacy issues on the Internet. We believe it is important you know how we treat the information about you we receive on the Internet. In general, you can visit First American or its affiliates' Web sites on the World Wide Web without telling us who you are or revealing any information about yourself. Our Web servers collect the

In general, you can visit First American or its atfiliates' Web sites on the World Wide Web without telling us who you are or revealing any information about yourself. Our Web servers collect the domain names, not the e-mail addresses, of visitors. This information is aggregated to measure the number of visits, average time spent on the site, pages viewed and similar information. First American uses this information to measure the use of our site and to develop ideas to improve the content of our site. There are times, however, when we may need information from you, such as your name and email address. When information is needed, we will use our best efforts to let you know at the time of collection how we will use the personal information. Usually, the personal information we collect is used only by us to respond to your inquiry, process an order or allow you to access specific account/profile information. If you choose to share any personal information with us, we will only use it in accordance with the policies outlined above.

Business Relationships First American Financial Corporation's site and its affiliates' sites may contain links to other Web sites. While we try to link only to sites that share our high standards and respect for privacy, we are not responsible for the content or the privacy practices employed by other sites

#### Cookies

Some of First American's Web sites may make use of "cookie" technology to measure site activity and to customize information to your personal tastes. A cookie is an element of data that a Web site Some of this American's web sites may make use of cooke technology to measure site activity and to customize information to your personal tastes. A cooke is an element of data that a web site can send to your browser, which may then store the cookie on your hard drive. <u>FirstAm.com</u> uses stored cookies. The goal of this technology is to better serve you when visiting our site, save you time when you are here and to provide you with a more meaningful and

productive Web site experience.

#### Fair Information Values

Fairness We consider consumer expectations about their privacy in all our businesses. We only offer products and services that assure a favorable balance between consumer benefits and consumer

Public Record We believe that an open public record creates significant value for society, enhances consumer choice and creates consumer opportunity. We actively support an open public record

and emphasize its importance and contribution to our economy. Use We believe we should behave responsibly when we use information about a consumer in our business. We will obey the laws governing the collection, use and dissemination of data. Accuracy We will take reasonable steps to help assure the accuracy of the data we collect, use and disseminate. Where possible, we will take reasonable steps to correct inaccurate information. When, as with the public record, we cannot correct inaccurate information, we will take all reasonable steps to assist consumers in identifying the source of the erroneous data so that the consumer can secure the required corrections.

Education We endeavor to educate the users of our products and services, our employees and others in our industry about the importance of consumer privacy. We will instruct our employees on our fair information values and on the responsible collection and use of data. We will encourage others in our industry to collect and use information in a responsible manner. Security We will maintain appropriate facilities and systems to protect against unauthorized access to and corruption of the data we maintain.

Form 50-PRIVACY (9/1/10)

Page 1 of 1

Privacy Information (2001-2010 First American Financial Corporation)

First American Title Page 15 of 15

2. Exhibit A

### Exhibit "A"

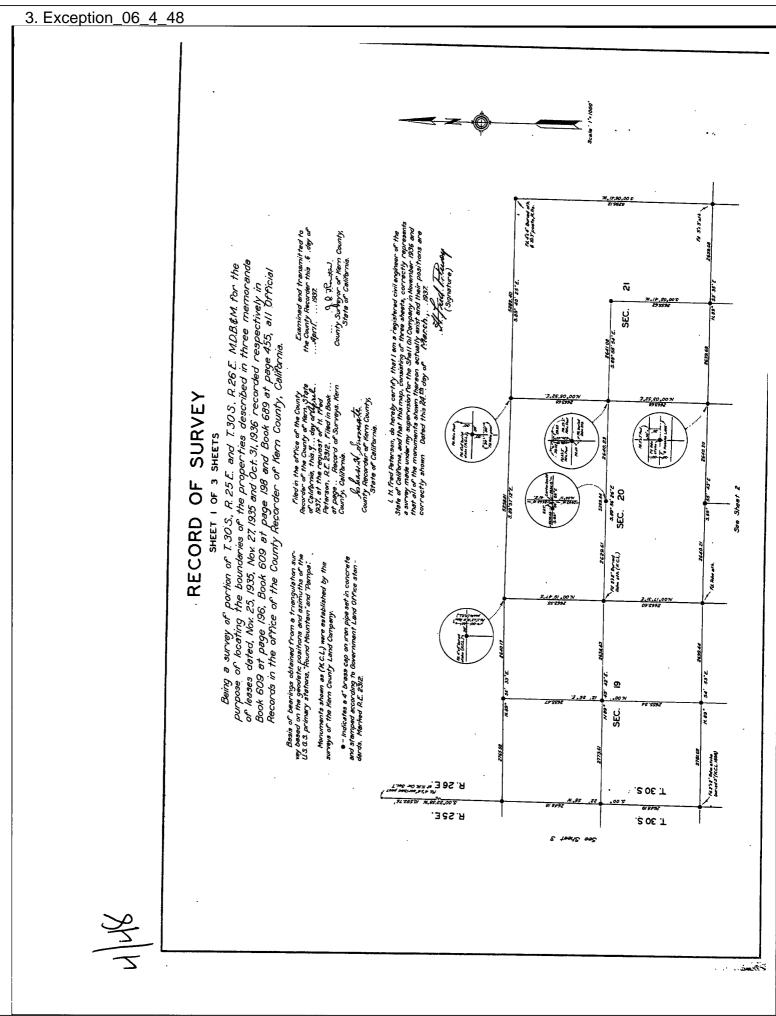
### Legal Description

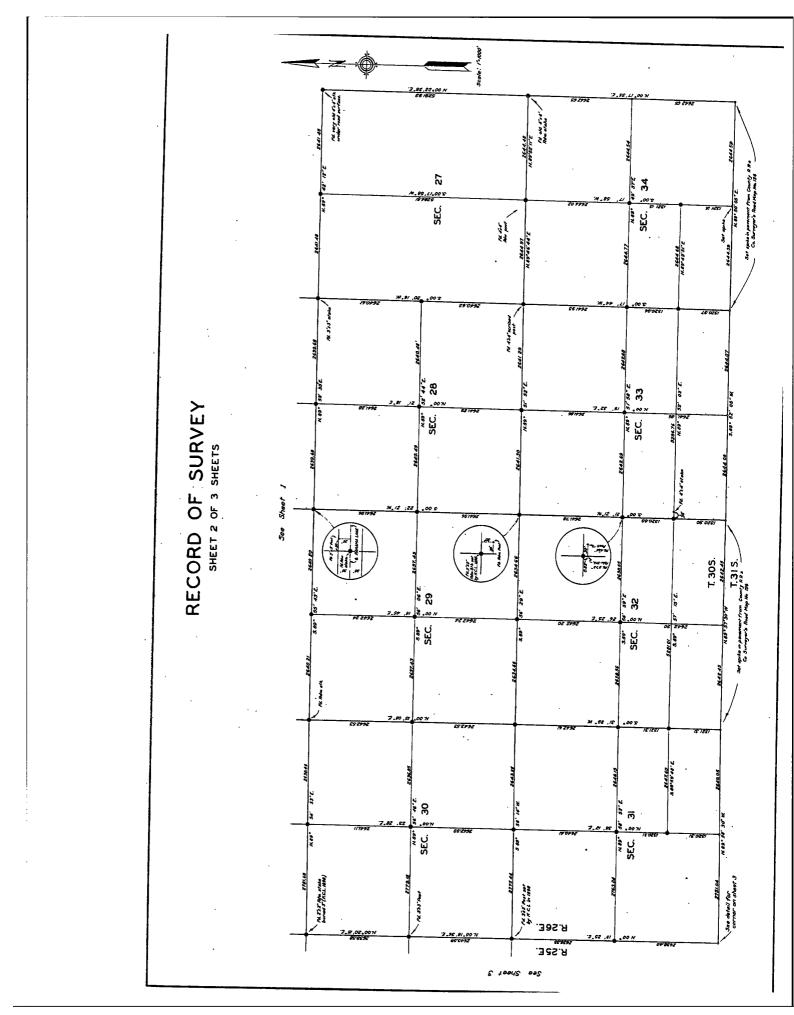
A.P.N.: 524-150-01 & 02 and 524-150-03 & 05 and 524-150-03-00-2 and 524-150-01-00-6

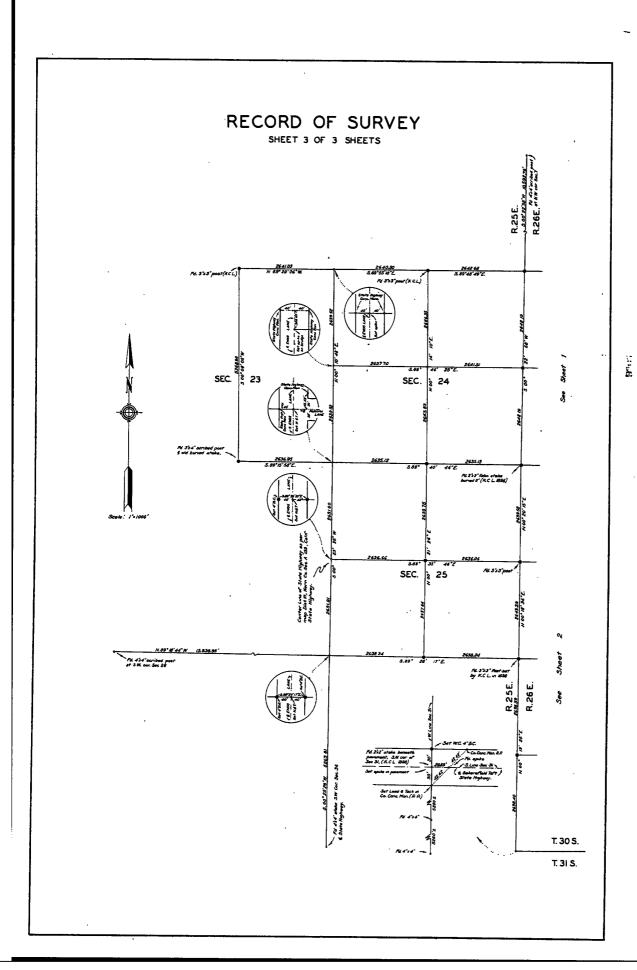
Real property in the unincorporated area of the County of Kern, State of California, described as follows:

ALL OF SECTION 33, TOWNSHIP 30 SOUTH, RANGE 26 EAST, MOUNT DIABLO MERIDIAN, IN THE UNINCORPORATED AREA OF THE COUNTY OF KERN, STATE OF CALIFORNIA, ACCORDING TO THE OFFICIAL PLAT THEREOF.

EXCEPT ALL OIL, GAS AND OTHER HYDROCARBONS AND ALL OTHER MINERALS OF WHATEVER KIND OR CHARACTER (ALL HEREIN COLLECTIVELY CALLED "MINERALS") NOW KNOWN TO EXIST OR HEREAFTER DISCOVERED (IT BEING INTENDED THAT THE WORD "MINERALS" AS USED HEREIN SHALL BE DEFINED IN THE BROADEST SENSE OF THE WORD AND SHALL INCLUDE, BUT NOT BE LIMITED TO OIL, GAS, OTHER HYDROCARBONS AND ALL OTHER MINERAL SUBSTANCES AND PRODUCTS, BOTH METALLIC AND NON-METALLIC, SOLID, LIQUID, OR GASEOUS), WHICH ARE UPON, IN, UNDER OR MAY BE PRODUCED FROM SAID REAL PROPERTY ALL SALT WATER (WATER CONTAINING OVER 10,000 P.P.M. T.D.S.) WHICH IS IN, UNDER OR MAY BE PRODUCED FROM SAID REAL PROPERTY; TOGETHER WITH THE SPECIFIC RIGHTS ENUMERATED AND MADE A PART OF THEREIN, ALL AS RESERVED BY TENNECO WEST, INC., A DELAWARE CORPORATION, IN DEED RECORDED AUGUST 31, 1988 IN BOOK 6158 PAGE 1098, OF OFFICIAL RECORDS.







4. Exception\_07\_3662\_542

ORIGINAL BOON 3652 FAGE 542 70986 RECORDING REQUESTED BY WHEN RECORDED MAIL TO Richard J. Rhun, Ope 1831 Truften loc Baberspull, Calif

Memorandum of

KERN COUNTY LAND COMPANY, Owner,

and

RICHARD S. RHEEM, doing business under the fictitious name of Richard S. Rheem, Operator

Lessee.

Note to the County Recorder: Please index this instrument under Oil and Gas Leases as well as under Memoranda of Leases.

RECORDED IN OFFICIAL RECORDS OF KERN COUNTY, CALIFORNIA NOV 1 3 1963 Mile. Fee 2 P M B, M RAY A, VERCAMMEN, County Recorder

BCON 3662 FACE 543

#### Memorandum of

### 

THIS MEMORANDUM OF LEASE, dated between KERN COUNTY LAND COMPANY, a California corporation, hereinafter called "Owner", and **RICHARD S. RHEEM**, doing business under the fictitious name of Richard S. Rheem, Operator,

hereinafter called "Lessee" (whether one or more).

### WITNESSETH THAT:

Owner hereby leases to Lessee and Lessee hereby leases from Owner, for the purpose of exploring and drilling for and producing hydrocarbons, all those lands situated in Kern County, California, particularly described in Exhibit A attached hereto, and hereby made a part hereof.

This lease is made upon and is subject to each and all of the terms, provisions, covenants and conditions set forth in that certain Oil and Gas Lease of even date herewith between the parties hereto covering the lands hereinabove described, and said Oil and Gas Lease is hereby incorporated herein with the same force and effect as though herein set forth at length.

Upon the termination of said lease, either in whole or in part and whether by surrender or otherwise. Lessee agrees to deliver to Owner a quitclaim deed covering all rights of Lessee in and to the lands as to which said lease shall so terminate, and the parties agree that the effect of any such quitclaim deed shall be to terminate all rights of Lessee under said lease in and to such lands, including, without limiting the generality of the foregoing, all easements, servitudes and rights of way in, upon, over or across such lands, the right to remove equipment therefrom, and all other rights of any and every kind in and to such lands under or pursuant to said lease, excepting only rights expressly reserved in such quitclaim deed.

IN WITNESS WHEREOF, the parties have executed this instrument in *duplicate* the day and year first above written.

(Corporate Seal)

KERN COUNTY LAND By Herbert Here EXECUTIVE VICE President Owne Richard Rheen, 3. doing business under the fictitious name of Richard S. Rheem, Operator Lessee

M.M. 11 59

BOON 3662 HATE 544 State of California City and County of San Francisco- ss. On this 1 4 day of Rest. 19.63 before me. ... NORA Q. BANUEL a Notary Public in and for the City and County of San Francisco, State of California, residing therein, duly commissioned and sworn, personally appeared HERBERT L REID me to be the ASSISTANT Secretary, of KERN COUNTY LAND COMPANY, the corporation that executed the within instrument and known to me to be the persons who executed the within instrument on behalf of the corporation therein named, and acknowledged to me that such corporation executed the within instrument pursuant to its by-laws or a resolution of its Board of Directors. 1x WITNESS WHERFOR, I have bereunto set my hand and affixed my official seal at my office in said City and County and State the day and year in this certificate first above written. NORA C. BANUET (Notarial Seal) Notary Public in and for the City and County of San Francisco. State of California. -2 My Commission Expires : Paray 28, 1967 State of California 19n This 7th day of Movember will a strate Thousand Nor Hundrey and Signly above before me BAYMOND JOHN SCHREIDER County of CONTRA COSTA a Netzy Pathan and the Contra CONTRA COSTA She of California, reading error duly commissioner and swim personally appeared RICHARD S. RHEEM with the tools perform the thed in and where their subscribed e or the construment the address engine the end of the source of the source In Witness Whereof, I have beceune set in cast afford my Official Seal the day and an an isas ellistate first above written Jungmannet Tolm Schwecker Norkey PLBLA CONTRA COSTA State of California SENDER ACENOWLEDGMENT RAYMOND JOHN SCHREIBER There is the we In and for Nati L. n . CONTRA COSTA State of California My Commission Expires Aug. 24, 1964 MLM 11/59

# 80 x3662 -- 545

#### EXHIBIT A

Attached to and Made a Part of Oil and Gas Lease OG-510 Between Kern County Land Company and Richard S. Rheem

### LAND DESCRIPTION

Those portions of Sections Twenty-six (26), Twentyseven (27), Thirty-three (33), Thirty-four (34), and Thirty-five (35), Township Thirty (30) South, Range Twenty-six (26) East, Mount Diablo Meridian, situated in Kern County, California, comprising Parcels One to Three inclusive, particularly described as follows:

#### PARCEL ONE - FEE

The Northeast Quarter of the Southwest Quarter (NE/4 of SW/4), the Southwest Quarter of the Southwest Quarter (SW/4 cf SW/4), the East Half of the Southeast Quarter (E/2 of SE/4), the East Half of the West Half of the Southeast Quarter (E/2 of W/2 of SE/4), the Southwest Quarter of the Southwest Quarter of the Southwest Quarter of the Southeast Quarter (SW/4 of SW/4 of SE/4), the South Half of the Northwest Quarter of the Southwest Quarter of the Southeast Quarter (S/2 of NW/4 of SE/4) and the Northwest Quarter (S/2 of NW/4 of SE/4) and the North Half of the Northwest Quarter (N/2 of NW/4 of NW/4 of SE/4) of said Section Twenty-seven (27); the Northeast Quarter (NE/4) of said Section Thirty-three (33); the Northeast Quarter (NE/4), the South Half of the Northwest Quarter (NE/4), the Northeast Quarter of the Northwest Quarter (NE/4) of NW/4) and the East Half of the Northwest Quarter (NE/4) of said Section Thirty-four (34), as said sections are shown on that certain retracement survey map entitled "Record of Survey Map, being a survey of portion of Township 30 South, Range 25 East and Township 30 South, Range 26 East, M.D.B.& M.", filed April 9, 1937, in the office of the County Recorder of said Kern County in Book 4 of Record of Surveys at page 48.

The Southwest Quarter of the Southwest Quarter (SW/4) of SW/4) and the West Half of the Northwest Quarter of the Southwest Quarter (W/2 of NW/4 of SW/4) of said Section Twenty-six (26); and the Northwest Quarter of the Northwest Quarter (NW/4 of NW/4) of said Section Thirty-five (35).

-1-

# BTON 3662 FARE 546

### PARCEL TWO - FEE - Above 7,800' and Below 8,220' (Standard Leasehold OG-78)

The South Half of the Northwest Quarter of the Northwest Quarter of the Southeast Quarter (S/2 of NW/4 of NW/4 of SE/4), the Southwest Quarter of the Northwest Quarter of the Southeast Quarter (SW/4 of NW/4 of SE/4) and the North Half of the Northwest Quarter of the Southwest Quarter of the Southeast Quarter (N/2 of NW/4 of SW/4 of SE/4) of said Section Twentyseven (27), as said section is shown on that certain retracement survey map entitled "Record of Survey Map, being a survey of portion of Township 30 South, Range 25 East, and Township 30 South, Range 26 East, M.D.B.& M.", filed April 9, 1937, in the office of the County Recorder of said Kern County in Book 4 of Record of Surveys at page 48.

### PARCEL THREE - FEE - Above 8,075' and Below 8,410' (E. A. Bender Leasehold OG-389)

The Southeast Quarter of the Southwest Quarter (SE/4 of SW/4) of said Section Twenty-seven (27), as said section is shown on that certain retracement survey map entitled "Record of Survey Map, being a survey of portion of Township 30 South, Range 25 East, and Township 30 South, Range 26 East, M.D.B.& M.", filed April 9, 1937, in the office of the County Recorder of said Kern County in Book 4 of Record of Surveys at page 48.

Containing in the aggregate 836.92 acres, more or less.

EXCEPTING AND RESERVING to Owner the sole and exclusive right to produce hydrocarbons from depths of more than nine thousand seven hundred (9,700) feet below the surface of the ground. free (9,5cc)

EXCEPTING ALSO AND RESERVING to Owner the sole and exclusive right to produce hydrocarbons insofar as Parcel Two is concerned from depths of between seven thousand eight hundred (7,800) feet below the surface of the ground and eight thousand two hundred (8,200) feet below the surface of the ground, subject to the rights of the Lessee under that certain oil and gas lease dated September 1, 1937, from Owner to Standard Oil Company of Califcrnia, a Delaware corporation, commonly known as Canfield Ranch Oil and Gas Lease No. 15 OG-78, a memorandum of which lease was recorded in the office of the County Recorder of Kern County on September 13, 1937, in Book 743 of Official Records at page 188, which lease stands modified by a Termination Agreement dated June 5, 1958, and recorded in said office on July 10, 1958, in Book 2977 of Official Records at page 314, and by a Termination Agreement dated October 10, 1958, and recorded in said office on October 30, 1958, in Book 3029 of Official Records at page 187.

-2-

# BATA 3662 + 1547

EXCEPTING ALSO AND RESERVING to Owner the sole and exclusive right to produce hydrocarbons insofar as Parcel Three is concerned from depths of between eight thousand seventy-five (8,075) feet below the surface of the ground and eight thousand four hundred ten (8,410) feet below the surface of the ground, subject to the rights of the Lessee under that certain oil and gas lease dated January 10, 1958, from Owner to E. A. Bender, Operator-Canfield, commonly known as Canfield Oil and Gas Lease OG-389, a memorandum of which lease was recorded in the office of the County Recorder of Kern County on January 15, 1958, in Book 2894 of Official Records at page 419, which lease stands modified by a Termination Agreement dated September 30, 1959, and recorded in said office on October 30, 1959, in Book 3208 at page 754.

SUBJECT to all leases or agreement now outstanding for use of the above-described lands, or any portion thereof, for agricultural, grazing or other purposes, whether recorded or not.

SUBJECT ALSO to all existing easement, servitudes, licenses and rights of way for canals, ditches, levees, roads, highways, telegraph, telephone and electric power lines, railroads, pipe lines and other purposes, whether recorded or not.

SUBJECT ALSO to the construction, reconstruction, extension, enlargement, maintenance and operation of all dams, levees, embankments, ditches, canals, reservoirs and all other works or structures now or hereafter constructed for irrigation or flood control purposes, including (without limiting the generality of the foregoing) all works now or hereafter constructed to control or divert the waters of the Kern River.

SUBJECT ALSO to the provisions of the agreement between Henry Miller and others and James B. Haggin and others dated July 28, 1888, and recorded in the office of the County Recorder of Kern County in Book 2 of Agreements at page 40, and all amendments and supplements thereof and thereto, whether recorded or not.

70986

-3-

5. Exception\_08\_4372\_684

RECORDED AT REQUEST OF: AND RETURN TO: CLERK OF THE BOARD CIVIC CENTER - ROOM 600 BAKERSFIELD, CALIF. - 93301

LAND USE CONTRACT

10922

• 2:33 }

Recorded By RAY A. VERCAMMEN, Kern Co. Recorder

FEB-27-70

BOOK 4372 PAGE 684

D T8 FBk 2

1320

1320

(California Land Conservation Act of 1965, and Open-Space Land Valuation Law of 1967.)

THIS CONTRACT, entered into this 17<sup>77</sup> day of February 19<sup>70</sup> by and between the COUNTY OF KERN, a political subdivision of the State of California, herein referred to as "COUNTY," and

Kern County Land Company, a Delaware corporation

hereinafter referred to as "OWNER,"

<u>WITNESSETH</u>:

(a) WHEREAS, Owner is the owner of certain real property situate in the County of Kern, State of California, which is devoted to agricultural use and is located within an area which has been designated by the County as an agricultural preserve, and a description of said land, together with a reference to the map showing the location of said agricultural preserve, is set forth in Exhibit "A" attached hereto and incorporated herein by reference; and

(b) WHEREAS, both Owner and County desire to limit the use of such land for the purposes of preserving it pursuant and subject to the conditions set forth in this Contract and in the California Land Conservation Act of 1965, as amended, in order to preserve a maximum amount of the limited supply of agricultural land and to thereby conserve the State's economic resources, to maintain the agricultural economy of the State, and to assure an adequate, healthful and nutritious food for future residents of this State and nation; and

(c) WHEREAS, the Owner desires to have the benefits of Article XXVIII of the California Constitution and of Sections 421 through 429, inclusive, of the Revenue and Taxation Code and other provisions of law relating to the valuation and assessment of open-space land subject to enforceable restrictions, as are now or may be from time to time in effect;

-1-

NOW, THEREFORE, the parties hereto, in consideration of the mutual covenants and conditions set forth herein and the substantial public benefits to be derived therefrom, do hereby agree as follows:

1. TERM OF CONTRACT; AUTOMATIC EXTENSION; NOTICE OF INTENT NOT TO RENEW:

(a) This Contract shall be effective as of the 28th day of February next succeeding the date of this Contract, to wit, the date which is first mentioned herein, and shall remain in effect for an initial term of ten (10) years from and including such date and during renevals of this Contract.

(b) Each 28th day of February of each year during which this Contract shall be in effect shall be deemed to be the annual renewal date of this Contract, as mentioned in Sections 51244 and 51245 of the Act. On said annual renewal date a year shall be added automatically to the initial term aforementioned, and the term of this Contract shall be thereby renewed and extended, unless notice of nonrenewal has been given as provided in Section 51245 of the Act.

(c) If the County or Owner gives notice of intent in any year not to renew this Contract, the Contract shall remain in effect for the balance of the term or extended term remaining since the original execution or the last renewal of the Contract, as the case may be.

2. CONTRACT MADE PURSUANT TO LAND CONSERVATION ACT:

This Contract is made and entered into pursuant to the California Land Conservation Act of 1965 (Chapter 7 of Part 1 of Division 1 of Title 5 of the California Government Code commencing with Section 51200) sometimes referred to herein as the "Land Conservation Act" or "Act," and is subject to all of the provisions thereof.

-2-

### 3. ENFORCEABLE RESTRICTION:

(a) It is mutually agreed that this Contract is and shall be an enforceable restriction within the meaning and for the purposes of Article XXVIII of the Constitution of the State of California, said Land Conservation Act, and said Sections 421 through 429, inclusive, of the Revenue and Taxation Code as are now or may be from time to time in effect; and it is contemplated that this Contract shall be enforced and administered by the County in such a manner as to accomplish the purposes of said Article of the California Constitution and the aforementioned statutes.

(b) It is mutually understood that the County may bring any action in court necessary to enforce this Contract, including, but not limited to, an action to enforce this Contract by specific performance or injunction.

4. CONTRACT MADE IN CONFORMITY WITH UNIFORM RULES ADOPTED BY COUNTY:

(a) This Contract is also made and entered into pursuant to the provisions of the Uniform Rules adopted by the Board of Supervisors of the County governing the administration of agricultural preserves, including but not confined to the land use restrictions and enumeration and definition of compatible uses therein contained.

(b) It is expressly understood and agreed that during the term of this Contract or any renewals thereof the Board of Supervisors of the County may add to those agricultural and compatible uses specified in the Resolution or Resolutions prescribing Uniform Rules governing the administration of the agricultural preserve within which the land described in this Contract is located or may otherwise modify said Uniform Rules, provided, however, that the subsequent elimination or reduction in scope of a compatible use which is so enumerated cr defined, or the subsequent imposition of any land use restriction which

-3-

is not set forth, in said Uniform Rules as of the date of this Contract, shall not be deemed to effect the land described in this Contract unless and except with the written consent of the Owner.

(c) The Uniform Rules which are applicable to the agricultural preserve in which the land herein described is situated are incorporated herein by reference, including those Uniform Rules as are in effect at the date of this Contract and, subject to the limitations aforementioned in this Article, those amendments or additions thereto which may be subsequently adopted from time to time.

5. EXCLUSION OF USES OTHER THAN AGRICULTURAL AND COMPATIBLE USES:

(a) During the term of this Contract or any renewals thereof the herein described land shall not be used for any purpose other than agricultural uses and those uses compatible with agricultural uses.

(b) As used in this Contract, the following terms shall have these respective meanings:

(1) "Agricultural uses" shall mean the use of land for the purpose of producing an agricultural commodity for commercial purposes.

(2) "Agricultural commodity" shall mean any and all plant and animal products produced in this state for commercial purposes.

(3) "Compatible uses" shall mean those uses enumerated in the Uniform Rules, or as determined by the Land Conservation Act.

(4) "Uniform Rules" shall mean the Uniform Rules adopted by the Board of Supervisors of the County governing the administration of agricultural preserves, as more fully described in Article 3 hereinabove.

12 -

6. LIMITATION ON STRUCTURES:

During the term of this Contract or any renewals thereof no structure shall be erected upon said land except such structures as may be directly related to agricultural uses and those uses compatible with agricultural uses.

7. EFFECT ON PLANNING AND ZONING POWERS:

It is mutually understood and agreed that neither the provisions of this Contract nor of any Uniform Rule adopted by the Board of Supervisors of the County shall in any manner effect, limit or supersede the planning and zoning powers of the County.

8. CONTRACT RUNS WITH LAND; EFFECT OF DIVISION OF LAND:

(a) All provisions of this Contract shall run with the land described herein.

(b) This Contract shall be binding upon, and inure to the benefit of, all successors in interest of the owner.

(c) Whenever land under this Contract is divided, the Owner of any parcel of such divided land may exercise, independent of any other Owner of any other portion of such divided land, any of the rights of the Owner in the original Contract, including the right to give notice of nonrenewal and to petition for cancellation. The effect of any such action by the Owner of a parcel created by such division of land under this Contract shall not be imputed to the Cwners of the remaining parcels and shall have no effect on the Contract as it applies to the remaining parcels of the divided land.

9. ANNEXATION TO CITY:

In event of annexation by a city of any land under this Contract, such city shall succeed to all rights, duties and powers of the County under this Contract, except as otherwise provided in the Land Conservation Act.

10. OWNER TO FURNISH INFORMATION:

(a) Owner agrees to turnish the County with such information as the County shall require in order to enable it to determine the continuing eligibility of the land herein described with respect to the terms of the Act, the provisions of this Contract, and under the Uniform Rules relating to the preserve in which said land is situated, from time to time when requested by the County.

(b) Owner agrees that a copy of this Contract may be recorded by the County, and agrees to properly acknowledge all signatures required of Owner herein for such purpose.

11. WAIVER OF PAYMENTS:

Owner hereby waives any obligation of County to make any payments to Owner under this Contract and Owner shall not receive any payment from County in consideration of the obligations imposed hereunder, it being recognized and agreed that the consideration for the execution of the within Contract is the substantial public benefit to be derived therefrom and the advantage which will accrue to Owner as a result of the effect on the method of determining the assessed value of land described herein and any reduction therein due to the imposition of the limitations on its use contained in this Contract.

12. CANCELLATION:

This Contract may only be cancelled in accordance with the provisions of Sections 51280-51285 of the Act.

13. EFFECT OF REMOVAL OF LAND FROM AGRICULTURAL PRESERVE:

It is agreed that removal of any land under this Contract from an agricultural preserve shall be equivalent of notice of nonrenewal by the County, for the purposes of Section 426 of the Revenue and Taxation Code, as now in effect or as it may from time to time be amended, and applicable provisions of the Land Conservation Act.

-6-

14. EFFECT OF EMINENT DOMAIN OR OTHER ACQUISITION OF LAND:

(a) When any action in eminent domain for the condemnation of the fee title of the entire parcel of land herein described is filed, or when such land is acquired in lieu of eminent domain for a public improvement by a public agency or person or whenever there is any such action or acquisition by the federal government or any person, instrumentality or agency acting under authority or power of the federal government, this Contract shall be deemed null and void as to the land actually being condemned or sc acquired as of the date the action is filed, and upon the termination of such a proceeding, this Contract shall be null and void for all land actually taken or acquired.

(b) When such an action to condemn or acquire less than all the entire parcel land herein described is commenced, this Contract shall be deemed null and void as to the land actually so condemned or acquired.

(c) The land actually taken by the means aforementioned in this Article shall be removed from this Contract. Under no circumstances shall land be removed from this Contract that is not actually taken by the means aforementioned, except as otherwise provided in the Land Conservation Act, as now in effect or as it way from time to time be amended.

15. INCORPORATION OF PROVISIONS OF ACT BY REFERENCE; SUBSEQUENT AMENDMENTS:

(a) The provisions of the Land Conservation Act, including any amendments enacted on or before the date of this Contract, are incorporated herein and made a part of this Contract by reference, and all of the provisions of this Contract shall be subordinate thereto and construed harmoniously therewith.

-7-

(b) Any provision contained in any amendments to the Land Conservation Act enacted from time to time subsequent to the date of this Contract and which is procedural or remedial in effect shall also be deemed incorporated herein and made a part of this Contract by reference.

(c) Any provision contained in any amendments to the Land Conservation Act enacted from time to time subsequent to the date of this Contract which has the effect of altering a substantive right or obligation of the Contract shall not be deemed incorporated herein, unless with the mutual consent of the parties hereto or unless otherwise provided in this Contract. Such substantive right or obligation shall include, but is not limited to, the following: increasing or decreasing the term of the Contract; eliminating or altering the right to or grounds for nonrenewal or cancellation of the Contract; or eliminating, adding, or modifying any land use restriction or compatible use of land.

(d) Any provision of any amendments to the Land Conservation Act enacted from time to time subsequent to the date of this Contract which is incorporated by reference herein as provided in this Article shall be substituted in place of any corresponding provision of this Contract and all other provisions of this Contract shall be construed harmoniously therewith.

(e) In event any sections of the Land Conservation Act referred to herein are renumbered, any references to sections herein shall be deemed renumbered accordingly.

16. AMENDMENT BY MUTUAL AGREEMENT:

This Contract may be amended at any time and from time to time by mutual agreement in writing of the parties hereto endorsed hereon or attached hereto, subject to any express provisions to the contrary contained in this Contract or in the Land Conservation Act.

-8-

17. NOTICES, MANNER OF GIVING:

(a) Notices to be given to Owner pursuant to this Contract, or as may otherwise be required by law in connection with the administration of this Contract, may be sent by first-class United States Mail addressed to Owner at the address shown below Owner's signature hereinbelow, and the Owner expressly waives any other method of giving notice to him.

(b) Notices to be given to County pursuant to this Contract may be sent by first-class United States Mail addressed to Board of Supervisors, County of Kern, Kern County Courts and Administration Building, 1415 Truxtun Avenue, Bakersfield, California.

(c) Such notices may also be given by one party to the other by personal service.

(d) By the means mentioned in this Article a party may give to the other notice of a new address, after which notices to be given to such party shall be sent by the means indicated in this Article to such party at such new address.

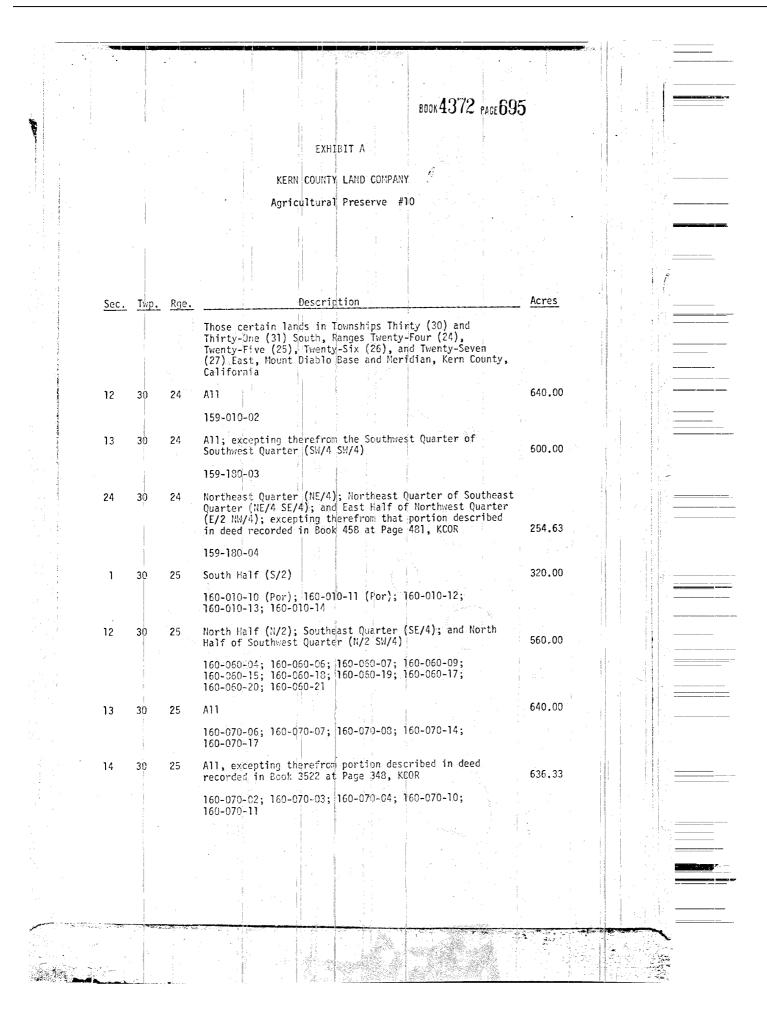
IN WITNESS WHEREOF, the parties hereto have executed the within Contract the day and year first above written.

COUNTY OF KERN

ATTEST: Vera K. Gibson, County Clark and ex-Officio Clark of the Board of Supervisor	OWNER KI	man, Board of Superview ERN COUNTY LAND COMPANY Clances Word		
By <u>KAlanbaugh</u> Deputy	Leon J. M	Provident Procession Bonough, Assistant Secre P. O. Box 380 Bakersfield, California	tary	
ON ORPORATO				
1963	<b>-9-</b>			

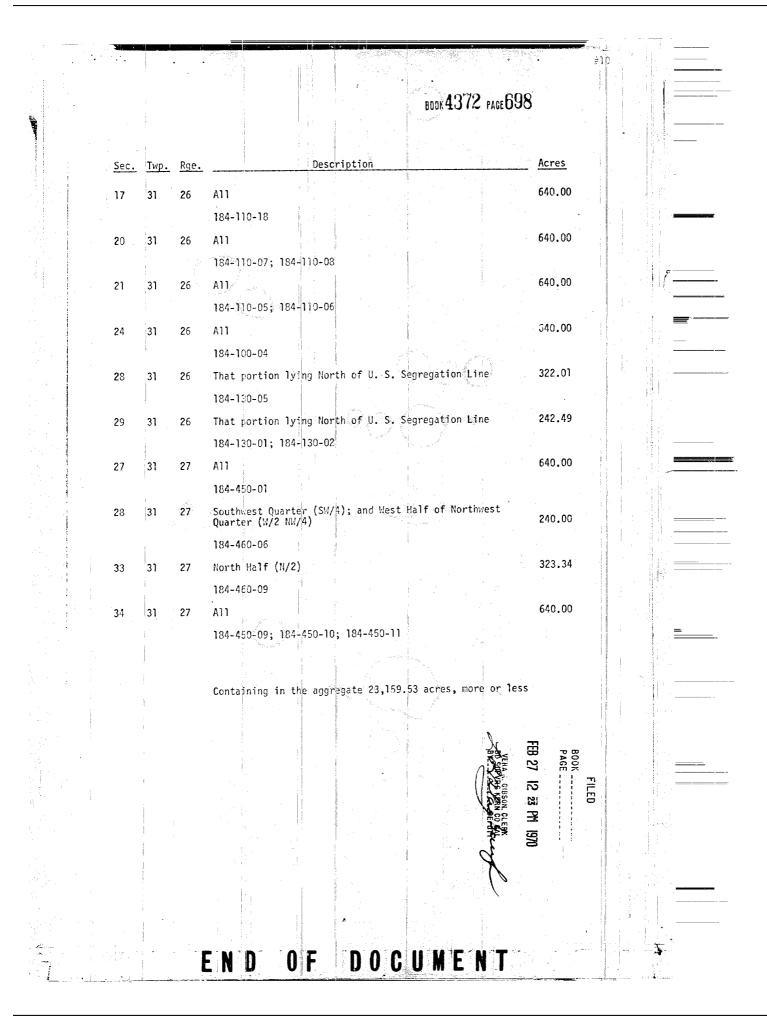
BOOK 4372 PAGE 693 ACKNOWLEDGMENTS County of Kern STATE OF CALIFORNIA ) SS COUNTY OF KERN 77 \_\_\_\_, in the year 19<u>7</u> Deputy Clerk, Board of On this 17 before me, , Supervisors of the County of Mrn, personally appeared JOHN HOLI, known to me to be the Chairman of the Board of Supervisors of the County of Kern, and known to me to be the person who executed the within instrument on behalf of said County, and acknowledged to me that such County executed the same. WITNESS my hand and Official Seal of the Kern County Board of Supervisors. VERA K. GIBSON Clerk, Board of Supervisors uty Clerk Owner(s) STATE OF California COUNTY OF Kern On this 17<sup>TH</sup> day of February , 19 70 , before me, John D. Mixon a Notary Public in and for said County and State, personally appeared Stanley Ward and Leon J. McDonough known to me to be the President and Assistant Secretary , respectively, of Kern County Land Company the corporation that executed the within instrument, and known to me to be the persons who executed the within instrument on behalf of the corporation therein named, and acknowledged to me that such corporation executed the within instrument pursuant to its by-laws or a resolution of its board of directors. IN WITNESS WHEREOF, I have hereunto set my hand and affixed my official seal the day and year in this certificate first above written. JOHN D. MIXON NOTARY FUELIC - CALIFORNIA PRINCIPAL OFFICE IN KERN COUNTY hlic in and Notar said County and State ission Exp. Sept. 27, 1971

	····		• • •	100000 (1990) 1997 - 1997 - 1997 - 1997 - 1997 - 1997 - 1997 - 1997 - 1997 - 1997 - 1997 - 1997 - 1997 - 1997 - 1997 - 1997 1997 - 1997	- <u></u>	
					1979 004	
•				ананананананананананананананананананан	BOOK 4372 PAGE 694	
				ЕХНІВІТ "А"		
F		     	DESCRIPTION O	F LAND SUBJECT TO	CONTRACT,	
		·			1(10) 43 the location of	
		· .			ern County by Resolution No.	
		5 <u>80</u> on 573				
				to the foregoing Contro	ct is in the County of Kern,	
		1			essor's Parcel Number(s)	
		i			, and is more particularly	
	describe	d as follows:				
			crr	ATTACHED		
			JEL	ATTACHED		
		1				
						· · · · · · · · · · · · · · · · · · ·
		n de la composición d El composición de la c				
		1	•			
		· · · ·				
1						
•		1997 - 1997 - 1997 - 1997 - 1997 - 1997 - 1997 - 1997 - 1997 - 1997 - 1997 - 1997 - 1997 - 1997 - 1997 - 1997 -				
والاعترازية مستسب			2 Ver Chipmen			
						121 - 201 - 21 전 음성원이 - 1997년 1993년 1993년 1997년 199



• 	•		• •	. #10	- 
		ł		BOOK 4372 PAGE 696	· · · · · · · · · · · · · · · · · · ·
	Sec.	Twp.	Rge.	Description Acres	
	17	30	25	A11 640.00	
		1		160-090-03	
	19	30	<b>2</b> 5	A11 656.10	
				160-100-01; 160-100-02	
	20	30	25	A1) 640.00	
				160-100-03; 160-100-04; 160-100-05	۲
	21	30	25	A11 640.00	
· .				160-111-02; 160-111-05; 160-111-07	
	3	30	26	South Half (S/2); excepting therefrom portion described in deed recorded in Book 55 of Deeds at Page 188, KCOR 252.72	
-				161-020-03 (Por); 161-020-04 (Por)	1 1 1 1 1 1 1 1 1 1 1 1 1 1 1 1 1 1 1
	4	30	26	South Half (S/2)	
	·		20	161-020-01 (Por)	· · · · · · · · · · · · · · · · · · ·
	5	30	<b>2</b> 6	South Helf (S/2) 320.00	
				161-030-05 (Por)	
	7	30	26	All: excepting therefrom portion described in deed	
				recorded in Book 47 of Deeds, at Page 355, KCOR 652.40	
				161-040-02; 161-040-03; 161-040-09; 161-040-10; 161-040-11	
	8	30	26	All: excepting therefrom portion described in deed	
		1		recorded in Book 47 of Deeds, at Page 356, KCOR 627.35	1 <sup>2</sup>
•		1		161-040-04; 161-040-05; 161-040-06; 161-040-07; 161-040-08	
	9	30	<b>2</b> 6	A11 640.00	
				161-050-07; 161-050-08	
4 <sup>1</sup>	10	.  30	26	A11 640.00	·
				161-050-04; 161-050-06; 161-050-09; 161-050-10	
	11	30	26	A11 640.00	
				161-060-01; 161-050-02	
	14	30	26	North Half $(N/2)$ ; and North Half of South Half $(N/2 S/2)$ 480.00	
		1		161-070-14; 161-070-16; 161-070-25; 161-070-26; 161-070-17 (Por)	
					·
i e					
					· · · · · · · · · · · · · · · · · · · ·
				2 -	
الايد مختشب	in the second	20000000	a naratang s		
					<u>`</u>
an Geografia (Maria)	: با المعاد •				

	•.	- Fallen America - Article			#10
				BOOK 4372 PAGE 697	
	Sec.	īwp.	<u>Rge.</u>	Description	Acres
	15	30	26	North Half (N/2); and North Half of South Half (N/2 S/2)	480.00
				161-080-02; 161-080-06; 161-080-05 (Por)	· · ·
	16	30	26	Northeast Quarter (NE/4); and North Half of Northwest Quarter (N/2 NM/4)	242.75
				161-030-10-161-080-11; 161-080-09 (Por); 161-080-12 (Por)	
	17	30	26	All, excepting therefrom portion described in deed recorded in Book 47 of Deeds, at Page 355, KCOR	635.18
				161-090-04; 161-090-05	
-	18	30	26	All	655.60
	1			161-090-01; 161-090-02; 161-090-03	
	19	30	26	North Half (N/2); and North Half of South Half (N/2 S/2)	492.40
				161-100-01 (Por)	· · · · · · · · · · · · · · · · · · ·
	20	30	26	North Half (N/2); and North Half of Southwest Quarter (N/2 $SU/4$ )	402.27
				161-100-03 (Por)	
	21	30	26	North Half (N/2); Southeast Quarter (SE/4) 161-110-01 (Por)	482.68
	23	30	26	South Half of North Half (S/2 N/2)	160.00
. 1 1				161-120-01 (Por); 161-120-02 (Por); 161-120-03 (Por)	
	28	30	26	East Half $(E/2)$	320.17
1	20	30	20		JL0, 17
4 .				161-160-02 (Por)	
	33	30	26	A11	641.11
				161-199-05; 161-190-09; 161-190-11	
	4	31		A11	640.00
				184-090-06	
	10	31	26	A11	640.00
<b>.</b>				184-07+12	
	11	31	26	A11	640.00
				184-07-11	
	13	31	26	South Half (S/2)	320.00
				184-100-03 (Por)	
	14	31	26	A11	640.00
				184-100-02	
				- 3 -	
		7 Maria	<b>-</b> 1776 (66) (7)		
1. 1. 1. 1. 1. 1. 1. 1. 1. 1. 1. 1. 1. 1	-		•		
		1			



# 6. Exception\_09\_5159\_2217

	RECORDING REQUEBTED BY	FI The second seco
	JAMES-PIONEER IMPROVEMENT DISTRICT	BOUK 5159 PAGE 2217
	as official business	
		R1482 A 12/06/78 .00 FR
	AND WHEN RECORDED WAIL TO	
. 1	A. C. PAULDEN	056633 1978 DEC -6 AH 8: 02
Nemo	1600 "M" Street	RECORDED BY
Addieses	Bakersfield, CA 93301	RAY A. VERCAMMEN
City & Stera	· · · ·	KERN COUNTY RECORDER
	ہے۔ یہ میں باد میں ایک میں	SPACE ABOVE THIS LINE FOR RECORDER'S USE
NO	FED GRANT OF	CANAL EASEMENTS
	hereby GRANTS to the NORTH KE district organized and existi Water Storage District Law, h condition subsequent, an ease and upon that certain real pr field and in the unincorporat	e corporation, hereinafter called "Grantor", RN WATER STORAGE DISTRICT, a water storage ng under and by virtue of the California erein called "Grantee", subject to a ment for canal purposes only, over, in operty situated both in the City of Bakers- ed area of Kern County, California, more ibit A attached hereto and hereby made a
	•	approximation by Grantes to Granter for the
	canal easement herein granted	SIDERATION by Grantee to Grantor for the , Grantee represents and warrants that said
•	easement is being acquired an	d shall be used for the sole and exclusive
	purpose of operating and main	taining upon said real property a canal er, and in furtherance of such representation
	and warranty. Grantor hereby	EXCEPTS AND RESERVES to itself, its successors
	and assigns, a right of reent	ry to recover use and possession of the real
	property encumbered by this e	easement of any part thereof free of the effect and when and to the extent that all or any
	part thereof shall have cease	d to be operated and maintained for canal
	purposes; and such right of r	eentry and recovery of use and possession,
	Grantee to be effected by the	ant of easement, is hereby authorized by recordation in the office of the County
	Recorder of said Kern County	of a unliateral instrument executed by
•		assign, reciting (a) the names of Grantor to the date and place of recordation of
	this grant of easement, (c) t	he date of cessation of operation and
		the part or parts thereof to which such
	of said real property or the	is to be effected (d) the description relevant part or parts thereof as to
	which such right of reentry a	and recovery shall apply, and (e) a state-
	grant of easement.	instrument is recorded pursuant to this
		o use, and to permit others to use the
	premises for any and all pur use of the premises by Grant the foregoing reserves the	poses which do not hinder or preclude such ee and, without limiting the generality of right to lay, construct and install pipelines, lines and other facilities in, upon, across
		· · · · · · · · · · · · · · · · · · ·
	ordinances, rules, regulation	e, promptly comply with any and all laws, ons, requirements and orders whatever, present state, county, or municipal government which
	may in any way apply to the on the premises by Grantee b	use, maintenance or occupation of or operation
	on the premises by brancee i	······································
	,	
	Decumontes	W Thankfon Tay due & your
	bocumentar مر	y Transfer Tax due \$ <u>NONE</u>
	au	Tall
	A. C. Paul Waton Stor	den, Attorney for North Kern `age District, a California water
	storage di	strict
	storage di	istrict

# BOOK 5159 PAGE 2218

in and

of California

for

STATE OF CALIFORNIA ) COUNTY OF KERN )

) ss. )

On this <u>5th</u> day of <u>December</u>, <u>1978</u>, before me, the undersigned, a Notary Public in and for the State of California, personally appeared, MELVIN JANS and WAYNE E. BROOME, known to me to be the Vice President and Assistant Secretary, respectively, of TENNECO WEST, INC., the corporation that executed the within instrument, and known to me to be the persons who executed the within instrument on behalf of the corporation therein named, and acknowledged to me that such corporation executed the within instrument pursuant to its by-laws or a resolution of its board of directors.

IN WITNESS WHEREOF, I have hereunto set my hand and affixed my official seal the day and year of this certificate first above written.

OFFICIAL SEAL CAROL A. STRINGER NOTARY PUBLIC CALIFORNIA PRINCIPAL OFFICE IN KERN COUNTY My Commission Expires Dec. 5, 1980 1 Å

BODE 51.59 PAGE 2219 Grantee hereby agrees to indemnify Grantor, its subsidiaries and any company of which Grantor may be a subsidiary and any other subsidiary of any such company, against, and hold them and the premises free and harmless of any costs, expenses (including attorneys' fees in any action or proceeding arising out of matters herein set forth), damages, losses, liability to others, charges, liens, claims of lien and claims or demands whatever which may result from or in any way arise out of or in connection with, either in whole or in part and whether directly or indirectly, (a) for the injury to or death of persons, (b) damage to or destruction of property, (c) the doing of any labor or the furnishing of any materials or supplies in composition with Granteels constituents of of any Materials or supplies in connection with Grantee's operations of said canal, (d) the operations of Grantee on the premises or the exercise by Grantee or any of its rights hereunder, (e) any act or failure to act, whether negligent or otherwise, on the part of Grantee or any contractor engaged in doing work for it, (f) the failure to Grantee or of any such contractor to comply with any present or future law, ordinance, rule, regulation, requirement or order whatever of the national, state, county or municipal government. IN WITNESS WHEREOF, Grantor has executed this Grant of Easement and Grantee has executed its ratification of the condition subsequent and the agreements of Grantee hereinabove contained, as of this 5th day of December , 1978. TENNECO WEST, INC. NECO WES ORPORA sident SEAL and by AWAS 1968 CONDITION SUBSEQUENT RATIFIED: JAMES-PIONEER IMPROVEMENT DISTRICT OF THE NORTH KERN WATER STORAGE DISTRICT harles Secretary of the NORTH KERN WATER STOPAGE DISTRICT

BOOK 5159 PAGE 2220 STATE OF CALIFORNIA) ss. COUNTY OF KERN On December 5<sup>th</sup>, 1978, before me, the undersigned, a Notary Public in and for said State, personally appeared <u>LEE Formation</u> and and And State, personally appeared <u>IFE FROMAN</u> <u>CHARLENE HEFNER</u>, known to me to be the President and <u>Secretary of the NORTH KERN WATER STORAGE DISTRICT</u>, acting for and on behalf of the JAMES-PIONEER IMPROVEMENT DISTRICT and known to me to be the persons who executed the within instrument on behalf of said public corporation, agency or political subdivision and acknowledged to me that the NORTH KERN WATER STORAGE DISTRICT, acting for and on behalf of the JAMES-PIONEER IMPROVEMENT DISTRICT executed the same. WITNESS my hand and official seal. A. Cameron Paulden ATART PUBLIC CALIFORNIA BOND FILEP IN NERN COUNTY ublic in and f State. COMMISSION EXPIRES APRIL 27, 1979 CERTIFICATE OF ACCEPTANCE, GOV'T. CODE, SECTION 27281: THIS IS TO CERTIFY that the NORTH KERN WATER STORAGE DISTRICT, acting for and on behalf of the JAMES-PIONEER IMPROVEMENT DISTRICT hereby accepts, for public purposes, the within document and consents to the recordation thereof. IN WITNESS WHEREOF, I have hereunto set my hand this <u>fitth</u> day of December, 1978. ner arle Secretary

#### LEGAL DESCRIPTION P-O Canal Easement

BOUN 5159 PAGE 2221

### PARCEL A

Portions of Section 1 of T. 30 S., R. 26 E., and Section 36 of T. 29 S., R. 26 E., M.D.M., Kern County, California, being a strip of land 100.00 feet wide lying 20.00 feet north and 80.00 feet south of the following described line. The sidelines of said strip are to be lengthened or shortened at angle points to be continuous. The basis of bearings is as shown on the Record of Survey Map filed in Book 10 of Record of Surveys on pages 197 and 198 in the Kern County Recorder's Office.

Commencing at the northeast corner of said Section 1; thence S65°58'49"W, 756.54 feet to the True Point of Beginning of said strip; thence N88°27'06"W, 202.13 feet; thence S61°44'21"W, 673.70 feet; thence N57°54'22"W, 171.47 feet; thence N27°54'22"W, 263.44 feet; thence N41°16'38"W, 200.43 feet; thence N64° 35'13"W, 265.62 feet; thence N80°41'48"W, 464.03 feet; thence N89°25'14"W, 666.27 feet; thence N89°01'51"W, 810.39 feet; thence N85°35'53"W, 201.77 feet; thence N82°03'06"W, 508.67 feet; thence N83°57'28"W, 513.23 feet to a point on the west line of said Section 36, being the end of said strip, from which point the southwest corner of said Section 36 bears S00°41'10"W, 132.97 feet.

Excepting therefrom any encroachment of the right-of-way of the Gross Valley Canal, Stockdale Highway and Allen Road.

Containing an area of 11.3 acres more or less.

BOOK 5159 PAGE 2222

#### P-O Canal Easement PARCEL B

Portions of Section 2 of T. 30 S., R. 26 E., and Section 35 of T. 29 S., R. 26 E., M.D.M., Kern County, California, being a strip of land 100.00 feet wide lying 20.00 feet north and 80.00 feet south of the following described line. The sidelines of said strip are to be lengthened or shortened at angle points to be continuous. The basis of bearings is as shown on the Record of Survey Map filed in Book 10 of Record of Surveys on pages 197 and 198 in the Kern County Recorder's Office.

Commencing at the southeast corner of said Section 35; thence N00°41'10"E, 132.97 feet to the True Point of Beginning of said strip; thence S81°39'10"W, 495.85 feet; thence S86°26'39"W, 497.72 feet; thence N82°43'31"W, 412.00 feet; thence N81°52'08"W, 593.66 feet; thence N82°36'49"W, 859.55 feet; thence N74° 25'11"W, 767.76 feet; thence N74°25'26"W, 649.37 feet; thence S64°18'12"W, 701.05 feet; thence S60°34'09"W, 496.72 feet to a point on the west line of said Section 35, being the end of said strip, from which point the southwest corner of said Section 35 bears S00°23'40"W, 48.40 feet.

Excepting therefrom any encroachment of the right-of-way of Stockdale Highway and Renfro Road.

Containing an area of 12.6 acres more or less.

#### LEGAL DESCRIPTION P-O Canal Easement

# BOOT 5159 PAGE 2223

#### PARCEL C

Those portions of Sections 3, 4, 5 and 6 of T. 30 S., R. 26 E., and Section 1 of T. 30 S., R. 25 E., M.D.M., Kern County, California, being a strip of land 100.00 feet wide, lying 50.00 feet on each side of the following described centerline. The lengths of the sidelines at angle points being shortened or lengthened to be continuous.

Beginning at the northeast corner of said Section 3; thence south along the East line of said Section 3 to a point on the south right-of-way line of Stockdale Highway, 30.00 feet; thence westerly along said south right-of-way line, 70.00 feet to the True Point of Beginning; thence southerly, along a line located 70.00 feet westerly of and parallel to the east line of said Section, a distance of 2602.00 feet more or less, to a point being 25.00 feet north of the mid-section line of said Section 3; thence westerly 25.00 feet north of and parallel to the mid-section lines of said Sections 3, 4 and 5, a distance of 15,791.00 feet more or less to a point on the west line of said Section 5, which point is 25.00 feet north of the west one-quarter corner of said Section 5; thence continuing westerly 25.00 feet north of and parallel to the mid-section line of said Section 6, a distance of 3258.50 feet to the beginning of a 200 foot radius tangent curve concave northeasterly; thence northwesterly along said curve through a central angle of 20°00'00" an arc distance of 69.81 feet; thence leaving said curve along a tangent line thereto, 294.79 feet to the beginning of a 200 foot radius tangent curve concave to the south; thence westerly along said curve through a central angle of 32°17'30" an arc distance of 112.72 feet; thence leaving said curve along a tangent line thereto, 70.14 feet to the centerline of the Southern Pacific Railroad; thence continuing along the same tangent line, 473.70 feet to the beginning of a 200 foot cadius

LEGAL DESCRIPTION P-O Canal Essement

BOOR 5159 PAGE 2224

#### PARCEL C (continued)

tangent curve concave northwesterly; thence southwesterly along said curve through a central angle of 12°17'30", an arc distance of 42.90 feet to a point at the end of said curve, being a tangent point on a line 25.00 feet north of and parallel to the midsection line of said Section 6; thence westerly along said line, 1074.20 feet to the west line of said Section 6, said point being 25.00 feet north of the west one-quarter corner of said Section 6; thence westerly 25.00 feet north of and parallel to the mid-section line of said Section 1, 4686.00 feet more or less to the beginning of a 445 foot radius tangent curve concave southeasterly; thence southwesterly along said curve through a central angle of 28°04'26" an arc distance of 218.04 feet; thence leaving said curve along a tangent line thereto, 138.48 feet to the beginning of a 155 foot radius tangent curve concave northwesterly; thence southwesterly along said curve through a central angle of 29°14'28" an arc distance of 79.11 feet to a point 145.00 feet north of the centerline of the Cross Valley Canal; thence leaving said curve along a tangent line thereto, 118.27 feet to an angle point, said angle point being 115.00 feet east of the west line of said Section 1; thence northerly along a line 115.00 feet, easterly of the west line of Section 1 parallel and adjacent to the east right-of-way line of Enos Lane (State Highway 43), a distance of 1176.00 feet to the end of said strip.

Excepting therefrom the right-of-way of the Southern Pacific Railroad, Sunset Branch, being 100.00 feet wide, lying 50.00 feet on each side of the centerline thereof.

Containing an area of 69.0 acres more or less.

#### LEGAL DESCRIPTION P-O Canal Easement

BOOK 5159 PAGE 2225

#### PARCEL D

That portion of Section 2 of T. 30 S., R. 25 E., M.D.M., Kern County, California, being a strip of land 70.00 feet wide lying 5.00 feet north and 65.00 feet south of the following described line. The sidelines of said strip are to be lengthened or shortened at angle points to be continuous. The basis of bearings is as shown on the Record of Survey Map filed in Book 10 of Record of Surveys on pages 197 and 198 in the Kern County Recorder's Office.

Commencing at the northeast corner of said Section 2; thence SO1°14'39"W, 1650.05 feet to the True Point of Beginning of said strip; thence N71°38'12"W, 713.53 feet; thence N86°50'35"W, 444.94 feet; thence S69°45'46"W, 317.53 fect; thence S60°22'55"W, 290.92 feet; thence S72°11'53"W, 404.90 feet; thence S77° 29'14"W, 2966.32 feet; thence S80°29'41"W, 384.87 feet to a point on the west line of said Section 2, being the end of said strip, from which point the west one-quarter corner of said Section 2 bears S00°51'25"W, 170.72 feet.

Excepting therefrom any encroachment of the right-of-way of the Rosedale-Rio Bravo Canal, and Enos Lane.

Containing an area of 8.9 acres more or less.

LEGAL DESCRIPTION P-O Canal Easement

# BOOK 5159 PAGE 2226

#### PARCEL E

That portion of Section 3 of T. 30 S., R. 25 E., M.D.M., Kern County, California, being a strip of land 70.00 feet wide lying 5.00 feet north and 65.00 feet south of the following described line. The sidelines of said strip are to be lengthened or shortened at angle points to be continuous. The basis of bearings is as shown on the Record of Survey Map filed in Book 10 of Record of Surveys on pages 197 and 198 in the Kern County Recorder's Office.

Commencing at the east one-quarter corner of said Section 3; thence N00°51'25"E, 170.72 feet to the True Point of Beginning of said strip; thence S80°29'55"W, 2321.19 feet; thence S72°08'42"W, 372.52 feet; thence S83°57'52"W, 983.43 feet; thence S88°21'07"W, 182.62 feet; thence N87°08'23"W, 164.90 feet; thence N73°42'55"W, 172.20 feet; thence N64°05'10"W, 346.74 feet; thence N68° 23'41"W, 307.59 feet to a point on the west line of said Section 3, being the end of said strip, from which point the west one-quarter corner of said Section 3 bears N00°40'00"E, 410.79 feet.

Containing an area of 8.8 acres more or less.

LEGAL DESCRIPTION P-O Canal Kasement BOOK 5159 PAGE 2227

#### PARCEL F

Those portions of Sections 4, 5 and 6 of T. 30 S., R. 25 E., M.D.M., Kern County, California, being a strip of land 70.00 feet wide lying 15.00 feet north and 55.00 feet south of the following described line. The side lines of said strip are to be lengthened or shortened at angle points to be continuous. The basis of bearings is as shown on the Record of Survey Map filed in Book 10 of Record of Surveys on pages 194 and 195 in the Kern County Recorder's Office.

Commencing at the east one-quarter corner of said Section 4; thence S00°40'00"W, 421.42 feet along the east line of said Section 4 to the True Point of Beginning of said strip; thence N69°30'23"W, 2810.27 feet; thence N69°33'01"W, 814.38 feet; thence N55°30'11"W, 348.34 feet; thence N70°14'56"W, 227.90 feet; thence N82°29'06"W, 295.11 feet; thence N77°07'52"W, 150.01 feet; thence N71°28'52"W, 160.37 feet; thence N68°22'37"W, 840.50 feet to a point on the west line of said Section 4, from which point the southwest corner of said Section 4 bears \$00°21'57"W, 4068.86 feet; thence N88°06'57"W, 1210.30 feet; thence \$81°19'13"W, 804.66 feet; thence \$59°59'53"W, 323.31 feet; thence \$49° 04'30"W, 211.81 feet; thence \$56°02'24"W, 149.27 feet; thence \$18°27'50"W, 129.32 feet; thence \$26°47'50"W, 258.80 feet; thence \$34°10'55"W, 73.00 feet; thence \$52°10'23"W, 80.68 feet; thence \$76°16'28"W, 80.00 feet; thence \$86° 28'35"W, 82.79 feet; thence \$89°08'35"W, 677.20 feet; thence \$88°26'35"W, 680.46 feet; thence N88°07'25"W, 175.76 feet; thence N85°54'09"W, 136.91 feet; thence N79° 48'43"W, 237.69 feet; thence N70°35'45"W, 134.12 feet; thence N81°40'45"W, 93.78 feet; thence \$85°25'17"W, 99.25 feet; thence \$78°25'45"W, 170.21 feet; thence S85°18'19"W, 51.19 feet to a point on the west line of said Section 5, from which point the southwest corner of said Section bears S00°05'46"W, 2986.21 feet; thence \$85°18'01"W, 49.18 feet; thence \$89°15'11"W, 545.82 feet; thence

#### LEGAL DESCRIPTION P-O Canal Easement

BOOK 5159 PAGE 2228

#### PARCEL F (continued)

N82°54'19"W, 71.36 feet; thence N62°12'56"W, 74.20 feet; thence N48°02'29"W, 344.42 feet; thence S41°48'52"W, 91.51 feet to a point on the right-of-way line of Interstate Five Freeway, being the end of said strip, said point also to be hereinsfter referred to as Point A.

. Containing an area of 20.4 acres more or less.

P-O Canal Easement

#### PARCEL G P-0 Tailwater Pond Easement

That portion of Section 6 of T. 30 S., R. 25 E., M.D.M., Kern County, California, described as follows:

The bearing of N48°22'00"W for the centerline of Interstate Five Freeway within said Section 6 was used for the basis of bearings.

Commencing at Point A described in Parcel F, as described hereinabove; thence S41°38'00"W, 208.00 feet to a point on the right-of-way of said Freeway, being the True Point of Beginning; thence S48°22'00"E, 446.74 feet along the right-of-way of said Freeway; thence N89°38'05"W, 1660.80 feet; thence N00° 55'18"E, 828.20 feet; thence S88°42'14"E, 722.48 feet to a point on the rightof-way of said Freeway; thence S48°22'00"E, 791.07 feet along the right-of-way of said Freeway to the true point of beginning.

Containing 22.4 acres more or less.

# LEGAL DESCRIPTION P-1 Canal Easement

BOOK 5159 PAGE 2229

P-1 Canal Kasement

That portion of Section 4, T. 30 S., R. 26 E., M.D.M., Kern County, California, being a strip of land 60.00 feet wide lying 30.00 feet on each side of the following described centerline:

Beginning at the center of said Section 4; thence west 21.22 feet; thence southerly along a line 21.22 feet west of and parallel to the north-south midsection line of said section to the south right-of-way line of the Cross Valley Ganal, said point being the True Point of Beginning; thence continuing southerly, 21.22 feet west of and parallel to the mid-section line, 2516.00 feet more or less to the south line of said Section 4, being the end of said strip.

Containing an area of 3.5 acres more or less.

# LEGAL DESCRIPTION P-3 Canal Easement

BOOK 5159 PAGE 2230

Those portions of Sections 5 and 8 of T. 30 S., R. 26 E., M.D.M., Kern County, California, being a strip of land 60.00 feet wide lying 30.00 feet on each side of the following described centerline:

Beginning at the center of said Section 5; thence westerly along the east-west mid-section line of Section 5, 19.97 feet to the True Point of Beginning; thence southerly on a straight line to a deflection angle point on the south line of said Section 5, which point bears west from the south one-quarter corner of Section 5, 20.52 feet; thence on a line that has a deflection angle of 01°05'27" to the right from the prolongation of the previous described line, a distance of 2594.00 feet more or less to a point on the east-west mid-section line of said Section 8, which point bears west from the center of said Section 8, a distance of 70.5 feet more or less, said point also being the end of said strip.

Excepting therefrom the right-of-way of the Cross Valley Canal.

Containing an area of 7.0 acres more or less.

LEGAL DESCRIPTION

F-5 Canal Easement

BOOK 5159 PAGE 2231

#### PARCEL ONE

Those portions of Sections 6, 7 & 18 of T. 30 S., R. 26 E., M.D.M., Kern County, California, being a strip of land 60.00 feet wide lying 30.00 feet on each side of the following described centerline. The sidelines of said strip are to be lengthened or shortened at angle points as necessary to be continuous.

Beginning at the west one-quarter corner of said Section 6; thence S56°35'24"E, 314.13 feet to the True Point of Beginning, said bearing is at an angle of 33°12'51" from the east-west mid-section line of Section 6. Thence S01°28'36"W, 2473.87 feet to a point on the south line of Section 6 from which point the southwest corner of Section 6 bears N89°59'30"W, 249.06 feet; thence S01°28'36"W, 660.28 feet; thence S45°41'01"W, 61.53 feet; thence S01°22'02"W, 556.49 feet; thence S04°54'59"E, 370.72 feet; thence S01°05'51"W, 1026.22 feet to a point, from said point the west one-quarter corner of Section 7 bears N88°41'26"W, 236.39 feet; thence S01°04'45"W, 30.00 feet to the south-west corner of Section 7; thence continuing S01°04'45"W, 2648.65 feet to a point, from which point the west one-quarter corner of Section 18 bears due west, 00.37 feet. Said point also being the end of said strip.

Excepting therefrom the right-of-way of the Cross Valley Canal.

Containing an area of 14.7 acres more or less.

# LEGAL DESCRIPTION P-5 Canal Easement

# BOOK 5159 PAGE 2232

### PARCEL TWO

That portion of Section 7 of T. 30 S., R. 26 E., M.D.M., Kern County, California, being a strip of land 60.00 feet wide lying 30.00 feet on each side of the following described centerline:

Beginning at a point on the centerline of Parcel One of the P-5 Ganal, which lies 50.00 feet north and 236.42 feet east of the west one-quarter corner of said section, thence casterly 50.00 feet north of and parallel to the eastwest mid-section line of said section, 2400.00 feet to the end of said strip.

Containing an area of 3.3 acres more or less.

#### LEGAL DESCRIPTION

### P-7 Ganal Easement

BOOK 5159 PAGE 2233

Those portions of Sections 1, 12 and 13 of T. 30 S., R. 25 E., M.D.M., Kern County, California, being a strip of land 60.00 feet wide lying 30.00 feet on each side of the following described centerline:

Beginning at a point on the south right-of-way line of the Cross Valley Canal, which lies 55.00 feet east of the north-south mid-section line of said Section 1; thence southerly 55.00 feet east and parallel with the north-south mid-section lines of said Sections 1, 12 and 13 to a point which lies 77.00 feet south of the south line of said Section 12; thence westerly 77.00 feet south of and parallel with said south line, 90.00 feet more or less to a point 35.00 feet west of the north-south mid-section line of said Section 13; thence southerly 35.00 feet west of and parallel with the said north-south mid-section line to the east-west mid-section line of said Section 13, being the end of said strip.

Containing an area of 14.4 acres more or less.

#### LEGAL DESCRIPTION

#### P-9 Canal Easement

### BOOK 5159 PAGE 2234

A strip of land through portions of Sections 1, 8, 9, 10, 11, 12, 17 and 18 of T. 30 S., R. 25 E., M.D.M., Kern County, California; the centerline and width of said strip is described as follows. The sidelines of said strip are to be lengthened or shortened at angle points to be continuous.

#### PARCEL ONE

The width of Parcel One is 70.00 feet, lying 35.00 feet on each side of the following described centerline. The basis of bearings for Parcel One is as shown on Record of Survey Map filed in Book 4 of Record of Surveys at Page 73 in the Kern County Recorder's Office.

Beginning at the west one-quarter corner of Section 1; thence S39°24'41"E, 100.00 feet to the True Point of Beginning; thence S00°35'19"W, parallel to and 100.00 feet east of the west line of Section 1, 2942.91 feet; thence S70°01'59"W, 160.92 feet; thence S00°43'00"W, along a line parallel to and approximately 75.00 feet west of the centerline of State Highway 43 (also known as Enos Lane), a distance of 2229.23 feet to a point, from which the east quarter corner of said Section 11 bears S61°02'06"E, 85.12 feet; thence R89°42'08"W, 2545.52 feet to Point A, said Point A being the point of Beginning of the P-11 Ganal; thence continuing N89°42'08"W, 2555.98 feet to a point, from which the west one-quarter corner of said Section 11 bears S68°38'03"W, 109.84 feet; thence S45°05'07"W, 49.31 feet; thence S00°07'38"E, 622.27 feet to Point B, from which the southwest corner of said Section 11 is approximately 2012.00 feet south and 67.00 feet west; thence N88°31'55"W, 1429.20 feet; thence S89°11'54"W, 701.17 feet; thence S82°36'54"W, 457.08 feet; thence S89°51'34"W, 2808.85 feet to Point C; thence S89°51'34"W, 30.00 feet to the end of said strip.

Excepting therefrom the rights-of-way of the Cross Valley Canal and State Highway 43 (Enos Lane). Containing an area of 26.0 acres more or less.

#### LEGAL DESCRIPTION

#### P-9 Canal Easement

#### PARCEL TWO

The width of Parcel Two is 60.00 feet, lying 30.00 feet on each side of the following described centerline. The basis of bearings for Parcel Two is the same as for Parcel One.

Beginning at Point C in Parcel One as described hereinabove; thence S1° 00'25"E, 1896.00 feet to Point D; thence S1°00'25"E, 30.00 feet to the end of esid strip. From said Point D the southeast corner of said Section 9 bears S23°46'41"E, 93.59 feet.

Containing an area of 2.6 acres more or less.

#### PARCEL THREE

The width of Parcel Three is 60.00 feet, lying 30.00 feet on each side of the following described centerline. The basis of bearings for Parcel Three is as shown on Record of Survey Map filed in Book 10 of Record of Surveys at Pages 194 and 195 in the Kern County Recorder's Office.

Beginning at Point D in Parcel Two as described hereinabove; thence N88° 46'05"W, 1374.10 feet; thence N89°34'36"W, 483.15 feet; thence N88°25'36"W, 740.68 feet to Point E, from which the south one-quarter corner of said Section 9 bears S4°12'24"W, 82.84 feet; thence N88°25'36"W, 1005.90 feet to Point F, said Point F being the beginning of the P-15 Ganal; thence N88°25'36"W, 1639.22 feet to Point G, from said Point G the southwest corner of said Section 9 bears S00°35'04"E, 97.86 feet, said Point G also being a point on the west line of Section 9; thence N88°25'36"W, 22.55 feet; thence S00°52'24"W, 5.00 feet; thence N89°07'36"W, 2318.80 feet; thence S87°26'23"W, 300.54 feet; thence N89°07'36"W, 2583.85 feet to Point H, from which the northwest corner of said Section 17 bears S72°24'53"W, 51.41 feet; thence S01°42'09"W, 1197.20 feet; thence N88°

#### LEGAL DESCRIPTION

#### P-9 Canal Basement

boor 5159 Mst 2236

#### PARCEL THREE (continued)

17'51"W, 92.58 feet; thence SO1°42'59"W, 4042.86 feet to Foint I, being the end of Parcel C. From said Point I the southwest corner of said Section 17 bears S49°33'10"E, 56.15 feet.

Excepting therefrom the rights-of-way of Interstate Five Freeway and the Cross Valley Canal.

Containing an area of 21.0 acres more or less.

# P-9 Canal Easement

### PARCEL FOUR

That portion of Section 11 of T. 30 S., R. 25 E., M.D.M., Kern County, California, being a strip of land 60.00 feet wide lying 30.00 feet on each side of the following described centerline:

Beginning at Point B on the P-9 Canal as said point is described in the description of Parcel One of said P-9 Ganal; thence southerly 67.00 feet more or less east of and parallel to the west line of said Section 11 for a distance of 2012.00 feet to the south line of said Section 11, being the end of said strip.

Containing an area of 2.7 acres more or less.

#### LEGAL DESCRIPTION

#### P~11 Canal Essement

All those portions of Sections 11, 14, 15, 22 and 23 of T. 30 S., R. 25 E., M.D.M., Kern County, California, being a strip of land 60.00 feet wide lying 30.00 feet on each side of the following described centerline. The sidelines of said strip are lengthened or shortened at angle points to be continuous. The basis of bearings for Parcels One and Two is as shown on Record of Survey Map filed in Book 4 of Record of Surveys at Page 73 in the Kern County Recorder's Office.

#### PARCEL ONE

Beginning at Point A on the P-9 Canal as said point is described in the description of Parcel One of said P-9 Canal, said Point A bears N21°06'41"E, 43.55 feet from the center of said Section 11; thence S00°01'00"E, 2463.11 feet; thence N89°59'00"E, 145.00 feet; thence S00°01'00"E, 210.00 feet to the south line of said Section 11, from which point the south one-quarter corner of said Section 11 bears N89°37'29"W, 159.92 feet; thence S00°01'00"E, 2401.85 feet; thence S45°01'00"E, 100.46 feet; thence S00°09'00"W, 2792.85 feet to the south line of said Section 14, from which point the south one-quarter corner bears N89°29'06"W, 248.80 feet; thence S00°09'00"W, 45.06 feet; thence N89°30'35"W, 45.00 feet south of and parallel to the south line of the southwest one-quarter of said Section 14, 3286.21 feet to a point from which point the southwest corner of said Section 14 bears N84°E, 400.00 feet; thence N00°29'10"E, 1328.00 feet to the end of said strip.

Excepting therefrom any encroachment of the Buena Vista Main Canal rightof-way.

Containing an area of 17.6 acres more or less.

LEGAL DESCRIPTION P-11 Canal Easement

# BOOK 5159 PAGE 2238

#### PARCEL TWO

Beginning at a point which bears S86°38'42"W, 2405.09 feet from the south west corner of said Section 14, said point of beginning also bears approximately S54°52'E, 300.00 feet more or 1.38 from the south one-quarter corner of Section 15; thence N87°04'08"W, 170.11 feet; thence S00°18'08"W, 2956.70 feet to the end of said strip; said last course also being 77.50 feet more or less east of end approximately parallel to the north-south mid-section line of said Section 22.

Excepting therefrom any encroachment of the Buena Vista Main Canal rightof-way.

Containing an area of 4.3 acres more or less.

# LEGAL DESCRIPTION P-13 Canal Easement

BOOK 5159 PAGE 2239

Those portions of Sections 7, 8 & 9 of T. 30 S., R. 25 E., M.D.M., Kern County, California, being a strip of land 60.00 feet wide lying 30.00 feet on each side of the following described centerline. The sidelines of said strip are lengthened or shortened at angle points to be continuous. The basis of bearings for this description is as shown on Record of Survey Map filed in Book 10 of Record of Surveys at Pages 194 and 195 in the Kern County Recorder's Office.

Beginning et Point C on the P-9 Canal as said point is described in the description for Parcel One of said P-9 Ganal; thence N00°23'53"E, 706.68 feet, from said point the east one-quarter corner of said Section 9 bears S56°44'W, 60.00 feet more or less; thence N88°46'42"W, 4017.46 feet; thence N88°52'42"W, 324.63 feet; thence S87°38'22"W, 165.50 feet; thence N88°46'27"W, 713.32 feet to a point, from which point the west one-quarter corner of said Section 9 bears S15°52'02"W, 53.12 feet; thence N88°46'27"W, 162.99 feet; thence N85°20'26"W, 181.93 feet; thence N88°28'35"W, 4965.22 feet to a point, from which the west one-quarter corner of said Section 8 bears approximately S10°54'E, 51.00 feet more or less; thence N88°28'35"W, 5195.40 feet to the end of said strip.

Excepting therefrom the right-of-way of the Interstate Five Freeway and the Cross Valley Canal.

Containing an area of 22.6 acres more or less.

# LEGAL DESCRIPTION P-15 Canal Easement

BOUR 5159 PAGE 2240

All those portions of Sections 9, 16 and 21 in T. 30 S., R. 25 E., M.D.M., Kern County, California; being a strip of land 60.00 feet wide lying 30.00 feet on each side of the following described centerline. The sidelines of said strip are lengthened or shortened at angle points to be continuous. The basis of bearings is as shown on Record of Survey Map filed in Book 10 of Record of Surveys at Pages 194 and 195 in the Kern County Recorder's Office.

Eeginning at Point F on the P-9 Canal as said point is described in the description for Parcel Three of said P-9 Canal, said Point F also bears N83° 42'21"W, 1005.51 feet from the north one quarter corner of said Section 16; thence S01°24'39"W, 2674.83 feet; thence S88°42'51"E, 1030.63 feet to a point, from which the center of said Section 16 bears approximately S32°30'W, 44.00 feet more or less; thence S01°17'39"W, 2399.53 feet; thence S00°57'58"W, 436.83 feet to Point J, said point being the point of beginning of the P-17 Cenal, from said Point J the south one-quarter corner of said Section 16 bears approximately N04°27'W, 174.00 feet more or less; thence S00°18'39"W, 3758.95 feet to the end of said strip.

Excepting therefrom the right-of-way for the Buena Vista Main Canal.

Containing an area of 13.9 acres more or less.

#### LEGAL DESCRIPTION

### P-17 Canal Easement

# BOUX 51.59 PAGE 2241

All those portions of Section 19, 20 and 21 of T. 30 S., R. 25 E., M.D.M., Kern County, California; being a strip of land 50.00 feet wide lying 25.00 feet on each side of the following described centerline. The sidelines of said strip are lengthened or shortened at angle points to be continuous. The basis of bearings is as shown on the Record of Survey Map filed in Book 10 of Record of Surveys at Pages 194 and 195 in the Kern County Recorder's Office.

#### PARCEL ONE

Beginning at Point J on the P-15 Canal as said point is described in the description for said P-15 Canal, from said Point J the north one-quarter corner of said Section 21 bears approximately N04°27'W, 174.CO feet more or less; thence N88°39'01"W, 2678.00 feet to a point from which point the north west corner of said Section 21 bears N00°16'08"W, 173.49 feet; thence N88°39'01"W, 3570.35 feet to Point K, said point being the point of beginning of Parcel Two herein; thence N88°39'01"W, 489.02 feet; thence S55° 10'21"W, 21.56 feet; thence S88°57'19"W, 984.08 feet to a point, from which point the northwest corner of said Section 20 bears N45°10'46"W, 334.19 feet; thence S01°08'W, 237.6 feet; thence S53°45'W, 3292.60 feet; thence S36°11'E, 2710.00 feet to the end of said strip.

Excepting therefrom any encroachment of the right-of-way of the Buena Vista Main Canal.

Containing an area of 16.0 acres more or less.

#### PARCEL TWO

Beginning at Point K as said point is described in Parcel One hereinabove; thence SO1°20'W, 1267.00 feet to the end of said strip.

Containing an area of 1.4 acres more or less.

JAMES MAIN CANAL SYSTEM 7-0 CANAL

BOOK 5159 PAGE 2242

### "PARCEL 1"

Those portions of Sections 10, 11, 12 and 15, T. 30 S., R. 26 N., M.D.M., Kern County, California, being a strip of land 55.00 feet wide, lying 32.50 feet on each side of the following described centerline:

Commencing at the East one-quarter corner of said Section 12; thence Northerly along the East line of said Section, 71.24 feet to a point in the centerline of the existing James Canal; thence Westerly along said centerline, 2580.14 feet to the beginning of a 50.00 foot radius tangent curve concave Southeasterly, also being the True Point of Beginning; thence Southwesterly along said curve through a central augle of 89°50'56" an arc distance of 78.41 feet; thence Southerly parallel with and 5.00 feet East of the North-South midsection line of said Section 12, and tangent to last said curve, a distance of 514.37 feet to the beginning of a 150.00 foot radius tangent cure concave Northeasterly; thence Southeasterly along said curve through a central angle of 21°02'22" an arc distance of 55.08 feet to a 150.00 foot radius reverse curve concave Southwesterly; thence Southeasterly along said curve through a central angle of 21°02'22" an arc distance of 55.08 feet; thence Southerly parallel with and 25.00 feet East of said midsection line and tangent to last said curve, 1923.28 feet to the beginning of a 100.00 foot radius tangent curve concave Northwesterly; thence Southwesterly along said curve through a central angle of 89°36'18", an Arc distance of 156.39 feet to a point which lies 74.20 feet West and 42.45 feet North of the south one-quarter corner of said Section 12; thence Westerly, tangent to last said curve, through said Sections 12 and 11, 7942.74 feet to a point in said Section 10 which lies 50.00 feet West and 40.55 feet North of the Southcast corner of said Section 10, said point also being the beginning of a 100.00 foot radius tangent curve concave Southeasterly; thence Southwesterly

#### JAMES MAIN CANAL SYSTEM 7-0 CANAL

BOOK 5159 PAGE 2243

PARCEL 1 (continued)

along said curve through a central angle of 50°00'00", an arc distance of 87.27 feet; thence Southwesterly tangent to last said curve, 18.43 feet to the beginning of a 100.00 foot radius tangent curve concave Northwesterly; thence Southwesterly along said curve through a central angle of 49°59'27", an arc distance of 87.25 feet; thence Westerly parallel with and 45.00 feet South of the North line of said Section 15 and tangent to last said curve, 2354.37 feet to a point which lies 64.22 feet Rast and 45.00 feet South of the North one-quarter corner of said Section 15, said point also being the beginning of a 100.00 foot radius tangent curve concave Southeasterly; thence Southwesterly along said curve through a central angle of 89°33'05", an arc distance of 156.30 feet; thence Southerly parallel with and 55.00 feet West of the North/South midsection line of said Section 15 and tangent to last said curve, 2350.08 feet to the beginning of a 100.00 foot radius tangent curve concave Northwesterly; thence Southwesterly along said curve through a central angle of 89°29'30", an arc distance of 156.19 feet; thence Westerly parallel with and 50.00 feet North of the East/West midsection line of said Section 15 and tangent to last said curve, 2362.86 feet to a point which lies 144.42 feet East and 50.00 feet North of the. West one-quarter corner of said Section 15, said point also being the beginning of a 100.00 foot radius tangent curve concave Southeasterly; thence Southwesterly along said curve through a central angle of 89°19'58", an arc distance of 155.92 feet; thence Southerly parallel with and 45.00 feet East of the West line of said Section 15 and tangent to last said curve, 2497.78 feet to a point in the North right-of-way line of the Sunset Branch of the Southern Pacific Railroad and the end of said strip, said point to be hereinafter referred to as Point "A",

Containing 31.3 acres more or less.

#### JAMES MAIN CANAL SYSTEM 7-0 CANAL

# BOOK 5159 PAGE 2244

#### "PARCEL 2"

Those portious of Section 15, 19, 20, 21 & 22, T. 30 S., R. 26 E., M.D.M., Kern County, California, being a strip of land 65.00 feet wide, lying 32.50 feet on each side of the following described centerline:

Commencing at Point "A" described in "Parcel 1" hereinabove, thence Southerly parallel with and 45.00 feet East of the West line of said Section 15, a distance of 100.00 feet to a point in the South right-of-way line of the Sunset Eranch of the Southern Pacific Railroad, said point also being the True Point of Beginning; thence continuing Southerly, 9.80 feet to the beginning of a 35.72 foot radius tangent curve concave Northwesterly; thence Southwesterly along said curve through a central angle of 90°19'17", an arc distance of 56.31 feet; thence Westerly parallel with and 45.00 feet South of the North lines of said Sections 22, 21 and 20 and tangent to last said curve, 7679.28 feet to a point in said Section 20 which lies 164.93 feet East and 45.00 feet south of the North one-quarter corner of said Section 20, said point also being the beginning of a 100.00 foot radius tangent curve concave Southeasterly; thence Southwesterly along said curve through a central angle of 89°57'28", an arc distance of 157.01 feet; thence Southerly parallel with and 65.00 feet East of the North/South midsection line of said Section 20 and tangent to last said curve, 5010.23 feet to the beginning of a 100.00 foot radius tangent curve concave Northwesterly; thence Southwesterly along said curve through a central angle of 90°00'21", an arc distance of 157.09 feet to a point that lies 35.00 feet West and 70.00 feet North of the South one-quarter corner of said Section 20; thence Westerly parallel with and 70.00 feet North of the South lines of said Sections 20 and 19, also being the Centerline of Panama Lane and tangent to last said curve, 5723.14 feet to the beginning of a 100.00 foot radius tangent curve concave Northeasterly; thence Northwesterly along said curve through a

#### JAMES MAIN CANAL SYSTEM 7-0 CANAL

# "FARCEL 2" (Continued)

BOOK 5159 PAGE 2245

central angle of 25°50'31", an arc distance of 45.10 feet to a 100.00 foot radius reverse curve concave Southwesterly; thence Northwesterly along said curve through a central angle of 25°50'31", an arc distance of 45.10 feet; thence Westerly parallel with and 90.00 feet North of said South line of said Section 19 and tangent to last said curve, 130.00 feet to the beginning of a 100.00 foot radius tangent curve concave Southeasterly; thence southwesterly along said curve through a central angle of 25°50'31", an arc distance of 45.10 feet to a 100.00 foot radius reverse curve concave Northwesterly; thence Southwesterly along said curve through a central angle of 25°50'31", an arc distance of 45.10 feet; thence Westerly parallel with and 70.00 feet North of said South line of said Section 19 and tangent to last said curve, 2056.72 feet to a point that lies 70.00 feet North and 65.00 feet West of the Southwest corner of said Section 19; thence Southerly parallel with and 65.00 feet West of the East line of said Section 24, a distance of 40.00 feet to a point in the North right-of-way line of Panama Lane and the end of said strip, said point also to be hereinafter referred to as Point "B".

Containing 31.6 acres more or less.

JAMES MAIN CANAL SYSTEM 7-0 CANAL

BOOY 5159 PAGE 2246

### PARCEL 3

That portion of Section 25, T. 30 S., R. 25 E., M.D.M., Kern County, California, being a strip of land 60.00 feet wide, lying 30.00 feet on each side of the following described centerline:

Commencing at Point "B" described in "Parcel 2" hereinabove; thence Southerly parallel with and 65.00 feet West of the East line of Section 24, of said T. 30 S., R. 25 E., M.D.M., 60.00 feet to a point in the South right-of-way line of Panama Lane, said point also being the True Point of Beginning; thence Southerly parallel with and 65.00 feet West of the East line of said Section 25, a distance of 5254.00 feet, more or less to the South line of said Section 25 and the end of said strip.

Containing 7.2 acres more or less.

#### JAMES MAIN CANAL SYSTEM 7-1 CANAL

#### "PARCEL 1"

BOUK 5159 PAGE 2247

Those portions of Sections 12, 13, 14 & 15, T. 30 S., R. 26 E., M.D.M., Kern County, California, being a strip of land 60.00 feet wide, lying 30.00 feet on each side of the following described centerline:

Beginning at a point of intersection with the centerline of the 7-0 Canal easement and the North/South midsection line of said Section 12; thence Southerly along said midsection line, 75.67 feet to the South one-quarter corner of said Section 12; thence Southerly along the North/South midsection line of said Section 13, a distance of 5037.90 feet to a point that lies 243.84 feet North of the South one-quarter corner of said Section 13, said point also being the beginning of a 100.00 foot radius tangent curve concave Northwesterly; thence Southwesterly along said curve through a central angle of 89°37'18", an arc distance of 156.42 feet; thence Westerly parallel with and 85.00 feet North of the centerline of the Sunset Branch of the Southern Pacific Railroad and tangent to last said curve, 5183.79 feet to a point on the North/South midsection line of said Section 14, which lies 139.00 feet North of the South one-quarter corner of said Section 14, said point to be hereinafter referred to as Point "C"; thence continuing Westerly parallel with and 85.00 feet North of said Railroad centerline, 2494.49 feet to the beginning of a 100.00 foot radius tangent curve concave Northeasterly; thence Northwesterly along said curve through a central angle of 45°00'00", an arc distance of 78.54 feet to a 100.00 foot reverse curve concave Southwesterly; thence Northwesterly along said curve through a central angle of 45°00'00", an arc distance of 78.54 feet; thence Westerly parallel with and 143.58 feet North of said Railroad centerline and tangent to last said curve,

### JAMPS MAIN CANAL SYSTEM 7-1 CANAL

BOOK 5159 PAGE 2248

## "PARCEL 1" (continued)

20.00 feet to the beginning of a 86.35 foot radius tangent curve concave Southeasterly; thence Southwesterly along said curve through a central angle of 45°00'00", an arc distance of 67.82 feet to a 86.35 foot radius reverse curve concave Northwesterly; thence Southeasterly along said curve through a central angle of 45°00'00", an arc distance of 67.82 feet; thence Westerly parallel with and 93.00 feet North of said Railroad centerline and tangent to last said curve, 904.88 feet; thence Southwesterly, 100.22 feet; thence Westerly parallel with and 85.00 feet North of said Railroad centerline, 4175.00 feet more or less to the centerline of the 7-0 Canal easement and the end of said strip.

Containing 25.4 acres more or less.

JAMES MAIN CANAL SYSTEM 7-1 CANAL

### "PARCEL 2"

That portion of Section 14 and 23, T. 30 S., R. 26 E., M.D.M., Kern County, California, being a strip of land 70.00 feet wide, lying 35.00 feet on each side of the following described centerline:

Commencing at Point "C" of Parcel 1 hereinabove described; thence Easterly along the centerline of said canal, described in Parcel 1, 20.00 feet to the True Point of Beginning; thence Southerly parallel with and 40.00 feet East of a North/South survey line that begins at a point 20.00 feet West of the North one-quarter corner of said Section 23 and ends at a point 11.18 fcct West of the South one-quarter corner of said Section 23 the following courses: 1) 35.00 feet to the Northerly right-of-way line of the Sunset Branch of the Southern Pacific Railroad; 2) 100.00 feet to the Southerly right-of-way line of said Railroad; 3) 1315.00 feet to the end of said strip.

Except therefrom the portion lying within said railroad right-of-way lines. Containing 2.2 acres more or less.

### "PARCEL 3"

That portion of Section 14, T. 30 S., R. 26 E., M.D.M., Kern County, California, being a strip of land 60.00 feet wide, lying 30.00 feet on each side of the following described centerline:

Commencing at Point "C" of Parcel 1 hereinabove described; thence Easterly\_\_\_\_\_ along the centerline of said canal, described in Parcel 1, 40.00 feet to the True Point of Beginning; thence Northerly parallel to and 40.00 feet East of the North/South midsection line of said Section 14, a distance of 2580.00 feet to the end of said strip.

Containing 3.6 acres more or less.

#### JAMES MAIN CANAL SYSTEM 7-2 CANAL

### BOOK 5159 PAGE 2250

### "PARCEL 1"

Those portions of Sections 21 and 22, T. 30 S., R. 26 E., M.D.M., Kern County, California, being a strip of land 60.00 feet wide, lying 30.00 feet on each side of the following described centerline:

Beginning at a point in the centerline of the 7-0 Canal easement which lies 5.00 feet East and 45.00 feet South of the Northwest corner of said Section 22; thence Southerly parallel with and 5.00 feet East of the West line of said Section 22, a distance of 5082.10 feet to a point that lies 169.63 feet North and 5.00 feet East of the Southwest corner of said Section 22, said point aloo being the beginning of a 100.00 feet radius tangent curve concave Northwesterly; thence Southwesterly along said curve through a central angle of 89°47'10", an arc distance of 156.71 feet; thence Westerly parallel with and 70.00 feet North of the South line of said Section 21 and tangent to last said curve, 2584.70 feet to a point that lies 70.00 feet North and 40.00 feet West of the South one-quarter corner of said Section 21; thence Southerly parallel with and 40.00 feet West of the North/South midsection line of said Section 21, a distance of 40.00 feet to a point in the North right-of-way line of Panama Lane and the end of said strip, said point also to be hereinafter referred to as Point "D".

Containing 10.8 acres more or less.

#### JAMES MAIN CANAL SYSTEM 7-2 CANAL

### "PARCEL 2"

All those portions of Sections 21, 28, 31, 32 and 33, T. 30 S., R. 26 E., M.D.M., Kern County, California, being a strip of land 60.00 feet wide, lying 30.00 feet on each side of the following described centerline:

Commencing at Point "D" of Parcel 1 hereinabove described; thence Southerly parallel with and 40.00 feet West of the North/South midsection line of said Section 21, a distance of 60.00 feet to a point in the South right-of-way line of Panama Lane, said point also being the True Point of Beginning; thence Southerly parallel with and 40.00 feet West of the North/South midsection line of said Section 28, a distance of 5252.52 feet to a point on the South line of . said Section 28 lying 40.00 feet West of the South one-quarter corner of said Section; thence Southerly parallel with and 40.00 feet West of the North/South midsection line of said Section 33, a distance of 2503.67 feet to a point that lies 40.00 feet West and 139.22 feet North of the center of said Section 33, said Point also being the Beginning of a 100.00 foot radius tangent curve concave Northwesterly; thence Southwesterly along said curve through a central angle of 89°32'56", an arc distance of 156.29 feet; thence Westerly parallel with and 40.00 feet North of the East/West midsection line of said Section 33 and tangent to last said curve, 2504.02 feet, more or less to a point on the West line of said Section 33, lying 40.00 feet North of the West one-quarter corner of said Section; thence Westerly parallel with and 40.00 feet North of the East/West midsection line of said Section 32, a distance of 5277.49 feet, more or less to a point in the West line of said Section 32, lying 40.00 feet North of the West one-quarter corner of said Section; thence Westerly parallel with and 40.00 feet

BOOK 5159 PAGE 2252 JAMES MAIN CANAL SYSTEM 7-2 CANAL "PARCEL 2" (continued) North of the East/ West midsection line of said Section 31, a distance of 4411.57 feet to the beginning of a 100.00 foot radius tangent curve concave Northeastcrly; thence Northwesterly along said curve through a central angle of 48°54'17", an arc distance of 85.35 feet; thence Northwesterly parallel with and 39.00 feet Northeast of the Northeasterly right-of-way line of the Interstate Five Freeway and tangent to last said curve, 1380.00 feet, more or less to the West line of said Section 31 and the end of said strip. Containing 29.7 acres more or less.

1 ---- A BOOK 5159 PAGE 2253 JAMES MAIN CANAL SYSTEM TAIL WATER POND All that portion of Section 36, T. 30 S., R. 25 E., M.D.M., Kern County, California, lying Northeast of the Northeasterly right-of-way line of the Interstate Five Freeway Containing 25.14 acres more or less.

## 7. Exception\_10\_5353\_2351

•	RECORDING REQUESTED BY:		353 mil 2351
	TOSCO CORPORATION AND WHEN RECORDED RETURN TO:	AGREEMENT NO. <u>21-27</u> 018001 (93) FE	3 23 78 8 20
	Charles C. Werdel 300 New Stine Road Suite 204	RAYA	. VERCAMPLEN MINTY DECORDER
	Bakersfield, California 93309	A 9.0 27961 A 0	1923761 10.00 CASH

ŀ	1.08	
ł	І. мо	
	IN	

1 .

### SECOND AMENDMENT OF PIPE LINE LICENSE AGREEMENT

. . . . . .

THIS AGREEMENT, dated February 11 , 1981, by and between TENNECO WEST, INC., a Delaware corporation, TENNECO REALTY DEVELOP-MENT CORPORATION, a Delaware corporation, together hereinafter called "Tenneco", the CITY OF BAKERSFIELD, a municipal corporation hereinafter called "City", and TOSCO CORPORATION, a Nevada corporation, hereinafter called "Licensee",

#### WITNESSETH THAT:

WHEREAS, heretofore Kern County Land Company, predecessor in interest to Tenneco, and the Norwalk Company, predecessor in interest to Licensee, entered into a Pipe Line License Agreement dated January 26, 1951, whereby Tenneco, as owner, granted to Licensee the license to use certain real property in the County of Kern, State of California, for the purposes and subject to the terms and conditions set forth in said Pipe Line License Agreement; and

WHEREAS, by Amendment of said Pipe Line License Agreement dated October 25, 1968, said Agreement was modified in certain particulars; and

WHEREAS, Tenneco transferred certain real property to the City subject to said Pipe Line License Agreement; and

WHEREAS, the parties now desire to again amend said Pipe Line License Agreement in certain particulars.

NOW, THEREFORE, for valuable consideration, the receipt of which is hereby acknowledged, the parties mutually agree as follows:

1. That the description of the premises contained in said Pipe Line License Agreement shall be and is hereby wended to delete said description in its entirety, the center line of which is described as follows:

Beginning at a point on the east line of Section 10, Township 31 South, Range 25 East, M.D.B.& M. distant thereon 919.24 feet north of the east guarter corner; thence North 89° 16' 14" West, 1.295.5 feet to the true point of beginning of this description; thence South 89° 16' 14" East, 1.889.62 feet; thence North 45° 09' 46" East, 14,087.20 feet; thence North 44° 57' East, 3,176.44 feet; thence North 45° 31' 21" East, 4,836.20 feet; thence South 89° 56' 06" East, 2,224.41 feet; thence North 46° 21' 30" East, 10,451.76 feet; thence North 35° 06' 30" East, 201.55 feet; thence North 49° 15' 30" East, 4,152.70 feet; thence North 40°

### 600 5353 HALL 2352

00<sup>1</sup> 30<sup>#</sup> East, 310.15 feet; thence North 49° 03' 15" East, 3,427.18 feet; thence North 58° 55' 15" East, 12,062.86 feet; thence North 49° 59' 15" East, 3,874.60 feet; thence North 0° 35' 45" West, 1,676.10 feet; thence North 73° 44' 15" East, 11,977.26 feet; thence North 0° 22' 45" West, 2,208.2 feet to a point on the south line of Section 28, Township 29 South, Range 27 East, distant thereon 1,310 feet west of the southeast corner; thence continuing North 0° 22' 45" West, 1,133.10 feet more or less to the south line of that certain real property owned by Tosco Corporation. All as shown on The Norwalk Company map dated November 1, 1949, attached to said Pipe Line License Agreement.

2. That the description of the premises contained in said Pipe Line License Agreement shall be and is hereby amended to substitute in the place of the premises described in paragraph 1 above and to include a strip of land 164 feet in width, the center line which is described as follows:

Beginning at a point on the east line of Section 10, Township 31 South, Range 25 East, M.B.D.& M., distant thereon 919.24 feet north of the east quarter corner; thence North 89° 16' 14" West, 1,295.5 feet to the true point of beginning; thence South 89° 16' 14" East, 1,889.62 feet; thence North 45° 09' 46" East, 14,087.20 feet; thence North 44° 57' 00" East, 3,176.44 feet; thence, North There's thence worth  $44^{\circ}$  57° 00° East, 3,176.44 reet; thence, worth  $45^{\circ}$  31' 21" East, 4,836.20 feet; thence South 89° 56' 06" East, 2,224.41 feet; thence North 46° 21' 30" East, 10,451.76 feet; thence North 36° 07' 46" East, 55.62 feet to a point on the south line of Section 16, Township 30 South, Range 26 East, M.D.B.& M., which is North 89° 03' 33" West, 452.39 feet from the southeast which is North 89° 03° 33° West, 452.39 feet from the southeast corner of said Section 16; thence continuing North 36° 07' 46" East, 137.42 feet; thence North 50° 16' 55" East, 495.17 feet to a point on the east line of said Section 16 which is North 01° 15° 41" East, 434.95 feet from the southeast corner of said Section 16; thence continuing North 50° 16' 55" East, 3,684.45 feet; thence North 41° 29' 43" East, 284.36 feet; thence North 49° 59' 53" East - 3.064.26 feet to a point on the worth line of 49° 59' 53" East, 3,064.26 feet to a point on the west line of Section 14, Township 30 South, Range 26 East, M.D.B.& M., which is South 00° 55' 35" West, 260.91 feet from the northwest corner of said Section 14; thence continuing North 49° 59' 53" East, 347.68 feet; thence North 58° 08' 28" East, 63.76 feet to a point on the north line of said Section 14 which is South 89° 21' 07" East, 316.29 feet from the northwest corner of said Section 14; thence continuing North 58° 08' 28" East, 276.90 feet; thence North 59° 58' 09" East, 5,538.28 feet to a point which is 0.66 feet westerly of the west line of Section 12, Township 30 South, Range 26 East, M.D.B.& M.; thence North 00° 36' 15" East, 1,501.75 feet to a point which is 17.45 feet westerly of the west line of last said Section 12; thence North 65° 31' 18" East, 19.36 feet to a point on the West line of said Section 12 which is South 01° 14" 40" West, 866.75 feet from the northwest corner of said Section 12; thence continuing North 65° 31' 18" East, 2,005.59 feet to a point on the north line of said Section 12 which is South 88° 52' 23" East, 1,806.84 feet from the northwest corner of said Section 12; and North 88° 52' 23" West, 3,444.33 feet or Said Section 12; and North 88° 52' 23" west, 3,444.33 feet from the northeast corner of said Section 12; thence continuing North 65° 31' 18" East, 133.25 feet to a point in Section 1, Township 30 South, Range 26 East, M.D.B.& M.; thence North 65° 40' 11" East, 3,600.37 feet; thence North 28° 13' 08" East, 35.42 feet; thence North 73° 43' 51" East, 51.20 feet to a point on the east line of said Section 1 which is South 0° 50' 11" West, 1,003.98 feet from the east guarter corner of said Section 1 and North 0° 50' 11" East, 1,652.02 feet from the southeast corner of said Section 1. thence continuing North 73° 43' 51" Fast 150 04 said Section 1; thence continuing North 73° 43' 51" East, 159.04 feet to a point in Section 6, Township 30 South, Range 27 East, M.D.B.& M.; thence North 46° 45' 32" East, 3,751.34 feet to a

-2-

### 600) 5353 PAGE 2353

point on the northeast wall of a redwood valve box; thence con-tinuing North 46° 45' 32" East, 32.18 feet to a point; thence tinuing North 46° 45' 32" East, 32.18 feet to a point; thence from the said point on the northeast wall of the redwood valve box South 79° 18' 41" East, 56.14 feet; thence, crossing the James Canal, North 50° 59' 30" East, 109.70 feet; thence North 44° 54' 01" East, 69.02 feet; thence, crossing the Kern River Canal, North 03° 39' 31" West, 154.12 feet; thence North 72° 28' 49" East, 163.28 feet; thence North 75° 32' 46" East, 2,117.75 feet; thence South 89° 03' 26" East, 15.99 feet; thence North 76° 54' 02" East, 88.95 feet to a point on the east line of said Section 6 which is South 00° 21' 58" West, 108.66 feet from the northeast corner of said Section 6; thence North 76° 58' 14" East. 226.95 feet to a point in Section 5. Township 30 South. East, 226.05 feet to a point in Section 5, Township 30 South, Ranye 27 East, M.D.B.& M.; thence North 85° 37' 34" East, 91.03 feet; thence South 89° 06' 26" East, 1,278.41 feet; thence North 00° 53' 58" East, 45.14 feet to a point on the north line of said Section 5 which is South 89° C4' 45" East, 1,589.46 feet from the northwest corner of said Section 5 and North 89° 04' 45" West, 3,707.01 feet from the northeast corner thereof; thence continuing North 00° 53' 58" East, 90.85 feet to a point in Section 32, North 00° 53' 58" East, 90.85 feet to a point in Section 32, Township 29 South, Range 27 East, M.D.B.& M.; thence South 89° 02' 58" East, 100.14 feet; thence North 00° 29' 55" East, 138.12 feet; thence North 68° 34' 48" East, 200.12 feet; thence North 43° 40' 30" East, 78.85 feet; thence South 80° 59' 42" East, 243.70 feet; thence South 88° 17' 28" East, 402.35 feet; thence North 88° 16' 17" East, 310.00 feet; thence South 83° 11' 37" East, 83.37 feet; thence North 89° 52' 37" East, 558.76 feet; thence North 78° 18' 51" East, 209.93 feet; thence Noith 66° 52' 57" East, 208.34 feet; thence North 56° 55' 13" East, 183.63 feet; thence North 42° 06' 52" East, 122.86 feet; thence North 40° 06' 21" East, 518.27 feet; thence North 39° 37' 59" East. 40° 06' 21" East, 518.27 feet; thence North 39° 37' 59" East, 1,105.27 feet; thence North 38° 29' 04" East, 193.70 feet to a point on the east line of said Section 32 which is South 00° 39' 48" West, 558.53 feet from the east quarter corner of said Section 32, and North 00° 39' 38" East, 2,082.46 feet from the southeast corner of said Section 32; thence continuing North 38° 29' 04" East, 227.24 feet to a point in Section 33, Township 29 South, Range 27 East, M.D.B.& M.; thence North 31° 39' 11" East, 133.46 feet; thence North 21° 15' 56" East, 214.40 feet; thence North feet; thence North 21° 15' 56" East, 214.40 feet; thence North 09° 28' 05" East, 247.63 feet; thence North 02° 47' 39" East, 342.20 feet; thence North 80° 02' 57" East, 435.21 feet; thence South 75° 06' 12" East, 2,296.10 feet; thence North 75° 01' 27" East, 1,021.55 feet; thence North 01° 30' 50" East, 2,261.61 feet; thence North 01° 03' 36" East, 52.48 feet to a point on the south line of Section 28, Township 29 South, Range 27 East, M.D.B.& M. which is North 89° 08' 54" West, 1,286.97 feet from the southeast corner of said Section 28, and South 89° 08' 54" East, 1 359 01 feet from the southwest guarter corner of said East, 1,359.01 feet from the southwest quarter corner of said Section 28; thence continuing North 01° 03' 36" East, 1,133 feet, more or less, to the south line of said Section 28; being certain real property owned by Licensee. All as shown on sheets 1 and 2 of the Tosco Corporation map dated May 8, 1979, as revised May 12, 1980.

3. Tenneco and the City, as owners and as their respective interests may appear, hereby grant to Licensee the license to use the strip of land described in paragraph 2 above, for the purposes and subject to the terms and conditions set forth in said Pipe Line License Agreement. Licensee does hereby surrender and quitclaim to Tenneco and the City, as owners and as their respective interests may appear, all of its right, title, and interest under said Pipe Line License Agreement in and to the strip of land described in paragraph 1 hereof.

4. That the City shall be deemed to be an Owner within the context of the word "Owner" under said Amendment dated October 25,

-3-

1968 with respect to that portion of the premises and pipeline facilities described in paragraph 2 herein which is located on land owned by the City at the time of the execution of this Second Amendment of Pipeline License Agreement, subject to the following:

- a. The obligations of Licensee under said Amendment to the City are personal to the City; and such obligations of Licensee shall not otherwise run with the land.
- b. Whenever the City by written notice to Licensee shall require that all pipe and other property installed by the Licensee be removed from the premises, or any specified portion thereof, and relocated between the same terminal points, then the Licensee shall promptly comply with such notice and restore the surface of the ground from which such removal is made to its natural contour and condition; provided, however, that the City shall specify the elevation or depth of the relocated pipeline from the surface and, for any horizontal relocation, shall provide the land and right-of-way in the vicinity of that portion of pipe or other property to be relocated. The term "vicinity" as used herein shall be deemed to include land and right-of-way within a distance of one hundred twenty feet of the location from which removal is made.
- c. Whenever this City by such written notice requires Licensee to relocate pipe or other property as aforesaid, then Licensee shall bear the cost and expense associated therewith on the first, and only the first, departure of that portion of the pipeline to be relocated from the existing elevation or depth or from the premises described in paragraph 2. Any subsequent relocation of any portion of the pipeline previously relocated shall be at the expense and cost of the City.
- d. Nothing in this paragraph 4 shall change, alter or amend the obligations of Licensee to and the rights of Tenneco under either said Amendment dated October 25, 1968 or said Pipeline License Agreement dated January 26, 1951.

5. That except as otherwise expressly herein amended, each and every term, covenant, condition, and provision contained in said Pipe Line License Agreement as amended shall remain in full force and effect.

IN WITNESS WHEREOF, the parties have exeucted this Agreement, in triplicate as of the date first hereinabove written.

CO WEST TENNECO WEST, INC. DRA lon SEAL resident 1968

-4-

BOOK 5353 PAGE 2355 p-o-m Secretary "LICENSEE" TENNECO REALTY DEVELOPMENT CORPORATION President 00-m etary TOSCO CORPORATION ent By stant Secretary Assi CITY OF BAKERSFIELD By Approved as to form Bγ nance "LICENSOR" STATE OF CALIFORNIA ) ss. COUNTY OF KERN ) On January 30, 1981, 1981, before me, the undersigned, a Notary Public in and for the said State, personally appeared Melvin Jans known to me to be the Vice President, and Wayne E. Broome , known to me to be the Assistant Secretary of TENNECO WEST, INC., the Corporation that executed the within Instrument, known to me to be the persons who executed the within Instrument, on behalf of the Corporation herein named, and acknow-

-- 5--

First American Title

### 60015353 PMI 2356

ledged to me that such Corporation executed the within Instrument pursuant to its by-laws or a resolution of its board of directors.

. . . . .

WITNESS my hand and	official seal.
CAROL A. STRINGER NOTARY PUBIC - CALIFORNIA BOND FILED IN REIN COUNTY MY COMMISSION DIFIRS DEC. 5, 1944	Notary Public in and for said Style.
STATE OF CALIFORNIA )	
)	SS.
COUNTY OF KERN )	

On <u>January 30, 1981</u>, 1981, before me, the undersigned, a Notary Public in and for the said State, personally appeared <u>Charles H. Tolfree</u>, known to me to be the Vice President, and <u>Wayne F. Broome</u>,

known to me to be the Vice President, and <u>Wayne F. Broome</u>, known to me to be the Assistant Secretary of TENNECO REALTY DEVELOPMENT CORPORATION, the Corporation that executed the within Instrument, known to me to be the persons who executed the within Instrument, on behalf of the Corporation herein named, and acknowledged to me that such Corporation executed the within Instrument pursuant to its by-laws or a resolution of its board of directors.

WITNESS my hand and official seal.



LOS ANCELES )

STATE OF CALIFORNIA

COUNTY OF SEEN

Notary Public in and for State. said

On <u>January 21</u>, 1981, before me, the undersigned, a Notary Public in and for the said State, personally appeared <u>Thomas C. Roth</u>,

ss.

known to me to be the Vice President, and <u>C. Rex Boyd</u> of TOSCO CORPORATION, the Corporation that executed the within Instrument, known to me to be the persons who executed the within Instrument, on behalf of the Corporation herein named, and acknowledged to me that such Corporation executed the within Instrument pursuant to its by-laws or a resolution of its board of directors.

WITNESS my hand and official seal.

	Centra Suc Porter
	Notary Public in and for said State.
	haddadadadadadad
	OFFICIAL SEAL
OTHER OF ALL PODENTS	CYNTHIA SUE PORTER
STATE OF CALIFORNIA )	NOTARY FUBLIC - CALIFORNIA
) 55.	LOS ANGELES COUNTY
COUNTY OF KERN )	My commit, expires APR 15, 1983 6
On February 13	, 1981, before me, the
undersigned, a Notary Public	in and for the said State, personally
appeared Mary K. Shell	
known to me to be the Mayor,	
known to me to be the mayor,	and Richard J. Obernoizer
known to me to be the City At	torney, and W. D. Higginbotham, Jr. ,

### BOOF 5353 PAGE 2357

known to me to be the Assistant City Manager-Finance of the CITY OF BAKEPSFIELD the Public Entity that executed the within Instrument, known to me to be the persons who executed the within Instrument, on behalf of the Public Entity herein named, and acknowledged to me that such Public Entity executed the within Instrument pursuant to its by-laws or a resolution of its board of directors.

WITNESS my hand and official seal.

Margunite under Notary Public in and for sa ØY said State.

Marguerite Anderson NOTARY FUBLIC - CALIFORNIA BOND FILED IN KEFN COUNTY MY COMMISSION EXPIRES JUNE 24, 1983

*.* . 8. Exception\_11\_6158\_198\_CCR

## **ATTACHMENT**

Attached is the document you (or someone on your behalf) requested. As required by Section 12956.1(b)(1) of the California Government Code, please take note of the following:

"If the document contains any restriction based on race, color, religion, sex, sexual orientation, familial status, disability, handicap, national origin, genetic information, gender, gender identity, gender expression, source of income (as defined in California Government Code § 12955(p)) or ancestry, that restriction violates state and federal fair housing laws is void, and may be removed pursuant to Section 12956.2 of the Government Code. Lawful restrictions under state and federal law on the age of occupants in senior housing or housing for older persons shall not be construed as restrictions based on familial status." ۵

	· · · · · · · · · · · · · · · · · · ·	· ·
STATE OF CALFORMA THE RESOURCES AGENCY DEPARTMENT OF WATER RESOURCES		<i>F</i> 5
RECORDINGS REQUESTED BY		1098
TICOR TITLE INSURANCE CO.	025340 1969 893 31	
WHEN RECORDED MAIL TO	RECORDED BY 6/ MERN COUNTY CL	NLEI S. EKSTAN En 1-Recorder
DEPARTMENT OF WATER RESOURCES	0ra	G .00
P. O. Box 388 Sacramento, California 95802	FRE	
	SPACE ABOVE THIS LINE FOR RECORDER'S U	390 COO1 RO1 T1 SE
C.		,
GRANT DEED	Project KERN WATER BANK	
(CORPORATION)	Parcel No. KWB-2	·
TENNECO_WEST, INC.,	·····	
		·
a corporation organized and existing under a	and by virtue of the laws of the State of <u>Delaware</u>	
does hereby GRANT to the STATE OF CAL	IFORNIA all that real property in the	,
County of Kern	, State of California, described as identified in	'n
records of the Department of Wate	er Resources as:	,
DWR Parcel No.	Area N Estate	:
KWB-2		1
described as follows:	19,883 M	•
	-	
		-
		-
'In the event of any discrepancy property described herein, the re	between the above identification and the real eal property described will control.)	
(In the event of any discrepancy property described herein, the re	between the above identification and the real eal property described will control.)	
'In the event of any discrepancy property described herein, the re	between the above identification and the real eal property described will control.)	
'In the event of any discrepancy property described herein, the re	between the above identification and the real eal property described will control.)	
property described herein, the re.	between the above identification and the real eal property described will control.) Page 1 2000-20 10/00 10	- - - - - - - - - - - - - - 
property described herein, the re.	eal property described will control.)	4 Dag 50 - CQ2
property described herein, the re	eal property described will control.)	- - - - - - - - - - - - - - - - - - -
property described herein, the re.	eal property described will control.)	, , , , , , , , , , , , , , , , , , ,
property described herein, the re.	eal property described will control.)	- - - - - - - - - - - - - - - - - - -
property described herein, the re.	eal property described will control.)	- - 
property described herein, the re.	eal property described will control.)	- - 
property described herein, the re.	eal property described will control.)	- - 
property described herein, the re.	eal property described will control.)	- - 
property described herein, the re.	eal property described will control.)	- - 

0

b

.

----

• •

KWB-2 cons	ists of the following I	WR Parcels and Units: BOOK 6158 PAGE 1099
	•	
KRGW-1	UNIT A	4,334 acres
	UNIT B	2,556 acres
	UNIT C	2,281 acres
KRGW-3	UNIT A	706 acres
	UNIT B	3,420 acres
KRGW-5		65 acres
KRGW-7	UNIT A	157 acres
	UNIT B	583 acres
KRGW-9	UNIT A	6 acres
KRGW-11	UNIT A	1,678 acres M 1/2 0K
		5
KRGW-13	UNIT A	21% acres when we
	UNIT B	25 acres NUM 54
KRGW-15	UNIT A	6 acres 1,678 acres M M OK 214 acres W M DK 25 acres W M DK 1,376 acres N M DK
KRGW-17	UNIT A	ess acres
		812
KRGW-19	UNIT A	1,497 acres
	UNIT B	7 acres
KRGW-30	UNIT A	160 acres
	UNIT B	6 acres

٥

4

.

JUL 15 1988

-2-

\_\_\_\_\_

q

ъ

### BOOK 6158 PAGE 1100

π

ŋ

All that certain real property situate in the unincorporated area of the County of Kern, State of California:

#### KRGW-1

### UNIT A:

Consisting of Units A1 through A9 described as follows:

#### Unit Al:

Section 12, Township 30 South, Range 24 East, Mount Diablo Meridian, according to the Official Plat thereof, and containing an area of 640 acres, more or less.

#### Unit A2:

Section 13, Township 30 South, Range 24 East, Mount Diablo Meridian, according to the Official Plat thereof.

EXCEPTING the Southwest quarter of the Southwest quarter of said Section, and containing an area, after said exception, of 602 acres, more or less.

#### Unit A3:

The Northeast quarter, the Northeast quarter of the Southeast quarter, and the East half of the Northwest quarter of Section 24, Township 30 South, Range 24 East, Mount Diablo Meridian, according to the Official Plat thereof.

EXCEPTING THEREFROM that portion of said Section 24 described in deed to the State of California, recorded January 23, 1933, Book 458, Page 481, Official Records of said County.

Containing an area, after said exception, of 255 acres, more or less.

#### Unit A4:

Those portions of the South half of Sections 5 and 6, Township 30 South, Range 25 East, Mount Diablo Meridian, according to the Official Plat thereof, lying Southwesterly of the Southwesterly line of State Highway Number 5, as described in deed to the State of California, recorded March 24, 1967, Book 4037, Page 193, Official Records of said Kern County, and containing an area of 370 acres, more or less.

#### Unit A5:

Section 7, Township 30 South, Range 25 East, Mount Diablo Meridian, according to the Official Plat thereof, and containing an area of 653 acres, more or less.

#### Unit A6:

That portion of Section 8, Township 30 South, Range 25 East, Mount Diablo Meridian, according to the Official Plat thereof, lying Southwesterly of the Southwesterly line of State Highway Number 5, as described in deed to the State of California, recorded March 24, 1967, Book 4037, Page 193, Official Records of said Kern County.

#### -3-

\_\_\_\_\_

### JUL 15 1988

Þ

### BOOK 6158 PAGE 1101

n

EXCEPTING THEREFROM that portion described as Cross Valley Canal in the FINAL ORDER OF CONDEMNATION, SUPERIOR COURT OF KERN COUNTY, Case Number 126302; a certified copy thereof was recorded December 1, 1981, Book 5421, Page 1531, Official Records of said County.

Containing an area, after said exception, of 546 acres, more or less.

Unit A7:

That portion of Section 17, Township 30 South, Range 25 East, Mount Diablo Meridian, according to the Official Plat thereof, lying Northwesterly of the Northwesterly property line of the lands of the Kern County Water Agency, a political subdivision of the State of California, described as Cross Valley Ganal in the FINAL ORDER OF CONDEMNATION, SUPERIOR COURT OF KERN COUNTY, Case Number 126302; a certified copy thereof was recorded December 1, 1981, Book 5421, Page 1531, Official Records of said County.

Containing an area of 323 acres, more or less.

#### Unit A8:

Section 18, Township 30 South, Range 25 East, Mount Diablo Meridian, according to the Official Plat thereof, containing and area of 650 acres, more or less.

#### Unit A9:

That portion of Section 19, Township 30 South, Range 25 East, Mount Diablo Meridian, according to the Official Plat thereof, lying Northwesterly of the Northwesterly property line of the lands of Kern County Water Agency, a political subdivision of the State of California, described as Cross Valley Canal in the FINAL ORDER OF CONDEMNATION, SUPERIOR COURT OF KERN COUNTY, Case Number 126302; a certified copy thereof was recorded December 1, 1981, Book 5421, Page 1531, Official Records of said County.

Containing an area of 295 acres, more or less.

Total area contained in said UNIT Al through A9 is 4334 acres, more or less.

#### UNIT B:

Consisting of Units B1 through B9 described as follows:

#### Unit Bl:

That portion of Section 9, Township 30 South, Range 25 East, Mount Diablo Meridian, according to the Official Plat thereof, lying Southwesterly of the Southwesterly property line of State Highway Number 5, as described in deed to the State of Caliornia, recorded March 24, 1967, Book 4037, Page 193, Official Records of said County.

EXCEPTING THEREFROM that portion conveyed to the Kern County Water Agency, a political subdivision of the State of California, described as Cross Valley Canal and Cross Valley Canal Pumping Plant Number 1 in FINAL ORDER OF

#### -4-

Sec. Sec.

JUL 15 1988

Ð

D

### BOOK 6158 PAGE 1102

7

CONDEMNATION, SUPERIOR COURT OF KERN COUNTY, Case Number 126302; a certified copy thereof recorded December 1, 1981, Book 5421, Page 1531, Official Records of said County.

Containing an area, after said exception, of 85 acres, more or less.

Unit B2:

That portion of Section 15, Township 30 South, Range 25 East, Mount Diablo Meridian, according to the Official Plat thereof, lying Southwesterly of the Southwesterly property line of State Highway Number 5, as described in deed to the State of California, recorded March 24, 1967, Book 4037, Page 193, Official Records of said County, containing an area of 154 acres, more or less.

#### Unit B3:

That portion of Section 16, Township 30 South, Range 25 East, Mount Diablo Meridian, according to the Official Plat thereof, lying Southwesterly of the Southwesterly property line of State Highway Number 5, as described in deed to the State of California, recorded March 24, 1967, Book 4037, Page 193, Official Records of said County.

EXCEPTING THEREFROM that portion conveyed to the Kern County Water Agency, a political subdivision of the State of California, described as Cross Valley Canal in FINAL ORDER OF CONDEMNATION, SUPERIOR COURT OF KERN COUNTY, Case Number 126302; a certified copy thereof was recorded December 1, 1981, Book 5421, Page 1531, Official Records of said County.

Containing an area, after said exception, of 591 acres, more or less.

Unit B4:

That portion of Section 17, Township 30 South, Range 25 East, Mount Diablo Meridian, according to the Official Plat thereof, lying Southeasterly of the Southeasterly property line of the lands of Kern County Water Agency, a political subdivision of the State of California, described as Cross Valley Ganal in FINAL ORDER OF CONDEMNATION, SUPERIOR COURT OF KERN COUNTY, Case Number 126302; a certified copy thereof was recorded December 1, 1981, Book 5421, Page 1531, Official Records of said County.

Containing an area, after said exception, of 281 acres, more or less.

#### Unit B5:

That portion of Section 19, Township 30 South, Range 25 East, Mount Diablo Meridian, according to the Official Plat thereof, lying Southeasterly of the Southeasterly property line of the lands of Kern County Water Agency, a political subdivision of the State of California, described as Cross Valley Canal in FINAL ORDER OF CONDEMNATION, SUPERIOR COURT OF KERN COUNTY, Case Number 126302; a certified copy thereof was recorded December 1, 1981, Book 5421, Page 1531, Official Records of said County.

Containing an area, after said exception, of 331 acres, more or less.

-5-

a

BOOK 6158 PAGE 1103

n

Unit B6:

Section 20, Township 30 South, Range 25 East, Mount Diablo Meridian, according to the Official Plat thereof.

EXCEPTING THEREFROM that portion lying Northwesterly of the Southeasterly property line of the lands of the Kern County Water Agency, a political subdivision of the State of California, described as Cross Valley Ganal in FINAL ORDER OF CONDENNATION, SUPERIOR COURT OF KERN COUNTY, Case Number 126302; a certified copy thereof was recorded December 1, 1981, Book 5421, Page 1531, Official Records of said County.

Containing an area, after said exception, of 642 acres, more or less.

Unit B7:

The North half of Section 21, Township 30 South, Range 25 East, Mount Diablo Meridian, according to the Official Plat thereof, containing an area of 320 acres, more or less.

#### Unit B8:

That portion of the Northeast quarter of Section 22, Township 30 South, Range 25 East, Mount Diablo Meridian, according to the Official Plat thereof, lying Southwesterly of the Southwesterly property line of State Highway Number 5, as described in deed to the State of California, recorded March 24, 1967, Book 4037, Page 193, Official Records of said County.

Containing an area of 138 acres, more or less.

#### Unit B9:

That portion of the Northwest quarter of Section 23, Township 30 South, Range 25 East, Mount Diablo Meridian, according to the Official Plat thereof, lying Southwesterly of the Southwesterly property line of State Highway Number 5, as described in deed to the State of California, recorded March 24, 1967, Book 4037, Page 193, Official Records of said County.

EXCEPTING THEREFROM that portion described in deed to West Kern Water District, recorded <u>August 22</u>, 1988, Book <u>LISS</u>, Page <u>1405</u>, Official Records of said County.

Containing an area of 14 acres, more or less.

Total area contained in UNITS B1 through B9 is 2556 acres, more or less.

عمينا والمستعرف

#### UNIT C:

Consisting of Units C1 through C6 described as follows:

Unit Cl:

The Northwest quarter of Section 26, Township 30 South, Range 25 East, Nount Diablo Meridian, according to the Official Plat thereof.

b

#### \* 800K 6158 rACE 1104

بيبيني والمستعدين

n

EXCEPTING the East half of the East half of said Northwest quarter, containing an area, after said exception, of 120 acres, more or less.

#### Unit C2:

Section 27. Township 30 South, Range 25 East, Mount Diablo Meridian, according to the Official Plat thereof, containing an area of 638 acres, more or less.

Unit C3:

The Northeast quarter of Section 28, Township 30 South, Range 25 East, Mount Diablo Meridian, according to the Official Plat thereof, containing an area of 160 acres, more or less.

#### Unit C4:

Section 34, Township 30 South, Range 25 East, Mount Diablo Meridian, according to the Official Plat thereof, containing an area of 639 acres, more or less.

#### Unit C5:

Section 35. Township 30 South, Range 25 East, Mount Diablo Meridian, according to the Official Flat thereof, containing an area of 639 acres, more or less.

#### Unit C6:

That portion of the South half of Section 23, Township 30 South, Range 25 East, Mount Diablo Meridian, according to the Official Plat thereof, lying Southwesterly of the Southwesterly property line of State Highway Number 5, as described in deed to the State of California, recorded March 24, 1967, Book 4037, Page 193, Official Records of said County.

EXCEPTING THEREFROM that portion described in deed to West Kern Water District, recorded <u>August 22</u>, 19<u>66</u>, Book <u>6155</u>, Page <u>1405</u>, Official Records of said County.

Containing an area, after said exception, of 85 acres, more or less.

Total area contained in said UNITS C1 through C6 is 2281 acres, more or less.

-7-

AUG 12 1988

8

b

### BOOK 6158 FACE 1105

8

ŋ

KRGW-3

<u>UNIT A:</u>

Consisting of Units Al through A7 described as follows:

Unit Al:

The South half of Section 3, Township 30 South, Range 25 East, Mount Diablo Meridian, according to the Official Plat thereof.

EXCEPTING THEREFROM that portion lying Southerly of the Northerly property line of the land of the Kern County Water Agency, a political subdivision of the State of California, described as Cross Valley Canal in FINAL ORDER OF CONDEMNATION, SUPERIOR COURT, KERN COUNTY, Case Number 126302; a certified copy thereof was recorded December 1, 1981, Book 5421, Page 1531, Official Records.

Containing an area, after said exception, of 55 acres, more or less.

Unit A2:

Section 4, Township 30 South, Range 25 East, Mount Diablo Meridian, according to the Official Plat thereof.

EXCEPTING THEREFROM Parcel 1 as shown on Amended Parcel Map No. 1450, filed February 6, 1974, in the Office of the County Recorder of Kern County, State of California.

ALSO EXCEPTING THEREFROM the Northwest quarter of said Section 4.

ALSO EXCEPTING THEREFROM that portion lying Southeasterly of the Northwesterly property line of the land of the Kern County Water Agency, a political subdivision of the State of California, described as Cross Valley Canal in FINAL ORDER OF CONDEMNATION, SUPERIOR COURT, KERN COUNTY, Case Number 126302; a certified copy thereof was recorded December 1, 1981, Book 5421, Page 1531, Official Racords.

Containing an area, after said exception, of 252 acres, more or less.

Unit A3:

That portion of the South half of Section 5, Township 30 South, Range 25 East, Nount Diablo Meridian, according to the Official Plat thereof, lying Northeasterly of the Northeasterly property line of the California State Highway Number 5, as described in deed to the State of California, recorded March 24, 1967, Book 4037, Page 193, Official Records.

EXCEPTING THEREFROM the Southeast quarter of the Southeast quarter of said Section 5.

Containing an area, after said exceptions, of 212 acres, more or less.

-8-

e

4

Unit A4:

### BOOK 6158 PAGE 1106

ø

¢

----

An undivided 13/20ths interest in the Southeast quarter of the Notheast quarter of Section 5, Township 30 South, Range 25 East, Mount Diablo Notheridian, according to th Official Plat thereof.

EXCEPTING THEREFROM all oil, gas, and other minerals contained within the property hereinabove described.

Containing an area, after said exception, of 40 acres, more or less.

Unit A5:

That portion of the Southeast quarter of Section 6, Township 30 South, Range 25 East, Mount Diablo Meridian, according to the Official Plat thereof, lying Northeasterly of the Northeasterly property line of the California State Highway Number 5, as described in deed to the State of California, recorded March 24, 1967, Book 4037, Page 193, Official Records.

Containing an area of 2 acres, more or less.

#### Unit A6:

That portion of Section 8, Township 30 South, Range 25 East, Mount Diablo Meridian, according to the Official Plat thereof, lying Northeasterly of the Northeasterly property line of the California State Highway Number 5, as described in deed to the State of California, recorded March 24, 1967, Book 4037, Page 193, Official Records.

Containing an area of 70 acres, more or less.

Unti A7:

That portion of Section 9, Township 30 South, Range 25 East, Mount Diablo Meridian, according to the Official Plat thereof, lying Northeasterly of the Northeasterly property line of the California State Highway Number 5, as described in deed to the State of California, recorded March 24, 1967, Book 4037, Page 193, Official Records.

EXCEPTING THEREFRON those portions lying Southeasterly of the Northwesterly property line of the land of the Kern County Water Agency, a political subdivision of the State of California, described as Cross Valley Canal and Cross Valley Canal Pumping Plant Number 1 in FINAL ORDER OF CONDEMNATION, SUPERIOR COURT, KERN COUNTY, Case Number 126302; a certified copy thereof was recorded December 1, 1981, Book 5421, Page 1531, Official Records.


Containing an area, after said exception, of 75 acres, more or less.

The total area contained within Unit Al through A7, after said exceptions, is 706 acres, more or less.

-9-

JUL 15 1988

.



b

Þ

UNIT\_B:

### BOOK 6158 PAGE 1107

....

۵

n

Consisting of Units B1 through B10, described as follows:

Unit B1:

Section 3, Township 30 South, Range 25 East, Mount Diablo Meridian, according to the Official Plat thereof.

EXCEPTING THEREFROM that portion lying Northerly of the Southerly property line of the land of the Kern County Water Agency, a political subdivision of the State of California, described as the Cross Valley Canal in FINAL ORDER OF CONDEMNATION, SUPERIOR COURT, KERN COUNTY, Case Number 126302; a certified copy thereof was recorded December 1, 1981, Book 5421, Page 1531, Official Records.

Containing an area, after said exception, of 245 acres, more or less.

#### Unit B2:

Section 4, Township 30 South, Range 25 East, Mount Diablo Meridian, according to thh Official Plat thereof.

EXCEPTING THEREFROM that portion lying Northwesterly of the Southeasterly property line of the land of the Kern County Water Agency, a political subdivision of the State of California, described as Cross Valley Canal in FINAL ORDER OF CONDEMNATION, SUPERIOR COURT, KERN COUNTY, Case Number 126302; a certified copy thereof was recorded December 1, 1981, Book 5421, Page 1531, Official Records.

Containing an area, after said exception, of 59 acres, more or less.

Unit B3:

That portion of Section 9, Township 30 South, Range 25 East, Mount Diablo Meridian, according to the Official Plat thereof, lying Northeasterly of the Northeasterly property line of the California State Highway Number 5, as described in deed to the State of California, recorded March 24, 1967, Book 4037, Page 193, Official Records.

EXCEPTING THEREFROM those portions lying Northwesterly of the Southeasterly property line of the land of the Kern County Water Agency, a political subdivision of the State of California, described as the Cross Valley Canal and Cross Valley Canal Pumping Plant Number 1 in FINAL ORDER OF CONDEMNATION, SUPERIOR COURT, KERN COUNTY, Case Number 126302; a certified copy thereof was recorded December 1, 1981, Book 5421, Page 1531, Official Records.

Containing an area, after said exception, of 430 acres, more or less.

-10-



Q

۰

## 300K 6158 PAGE 1108

. Ø

0

Section 10, Township 30 South, Range 25 East, Mount Diablo Meridian, according to the Official Plat thereof.

Containing an area of 638 acres, more or less.

Unit B5:

Unit B4:

Section 11, Township 30 South, Range 25 East, Mount Diablo Meridian, according to the Official Plat thereof.

Containing an area of 638 acres, more or less.

Unit B6:

Section 14, Township 30 South, Range 25 East, Mount Diablo Meridian, according to the Official Plat thereof.

EXCEPTING THEREFROM the North 385 feet of the West 415 feet being more particularly described in deed to Pacific Gas and Electric Company, recorded May 4, 1962, Book 3522, Page 349, Official Records of said Kern County.

Containing an area, after said exception, of 634 acres, more or less.

Unit B7:

That portion of Section 15, Township 30 South, Range 25 East, Mount Diablo Meridian, according to the Official Plat thereof, lying Northeasterly of the Northeasterly property line of the California State Highway Number 5, as described in deed to the State of California, recorded March 24, 1967, Book 4037, Page 193, Official Records.

Containing an area of 451 acres, more or less.

Unit B8:

That portion of Section 16, Township 30 South, Range 25 East, Mount Diablo Meridian, according to the Official Plat thereof, lying Northeasterly of the Northeasterly property line of the California State Highway Number 5, as described in deed to the State of California, recorded March 24, 1967, Book 4037, Page 193, Official Records.

Containing an area of 32 acres, more or less.

Unit B9:

That portion of the Northeast quarter of Section 22, Township 30 South, Range 25 East, Mount Diablo Meridian, according to the Official Plat thereof, lying Northeasterly of the Northeasterly property line of the California State Highway Number 5, as described in deed to the State of California, recorded March 24, 1967, Book 4037, Fage 193, Official Records.

Containing an area of 11 acres, more or less.

JUL 15 1988

....

Ð

2

Unit BlO:

### BOOK 6158 PAGE 1109

B

n

That portion of Section 23, Township 30 South, Range 25 East, Mount Diablo Meridian, according to the Official Plat thereof, lying Northeasterly of the Northeasterly property line of the California State Highway Number 5, as described in deed to the State of California, recorded March 24, 1967, Book 4037, Page 193, Official Records.

EXCEPTING THEREFROM that portion lying Southerly of the Northerly property line of Parcel 2, as described in the deed to the City of Bakersfield, recorded December 30, 1976, Book 4999, Page 436, Official Records.

Containing an area, after said exception, of 282 acres, more or less.

The total area contained within UNITS B1 through B10, after said exceptions, is 3420 acres, more or less.

#### KRGW-5

#### UNIT A:

That portion of the South half of Section 23, Township 30 South, Range 25 East, Mount Diablo Meridian, according to the Official Plat thereof, lying Northeasterly of the Northeasterly line of the California State Highway Number 5, described as Parcel 2, in the deed to the State of California, recorded March 24, 1967, Book 4037, Page 193, Official Records.

EXCEPTING THEREFROM that portion described as Parcel 1 in said deed to the State of California.

ALSO EXCEPTING THEREFROM that portion described in deed to the City of Bakersfield, a Municipal Corporation, recorded December 30, 1976, Book 4999, Page 436, Official Records.

Containing an area, after said exceptions, of 65 acres, more or less.


## KRGW-7

#### UNIT A:

That portion of the West half and the Southeast quarter of Section 25, Township 30 South, Range 25 East, Mount Diablo Meridian, according to the Official Plat thereof, lying Southerly and Southwesterly of the Southwesterly boundary of State Highway Number 5, described in deed to the State of California, recorded March 24, 1967, Book 4037, Page 193, Official Records.

Containing an area of 157 acres, more or less.

-12-



Ð

2

### BOOK 6158 PAGE 1110

a the state

٥

a

That portion of Section 36, Township 30 South, Range 25 East, Mount Diablo Meridian, according to the Official Plat thereof, lying Southwesterly of the Southwesterly boundary of State Highway Number 5, described in deed to the State of California, recorded March 24, 1967, Book 4037, Page 193, Official Records.

EXCEPTING THEREFROM the West half of the Southwest quarter of the Southwest quarter of said Section 36.

Containing an area, after said exception, of 583 acres, more or less.

The total area contained in UNIT A and UNIT B is 740 acres, more or less.

KRGW-9

UNIT B:

UNIT A:

That portion of the Northwest quarter of Section 31, Township 30 South, Range 26 East, Mount Diablo Meridian, according to the Official Plat thereof, lying Southwesterly of the Southwesterly boundary line of the State Highway Number 5, described in deed to the State of California, recorded March 24, 1967, Book 4037, Page 193, Official Records of Kern County.

Containing an area, after said exception, of 6 acres, more or less.

# KRGW-11

Consisting of Units Al through A4, described as follows:

#### Unit Al:

Section 28, Township 30 South, Range 26 East, Mount Diablo Meridian, according to the Official Plat thereof.

EXCEPTING THEREFROM the Northwest quarter, the Northwest quarter of the Southwest quarter, the Northwest quarter of the Northwest quarter of the Southwest quarter, and the Northwest quarter of the Southwest quarter of the Southwest quarter of said Section.

Containing an area, after said exception, of 420 acres, more or less.

Unit A2:

That portion of the North half of Section 31, Township 30 South, Range 26 East, Mount Diablo Meridian, according to the Official Plat thereof, lying Northeasterly of the Northeasterly property line of the State Highway Number 5, described in deed to the State of California, recorded March 14, 1967, Book 4037, Page 193, Official Records.

EXCEPTING THEREFROM the Northeast quarter of the Northwest quarter, of the Northwest quarter, the Northeast quarter of the Northwest quarter, the Northeast quarter of the Southeast quarter of the Northwest quarter, the 13-

Ø

### BOOK 6158 PAGE 1111

12

ty

Northwest quarter of the Northeast quarter, the Northeast quarter of the Northeast quarter and the North half of the South half of the Northeast quarter of said Section.

Containing an area, after said exception, of 134 acres, more or less.

Unit A3:

Section 32, Township 30 South, Range 26 East, Mount Diablo Meridian, according to the Official Plat thereof.

EXCEPTING THEREFROM the North half of the South half of the Northwest quarter, the Southwest quarter of the Northwest quarter of the Northeast quarter, the North half of the Northwest quarter, the Northwest quarter of the Northeast quarter of the Northeast quarter, and the North half of the Northwest quarter of the Northeast quarter of said Section.

Containing an area, after said exception, of 480 acres, more or less.

Unit A4:

Section 33, Township 30 South, Range 26 East, Mount Diablo Meridian, according to the Official Plat thereof.

Containing an area of 641 acres, more or less.

The total area contained in Units Al through A4 is 1675 acres, more or less.

**KRGV-13** 

UNIT A:

That portion of Section 25, Township 30 South, Range 25 East, Mount Diable Meridian, according to the Official Plat thereof, lying Northeasterly of the Northeasterly property line of the State Highway Number 5, described in deed to the State of California, recorded March 24, 1967, Book 4037, Pge 193, Official Records of Kern County.

EXCEPTING THEPEFROM the Northeast quarter, the Northeast quarter of the Southeast quarter, the Northeast quarter of the Northwest quarter of the Southeast quarter, and the Northeast quarter of the Southeast quarter of the Southeast quarter of said Section.

Containing an area, after said exceptions, of 214 acres, more or less.

UNIT B:

That portion of Section 36, Township 30 South, Range 25 East, Mount Diablo Meridian, according to the Official Plat thereof, lying Northeasterly of the Northeasterly property line of the State Highway Number 5, described in deed to the State of California, recorded March 24, 1967, Book 4037, Page 193, Official Records.

-14-

t

2

### BOOK 6158 PAGE 1112

Ø

Containing an area of 25 acres, more or less.

The total area contained in UNIT A and UNIT B, after said exception, is 239 acres, more or less.

KRGW-15

UNIT A:

Consisting of Units Al through A4, described as follows:

Unit Al:

That portion of Section 24, Township 30 South, Range 25 East, Mount Diablo Meridian, according to the Official Plat thereof, lying Southerly of the Southerly property line of the lands of the City of Bakersfield, as described in deed, recorded December 30, 1976, Book 4999, Page 436, Official Records of Kern County.

EXCEPTING THEREFROM that portion of said Section 24 granted to the State of California for freeway purposes by deed, recorded March 24, 1967, Book 4037, Page 193, of said Official Records, more particularly described therein.

ALSO EXCEPTING THEREFRON the Southeast quarter of the Southeast quarter, and the Southeast quarter of the Southwest quarter of the Southeast quarter of said Section.

Containing an area, after said exceptions, of 328 acres, more or less.

Unit A2:

All that portion of Section 17, Township 30 South, Range 26 East, Mount Diablo Meridian, according to the Official Plat thereof, lying Southerly of the Northerly line of the Kern River Canal right of way, as said canal is described in Grant Deed, recorded December 30, 1976, Book 4999, Page 431, Official Records of said Kern County.

Containing an area of 168 acres, more or less.

Unit A3:

All that portion pf Section 19, Township 30 South, Range 26 East, Nount Diablo Meridian, according to the Official Plat thereof, lying Southerly of the Northerly line of the Kern River Canal right of way, as said canal is described in deed, recorded December 30, 1976, Book 4999, Page 431, Official Records.

EXCEPTING THEREFRON the South half of the South half of the South half, and the Northwest quarter of the Southwest quarter of the Southwest quarter of said Section.

Containing an area, after said exception, of 421 acres, more or less.

-15-

C

### Unit A4:

### BOOK 6158 FACE 1113

RAP Frank prof

ß

0

All that portion of Section 20, Township 30 South, Range 26 East, Mount Diablo Meridian, according to the Official Flat thereof, lying Southerly of the Northerly line of the Kern River Canal right of way as said canal is described in deed, recorded December 30, 1976, Book 4999, Page 431, Official Records.

EXCEPTING THEREFROM the South half of the Southeast quarter, the Southeast quarter of the Northwest quarter of the Southeast quarter, the South half of the Northeast quarter of the Southeast quarter, the South half of the South half of the Southwest quarter, the North half of the Southeast quarter of the Southwest quarter, and the Northeast quarter of the Southwest quarter of the Southwest quarter of said Section.

Containing an area, after said exception, of 460 acres, more or less.

The total area contained in UNITS Al through A4 is 1377 acres, more or less.

### KRGW-17

#### UNIT A:

Consisting of Units Al through A3 described as follows:

Unit Al:

All of Section 13, Township 30 South, Range 25 East, Mount Diablo Meridian, according to the Official Plat thereof.

EXCEPTING THEREFROM the South half of the Southeast quarter of said Section 13.

ALSO EXCEPTING THEREFROM the South 1000 feet of the West 1000 feet of the Southwest quarter of the Northwest quarter of said Section 13, containing an area, after said exceptions, of 540 acres, more or less.

#### Unit A2:

The Northwest quarter of the Northwest quarter and the West half of the West half of the Northeast quarter of the Northwest quarter of Section 24, Township 30 South, Range 25 East, Mount Diablo Meridian, according to the Official Plat thereof, containing an area of 50 acres, more or less.

#### Unit A3:

The North half of Section 18, Township 30 South, Range 26 East, Mount Diablo Meridian, according to the Official Plat thereof.

EXCEPTING THEREFROM the Easterly 1700 feet of the South half of the South half of the Northwest quarter, the South half of the South half of the

-16-

AUG 12 1988 .

D

h

### BOOK 6158 PAGE 1114

ŋ

northeast quarter, the Easterly 900 feet of the Northeast quarter of the Northeast quarter, and the Easterly 900 feet of the North half of the Southeast quarter of the Northeast quarter of said Section 18, containing an area, after said exception, of 222 acres, more or less.

The total area contained in said UNITS Al through A3 is 812 acres, more or less.

KRGV-19

UNIT A:

Consisting of Units Al through A3 described as follows:

Unit Al:

The South half of Section 1, Township 30 South, Range 25 East, Mount Diablo Meridian, according to the Official Plat thereof.

EXCEPTING THEREFROM that portion lying Northerly of the Southerly property line of the land conveyed to the Kern County Water Agency, a political subdivision of the State of California, described as Cross Valley Canal in FINAL ORDER OF CONDEMNATION, SUPERIOR COURT OF KERN COUNTY, Case Number 126302; a certified copy thereof was recorded December 1, 1981, Book 5421, Page 1531, Official Records of said County.

Containing an area, after said exception, of 299 acres, more or less.

Unit A2:

All of Section 12, Township 30 South, Range 25 East, Mount Diablo Meridian, according to the Official Plat thereof.

EXCEPTING THEREFROM the South half of the Southwest quarter of said Section, containing an area, after said exception, of 561 acres, more or less.

#### Unit A3:

That portion of Section 7, Township 30 East, Range 26 East, Mount Diablo Meridian, according to the Official Plat thereof, lying Southwesterly of the Southwesterly property line of the Southern Pacific Railroad Asphalto Branch, as granted to Southern Pacific Railroad Company, a corporation, by deed, recorded October 21, 1893, Book 47, Page 356 of Deeds, Records of said County.

Containing an area, after said exception, of 637 acres, more or less.

UNIT B:

That portion of the South half of Section 1, Township 30 South, Range 25 East, Mount Diablo Meridian, according to the Official Plat thereof, lying

-17-

RAB town it

AUG 12 1988

C2

### BOOK 6158 PAGE 1115

a

northerly of the Northerly property line of the lands conveyed to the Kern County Water Agency, a political subdivision of the State of California, described as Cross Valley Canal in FINAL ORDER OF CONDEMNATION, SUPERIOR COURT OF KERN COUNTY, Case Number 126302; a certified copy thereof was recorded December 1, 1981, Book 5421, Page 1531, Official Records of said County.

Containing an area, after said exception, of 7 acres, more or less.

Total area contained within UNIT A and UNIT B is 1504 acres, more or less.

KRGW-30

UNIT A:

That portion of the South half of Section 6, Township 30 South, Range 26 East, Mount Diablo Meridian, according to the Official Plat thereof, lying Southwesterly of the Southwesterly property line of the Southern Pacific Railroad Asphalto Branch, as granted to the Southern Pacific Railroad Company, a corporation, by deed, recorded October 21, 1893, Book 47, Fage 356 of Deeds.

EXCEPTING THEREFROM that portion lying Northerly of the Southerly property line of the lands conveyed to the Kern County Water Agency, a political subdivision of the State of California, described as Cross Valley Canal in FINAL ORDER OF CONDEMNATION, SUPERIOR COURT OF KERN COUTY, Case Number 126302; a certified copy thereof was recorded December 1, 1981, Book 5421, Page 1531, Official Records.

Containing an area, after said exception, of 160 acres, more or less.

#### UNIT B:

That portion of the South half of Section 6, Township 30 South, Range 26 East, Mount Diablo Meridian, according to the Official Plat thereof, lying Southwesterly of the Southwesterly property line of the Southern Pacific Railroad Asphalto Branch, as granted to the Southern Pacific Railroad Company, a corporation, by deed, recorded October 21, 1893, Book 47, Page 356 of Deeds.

EXCEPTION THEREFROM that portion lying Southerly of the Northerly property line of the lands conveyed to the Kern County Water Agency, a political subdivision of the State of California, described as Cross Valley Canal in FINAL ORDER OF CONDEMNATION, SUPERIOR COURT OF KERN COUNTY, Case Number 126302; a certified copy thereof was recorded December 1, 1981, Book 5421, Page 1531, Official Records.

Containing an area, after said exception, of 6 acrea, more or less.

The total area contained within UNIT A and UNIT B is 166 acres,

more or less.

Bearings and distances used in the above deacription are based on the California Coordinate System, Zone V, 1927.

-18-



and the state

AUG 121988

Ð

### 800K 6158 PACE 1116

. . .

1.00

EXCEPTING AND RESERVING to Grantor, its successors and assigns, forever, provided, however, that:

a. While reserving the rights set forth below, Grantor recognizes that: (i) the property conveyed is to be used for extraction and recharge of potable water and to restore portions of the real property to its natural state; and (ii) that Grantee will be installing ponds, canals, and other similar facilities on the property conveyed, and, accordingly, Grantor shall not unduly interfere with the anticipated operations of Grantee.

b. Grantor, or its successors and assigns, upon being provided proof thereof, shall compensate Grantee, or its successors and assigns, for any and all actual damage to structures upon said real property and for any increased operating costs incurred by Grantee, its successors and assigns, as the result of such damage which is caused by the exercise of the rights excepted and reserved herein;

c. Grantor, its successors and assigns, shall exercise the rights herein reserved in a manner which will protect its facilities from damage by Grantee's water spreading operations on said real property:

by Grantee's water spreading operations on said real property; d. Grantor, its successors and assigns, shall conduct all operations under this reservation in accordance with either (i) then applicable Federal, State, and/or local regulations, or (ii) current applicable Federal, State, and/or local regulations, whichever shall be more stringent, at the time of such operations; and e. Grantee shall have the right, at any and all reasonable times, to inspect Grantor's operations or work in progress.

- 1. All oil, gas, and other hydrocarbons, and all other minerals of whatever kind or character (all herein collectively called "minerals") now known to exist or hereafter discovered (it being intended that the word "minerals" as used herein shall be defined in the broadest sense of the word and shall include, but not be limited to, oil, gas, other hydrocarbons, and all other mineral substances and products, both metallic and nonmetallic, solid, liquid, or gaseous) which are upon, in, under, or may be produced from said real property; all salt water (water containing over 10,000 p.p.m. T.D.S.) which is in, under, or may be produced from said real property.
- 2. The exclusive right, by whatever methods now or hereafter known, as Grantor, or its successors or assigns, may deem advisable, at all times and without charge, to prospect for, investigate for, explore for, drill for, produce, mine, extract, remove, and reduce to possession and ownership, all such minerals and salt water (water containing over 10,000 p.p.m. T.D.S) (excluding, however, sand and gravel) which are upon, in, under, or may be produced from said real property, the exclusive right to drill into and through said real property to explore for and thereafter produce and extract minerals which may be produced from adjacent real property; the right to lay, construct, erect, and place upon and in said real property and use, maintain, and operate thereon and thereafter remove all buildings, tanks, pressure plants, and other machinery, fixtures, and equipment, pipelines, telephone lines, electric power lines, roads, powerhouses, or other structures and facilities as Grantor, or its successors and assigns, may deem advisable for the exercise and enjoyment of the rights herein excepted and reserved. In

-19-

JUL 15 1988

First American Title

r.

٥

0

BOOK 6158 PAGE 1117

0

exercising its rights hereunder, Grantor shall take all reasonable precautions to avoid contamination of, or damage to, any fresh water aquifer;

- The exclusive right at all times and without charge to treat, process, (but not refine) store upon, and remove from said real property such minerals and salt water;
- 4. The exclusive right, at all times and without charge, to produce and extract such minerals by repressuring the subsurface sands and strata with fluids or gases or by such other method or methods as Grantor, or its successors or assigns, may deem advisable, and to inject and store and thereafter remove such fluids and gases, whether or not indigenous to said real property;
- 5. The exclusive right, at all times and without charge, to utilize for the benefit of Grantor and third parties the surface of said real property for the construction, maintenance, operation, use, repair, replacement, or removal of oil, gas, and water pipelines, telephone, telegraph, and power lines, and other structures over and across said real property, the aforementioned pipelines, telephone, telegraph and power lines being necessary, incidental to, or convenient in exploring for, producing and extracting the minerals underlying the lands in the vicinity of said real property. In acting under this reservation, Grantor shall utilize its best efforts to provide maps of existing pipelines and roads and shall advise Grantee of the location of any new pipelines or roads known to it;
- 6. The right, at all times and without charge, to investigate for, explore for, drill for, produce, remove, and reduce to possession and ownership, up to 50,000 barrels per day of fresh water (containing less than 10,000 p.p.m. T.D.S.) from aquifers underlying said real property deemed necessary by Grantor, or its successors or assigns, to use in prospecting, exploring, drilling, mining, producing, extracting and removing (including, but not limited to, use in unit operations, water flooding, thermal extraction of minerals, or other secondary recovery methods now or hereafter known), or other operations in connection with the full enjoyment and exercise of the rights herein excepted and reserved, provided, however, that all such water may be used only upon the land aubject to this reservation;
- 7. The right, at all times and without charge, to exercise all rights herein excepted and reserved and any and all rights upon said real property as Grantor, its successors or assigns, deem necessary, incidental to, or convenient, whether alone or jointly with adjacent lands to the extent it is reasonable to do so, in exploring for, producing, and extracting the minerals and salt water herein excepted and reserved; and
- 8. The right, at all times and without charge, of access to said minarals, fresh water, and salt water, and of ingress and egress to and from, over and across said real property for all purposes deemed necessary by Grantor, its successors and assigns, in the exercise of the rights excepted and reserved herein.

-20-

JUL 15 1988

Q

0

-----

## BOOK 6158 PAGE 1118

٥

n

;

9. Grantor in exercising its reserved rights hereunder and grantee in the exercising of its fee interest in the subject property shall each notify the other as early as possible, but not later than 15 working days, prior to the commencement of any such exercise of its rights in the property, of the location and nature of such exercise, and, where appropriate, provide copies of plans and specifications for such work.

-21-

1.1.2 July

JUL 15 1988

۵

Together with all of the G ubsurface, or of any other k vay incident to the real prop	and, including all appur	tenant water and w	water rights, and a	l water and water rights i	in any
ights and easements pertai	ining to said real prope	rty.			
In Witness Whereop, said	d corporation has cause	d its corporate nan	ne to be hereunto s	ibscribed and its corporat	te seal
be affixed hereto, this	Lott.	.day of	Mily	<u>19 21</u> .	
			<i>'</i> / '		
INECO WEST	TENN	CO WEST, IN	IC.		
S GRYORA M		n7 clining	line	SEMOR VICE PRESIDENT PTE	aidaat
SEAL	By	il a su	12	1	
1.10. 4	By	lumer.	roome	ASSISTANT SECRETARY Sec	retary
RAWAR	,				
1968		[COR	PORATE SEAL)		
TATE OF CALIFORNIA		88.			
OUNTY OF <u>Kern</u>					
n July	28 1680				
1	•			idersigned, a Notary Pul	DIIC IN
nd for said State, personal	lly appeared	Melvin	ans		
<u>.</u>		, persons	illy known to me o	r proved to me on the b	asis of
atisfactory evidence to be				QQ	
Sr. Vice	President, and	W/a	yne c.	DIDDM	— ·
ersonally known to m	e or proved to me	on the basis	of satisfactory	evidence to be the p	person
who executed the within in	strument as the	Assist	ent Secre	tacy	
secretary of the Corporation xecuted the within instrum	on that executed the w ment nursuant to its by	daws or a resolutio	and acknowledge	a to me that such corpo lirectors.	11000
				OFFICIAL SEAL	•‡
VITNESS my hand and offic	cial seal.			DANA A. KERBY	Ŧ
6	0111	[Seal]		Notary Public-California Principal Office In	Ŧ
lignature <del>Vana</del>	a Kesty			Kern County Comm. Exp. Aug. 2, 1989	Ŧ
			NE CODE SECT	(ON 97981)	~
	PICATE OF ACCEPTA				
This Is To Certify, That the S ceepts for public purposes the	State of California, grante	e herein, acting by a therein described in	nd through the Depa the within deed and	rtment of Water Resources, consents to the recordation i	, hereby thereof
		let	Aucus		88
N WITNESS WHEREOF. I have	hereunto set my hand this	<u>,</u>	day of	, 19	
	nt nest al General Scivicus	·	· -··	Director of Water Resource	
A					
1		By	any da	indy	
	1 1///	Dire	ctor, Water R		
	ha. Mith			Attorney in Fact	t
By	buffter				
	Buffers and Design Services	Page 22			
JUL 15 1958	Buff den N Eders and Design Berkan - 127-A	Page 22			

ŋ

## **First American Title**

## 9. Exception 12 0196049557

DISTRICT

JASCN. James Maples Assessor Recorder 3 Kern County Official Records Pages 4-17/1996 14 22 83 **RECORDING REQUESTED BY** DOCUMENT #:0196049557 KERN COMMUNITY COLLEGE AND WHEN RECORDED MAIL TO-3 23 Fees Taxes Kern Community College District Other c/o Bowie, Ameson et al. 13 00 TOTAL PAID Attn: William J. Kadi Stat Types 1 4920 Campus Drive Newport Beach, CA 92660 THIS SPACE FOR RECORDER'S USE ONLY

## NOTICE OF ASSESSMENT

Kern Community College District Assessment District

Pursuant to the requirements of Section 3114 of the Streets and Highways Code, the undersigned Clerk of the Board of Trustees of the Kern Community College District, County of Kern, State of California, hereby gives notice that a diagram and assessment were recorded in the office of the County Recorder of the County of Kern and the Kern County Auditor's Office as provided for in Section 3114 of the Streets and Highways Code, relating to the tollowing described real property-

The real property located within the Kern Community College District and subject to this Notice of Assessment is described: (1) by reference to that proposed Boundary Map recorded with the Kern County Recorder's Office on March 8, 1996, as Instrument No. 1996-030644, and (2) by reference to that Assessment Diagram filed with the Kern County Auditor's Office and recorded with the Kern County Recorder's Office in Book 12 of Maps of Assessment and Community Facilities at Pages 173-178, inclusive, on April 5, 1996.

Notice is further given that upon the recording of this Notice of Assessment in the office of the Kern County Recorder, the several assessments assessed on the lots, pieces, and parcels shown in the filed Assessment Diagram shall become a lien upon the lots or portions of lots assessed, respectively

BARWAGREA/c=27091 10016 11

-1-

z

Reference is hereby made to that Assessment Diagram and Assessment Rule recorded in the office of the County Auditor for the County of Kern, State of California.

DATED 4/11, 1996

Clerk of the Board of Trustees of the Kern Community College District

RAKW&G/REA/c=27994 10016 | 1

-2-

STATE OF CALIFORNIA ) ) ss. COUNTY OF KERN )

On  $\frac{4/11/96}{PUBLIC}$  before me,  $\underline{C4NTHACMUNOZ}$ , <u>NOTARY PUBLIC</u> (here insert name and title of the officer), personally appeared <u>DENNIS T MILSON</u>, personally known to me (or proved to me on the basis of satisfactory evidence) to be the person(a) whose name(a) is/aan subscribed to the within instrument and acknowledged to me that a satisfactory evidence) to be the person(a) whose name(a) is/aan subscribed to the within instrument and acknowledged to me that a satisfactory evidence) on the instrument the person(a), or the entity upon behalf of which the person(a) acted, executed the instrument.

WITNESS my hand and official seal.

Cynthia C. muñoz (SEAL) Signature



BAKW&G/REA/cc/27994 19946 11

-3-

3

# 10. Exception\_13\_0196101605

A decision of the control of the		•		
RECORDING REQUESTED BY         AGO TITLE CORANY.       ORDER (*45/(C2 / n/n))         WHEN RECORDED MAIL TO:       DOCUMENT #:0196101605         DEPARTMENT OF WATER RESOURCES       Division of Land and Right of Way         Red Batels Branch       Fees         1416 9th Street, Room 431       State of California 95514         DIRECTOR'S DEED       Project         Red Notes and Right of Way       Red Notes and Right of Way         Red Notes and Right of Way       Red Notes and Right of Way         Red Notes and Right of Way       Fees         Bacramento, California 95514       Total Pail         DIRECTOR'S DEED       Project				•
RECORDING REQUESTED BY RECORDING REQUESTED BY AGO_TITLE COMPANYORDER (-45/C(-2_f)//) WHEN RECORDED MAIL TO: DEPARTMENT OF WATER RESOURCES Division of Land and Right of Way Read Bates Banch 1416 9th Street, Room 431 Sacramento, California 95914 DIRECTOR'S DEED Fees Total Pailo Frees Total Pailo Total Pailo Frees Total Pailo Frees Total Pailo Frees Total Pailo Total Pailo Total Pailo Total Pailo Total Pailo Total Pailo Total Pailo Total Pailo Total Pail		James Maples-Assessor-Recorder	SABRINA	
AGO TITLE COMPANY.       ORDER (243(C2 / 01/h))         WHEN RECORDED MAIL TO:       DEPARTMENT OF WATER RESOURCES         Division of Land and Right of Way       Real Busisto Branch         1416 9th Skneet, Room 431       Sacrametic, California 95814         DIRECTOR'S DEED       Frees         DIRECTOR'S DEED       Project         Recel No. KMD-2-AR, KMB-4-B, KMB-5-A, KROW-34-C         H=9M-210, 211, 212, 213, and H=9A-243	· · ·	Kern County Official Records	-	
DEPARTMENT OF WATER RESOURCES Division of Land and Right of Way Real Estate Branch 1416 9th Seveet, Room 431 Secremento, California 95814       Fees Taxes Other         Stat Types I       TOTAL PAID         BRECTOR'S DEED       Project KERN WATER BANK TRYS OLDER'S USE         DIRECTOR'S DEED       Project KERN WATER BANK TRYS OLDER'S USE         Project KERN WATER BANK TRYS OLDER'S USE       Project KERN WATER BANK TRYS OLDER'S USE         Director's DEED       Project KERN WATER BANK TRYS OLDER'S USE         The STATE OF CALIFORNIA, setting by and through its Director of Water Resources, grants to       KERN COUNTY WATER AGENCY.         all that real property in the County of Kern       Agency         state of California, described as:       State of California, described as:	RECORDING REQUESTED BY CAGO TITLE COMPANY. ORDER 645(62 MM)	DOCUMENT #:0196101605	8 00 00	
Division of Land and Right of Way Real Estate Branch       Fees Iskets       Iskets         1416 9th Street, Room 431 Secramento, California 95814       Other         Stat Types I       TOTAL PAID         BIRECTOR'S DEED       Project       KERN WATER BANK       TRYCT QQO-B         Parcel No. KWD-2-AR, KWB-4-B, KWD-5-A, KRGW-29-A, KRGW-35-B, and KRGW-34-C H-9M-210, 211, 212, 213, and H-9A-243       H-9M-210, 211, 212, 213, and H-9A-243         The STATE OF CALIFORNIA, acting by and through its Director of Water Resources, grants to KERN_COUNTY_WATER_AGENCY	WHEN RECORDED MAIL TO:			
Real Estate Branch 1416 5th Street, Room 431 Sacramento, California 95814       Takes 0ther Stat Types I       Takes 0ther         BPACE ABOVE THIS LINE FOR RECORDER'S USE				
Sacramento, California 93814       Stat Types I       TOTAL PAID         STAT Types I       TOTAL PAID         BRACE ABOVE THIS LINE FOR RECORDER'S USE       —         DIRECTOR'S DEED       Project KERN WATER BANK TRYSTOD#         Parcel No. KWB-2-AR, KWB-4-B, KWB-5-A, KRGW-35-B, and KRGW-34-C       —         H-9M-210, 211, 212, 213, and II-9A-243       —         The STATE OF CALIFORNIA, acting by and through its Director of Water Resources, grants to	Real Estate Branch	laxes		
SPACE ABOVE THIS LINE FOR RECORDER'S USE  DIRECTOR'S DEED  Project <u>KERN WATER BANK 77845 (D)-B</u> Parcel No. <u>KWD-2-AR</u> , <u>KWB-4-B</u> , <u>KWB-5-A</u> , <u>KRGW-29-A</u> , <u>KRGW-35-B</u> , and <u>KRGW-34-C</u> H-9M-210, 211, 212, 213, and H-9A-243  The STATE OF CALIFORNIA, acting by and through its Director of Water Resources, grants to <u>KERN COUNTY WATER AGENCY. a public agency</u> all that real property in the County of <u>Kazn</u> State of California, described as:				
DIRECTOR'S DEED       Project KERN WATER BANK TRYS OD-B         Parcel No. KWD-2-AR, KWB-4-B, KWB-5-A, KRGW-35-B, and KRGW-34-C       KRGW-29-A, KRGW-35-B, and KRGW-34-C         H-9M-210, 211, 212, 213, and H-9A-243       H-9M-210, 211, 212, 213, and H-9A-243         The STATE OF CALIFORNIA, acting by and through its Director of Water Resources, grants to       H         KERN_COUNTY_WATER_AGENCY	Sacramento, California 95814	Stat Types I TOTAL PAID	)	
Parcel No. <u>KWD-2-AR, KWB-4-B, KWB-5-A, KRGW-34-C</u> KRGW-29-A, KRGW-35-B, and KRGW-34-C H-9M-210, 211, 212, 213, and H-9A-243 The STATE OF CALIFORNIA, acting by and through its Director of Water Resources, grants to <u>KERN COUNTY WATER AGENCY. a public agency</u> all that real property in the County of <u>Karn</u> , State of California, described as:		SPACE ABOVE THIS LINE FOR REC	DRDER'S USE	
KRGW-29-A, KRGW-35-B, and KRGW-34-C         H-9M-210, 211, 212, 213, and H-9A-243         The STATE OF CALIFORNIA, acting by and through its Director of Water Resources, grants to         KERN_COUNTY_WATER_AGENCY         all that real property in the County of	DIRECTOR'S DEED	Project KERN WATER BANK 7R	<u>45 010-B</u>	
KRGW-29-A, KRGW-35-B, and KRGW-34-C         H-9M-210, 211, 212, 213, and H-9A-243         The STATE OF CALIFORNIA, acting by and through its Director of Water Resources, grants to         KERN_COUNTY_WATER_AGENCY         all that real property in the County of		Demai No KWI-2-30 KWI-4-0 KWI	7-5-7	
H-9M-210, 211, 212, 213, and H-9A-243 The STATE OF CALIFORNIA, acting by and through its Director of Water Resources, grants to KERN_COUNTY_WATER_AGENCYa_public_agency				
The STATE OF CALIFORNIA, acting by and through its Director of Water Resources, grants to          KERN_COUNTY_WATER_AGENCYa_public_agency         all that real property in the County of				
State of California, described as:				
State of California, described as:	•••••	II-9M-210, 211, 212, 213, and II- Director of Water Resources, grants to		•
	•••••	II-9M-210, 211, 212, 213, and II- Director of Water Resources, grants to		,
(This conveyance affects the following Kern County Tax Assessor's Parcels;)	KERN_COUNTY_WATER_AGENCY. a_public_agency	II-9M-210, 211, 212, 213, and II- Director of Water Resources, grants to		,
	KERN_COUNTY_WATER_AGENCYa_public_agency	II-9M-210, 211, 212, 213, and II- Director of Water Resources, grants to		•
	KERN_COUNTY_WATER_AGENCYa_public_agency all that real property in the County ofKern State of California, described as:	H-9M-210, 211, 212, 213, and H		,
	KERN_COUNTY_WATER_AGENCYa_public_agency all that real property in the County ofKern State of California, described as:	H-9M-210, 211, 212, 213, and H		,
	KERN_COUNTY_WATER_AGENCYa_public_agency all that real property in the County ofKern State of California, described as:	H-9M-210, 211, 212, 213, and H		•
	KERN_COUNTY_WATER_AGENCYa_public_agency all that real property in the County ofKern State of California, described as:	H-9M-210, 211, 212, 213, and H		•
	KERN_COUNTY_WATER_AGENCYa_public_agency all that real property in the County ofKern State of California, described as:	H-9M-210, 211, 212, 213, and H		,
	KERN_COUNTY_WATER_AGENCYa_public_agency all that real property in the County ofKern State of California, described as:	H-9M-210, 211, 212, 213, and H		
	KERN_COUNTY_WATER_AGENCYa_public_agency	H-9M-210, 211, 212, 213, and H		

DWR 618-CP (Rev. 1/92) NOV 2 1 1995 Page 1

•

**First American Title** 

a

n

Assessor's Parcel Numbers

159-010-02	160-090-01
159-180-03	160-090-02
159-180-04	160-090-03
160-010-12	160-100-04
160-010-13	160-100-05
160-010-14	160-100-07
160-010-17	160-100-08
160-010-24	160-100-09
160-010-26	160-100-10
160-010-38	160-110-10
160-010-40	160-110-13
160-010-41	160-120-05
160-010-43	160-120-12
160-020-04	160-120-16
160-020-06	160-120-17
160-020-08	140-120-18
160-030-10	160-120-20
160-030-12	160-120-22
160-030-14	160-120-25
160-040-01	160-120-39
160-040-02	160-120-40
160-040-03	160-130-03
160-050-01	160-130-07
160-050-04	160-140-03
160-060-01	160-140-04
160-060-02	160-140-15
160-060-03	160-140-18
160-060-04	160-170-03
160-060-05 160-060-07	160-170-04
160-060-09	160-180-01
160-060-15	160-180-02
160-060-17	160-180-04
160-060-18	161-030-08
160-060-19	161-030-23
160-060-20	161-030-24
160-060-21	161-030-42
160-070-02	161-040-02
160-070-03	161-040-09
160-070-04	161-040-10
160-070-06	161-040-11
160-070-10	161-040-13
160-070-11	161-040-20
160-070-14	161-040-26
160-070-19	161-090-01
160-070-20	161-090-07
160-070-22	161-090-10
160-070-28	161-190-13
160-080-01	161-100-25
160-080-02	161-160-02
160-080-03	161-180-04
160-080-04	161-180-12
•••-vov-vq	161-190-05

.

٠

NOV 2 1 1995

-2-

n

Assessor's Parcel Numbers - Continued

.

1

.

~

161-190-07 161-190-09 161-190-10 161-190-11 408-120-06 408+120-07 104-240-44

.NOV 2 1 1995

-3-

**First American Title** 

b

KWB-2-AR

All that certain real property situate in the unincorporated area of the County of Kern, State of California, described in Deeds to the STATE OF CALIFORNIA, recorded August 31, 1988, Book 6158, Pages 1098 through 1119; recorded March 22, 1990, Book 6360, Pages 1923 through 1925; March 7, 1990, in Book 6354, Pages 998 through 1000; and March 7, 1990, Book 6354, Pages 989 through 991, all of Official Records in the Office of the County Recorder of eaid Kern County, being more or less described herein as follows:

PARCEL 1: (KRGW-1 UNIT A Unit A1) (APN 159-010-02)

Section 12, Township 30 South, Range 24 East, Mount Diablo Meridian, in the unincorporated area of the County of Kern, State of California, according to the Official Plat thereof, and containing an area of 640 acres, more or less.

EXCEPT all oil, gas and other hydrocarbons, and all other minerals of whatever kind or character (all herein collectively called "minerals") now known to exist or hereafter discovered (it being intended that the word "minerals" as used herein ehall be defined in the broadest sense of the word and shall include, but not be limited to, oil, gas, other hydrocarbone, and all other mineral substances and producte, both metallic and nonmetallic, solid, liquid, or gaseous), which are upon, in, under, or may be produced from said real property all salt water (water containing over 10,000 P.P.M. T.D.S.) which is in, under, or may be produced from said real property; together with the specific rights enumerated and made a part of therein, all as reserved by Tenneco West, Inc., a Delaware Corporation, in Deed recorded August 31, 1988, Book 6158 Page 1098, Official Records.

PARCEL 2: (KRWG-1 UNIT A Unit A2) (APN 159-180-03)

Section 13, Township 30 South, Range 24 East, Mount Diablo Meridian, in the unincorporated area of the County of Kern, State of California, according to the Official Plat theraof.

EXCEPTING the Southwest quarter of the Southwest quarter of said Section, and containing an area, after said exception, of 602 acres, more or less.

ALSO EXCEPT all oil, gas and other hydrocarbons and all other minerals of whatever kind or character (all herein collectively called "minerals") now known to exist or hereafter discovered (it being intended that the word "minerals" as used herein shall be defined in the broadest sense of the word and shall include, but not be limited to, oil, gas, other hydrocarbons and all other mineral substances and products, both metallic and nonmetallic, solid, liquid, or gassous), which are upon, in, under, or may be produced from said real property all salt water (water containing over 10,000 P.P.M. T.D.S.) which is in, under, or may be produced from said real property; together with the specific rights enumerated and made a part of therein, all as reserved by Tenneco West, Inc., a Delaware Corporation, in Deed recorded August 31, 1988, Book 5158, Page 1098, Official Records.

NOV 2 1 1995

-4-

t

п

PARCEL 3: (KRGW-1 UNIT A Unit A3) (APN 159-180-04)

The Northeast quarter, the Northeast quarter of the Southeast quarter, and the East half of the Northwest quarter of Section 24, Township 30 South, Range 24 East, Mount Diablo Meridian, in the unincorporated area of the County of Kern, State of California, according to the Official Plat thereof.

.

EXCEPTING THEREFROM that portion of said Section 24 described in deed to the State of California, recorded January 23, 1933, Book 455, Page 481, Official Records of said County, described as follows:

BEGINNING at the Northwest corner of the Southeast quarter of the Northwest quarter of said Section 24, and thence South 51° 52' East a distance of 2130 feet, more or less, to a point on the South line of the North half of said Section 24; thence West along said South line a distance of 1572.8 feet to the Southwest corner of said Southeast quarter of the Northwest quarter of said Section 24; and thence North along the West line of said Southeast quarter of the Northwest quarter of said Section 24 to the Point of Beginning.

Containing an area, after said exception, of 255 acres, more or less.

ALSO EXCEPT all oil, gas and other hydrocarbons, and all other minerals of whataver kind or character (all herein collectively called "minerals") now known to exist or hereafter discovered (it being intended that the word "minerals" as used herein shall be defined in the broadest sense of the word and shall include, but not be limited to, oil, gas, other hydrocarbons and all other mineral substances and products, both metallic and nonmetallic, solid, liquid, or gaseous), which are upon, in, under, or may be produced from said real property all salt water (water containing over 10,000 P.P.M. T.D.S.) which is in, under, or may be produced from said real property; together with the specific rights enumerated and made a part of therein, all as reserved by Tenneco West, Inc., a Delaware Corporation, in Deed recorded August 31, 1988, Book 6158, Page 1098, Official Records.

PARCEL 4: (KRGW-1 UNIT A Unit A8) (APN 160-090-01, 160-090-02)

Section 18, Township 30 South, Range 25 East, Mount Diablo Meridian, in the unincorporated area of the County of Kern, State of California, according to the Official Plat thereof, containing and area of 650 acres, more or less.

EXCEPT all oil, gas and other hydrocarbons, and all other minerals of whatever kind or character (all herein collectively called "minerals") now known to exist or hereafter discovered (it being intended that the word "minerals" as used herein shall be defined in the broadest sense of the word and shall include, but not be limited to, oil, gas, other hydrocarbons and all other mineral substances and products, both metallic and nonmetallic, solid, liquid, or gaseous), which are upon, in, under, or may be produced from said real property all salt water (water containing over 10,000 P.P.K. T.D.S.) which is in, under, or may be produced from said real property; together with the specific rights enumerated and made a part of therein, all as reserved by Tenneco West, Inc., a Delaware Corporation, in Deed recorded August 31, 1988, Book 6158, Page 1098, Official Records.

NOV 2 1 1995

-5-

Ċ1

п

PARCEL 5: (KRGW 1 UNIT A Unit A9 and UNIT B Unit B5) (APN 160-100-08, 160-100-07, 160-100-02)

Section 19, Township 30 South, Range 25 East, Mount Diablo Meridian, in the unincorporated area of the County of Kern, State of California, according to the Official Plat thereof.

.

EXCEPT that portion conveyed to the Kern County Water Agency, a political subdivision of the State of California, for the Cross Valley Canal by FINAL ORDER OF CONDEMNATION, SUPERIOR COURT OF KERN COUNTY, Case Number 126302; a certified copy thereof was recorded December 1, 1981, Book 5421, Page 1531, Official Records of said County.

Containing an area of 626 acres, more or less.

ALSO EXCEPT from the East half of the Southeast quarter of the Southwest quarter of the Southwest quarter, the Southwest quarter of the Southeast quarter of the Southwest guarter of the Southwest guarter, and the West half of the Southeast guarter of the Southwest guarter of said Section, ell of the oil, gas, and other minerals of whatsoever kind or character whether now known to exist or hereafter discovered (it being intended that the word "minerals" as used in this MINERAL GRANT DEED shall be defined in the broadest send of the word and shall include, but not be limited to, all hydrocarbons and all other minerals substances and products, both metallic and nonmetallic, solid, liquid, or gaseous), which are upon, in, under, or may be produced from the surface thereof down to a depth of 12,000 feet below the surface of said land, including all rights of reverter; all salt water which is in, under, or may be produced from said lands, the exclusive right, by whatsoever methods now or hereafter known, as grantee deems advisable, to prospect for, investigate, explore for, drill for, produce, mine, extract, remove, and reduce to grantee's exclusive possession and ownership, all oil, gas, salt water, and all other minerals which are upon, in, under, or may be produced from said lands, as granted to Tenneco LT Corporation, a Delaware Corporation, by deed recorded December 10, 1974, Book 4872, Page 170, Official Records.

EXCEPT all oil, gas and other hydrocarbons, and all other minerals of whatever kind or character (all herein collectively called "minerals") now known to exist or hereafter discovered (it being intended that the word "minerals" as used herein shall be defined in the broadest sense of the word and shall include, but not be limited to, oil, gas, other hydrocarbons, and all other mineral substances and products, both metallic and nonmetallic, solid, liquid, or gaseous), which are upon, in, under, or may be produced from said real property all salt water (water containing over 10,000 P.P.M. T.D.S.) which is in, under, or may be produced from said real property; together with the specific rights enumerated and made a part of therein, all as reserved by Tenneco West, Inc., a Delaware Corporation, in Deed recorded August 31, 1988, Book 6158, Page 1098, Official Records.

PARCEL 6: (KRGW-1 UNIT A Unit A4) (APN 160-030-14 Ptn.)

That portion of the South half of Section 6, Township 30 South, Range 25 East, Mount Diablo Meridian, in the unincorporated area of the County of Kern, State of California, according to the Official Plat thereof, lying Southwesterly of the Southwesterly line of the State Highway as granted to the State of

NOV 2 1 1995

-6-

. . .

.

ET.

California, by deed recorded March 24, 1967, Book 4037, Page 193, Official Records of said Kern County, and containing an area of 319 acres, more or less.

EXCEPT all oil, gas and other hydrocarbons, and all other minerals of whatever kind or character (all herein collectively called "minerals") now known to exist or hereafter discovered (it being intended that the word "minerals" as used herein shall be defined in the broadest sense of the word and shall include, but not be limited to, oil, gas, other hydrocarbons and all other mineral substances and products, both metallic and nonmetallic, solid, liquid, or gaseous), which are upon, in, under, or may be produced from said real property all salt water (water containing over 10,000 P.P.M. T.D.S.) which is in, under, or may be produced from said real property; together with the specific rights enumerated and made a part of therein, all as reserved by Tenneco West, Inc., a Delaware Corporation, in Deed recorded August 31, 1988, Book 6158, Page 1098, Official Records.

PARCEL 7: (KRGW-1 UNIT A Unit A4) (APN 160-030-14, 160-030-12 Ptn.)

That portion of the Southwest guarter of Section 5, Township 30 South, Range 25 East, Mount Diablo Meridian, in the unincorporated area of the County of Kern, State of California, according to the Official Plat thereof, lying Southwesterly of the Southwesterly line of State Highway as granted to the State of California, by deed recorded March 24, 1967, Book 4037, Page 193, Official Records of said Kern County, and containing an area of 52 acres, more or less.

EXCEPT all oil, gas and other hydrocarbons, and all other minerals of whatever kind or character (all herein collectively called "minerals") now known to exist or hereafter discovered (it being intended that the word "minerals" as used herein shall be defined in the broadest sense of the word and shall include, but not be limited to, oil, gas, other hydrocarbons and all other mineral substances and products, both metallic and nonmetallic, solid, liquid, or gaseous), which are upon, in, under, or may be produced from said real property all salt water (water containing over 10,000 P.P.M. T.D.S.) which is in, under, or may be produced from said real property; together with the specific rights enumerated and made a part of therein, all as reserved by Tenneco West, Inc., a Delaware Corporation, in Deed recorded August 31, 1988, Book 6158, Page 1098, Official Records.

PARCEL 8: (KRGW-1 UNIT A Unit A5) (APN 160-040-01, 160-040-02)

Section 7, Township 30 South, Range 25 East, Mount Diablo Meridian, in the unincorporated area of the County of Kern, State of California, according to the Official Plat thereof, and containing an area of 653 acres, more or less.

EXCEPT all oil, gas and other hydrocarbons, and all other minerals of whatever kind or character (all herein collectively called "minerals") now known to exist or hereafter discovered (it being intended that the word "minerals" as used herein shall be defined in the broadest sense of the word and shall include, but not be limited to, oil, gas, other hydrocarbons and all other mineral substances and products, both metallic and nonmetallic, solid, liquid, or gaseous), which are upon, in, under, or may be produced from said real property all salt water (water containing over 10,000 P.P.M. T.D.S.) which is in, under, or may be produced from said real property; together with

-7-

NOV 2 1 1995

h

n

the specific rights enumerated and made a part of therein, all as reserved by Tenneco West, Inc., a Delaware Corporation, in Deed recorded August 31, 1988, Book 6158, Page 1098, Official Records. .

PARCEL 9: (KRGW-1 UNIT A Unit A6) (APN 160-040-03 Ptn.)

That portion of Section 8, Township 30 South, Range 25 Sast, Mount Diablo Meridian, in the unincorporated area of the County of Kern, State of California, according to the Official Plat thereof, lying Southwesterly of the Southwesterly line of State Highway, as granted to the State of California, by deed recorded March 24, 1967, Book 4037, Page 193, Official Records of said Kern County.

EXCEPT those portions conveyed to the Kern County Water Agency, a political subdivision of the State of California, for the Cross Valley Canal and Cross Valley Canal Fumping Plant Number 1, by FINAL ORDER OF CONDENNATION, SUPERIOR COURT, KERN COUNTY, Case Number 126302, a certified copy thereof was recorded December 1, 1981, Book 5421, Page 1531, of Official Records.

Containing an area, after said exception, of 546 acres, more or less.

ALSO EXCEPT all oil, gas and other hydrocarbons, and all other minerals of whatever kind or character (all herein collectively called "minerals") now known to exist or hereafter discovered (it being intended that the word "minerals" as used herein shall be defined in the broadest sense of the word and shall include, but not be limited to, oil, gas, other hydrocarbons and all other mineral subtances and products, both metallic and nonmetallic, solid, liquid, or gaseous), which are upon, in, under, or may be produced from said real property all salt water (water containing over 10,000 P.P.M. T.D.S.) which is in, under, or may be produced from said real property; together with the specific rights enumerated and made a part of therein, all as reserved by Tenneco West, Inc., a Delaware Corporation, in Deed recorded August 31, 1988, Book 6158, Page 1098, Official Racords.

PARCEL 10: (KRGW-1 UNIT B Unit B1) (APN 160-050-01 Ptn.)

That portion of Section 9, Township 30 South, Range 25 East, Mount Diablo Meridian, in the unincorporated area of the County of Kern, State of California, according to the Official Plat thereof, lying Southwesterly of the Southwesterly line of State Highway as granted to the State of California, by deed recorded March 24, 1967, Book 4037, Page 193, Official Records of said County.

EXCEPT those portions conveyed to the Kern County Water Agency, a political subdivision of the State of California, for the Cross Valley Canal and Cross Valley Canal Pumping Plant Number 1 by FINAL ORDER OF CONDEMNATION, SUPERIOR COURT OF KERN COUNTY, Case Number 126302; a certified copy thereof was recorded December 1, 1981, in Book 5421, Page 1531, Official Records.

Containing an area, after said exception, of 85 acres, more or less.

ALSO EXCEPT all oil, gas and other hydrocarbons, and all other minerals of whatever kind or character (all herein collectively called "minerals") now known to exist or hereafter discovered (it being intended that the word "minerals" as used herein shall be defined in the broadest sense of the word

-8-

NOV 2 1 1995

•

and shall include, but not be limited to, oil, gas, other hydrocarbons and all other mineral substances and products, both metallic and nonmetallic, solid, liquid, or gaseous), which are upon, in, under, or may be produced from said real property all salt water (water containing over 10,000 P.P.H. T.D.S.) which is in, under, or may be produced from said real property; together with the specific rights enumerated and made a part of therein, all as reserved by Tenneco West, Inc., a Delaware Corporation, in Deed recorded August 31, 1988, Book 6158, Page 1098, Official Records.

PARCEL 11: (KRGW-1 UNIT A Unit A7 and UNIT B Unit B4) (APN 160-090-03)

Section 17, Township 30 South, Range 25 East, Hount Diablo Meridian, in the unincorporated area of the County of Kern, State of California, according to the Official Plat thereof.

EXCEPT that portion conveyed to the Kern County Water Agency, a political subdivision of the State of California, for the Cross Valley Canal by the FINAL ORDER OF CONDENNATION, SUPERIOR COURT OF KERN COUNTY, Case Number 126302; a certified copy thereof was recorded December 1, 1981, in Book 5421, Page 1531, Official Records.

Containing an area of 604 acres, more or less.

ALSO EXCEPT all oil, gas and other hydrocarbons, and all other minerals of whatever kind or character (all herein collectively called "minerals") now known to exist or hereafter discovered (it being intended that the word "minerals" as used herein shall be defined in the broadest sense of the word and shall include, but not be limited to, oil, gas, other hydrocarbons, and all other mineral substances and products, both metallic and nonmetallic, solid, liquid, or gaseous), which are upon, in, under, or may be produced from said real property all sait water (water containing over 10,000 P.P.K. T.D.S.) which is in, under, or may be produced from said real property; together with the specific rights enumerated and made a part of therein, all as reserved by Tenneco West, Inc., a Delaware Corporation, in Deed recorded August 31, 1988, Book 6158, Page 1098, Official Records.

PARCEL 12: (KRGW-1 UNIT B Unit B3) (APN 160-080-01 Ptn.)

That portion of Section 16, Township 30 South, Range 25 East, Mount Diablo Meridian, in the unincorporated area of the County of Kern, State of California, according to the Official Plat thereof, lying Southwesterly of the Southwesterly line of State Highway, as granted to the State of California, by deed recorded March 24, 1967, Book 4037, Page 193, Official Records.

EXCEPT that portion conveyed to the Kern County Water Agency, a political subdivision of the State of Californiz, for the Cross Valley Canal in FINAL ORDER OF CONDENNATION, SUPERIOR COURT OF KERN COUNTY, Case Number 126302; a certified copy thereof was recorded December 1, 1981, Book 5421, Page 1531, Official Records.

Containing an area, after said exception, of 591 acres, more or less.

ALSO EXCEPT all oil, gas and other hydrocarbons, and all other minerals of whatever kind or character (all herein collectively called "minerals") now known to exist or hereafter discovered (it being intended that the word

NOV 2 1 1995

-9-

ţ,

"minerals" as used herein shall be defined in the broadest sense of the word and shall include, but not be limited to, oil, gas, other hydrocarbons, and all other mineral substances and products, both matallic and nonmetallic, solid, liquid, or gaseous), which are upon, in, under, or may be produced from said real property all salt water (water containing over 10,000 P.P.H. T.D.S.) which is in, under, or may be produced from said real property; together with the specific rights enumerated and made a part of therein, all as reserved by Tenneco West, Inc., a Delaware Corporation, in Deed recorded August 31, 1988, Book 6158, Page 1098, Official Records.

PARCEL 13: (KRGW-1 UNIT B Unit B2) (APN 160-080-02 Ptn.)

That portion of Section 15, Township 30 South, Range 25 East, Mount Diablo Meridian, in the unincorporated area of the County of Kern, State of California, according to the Official Plat thereof, lying Southwesterly of the Southwesterly line of State Highway, granted to the State of California, by deed recorded March 24, 1967, Book 4037, Page 193, Official Records, containing an area of 154 acres, more or less.

EXCEPT all oil, gas and other hydrocarbons, and all other minerals of whatever kind or character (all herein collectively called "minerals") now known to exist or hereafter discovered (it being intended that the word "minerals" as used herein shall be defined in the broadest sense of the word and shall include, but not be limited to, oil, gas, other hydrocarbons and all other mineral substances and products, both metallic and nonmetallic, solid, liquid, or gaseous), which are upon, in, under, or may be produced from said real property all selt water (water containing over 10,000 P.P.M. T.D.S.) which is in, under, or may be produced from said real property; together with the specific rights enumerated and made a part of therein, all as reserved by Tenneco West, Inc., a Delaware Corporation, in Deed recorded August 31, 1988, Book 6158, Page 1098, Official Records.

PARCEL 14: (KRGW-1 UNIT B Unit B6) (APN 160-100-09, 160-100-10, 160-100-04, 160-100-05)

Section 20, Township 30 South, Range 25 East, Mount Diablo Meridian, in the unincorporated area of the County of Kern, State of California, according to the Official Plat thereof.

EXCEPT that portion conveyed to the Kern County Water Agency, a political subdivision of the State of California, for the Cross Valley Canal by FINAL ORDER OF CONDEMNATION, SUPERIOR COURT, KERN COUNTY, Case Number 126302, a certified copy thereof was recorded December 1, 1981, Book 5421, Page 1531, Official Records.

Containing an area, after said exception, of 642 acres, more or less.

ALSO EXCEPT from the Southwest quarter of the Southwest quarter of the Southwest quarter and the South half of the Southwest quarter of the Southwest quarter of said Section, all of the oil, gas, and other minerals of whatsoever kind or character whether now known to exist or hereafter discovered (it being intended that the work "minerals" as used in this mineral grant deed shall be defined in the broadest sense of the word and shall include, but not be limited to, all hydrocarbons and all other minerals substances and products,

NOV 2 1 1995

-10-

a

п

both metallic and nonmetallic, solid, liquid, or gaseous), which are upon, in, under, or may be produced from the surface thereof down to a depth of 12,000 feet below the surface of said land, including all rights of reverter; all salt water which is in, under, or may be produced from said lands, the exclusive right, by whatsoever methods now or hereafter known, as grantee deems advisable, to prospect for, investigate, explore for, drill for, produce, mine, extract, remove and reduce to grantee's exclusive possession and ownership, all oil, gas, salt water, and all other minerals which are upon, in, under, or may be produced from said lands, as granted to Tenneco LT Corporation, a Delsware Corporation, by deed recorded December 10, 1974, Book 4872, Page 170, Official Records. .

ALSO EXCEPT all oil, gas and other hydrocarbons, and all other minerals of whatever kind or character (all herein collectively called "minerals") now known to exist or hereafter discovered (it being intended that the word "minerals" as used herein shall be defined in the broadest sense of the word and shall include, but not be limited to, oil, gas, other hydrocarbons and all other mineral substances and products, both metallic and nonmetallic, solid, liquid, or gaseous), which are upon, in, under, or may be produced from said real property all salt water (water containing over 10,000 P.P.M. T.D.S.) which is in, under, or may be produced from said real property; together with the specific rights enumerated and made a part of therein, all as reserved by Tenneco West, Inc., a Delaware Corporation, in Deed recorded August 31, 1988, Book 6158, Page 1098, Official Records.

PARCEL 15: (KRGW-1 UNIT B Unit B7) (APN 160-110-13)

The North half of Section 21, Township 30 South, Range 25 East, Hount Diablo Meridian, in the unincorporated area of the County of Kern, State of California, according to the Official Plat thereof, containing an area of 320 acres, more or less.

EXCEPT all oil, gas and other hydrocarbons, and all other minerals of whatever kind or character (all herein collectively called "minerals") now known to exist or hereafter discovered (it being intended that the word "minerals" as used herein shall be defined in the broadest sense of the word and shall include, but not be limited to, oil, gas, other hydrocarbons, and all other mineral substances and products, both metallic and nonmetallic, solid, liquid, or gaseous), which are upon, in, under, or may be produced from said real property all salt water (water containing over 10,000 P.P.M. T.D.S.) which is in, under, or may be produced from said real property; together with the specific rights enumerated and made a part of therein, all as reserved by Tenneco Wast, Inc., a Delsware Corporation, in Deed recorded August 31, 1988, Book 6158, Fage 1098, Official Records.

PARCEL 16: (KRGW-1 UNIT B Unit B8) (APN 160-110-10 Ptn.)

That portion of the Northeast quarter of Section 22, Township 30 South, Range 25 East, Mount Diablo Meridian, in the unincorporated area of the County of Kern, State of California, according to the Official Plat thereof, lying Southwasterly of the Southwesterly line of State Highway, as granted to State of California, by deed recorded March 24, 1967, Book 4037, Page 193, Official Records.

Containing an area of 138 acres, more or less.

-11-

NOV 2 1 1995

D.

EXCEPT all oil, gas and other hydrocarbons, and all other minerals of whatever kind or character (all herein collectively called "minerals") now known to exist or hereafter discovered (it being intended that the word "minerals" as used herein shall be defined in the broadest sense of the word and shall include, but not be limited to, oil, gas, other hydrocarbons, and all other mineral substances and products, both metallic and nonmetallic, solid, liquid, or gaseous), which are upon, in, under, or may be produced from said real property all salt water (water containing over 10,000 P.P.N. T.D.S.) which is in, under, or may be produced from said real property; together with the specific rights enumerated and made s part of therein, all as reserved by Tenneco West, Inc., a Delaware Corporation, in Deed racorded August 31, 1988, Book 6158, Page 1098, Official Records.

۰.,

6

PARCEL 17: (KRGW-1 UNIT B Unit E9 and UNIT C Unit C6) (APN 160-120-39, 160-120-40 Ptn.)

That portion of the West half and that portion of the Southeast quarter of Section 23, Township 30 South, Range 25 East, Mount Diablo Meridian, in the unincorporated area of the County of Kern, State of California, according to the Official Plat thereof, lying Southwesterly of the Southwesterly line of State Highway, as granted to State of California, by deed recorded March 24, 1967, Book 4037, Page 193, Official Records of said County.

EXCEPT that portion conveyed to West Kern Water District, by deed recorded August 22, 1988, Book 6155, Page 1405, Official Records. Containing an area, after said exception, of 99 acres, more or less.

ALSO EXCEPT all oil, gas and other hydrocarbons, and all other minerals of whatever kind or character (all herein collectively called "minerals") now known to exist or hereafter discovered (it being intended that the word "minerals" as used herein shall be defined in the broadest sense of the word and shall include, but not be limited to, oil, gas, other hydrocarbons, and all other mineral substances and products, both metallic and nonmetallic, solid, liquid, or gaseous), which are upon, in, under, or may be produced from said real property all salt water (water containing over 10,000 P.P.K. T.D.S.) which is in, under, or may be produced from said real property, together with the specific rights enumerated and made a part of therein, all as reserved by Tenneco West, Inc., a Delaware Corporation, in Deed recorded August 31, 1988, Book 6158, Page 1098, Official Records.

PARCEL 18: (KRGW-1 UNIT C Unit C3) (APN 160-140-15, 160-140-18)

The Northeast quarter of Section 28, Township 30 South, Range 25 East, Mount Diablo Meridian, in the unincorporated area of the County of Kern, State of California, according to the Official Plat thereof, containing an area of 160 acres, more or less.

EXCEPT from the Southwest quarter of the Northeast quarter of the Northeast quarter; the South half of the Northwest quarter of the Northeast quartar; all of the oil, gas, and other minerals of whatsoever kind or character whether now known to exist or hereafter discovered (it being intended that the word "minerals" as used in this mineral grant deed shall be defined in the broadest sense of the word and shall include, but not be limited to, all hydrocarbona and all other minerals substances and products, both metallic and nonmetallic,

NOV 2 1 1995

-12-

solid, liquid, or gaseous), which are upon, in, under, or may be produced from the surface thereof down to a depth of 12,000 fest below the surface of said land, including all rights of reverter; all salt water which is in, under, or may be produced from said lands, the exclusive right, by whatsoever methods now or hereafter known, as grantee deema advisable, to prospect for, investigate, explore for, drill for, produce, mine, extract, remove and reduce to grantee's exclusive possession and ownership, all oil, gas, salt water, and all other minerals which are upon, in, undar, or may be produced from said lands, as granted to Tenneco LT Corporation, a Delaware Corporation, by dead recorded December 10, 1974, Book 4872, Page 170, Official Records.

•~

ALSO EXCEPT all oil, gas, and other hydrocarbons, and all other minerals of whatever kind or character (all herein collectively called "minerals") now known to exist or hereafter discovered (it being intended that the word "minerals" as used herein shall be defined in the broadest sense of the word and shall include, but not be limited to, oil, gas, other hydrocarbons, and all other mineral substances and products, both metallic and nonmetallic, solid, liquid, or gassous), which are upon, in, under, or may be produced from said real property all salt water (water containing over 10,000 P.P.M. T.D.S.) which is in, under, or may be produced from said real property; together with the spacific rights enumerated and made a part of therein, all as reserved by Tenneco West, Inc., a Delaware Corporation, in Deed recorded August 31, 1988, Book 6158, Page 1098, Official Records.

PARCEL 19: (KRGW-1 UNIT C Unit C2) (APN 160-140-03, 160-140-04)

Section 27, Township 30 South, Ranga 25 East, Hount Diablo Meridian, in the unincorporated area of the County of Kern, State of California, according to the Official Plat thereof, containing an area of 638 acres, more or less.

EXCEPT from the Southwest guarter of the Southwest guarter of the Northeast quarter; the Northwest quarter of the Southeast guarter of the Northwest quarter; the South half of the Southeast guarter of the Northwest guarter; tha Southwest guarter of the Northwest guarter; the West half of the Northeast quarter of the Southeast quarter; the Northwest guarter of the Southeast quarter, the South half of the Southaast guarter; and the Southwast guarter of said Section; all of the cil, gas and other minerals of whatsoever kind or oharacter whether now known to exist or hereafter discovered (it being intended that the word "minerals" as used in this mineral grant deed shall be defined in the broadest sense of the word and shall include, but not be limited to, all hydrocarbons and all other minerals substances and products, both metallic and nonmetallic, solid, liquid, or gaseous), which are upon, in, under, or may be produced from the surface thereof down to a depth of 12,000 feet below the surface of said land, including all rights of reverter; all salt water which is in, under, or may be produced from waid lands, the exclusive right, by whatsoever methods now or hereafter known, as grantee deems advisable, to prospect for, investigate, explore for, drill for, produce, mine, axtract, remove and reduce to grantee's exclusive possession and ownership, all oil, gas, salt water, and all other minerals which are upon, in, under, or may be produced from said lands, as granted to Tenneco LT Corporation, a Delaware Corporation, by deed recorded December 10, 1974, Book 4872, Page 170, Official Records.

NOV 2 1 1995

-13-

ALSO EXCEPT all oil, gas and other hydrocarbons and all other minerals of whatever kind or character (all herein collectively called "minerals") now known to exist or hereafter discovered (it being intended that the word "minerals" as used herein shall be defined in the broadest sense of the word and shall include, but not be limited to oil, gas, other hydrocarbons and all other mineral substances and products, both metallic and non-metallic, solid, liquid, or gaseous), which are upon, in, under or may be produced from said real property all sait water (water containing over 10,000 P.P.M. T.D.S.) which is in, under or may be produced from said real property; together with the specific rights enumerated and made a part of therein, all as reserved by Tenneco West, Inc., a Delaware Corporation, in Deed recorded August 31, 1988 in Book 6158 Page 1098, of Official Records.

PARCEL 20: (KRGW-1 UNIT C Unit C1) (APN 160-130-07)

The Northwest quarter of Section 26, Township 30 South, Range 25 East, Mount Diablo Meridian, in the unincorporated area of the County of Kern, State of California, according to the Official Plat thereof.

EXCEPTING the East half of the East half of said Northwest quarter, containing an area, after said exception, of 120 acres, more or less.

ALSO EXCEPT of whatever kind or character (all herein collectively called "minerals") now known to exist or hereafter discovered (it being intended that the word "minerals" as used herein shall be defined in the broadest sense of the word and shall include, but not be limited to, oil, gas, other hydrocarbons, and all other mineral substances and products, both metallic and nonmetallic, solid, liquid, or gaseous), which are upon, in, under, or may be produced from said real property all salt water (water containing over 10,000 P.P.M. T.D.S.) which is in, under, or may be produced from said real property; together with the specific rights snumerated and made a part of therein, all as reserved by Tenneco West, Inc., a Delaware Corporation, in Deed recorded August 31, 1988, Book 6153, Fage 1098, Official Records.

PARCEL 21: (KRUW-1 UNIT C Unit C4) (APN 160-170-03, 160-170-04)

Section 34, Township 30 South, Range 25 East, Mount Diablo Meridian, in the unincorporated area of the County of Kern, State of California, according to the Official Plat thereof, containing an area of 639 acres, more or less.

EXCEPT from the North half; the North half of the South half, the Northeast quarter of the Southeast quarter of the Southeast quarter; the North half of the Southwest quarter of the Southeast quarter; the Southeast quarter of the Southwest quarter of the Southeast quarter; and the Southeast quarter of the Southeast quarter of said Section, all of the oil, gas and other minerals of whatsoever kind or character whether now known to exist or hereinafter discovered (it being intended that the word "minerals" as used in this Mineral Grant Deed shall be defined in the broadest sense of the word and shall include, but not be limited to, all hydrocarbons and all other mineral substances and products, both metallic and nonmetallic, solid, liquid, or gaseous) which are upon, in, under, or may be produced from the surface thereof down to a depth of 12,000 feet below the surface of said land, including all rights of reverter; all salt water which is in, under, or may be produced from said lands, the exclusive right, by whatsoever methods now or hereafter known, as grantee deems advisable, to prospect for, investigate, explore for, drill

NOV 2 1 1995

-14-

n

for, produce, mine, extract, remove and reduce to grantee's exclusive possession and ownership, all oil, gas, salt water, and all other minerals which are upon, in, under, or may be produced from said lands, as granted to Tenneco LT Corporation, a Delaware Corporation, by Deed recorded December 10, 1974, Book 4872, Page 170, Official Records.

۰.,

.

ALSO EXCEPT all oil, gas and other hydrocarbons, and all other minerals of whatever kind or character (all herein collectively called "minerals") now known to exist or hereafter discovered (it being intended that the word "minerals" as used herein shall be defined in the broadest sense of the word and shall include, but not be limited to, oil, gas, other hydrocarbons, and all other mineral substances and products, both metallic and nonmetallic, solid, liquid, or gassous), which are upon, in, under, or may be produced from said real property all ealt water (water containing over 10,000 P.P.M. T.D.S.) which is in, under, or may be produced from said real property; together with the specific rights enumerated end made a part of therein, all as reserved by Tenneco West, Inc., a Delaware Corporation, in Deed recorded August 31, 1985, Book 6158, Page 1098, Official Records.

PARCEL 22: (KRGW-1 UNIT C Unit C5) (APN 160-180-01, 160-180-02 Ptn.)

Section 35, Township 30 South, Range 25 East, Mount Diablo Meridian, in the unincorporated area of the County of Kern, State of California, according to the Official Plat thereof.

EXCEPTING THEREFROM that portion described in Director's Desd, KRGW-1-A, recorded March 22, 1990, Book 6360, Page 1927, Official Records, being more or less recited herein as follows:

That portion of Section 35, Township 30 South, Range 25 East, Mount Diablo Meridian, County of Kern, State of California, according to the Official Plat thereof, lying Scuth of the South right of way line of State Highway 119, said right of way being more particularly described in State Highway Deed to the State of California, recorded January 15, 1937, Book 683 Page 74, Official Records of said Kern County.

EXCEPTING THEREFROM the East 758.43 feet of said Section 35, as described in Easement Deed to the State of California, recorded January 2, 1964, Book 3677, Page 293, Official Records of said County.

Containing an area, after said exception, of 638 acres, more or less.

EXCEPT from the West half; the Northwest quarter of the Northwest quarter of the Northeast quarter; the South half of the Northwest quarter of the Northeast quarter; the Southwest quarter of the Northeast quarter of the Northeast quarter; the Southwest quarter of the Northeast quarter; the West half of the Southeast quarter of the Northeast quarter; the West of the Southeast quarter, the West half of the Northeast quarter of the Southeast quarter; the West half of the Northeast quarter of the Southeast quarter; the North half of the Southwest quarter of the Southeast quarter; the Southwest quarter of the Southwest quarter of the Southeast

NOV 2 1 1995

-15-

Q

quarter; and the Northwest guarter of the Southeast guarter of the Southeast quarter of said Section, all of the oil, gas, and other minerals of whatsoever kind or character whether now known to exist or hereafter discovered (it being intended that he word "minerals" as used in this Mineral Grant Deed shall be defined in the broadest sense of the word and shall include, but not be limited to, all hydrocarbons and all other mineral substances and products, both metallic and nonmetallic, solid, liquid, or gaseous) which are upon, in, under, or may be produced from the surface thereof down to a depth of 12,000 feet below the surface of said land, including all rights of reverter; all salt water which is in, under, or may be produced from said lands, the exclusive right, by whatscever methods now or hereafter known, as grantee deems advisable, to prospect for, investigate, explore for, drill for, produce, mine, extract, remove and reduce to grantee's exclusive possession and ownership, all oil, gas, salt water, and all other minerals which are upon, in, under, or may be produced from said lands, as granted to Tenneco LT Corporation, a Delaware Corporation, by Deed recorded December 10, 1974, Book 4872, Page 170, Official Records,

ALSO EXCEPT all oil, gas and other hydrocarbons, and all other minerals of whatever kind or character (all herein collectively called "minerals") now known to exist or hereafter discovered (it being intended that the word "minerals" as used herein shall be defined in the broadest sense of the word and shall include, but not be limited to, oil, gas, other hydrocarbons, and all other mineral substances and products, both metallic and nonmetallic, solid, liquid, or gaseous), which are upon, in, under, or may be produced from said real property all salt water (water containing over 10,000 P.P.M. T.D.S.) which is in, under, or may be produced from said real property; together with the specific rights enumerated and made a part of therein, all as reserved by Tenneco West, Inc., a Delaware Corporation, in Deed recorded August 31, 1988, Book 6158, Page 1098, Official Records.

PARCEL 23: (XRGW-3 UNIT A Unit A1 and UNIT B Unit B1) (APN 160-020-04)

The South half of Section 3, Township 30 South, Range 25 East, Mount Diablo Meridian, in the unincorporated area of the County of Kern, State of California, according to the Official Plat thereof.

EXCEPT that portion conveyed to the Kern County Water Agency, a political subdivision of the State of California, for the Cross Valley Canal by FINAL ORDER OF CONDEMNATION, SUPERIOR COURT, KERN COUNTY, Case Number 126302; a certified copy thereof was recorded December 1, 1981, Book 5421, Page 1531, Official Records.

Containing an area, after said exception, of 300 acres, more or less.

ALSO EXCEPT all oil, gas and other hydrocarbons, and all other minerals of whatever kind or character (all herein collectively called "minerals") now known to exist or hereafter discovered (it being intended that the word "minerals" as used herein shall be defined in the broadest sense of the word and shall include, but not be limited to, oil, gas, other hydrocarbons, and all other mineral substances and products, both metallic and nonmetallic, solid, liquid, or gaseous), which are upon, in, under, or may be produced from said real property all salt water (water containing over 10,000 P.P.M. T.D.S.) which is in, under, or may be produced from said real property; together with

NOV 2 1 1995

-16-

e,

the specific rights enumerated and made a part of therein, all as reserved by Tenneco West, Inc., a Delaware Corporation, in Deed recorded August 31, 1988, Book 6158, Page 1098, Official Records.

•

8

PARCEL 24: (KRGW-3 UNIT A Unit A2 and UNIT B Unit B2) (APN 160-020-06)

The Southwest guarter of Section 4, Township 30 South, Range 25 East, Mount Diablo Meridian, in the unincorporated area of the County of Kern, State of California, according to the Official Plat thereof.

EXCEPT that portion conveyed to the Kern County Water Agency, a political subdivision of the State of California, for the Cross Valley Canal by FINAL ORDER OF CONDEMNATION, SUPERIOR COURT, KERN COUNTY, Case Number 126302; a certified copy thereof was recorded December 1, 1981, Book 5421, Page 1531, Official Records.

Containing an area, after said exceptions, of 159 acres, more or less.

ALSO EXCEPT all oil, gas and other hydrocarbons, and all other minerals of whatever kind or character (all herein collectively called "minerals") now known to exist or hereafter discovered (it being intended that the word "minerals" as used herein shall be defined in the broadest sense of the word and shall include, but not be limited to, oil, gas, other hydrocarbons, and all other mineral substances and products, both metallic and nonmetallic, solid, liquid, or gaseous), which are upon, in, under, or may be produced from said real property all salt water (water containing over 10,000 P.P.M. T.D.S.) which is in, under, or may be produced from said real property; together with the specific rights enumerated and made a part of therein, all as reserved by Tenneco West, Inc., a Delaware Corporation, in Deed recorded August 31, 1988, Book 6158, Page 1098, Official Records.

PARCEL 25: (KRGW-3 UNIT A Unit A2 and UNIT B Unit B2) (APN 160-020-08)

PARCEL 2, in the unincorporated area of the County of Kern, State of California, as shown on amended Parcel Map NO. 1450, filed February 6, 1974, in the Office of the County Recorder of Kern County.

EXCEPT that portion conveyed to the Kern County Water Agency, a political subdivision of the State of California, for the Cross Valley Canal by FINAL ORDER OF CONDEMNATION, SUPERIOR COURT, KERN COUNTY, Case Number 126302; a certified copy theraof was recorded December 1, 1981, Book 5421, Page 1531, Official Records.

Said land is a division of a portion of the East half of Section 4, Township 30 South, Range 25 East, Hount Diablo Meridian.

Containing an area, after said exception, of 153 acres, more or less.

ALSO EXCEPT all oil, gas and other hydrocarbons, and all other minerals of whatever kind or character (all herein collectively called "minerals") now known to exist or hereafter discovered (it being intended that the word "minerals" as used herein shall be defined in the broadest sense of the word and shall include, but not be limited to, oil, gas, other hydrocarbons, and all other mineral substances and products, both metallic and nonmatallic, solid, liquid, or gaseous), which are upon, in, under, or may be produced from said

NOV 2 1 1995

-17-

C1

n

real property all salt water (water containing over 10,000 P.P.M. T.D.S.) which is in, under, or may be produced from said real property; together with the specific rights anumerated and made a part of therein, all as reserved by Tanneco West, Inc., a Delawara Corporation, in Deed recorded August 31, 1988, Book 6158, Fage 1098, Official Records.

• -

PARCEL 26: (KRGW-3 UNIT A Unit A3) (APN 160-030-12 Ptn.)

That portion of the South half of Section 5, Township 30 South, Range 25 East, Nount Diablo Meridian, in the unincorporated area of the County of Kern, State of California, according to the Official Plat thereof, lying Northeasterly of the Northeasterly line of the State Highway, as granted to the State of California, by deed recorded March 24, 1967, Book 4037, Page 193, Official Records.

EXCEPT the Southeast quarter of the Southeast quarter of said Section 5.

Containing an area, after said excaption; of 212 acres, more or less.

ALSO EXCEPT all oil, gas and other hydrocarbons, and all other minerals of whatever kind or character (all herein collectively called "minerals") now known to exist or hereafter discovered (it being intended that the word "minerals" as used herein shall be defined in the broadest sense of the word and shall include, but not be limited to, oil, gas, other hydrocarbons, and all other mineral substances and products, both metallic and nonmetallic, solid, liquid, or gaseous), which are upon, in, under, or may be produced from said real property all salt water (water containing over 10,000 P.P.M. T.D.S.) which is in, under, or may be produced from said real property; together with the specific rights enumerated and made a part of therein, all as reserved by Tenneco West, Inc., a Delaware Corporation, in Dead recorded August 31, 1988, Book 6158, Page 1098, Official Recorde.

PARCEL 27: (KRGW-3 UNIT A Unit A4) (APN 160-030-10)

The Southeast guarter of the Southeast guarter of Section 5, Township 30 South, Range 25 East, Nount Diablo Meridian, in the unincorporated area of the County of Kern, State of California, according to the Official Plat thereof.

Containing an area of 40 acres, more or less.

EXCEPT all oil, gas and other hydrocarbons, and all other minerals of whatever kind or character (all herein collectively called "minerals") now known to exist or hereafter discovered (it being intended that the word "minerals" as used herein shall be defined in the broadest sense of the word and shall include, but not be limited to, oil, gas, other hydrocarbons, and all other mineral substances and products, both metallic and nonmetallic, solid, liquid, or gaseous), which are upon, in, under, or may be produced from said real property all salt water (water containing over 10,000 P.P.M. T.D.S.) which is in, under, or may be produced from said real property; together with the specific rights enumerated and made a part of therein, all as reserved by Tenneco West, Inc., a Delaware Corporation, in Deed recorded August 31, 1988, Book 6158, Page 1098, Official Records.

NOV 2 1 1995

-18-

.

PARCEL 28: (KRGW-3 UNIT A Unit A5) (APN 160-030-14 Ptn.)

That portion of the Southeast quarter of Section 6, Township 30 South, Range 25 East, Mount Diablo Meridian, in the unincorporated area of the County of Kern, State of California, according to the Official Plat thereof, lying Northeasterly of the Northeasterly line of the State Highway, as granted to the State of Californie, by deed recorded March 24, 1967, Book 4037, Page 193, Official Records.

٠.,

6

Containing an area of 2 acres, more or leee.

EXCEPT all oil, gas and other hydrocarbone, and all other minerals of whatever kind or character (all herein collectively called "minerals") now known to exist or hereafter discovered (it being intended that the word "minerals" as used herein shall be defined in the broadset sense of the word and shall include, but not be limited to, oil, gas, other hydrocarbons, and all other mineral substances and products, both metallic and nonmetallic, solid, liquid, or gassous), which are upon, in, under, or may be produced from said real property all salt water (water containing over 10,000 P.P.N. T.D.S.) which is in, under, or may be produced from said real property; together with the specific rights enumerated and made a part of therein, all es reserved by Tenneco West, Inc., a Delaware Corporation, in Deed recorded August 31, 1988, Book 6158, Page 1098, Official Records.

PARCEL 29: (KRGW-3 UNIT A Unit A6) (APN 160-040-03 Ptn.)

That portion of Section 8, Township 30 South, Range 25 East, Mount Diablo Meridian, in the unincorporated area of the County of Kern, State of California, according to the Official Plat thereof, lying Northeasterly of the Northeasterly line of the State Highway, as granted to the State of California, by dead recorded March 24, 1967, Book 4037, Page 193, Official Records.

Containing an area of 70 acres, more or less.

EXCEPT all oil, gas and other hydrocarbons, and all other minerals of whatever kind or character (all herein collectively called "minerals") now known to exist or hereafter discovered (it being intended that the word "minerals" as used herein shall be defined in the broadest sense of the word and shall include, but not be limited to, oil, gas, other hydrocarbons, and all other mineral substances and producte, both metallic and nonmetallic, solid, liquid, or gaseous), which are upon, in, under, or may be produced from said real property all salt water (water containing over 10,000 P.P.M. T.D.S.) which is in, under, or may be produced from said real property; together with the specific rights enumerated and made a part of therein, all as reserved by Tenneco West, Inc., a Delaware Corporation, in Deed recorded August 31, 1988, Book 6158, Page 1098, Official Records.

PARCEL 30: (KRGW-3 UNIT & Unit A7 and UNIT B Unit B3) (APN 160-050-01 Ptn.)

That portion of Section 9, Township 30 South, Range 25 East, Mount Diablo Meridian, in the unincorporated area of the County of Kern, State of California, according to the Official Plat thereof, lying Northeasterly of the

NOV 2 1 1995

-19-

h

Northeasterly line of the State Highway, as granted to the State of California, by dead recorded March 24, 1967, Book 4037, Page 193, Official Racords.

•

.

EXCEPT that portion conveyed to the Kern County Water Agency, a political subdivision of the State of California, for the Cross Valley Canal by FINAL ORDER OF CONDEMNATION, SUPERIOR COURT, KERN COUNTY, Case Number 126302; a certified copy thereof was recorded December 1, 1981, Book 5421, Page 1531, Official Records.

Containing an area, after said exception, of 505 acres, more or leas.

ALSO EXCEPT all oil, gas and other hydrocarbons, and all other minerals of whatever kind or character (all herain collectively called "minarals") now known to exist or haracter discovered (it being intended that the word "minerals" as used harain shall be defined in the broadest sense of the word end shall include, but not be limited to, oil, gas, other hydrocarbons, and all other mineral substances and products, both matallic and nonmetallic, solid, liquid, or gaseous), which are upon, in, under, or may be produced from said real property all salt water (water containing over 10,000 P.P.N. T.D.S.) which is in, under, or may be produced from asid real property; togethar with the specific rights enumerated and made a part of therain, all as ruserved by Tannaco West, Inc., a Delaware Corporation, in Deed recorded August 31, 1988, Book 6158, Page 1098, Official Records.

PARCEL 31: (KPGW-3 UNIT B Unit 84) (APN 160-050-04)

All of Section 10, Township 30 South, Range 25 East, Mount Diablo Meridian, in the unincorporated area of the County of Kern, State of California, according to the Official Plat thereof.

Containing an area of 638 acres, more or less.

EXCEPT all oil, gas and other hydrocarbons, and all other minerals of whatever kind or character (all herein collectively called "minerals") now known to exist or hereafter discovered (it being intended that the word "minerals" as used herein shall be defined in the broadset sense of the word and shall include, but not be limited to, oil, gas, other hydrocarbons, and all other mineral substances and products, both metallic and nonmetallic, solid, liquid, or gaseous), which are upon, in, under, or may be produced from said real property all salt water (water containing over 10,000 P.P.M. T.D.S.) which is in, under, or may be produced from said real property; together with the specific rights enumerated and made a part of therein, all as reserved by Tenneco West, Inc., a Delaware Corporation, in Deed recorded August 31, 1988, Bock 6158, Page 1098, Official Records.

PARCEL 32: (KRGW-3 UNIT B Unit B5) (APN 160-060-01, 160-060-02, 160-060-03)

All of Section 11, Township 30 South, Range 25 East, Mount Diablo Meridian, in the unincorporated area of the County of Kern, State of California, according to the Official Plat thereof.

Containing an area of 638 acres, mora or less.

NOV 2 1 1995

-20-

q

EXCEPT all oil, gas and other hydrocarbons, and all other minerals of whatever kind or character (all herein collectively called "minerals") now known to exist or hereafter discovered (it being intended that the word "minerals" as used herein shall be defined in the broadest sense of the word and shall include, but not be limited to, oil, gas, other hydrocarbons and all other mineral substances and products, both metallic and non-metallic, solid, liquid, or geseous), which are upon, in, under, or may be produced from said real property all salt water (water containing over 10,000 P.P.M. T.D.S.) which ie in, under, or may be produced from said real property; together with the epecific rights enumerated and made a part of therein, all as reserved by Tenneco West, Inc., a Delaware Corporation, in Deed recorded August 31, 1988, Book 6158, Page 1098, Officiel Records.

۰.,

PARCEL 33: (KRGW-3 UNIT B Unit B6) (APN 160-070-03, 160-070-04, 160-070-02, 160-070-11)

All of Section 14, Township 30 South, Range 25 Eest, Mount Diablo Meridian, in the unincorporated area of the County of Kern, State of California, according to the Official Plat thereof.

#### EXCEPT that portion described as:

BEGINNING at the iron pipe with a 4 inch brass cap (stamped R.E. 2312, 1937) marking the Northwest corner of Section 14, Township 30 South, Range 25 East, Mount Diablo Meridian, and running thence South 89° 39' East, along the Northerly boundary line of said Section 14, a distance of 415.00 feet; thence along a line parallel with the Westerly boundary line of said Section 14, the following two courses and distances, namely: South 0º 17 1/2 West, 55.00 feet to a concrete monument with a 3 inch bronze cap (marked PAC. GAS & ELECT. CO. PROP.); and thence continuing South 0° 17 1/2 West, 330.00 fest to a concrete monument with a 3 inch pipe bronze cap (marked PAC. GAS & ELECT. CO. PROP. COR.); thence along a line parallel with the Northerly boundary line of said Section 14 the following two courses and distances, namely; North 89\* 39' Wast 360.00 feet to a concrete monument with a 3 inch bronze cap (marked PAC. GAS & ELECT. CO. PROP.); and thence continuing North 89° 39' West, 55.00 feet to a point in the Hesterly boundary line of said Section 14; thence North 0º 17 1/2 Zest, along the Westerly boundary line of said Section 14, a distance of 385.00 feat to the Point of Baginning.

Containing an area, after said exception, of 634 acres, more or less.

ALSO EXCEPT all oil, gas and other hydrocarbons, and all other minerals of whatever kind or ohsracter (all herain collectively called "minerals") now known to axist or hereafter discovered (it being intended that the word "minerals" as used herein shall be defined in the broadest sense of the word and shall include, but not be limited to, cil, gas, other hydrocarbons, and all other mineral substances and products, both metallic and nonmetallic, solid, liquid, or gaseous), which are upon, in, under, or may be produced from said real property all selt water (water containing over 10,000 P.P.M. T.D.S.)

-21-

NOV 2 1 1995

n

which is in, under, or may be produced from said real property; together with the specific rights enumerated and made a part of therein, all as reserved by Tenneco West, Inc., a Delaware Corporation, in Deed recorded August 31, 1988, Book 6158, Page 1098, Official Records.

•...

PARCEL 34: (KRGW-3 UNIT B Unit B7) (APN 160-080-02 Ptn., 160-080-03, 160-080-04)

That portion of Section 15, Township 30 South, Range 25 East, Mount Diablo Meridian, in the unincorporated area of the County of Kern, State of California, according to the Official Plat thereof, lying Northeasterly of the Northeasterly line of the State Highway, as granted to the State of California, by deed recorded March 24, 1967, Book 4037, Page 193, Official Records.

Containing an area of 451 acres, more or less.

EXCEPT all oil, gas and other hydrocarbons, and all other minerals of whatever kind or character (all herein collectively called "minerals") now known to exist or hereafter discovered (it being intended that the word "minerals" as used herein shall be defined in the broadest sense of the word and shall include, but not be limited to, oil, gas, other hydrocarbons, and all other mineral substances and products, both metallic and nonmetallic, solid, liquid, or gaseous), which are upon, in, under, or may be produced from said real property all salt water (water containing over 10,000 P.P.M. T.D.S.) which is in, under, or may be produced from said real property; together with the specific rights enumerated and made a part of therein, all as remerved by Tenneco West, Inc., a Delaware Corporation, in Deed recorded August 31, 1938, Book 6158, Page 1098, Official Records.

PARCEL 35: (KRGW-3 UNIT B Unit B8) (APN 160-080-01)

That portion of Section 16, Township 30 South, Range 25 East, Mount Diablo Meridian, in the unincorporated area of the County of Kern, State of California, according to the Official Plat thereof, lying Northeasterly of the Northeasterly line of the State Highway, as granted to the State of California, by deed recorded March 24, 1967, Book 4037, Page 193, Official Records.

Containing an area of 32 acres, more or less.

EXCEPT all oil, gas and other hydrocarbons, and all other minerals of whatever kind or character (all herein collectively called "minerals") now known to exist or hereafter discovered (it being intended that the word "minerals" as used herein shall be defined in the broadest sense of the word and shall include, but not be limited to, oil, gas, other hydrocarbons and all other mineral substances and products, both metallic and non-metallic, solid, liquid, or gaseous), which are upon, in, under, or may be produced from said real property all salt water (water containing over 10,000 P.P.M. T.D.S.) which is in, under, or may be produced from said real property; together with the specific rights enumerated and made a part of therein, all as reserved by Tenneco West, Ino., a Delaware Corporation, in Deed recorded August 31, 1988, Book 6158, Page 1098, Official Records.

NOV 2 1 1995

-22-

b

.

.

PARCEL 36: (KRGW-3 UNIT B Unit B9) (APN 160-110-10 Ptn.)

That portion of the Northeast quarter of Section 22, Township 30 South, Range 25 East, Mount Diablo Meridian, in the unincorporated area of the County of Kern, State of California, according to the Official Plat thereof, lying Northeasterly of the Northeasterly line of the State Highway, as granted to the State of California, by deed recorded March 24, 1967, Book 4037, Page 193, official Records.

Containing an area of 11 acres, more or less.

EXCEPT all oil, gas and other hydrocarbons, and all other minerals of whatever kind or character (all herein collectively called "minerals") now known to exist or hereafter discovered (it being intended that the word "minerals" as used herein shall be defined in the broadest aense of the word and shall include, but not be limited to, oil, gas, other hydrocarbons, and all other mineral substances and products, both metallic and nonmetallic, solid, liquid, or gaseous), which are upon, in, under, or may be produced from said real property all salt water (water containing over 10,000 P.P.M. T.D.S.) which is in, under, or may be produced from said real property; together with the specific rights enumerated and made a part of therein, all as reserved by Tenneco West, Inc., a Delsware Corporation, in Deed recorded August 31, 1988, Book 6158, Page 1098, Official Records.

PARCEL 37: (KRGW-3 UNIT B Unit B10) (APN 160-120-20 9tn., 160-120-22 Ptn., 160-120-40 Ptn.)

That portion of Section 23, Township 30 South, Range 25 East, Mount Diablo Meridian, in the unincorporated area of the County of Kern, State of California, according to the Official Plat thereof, lying Northeasterly of the Northeasterly line of the State Highway, as granted to the State of California, by deed recorded March 24, 1967, Book 4037, Page 193, Official Records.

EXCEPT all that portion lying Southerly of the Northerly line of Farcel 2, as described in the deed to the City of Bakersfield, recorded December 30, 1976, Book 4999, Page 436, Official Records, said line being described as beginning at a point on the Northeasterly boundary line of the State Highway referred to above, at "the East-West centerline of said Section 23; thence along said centerline South 88° 41' 55" East, 2790.38 feet; thence North 55° 19'28" East, 330.00 feet; thence North 74° 21' 35" East, 450.00 feet, more or less, to the East line of said Section 23."

Containing an area, after said exception, of 282 acres, more or less.

ALSO EXCEPT all oil, gas and other hydrocarbons, and all other minerals of whatever kind or character (all herein collectively called "minerals") now known to exist or hereafter discovered (it being intended that the word "minerals" as used herein shall be defined in the broadest sense of the word and shall include, but not be limited to, oil, gas, other hydrocarbons, and all other mineral substances and products, both metallic and nonmetallic, solid, liquid, or gaseous), which are upon, in, under or may be produced from said real property all salt water (water containing over 10,000 P.F.M. T.D.S.) which is in, under, or may be produced from said real property; together with the specific rights enumerated and made a part of therein, all as reserved by

-23-

NOV 2 1 1995

tr

п

Tenneco West, Inc., a Delaware Corporation, in Deed recorded August 31, 1988, Book 6158, Page 1098, Official Records.

PARCEL 38: (KRGW-5 UNIT A) (APN 160-120-20, 160-120-22)

That portion of the South half of Section 23, Township 30 South, Range 25 East, Mount Diablo Meridian, in the unincorporated area of the County of Kern, State of California, according to the Official Plat thereof, lying Northeasterly of the Northeasterly line of the State Highway, described therein as Parcel 2, conveyed to the State of California, by deed recorded March 24, 1967, Book 4037, Page 193, Official Records.

EXCEPT that portion conveyed to the State of California by deed recorded March 24, 1967, Book 4037, Page 193, Official Records, described therein as Parcel 1.

ALSO EXCEPT that portion conveyed to the City of Bakerafield, a Municipal Corporation, by daed racorded December 30, 1976, Book 4999, Page 436, Official Recorde.

Containing an area, after said exceptions, of 65 acres, more or less.

ALSO EXCEPT all oil, gas and other hydrocarbons, and all other minerals of whatever kind or character (all herein collectivaly called "minerals") now known to exist or hereafter discovered (it being intended that the word "minerale" as used herein ehall be defined in the broadest sense of the word and shall include, but not be limited to, oil, gas, other hydrocarbons, and all other minaral substances and products, both matallic and nonmetallic, solid, liquid, or gaseous), which are upon, in, under, or may be produced from said real property all salt water (water containing over 10,000 P.P.M. T.D.S.) which is in, undar, or may be produced from said real property, together with the specific rights enumerated and made a part of therein, all as reserved by Tenneco West, Inc., a Delaware Corporation, in Dead recorded August 31, 1988, Book 6158, Page 1098, Official Records.

PARCEL 39: (KRGW-7 UNIT A) (APN 160-130-03 Ptn.)

That portion of the Wast half and the Southeast guarter of Section 25, Township 30 South, Range 25 East, Mount Diablo Heridian, in the unincorporated area of the County of Kern, State of California, according to the Official Plat thereof, lying Southerly and Southwesterly of the Southwesterly boundary of that certain parcel conveyed to the State of California, for the purpose of a freeway, recorded March 24, 1967, Book 4037, Page 193, Official Records.

Containing an area of 157 acres, more or less.

EXCEPT all oil, gas and other hydrocarbons, and all other minerals of whatever kind or character (all herein collectively called "minerals") now known to exist or hereafter discovered (it being intended that the word "minerals" as used herein shall be defined in the broadest sense of the word and shall include, but not be limited to, oil, gas, other hydrocarbons and all other mineral substances and products, both metallic and nonmetallic, solid, liquid, or gaseous), which are upon, in, under, or may be produced from said real property all selt water (water containing over 10,000 P.P.M. T.D.S.) which is in, under, or may be produced from said real property; together with

NOV 2 1 1995

-24-

the specific rights enumerated and made a part of therein, all as reserved by Tenneco West, Inc., a Delaware Corporation, in Deed recorded August 31, 1988, Book 6158, Page 1098, Official Records.

۰.

PARCEL 40: (KRGW-7 UNIT B) (APN 160-180-04 Ptn.)

That portion of Section 36, Township 30 South, Range 25 East, Mount Diablo Meridian, in the unincorporated area of the County of Kern, State of California, according to the Official Plat thereof, lying Southwesterly of the Southwesterly boundary of that certain parcel conveyed to the State of California, for the purposes of a freeway, recorded March 24, 1967, Book 4037, Page 193, Official Records.

EXCEPT the West half of the Southwest quarter of the Southwest quarter of said Section 36.

Containing an area, after said exception, of 583 acres, more or less.

ALSO EXCEPT all oil, gas and other hydrocarbons, and all other minerals of whatever kind or character (all herein collectively called "minerals") now known to exist or hereafter discovered (it being intended that the word "minerals" as used herein shall be defined in the broadest sense of the word and shall include, but not be limited to, oil, gas, other hydrocarbons, and all other mineral substances and products, both metallic and nonmetallic, solid, liquid, or gaseous), which are upon, in, under, or may be produced from said real property all salt water (water containing over 10,000 P.P.M. T.D.S.) which is in, under, or may be produced from said real property; together with the specific rights enumerated and made a part of therein, all as reserved by Tenneco West, Inc., a Delaware Corporation, in Deed recorded August 31, 1988, Book 6158, Page 1098, Official Records.

PARCEL 41: (KRGW-9 UNIT A) (APN 161-180-12 Ptn.)

That portion of the Northwest quarter of Section 31, Township 30 South, Range 26 East, Mount Diablo Meridian, in the unincorporated area of the County of Kern, State of California, according to the Official Plat thereof, lying Southwesterly of the Southwesterly line of the State Highway, conveyed to the State of California, by deed recorded March 24, 1967, Book 4037, Page 193, Official Records of Kern County.

Containing an area of 6 acres, more or less.

EXCEPT all oil, gas and other hydrocarbons, and all other minerals of whatever kind or character (all herein collectively called "minerals") now known to exist or hereafter discovered (it being intended that the word "minerals" as used herein shall be defined in the broadest sense of the word and shall include, but not be limited to, oil, gas, other hydrocarbons, and all other mineral substances and products, both metallic and nonmetallic, solid, liquid, or gaseous), which are upon, in, under, or may be produced from said real property all salt water (water containing over 10,000 P.P.M. T.D.S.) which is in, under, or may be produced from said real property; together with the specific rights enumerated and made a part of therein, all as reserved by Tenneco West, Inc., a Delaware Corporation, in Deed recorded August 31, 1988, Book 5158, Page 1098, Official Records.

NOV 2 1 1995

-25-

tı

PARCEL 42: (KRGW-11 UNIT A Unit A1) (APN 161-160-02)

All of Section 28, Township 30 South, Range 26 East, Mount Diablo Meridian, in the unincorporated area of the County of Kern, State of California, according to the Official Plat thereof.

EXCEPT the Northwest quarter, the Northwest quarter of the Southwest quarter, the Northwest quarter of the Northeast quarter of the Southwest quarter, and the Northwest quarter of the Southwest quarter of the Southwest quarter of said Section.

Containing an area, after said exception, of 420 acres, more or less.

ALSO EXCEPT all oil, gas and other hydrocarbons, and all other minerals of whatever kind or character (all herein collectively called "minerals") now known to exist or hereafter discovered (it being intended that the word "minerals" as used herein shall be defined in the broadest sense of the word and shall include, but not be limited to, oil, gas, other hydrocarbons, and all other mineral substances and products, both metallic and nonmetallic, solid, liquid, or gaseous), which are upon, in, under, or may be produced from said real property all salt water (water containing over 10,000 P.P.M. T.D.S.) which is in, under, or may be produced from said real property; together with the specific rights enumerated and made a part of therein, all as reserved by Tanneco West, Inc., a Delaware Corporation, in Deed recorded August 31, 1988, Book 6158, Page 1098, Official Records.

PARCEL 43: (KRGW-11 UNIT A Unit A2) (APN 161-180-12 Ptn.)

That portion of the North half of Section 31, Township 30 South, Rango 26 East, Mount Diablo Meridian, in the unincorporated area of the County of Kern, State of California, according to the Official Plat thereof, lying Northeasterly of the Northeasterly line of the State Highway, conveyed to the State of California, by deed recorded March 24, 1967, Book 4037, Page 193, Official Records.

EXCEPT the Northeast quarter of the Northwest quarter of the Northwest quarter, the Northeast quarter of the Northwest quarter, the Northeast quarter of the Southeast quarter of the Northwest quarter, the Northwest quarter of the Northeast quarter, the Northeast quarter of the Northeast quarter and the North half of the South half of the Northeast quarter of said Section.

Containing an area, after said exception, of 135 acres, more or less.

ALSO EXCEPT all oil, gas and other hydrocarbons, and all other minerals of whatever kind or character (all herein collectively called "minerals") now known to exist or hereafter discovered (it being intended that the word "minerals" as used herein shall be defined in the broadest sense of the word and shall include, but not be limited to, oil, gas, other hydrocarbons, and all other mineral substances and products, both metallic and nonmetallic, solid, liquid, or gaseous), which are upon, in, under, or may be produced from said real property all salt water (water containing over 10,000 P.P.M. T.D.S.) which is in, under, or may be produced from said real property; together with the specific rights enumerated and made a part of therein, all as reserved by Tenneco West, Inc., a Delaware Corporation, in Deed recorded August 31, 1988, Book 6158, Page 1098, Official Records.

NOV 2 1 1995

-26-

ħ

PARCEL 44: (KRGW-11 UNIT A Unit A3) (APN 161-180-04)

All of Section 32, Township 30 South, Range 26 East, Hount Diablo Meridian, in the unincorporated area of the County of Kern, State of California, according to the Official Plat thereof.

.

EXCEPT the North half of the South half of the Northwest quarter, the Southwest quarter of the Northwest quarter of the Northeast quarter, the North half of the Northwest quarter, the Northwest quarter of the Northeast quarter of the Northeast quarter, and the North half of the Northwest quarter of the Northeast quarter of said Section.

Containing an area, after said exception, of 480 acres, more or less.

ALSO EXCEPT all oil, gas and other hydrocarbons, and all other minerals of whatever kind or character (all herein collectively called "minerals") now known to exist or hereafter discovered (it being intended that the word "minerals" as used herein shall be defined in the broadest sense of the word and shall include, but not be limited to, oil, gas, other hydrocarbons, and all other mineral substances and products, both metallic and nonmetallic, solid, liquid, or gaseous), which are upon, in, under, or may be produced from said real property all salt water (water containing over 10,000 P.P.M. T.D.S.) which is in, under, or may be produced from said real property; together with the specific rights enumerated and made a part of therein, all as reserved by Tenneco West, Inc., a Delaware Corporation, in Deed recorded August 31, 1988, Book 6158, Page 1098, Official Records.

PARCEL 45: (KRGW-11 UNIT A Unit A4) (APN 161-190-05, 161-190-10, 161-190-09, 161-190-11)

All of Section 33, Township 30 South, Range 26 East, Mount Diablo Meridian, in the unincorporated area of the County of Kern, State of California, according to the Official Plat thereof.

Containing an area of 641 acres, more or less.

EXCEPT all oil, gas and other hydrocarbons, and all other minerals of whatever kind or character (all herein collectively called "minerals") now known to exist or hereafter discovered (it being intended that the word "minerals" as used herein shall be defined in the broadest sense of the word and shall include, but not be limited to, oil, gas, other hydrocarbons and all other mineral substances and products, both metallic and non-metallic, solid, liquid, or gaseous), which are upon, in, under, or may be produced from said real property all salt water (water containing over 10,000 P.P.M. T.D.S.) which is in, under, or may be produced from said real property; together with the specific rights enumerated and made a part of therein, all as reserved by Tenneco West, Inc., a Delaware Corporation, in Desd recorded August 31, 1988, Book 6158, Page 1098, Official Records.

PARCEL 46: (KRGW-13 UNIT A) (APN 160-130-03 Ptn.)

That portion of Section 25, Township 30 South, Range 25 East, Mount Diable Meridian, in the unincorporated area of the County of Kern, State of California, according to the Official Plat thereof, lying Northeasterly of the Northeasterly line of the State Highway, conveyed to the State of California,

NOV 2 1 1995

-27-

a

n

by deed recorded March 24, 1967, Book 4037, Page 193, Official Records of Kern County. .

EXCEPT the Northeast quarter, the Northeast quarter of the Southeast quarter, the Northeast quarter of the Northwest quarter of the Southeast quarter, and the Northeast quarter of the Southeast quarter of the Southeast quarter of said Section.

Containing an area, after said exception, of 215 acres, more or less.

ALSO EXCEPT all oil, gas and other hydrocarbons, and all other minerals of whatever kind or character (all herein collectively called "minerals") now known to exist or hereafter discovered (it being intended that the word "minerals" as used herein shall be defined in the broadest sense of the word and shall include, but not be limited to, oil, gas, other hydrocarbons and all other mineral substances and products, both metallic and nonmetallic, solid, liquid, or gaseous), which are upon, in, under, or may be produced from said real property all salt water (water containing over 10,000 P.P.M. T.D.S.) which is in, under, or may be produced from said real property; together with the specific rights enumerated and made a part of thurein, all as reserved by Tenneco West, Inc., a Delaware Corporation, in Deed recorded August 31, 1988, Book 6158, Page 1098, Official Records.

PARCEL 47: (KRGW-13 UNIT B) (APN 160-180-04)

That portion of Section 36, Township 30 South, Range 25 East, Mount Diablo Meridian, in the unincorporated area of the County of Kern, State of California, according to the Official Plat thereof, lying Northeasterly of the Northeasterly line of the State Highway, conveyed to the State of California, by deed recorded March 24, 1967, Book 4037, Page 193, Official Records.

Containing an area of 25 acres, more or less.

EXCEPT all oil, gas and other hydrocarbons, and all other minerals of whatever kind or character (all herein collectively called "minerals") now known to exist or hereafter discovered (it being intended that the word "minerals" as used herein shall be defined in the broadest sense of the word and shall include, but not be limited to, oil, gas, other hydrocarbons, and all other mineral substances and products, both metallic and nonmetallic, solid, liquid, or gaseous), which are upon, in, under, or may be produced from said real property all salt water (water containing over 10,000 P.P.M. T.D.S.) which is in, under, or may be produced from said real property; together with the specific rights enumerated and made a part of therein, all as reserved by Tenneco West, Inc., a Delaware Corporation, in Deed recorded August 31, 1988, Book 6158, Page 1098, Official Records.

PARCEL 48: (KRGW-15 UNIT A Unit A1) (APN 160-120-12, 160-120-05, 160-120-18, 160-120-25)

That portion of Section 24, Township 30 South, Range 25 East, Mount Diablo Meridian, in the unincorporated area of the County of Kern, State of California, according to the Official Plat thereof, lying Southerly of a line described as follows:

NOV 2 1 1995

-28-

ħ

n

BEGINNING at a point on the East line of said Section 24, distant thereon South 00° 22′ 38" East, 1526.351 feet from the Northeast corner thereof, which point lies on the Northerly boundary line of the Kern River Canal right of way, as hereinafter described; thence along said Northerly boundary line, South 82° 29′ 42" West, 1202.846 feet to the Westerly terminus of the roncrete lined section of said canal; thence South 07° 30 18" East, 100.00 feet; thence along the Southerly boundary of the earthen section of said canal, South 82° 29′ 42" West, 2181.995 feet; thence, leaving said boundary South 39° 25′ 12" West, S76.787 feet; thence South 77° 55′ 12" West, 1400.00 feet, more or less, to a point on the West line of said Section 24, distant thereon 340.00 feet Southerly of the West one-quarter corner thereof. .

EXCEPT that portion of said Section 24 granted to the State of California for freeway purposes by deed, recorded March 24, 1967, Book 4037, Page 193, of said Official Records, more particularly described therein.

ALSO EXCEPT any portion thereof lying Northerly of the Southerly line of the Kern River Canal.

ALSO EXCEPT the Southeast quarter of the Southeast quarter, and the Southeast quarter of the Southwest quarter of the Southeast quarter of said Section 24.

Containing an area, after said exceptions, of 325 acres, more or less.

ALSO EXCEPT all oil, gas and other hydrocarbons, and all other minerals of whatever kind or character (all herein collectively called "minerals") now known to exist or hereafter discovered (it being intended that the word "minerals" as used herein shall be defined in the broadest sense of the word and shall include, but not be limited to, oil, gas, other hydrocarbons and all other mineral substances and products, both metallic and nonmetallic, solid, liquid, or gaseous), which are upon, in, under, or may be produced from said real property all salt water (water containing over 10,000 P.P.M. T.D.S.) which is in, under, or may be produced from said real property; together with the specific rights enumerated and made a part of therein, all as reserved by Tenneco West, Inc., a Delaware Corporation, in Deed recorded August 31, 1988, Book 6158, Page 1098, Official Records.

PARCEL 49: (KRGW-15 UNIT & Unit A3) (APN 161-100-25)

All that portion of Section 19, Township 30 South, Range 26 East, Mount Diablo Meridian, in the unincorporated area of the County of Kern, State of California, according to the Official Plat thereof, lying Southerly of the Southerly line of the Kern River Canal, as said canal is described in deed, recorded December 30, 1976, Book 4999, Page 431, Official Records.

EXCEPT the South half of the South half of the South half, and the Northwest quarter of the Southwest quarter of the Southwest quarter of said Section 19.

Containing an area, after said exception, of 408 acres, more or less.

NOV 2 1 1995

-29-

ALSO EXCEPT all oil, gas and other hydrocarbons, and all other minerals of whatever kind or character (all herein collectively called "minerals") now known to exist or hereafter discovered (it being intended that the word "minerals" as used herein shall be defined in the broadest sense of the word and shall include, but not be limited to, oil, gas, other hydrocarbons, and all other mineral substances and products, both metallic and nonmetallic, solid, liquid, or gaseous), which are upon, in, under, or may be produced from said real property all aslt water (water containing over 10,000 P.P.M. T.D.S.) which is in, under or may be produced from said real property; together with the specific rights enumerated and made a part of therein, all as reserved by Tenneco West, Inc., a Delaware Corporation, in Deed recorded August 31, 1988, Book 6158, Page 1098, Official Records.

PARCEL 50: (KRGW-15 UNIT A Unit A4) (APN 161-100-13)

All that portion of Section 20, Township 30 South, Range 26 East, Mount Diablo Meridian, in the unincorporated area of the County of Kern, State of California, according to the Official Plat thereof, lying Southerly of the Southerly line of the Kern River Canal, as said canal is described in deed, recorded December 30, 1976, Book 4999, Page 431, Official Records.

EXCEPT the South half of the Southeast guarter, the Southeast guarter of the Northwest guarter of the Southeast guarter, the South half of the Northeast guarter of the Southeast guarter, the South half of the Southeast guarter, the North half of the Southeast guarter of the Southeast guarter, and the Northeast guarter of the Southeast guarter of the Southwest guarter of said Section 20.

Containing an area, after said exception, of 457 acres, more or less.

ALSO EXCEPT all oil, gas and other hydrocarbons, and all other minerals of whatever kind or character (all herein collectively called "minerals") now known to exist or hereafter discovered (it being intended that the word "minerals" as used herein shall be defined in the broadest sense of the word and shall include, but not be limited to, oil, gas, other hydrocarbons, and all other mineral substances and products, both metallic and nonmetallic, solid, liquid, or gaseous), which are upon, in, under, or may be produced from said real property all salt water (water containing over 10,000 P.P.M. T.D.S.) which is in, under, or may be produced from said real property; together with the specific rights enumerated and made a part of therein, all as reserved by Tenneco West, Inc., a Delaware Corporation, in Deed recorded August 31, 1988, Bock 6158, Page 1098, Official Records.

PARCEL 51: (KRGW 15 UNIT A Unit A2) (APN 161-090-07)

All that portion of Section 17, Township 30 South, Range 26 East, Mount Diablo Meridian, in the unincorporated area of the County of Kern, State of California, according to the Official Plat thereof, lying Southerly of the Southerly line of the Kern River Canal, as said canal is described in Grant Deed, recorded December 30, 1976, Book 4999, Page 431, Official Records.

Containing an area of 155 acres, more or less.

NOV 2 1 1995

-30-

q

п

EXCEPT all oil, gas and other hydrocarbons, and all other minerals of whatever kind or character (all herein collectively called "minerals") now known to exist or hereafter discovered (it being intended that the word "minerals" as used herein shall be defined in the broadest sense of the word and shall include, but not be limited to, oil, gas, other hydrocarbons, and all other mineral substances and products, both metallic and nonmetallic, solid, liquid, or gaseous), which are upon, in, under, or may be produced from said real property all salt water (water containing over 10,000 P.P.M. T.D.S.) which is in, under, or may be produced from said real property; together with the specific rights enumerated and made a part of therein, all as reserved by Tenneco West, Inc., a Delaware Corporation, in Deed recorded August 31, 1988, Book 6158, Page 1098, Official Records.

PARCEL 52: (KRGW-17 UNIT A Unit A1) (APN 160-070-06, 160-070-20, 160-070-14, 160-070-22, 160-070-19)

Section 13, Township 30 South, Range 25 East, Mount Diablo Meridian, in the unincorporated area of the County of Kern, State of California, according to the Official Plat thereof.

EXCEPT the South half of the Southeast quarter of said Section 13.

ALSO EXCEPT the South 1000 feet of the West 1000 feet of the Southwest quarter of the Northwest quarter of said Section 13, containing an area, after said exception, of 540 acres, more or less.

ALSO EXCEPT all oil, gas and other hydrocarbons, and all other minerals of whatever kind or character (all herein collectively called "minerals") now known to exist or hereafter discovered (it being intended that the word "minerals" as used herein shall be defined in the broadest sense of the word and shall include, but not be limited to, oil, gas, other hydrocarbons, and all other mineral substances and products, both metallic and nonmatallic, solid, liquid, or gaseous), which are upon, in, under, or may be produced from said real property all salt water (water containing over 10,000 P.P.M. T.D.S.) which is in, under, or may be produced from said real property; togather with the specific rights enumerated and made a part of therein, all as reserved by Tenneco West, Inc., a Delaware Corporation, in Deed recorded August 31, 1988, Book 6158, Page 1098, Official Records.

PARCEL 53: (KRGW 17 UNIT A Unit A2) (APN 160-120-17)

The Northwest quarter of the Northwest quarter and the West half of the West half of the Northeast quarter of the Northwest quarter of Section 24, Township 30 South, Range 25 East, Nount Diablo Meridian, in the unincorporated area of the County of Kern, State of California, according to the Official Plat thereof, containing an area of 50 acres, more or less.

EXCEPT all oil, gas and other hydrocarbons, and all other minerals of whatever kind or character (all herein collectively called "minerals") now known to exist or hereafter discovered (it being intended that the word "minerals" as used herein shall be defined in the broadest sense of the word and shall include, but not be limited to, oil, gas, other hydrocarbons, and all other mineral substances and products, both metallic and nonmetallic, solid, liquid, or gaseous), which are upon, in, under, or may be produced from said real property all salt water (water containing over 10,000 P.P.N. T.D.S.)

NOV 2 1 1995

-31-

### **First American Title**

ta i

n

. . . . . .

which is in, under, or may be produced from said real property; together with the specific rights enumerated and made a part of therein, all as reserved by Tenneco West, Inc., a Delaware Corporation, in Deed recorded August 31, 1988, Book 6158, Page 1098, Official Records.

PARCEL 54: (KRGW-17 UNIT A Unit A3) (APN 161-090-10, 161-090-01)

The North half of Section 18, Township 30 South, Range 26 East, Mount Diablo Meridian, in the unincorporated area of the County of Kern, State of California, according to the Official Plat thereof.

EXCEPT the Easterly 1700 feet of the South half of the South half of the Northwest quarter, the South half of the South half of the Northeast quarter, the Easterly 900 feet of the Northeast quarter of the Northeast quarter, and the Easterly 900 feet of the North half of the Southeast quarter of the Northeast quarter of said Section 18, containing an area, after said exception, of 222 acres, more or less.

ALGO EXCEPT all oil, gas and other hydrocarbons, and all other minerals of whatever kind or character (all herein collectively called "minerals") now known to exist or hereafter discovered (it being intended that the word "minerals" as used herein shall be defined in the broadest sense of the word and shall include, but not be limited to, oil, gas, other hydrocarbons and all other mineral substances and products, both metallic and nonmetallic, solid, liquid, or gaseous), which are upon, in, under, or may be produced from said real property all ealt water (water containing over 10,000 P.P.M. T.D.S.) which is in, under, or may be produced from said real property; together with the specific rights enumerated and made a part of therein, all as reserved by Tenneco West, Inc., a Delaware Corporation, in Deed recorded August 31, 1988, Book 6158, Page 1098, Official Records.

PARCEL 55: (KRGW-19 UNIT A Unit A1 and UNIT B) (APN 160-010-12, 160-010-14, 160-010-24, 160-010-13, 160-010-26, 160-010-17)

The South half of Section 1, Township 30 South, Range 25 East, Mount Diable Meridian, in the unincorporated area of the County of Kern, State of California, according to the Official Plat thereof.

EXCEPT that portion conveyed to the Kern County Water Agency, a political subdivision of the State of California, for the Cross Valley Canal by FINAL ORDER OF CONDEMNATION, SUPERIOR COURT OF KERN COUNTY, Case Number 126302; a certified copy thereof was recorded December 1, 1981, Book 5421, Page 1531, Official Records.

Containing an area, after said exception, of 306 acres, more or less.

ALSO EXCEPT all oil, gas and other hydrocarbons, and all other minerals of whatever kind or character (all herein collectively called "minerals") now known to exist or hereafter discovered (it being intended that the word "minerals" as used herein shall be defined in the broadest sense of the word and shall include, but not be limited to oil, gas, other hydrocarbons, and all other mineral substances and products, both metallic and nonmetallic, solid, liquid, or gaseous), which are upon, in, under, or may be produced from said real property all salt water (water containing over 10,000 P.P.M. T.D.8.)

NOV 2 1 1995

-32-

η

n

which is in, under, or may be produced from said real property; together with the specific rights enumerated and made a part of therein, all as reserved by Tenneco West, Inc., a Delaware Corporation, in Deed recorded August 31, 1988, Book 6158, Page 1098, Official Records.

PARCEL 56: (KRGW-19 UNIT A Unit A2) (APN 160-060-17, 160-060-04, 160-060-21, 160-060-20, 160-060-06, 160-060-18, 160-060-19, 160-060-15, 160-060-07, 160-060-09)

Section 12, Township 30 South, Range 25 East, Mount Diablo Meridian, in the unincorporated area of the County of Kern, State of California, according to the Official Plat thereof.

EXCEPT the South half of the Southwest quarter of said Section, containing an area, after said exception, of 561 acres, more or less.

ALSO EXCEPT all oil, gas and other hydrocarbons, and all other minerals of whatever kind or character (all herein collectively called "minerals") now known to exist or hereafter discoverad (it being intended that the word "minerals" as used herein shall be defined in the broadest sense of the word and shall include, but not be limited to, oil, gas, other hydrocarbons, and all other mineral substances and products, both metallic and nonmetallic, solid, liquid, or gaseous), which are upon, in, under, or may be produced from said real property all salt water (water containing over 10,000 P.P.H. T.D.S.) which is in, under, or may be produced from said real property; together with the specific rights enumerated and made a part of therein, all as reserved by Tenneco West, fino., a Delaware Corporation, in Deed recorded August 31, 1988, Book 6158, Page 1098, Official Records.

PARCEL 57: (KRGW-19 UNIT A Unit A3) (APN 161-040-20, 161-040-02, 161-040-09, 161-040-10, 161-040-11)

That portion of Section 7, Township 30 South, Range 26 East, Mount Diablo Meridian, in the unincorporated area of the County of Kern, State of California, according to the Official Plat thereof, lying Southwesterly of tha Southwesterly line of the Southern Pacific Railroad Asphalto Branch, se granted to SOUTHERN PACIFIC RAILROAD COMPANY, a Corporation, by deed, recorded October 21, 1893, Book 47, Page 356 of Deeds, Records of said County.

Containing an area of 637 acres, more or less.

EXCEPT all oil, gas and other hydrocarbons, and all other minerals of whatever kind or character (all herein collectively called "minerals") now known to exist or hereafter discovered (it being intended that the word "minerals" as used herein shall be dafined in the broadest sense of the word and shall include, but not be limited to, oil, gas, other hydrocarbons, and all other mineral substances and products, both metallic and nonmetallic, solid, liquid, or gaseous), which are upon, in, under, or may be produced from said real property all salt water (water containing over 10,000 P.P.M. T.D.S.) which is in, under, or may be produced from said real property; together with the specific rights enumerated and made a part of therein, all as reserved by Tenneco West, Inc., a Delaware Corporation, in Deed recorded August 31, 1988, Book 6158, Page 1098, Official Records.

NOV 2 1 1995

-33-

h

n

PARCEL 58: (KRGW-30 UNIT A and UNIT B) (APN 161-030-23, 161-030-08, 161-030-24)

That portion of the South half of Section 6, Township 30 South, Range 26 East, Nount Diablo Meridian, in the unincorporated area of the County of Kern, State of California, according to the Official Plat thereof, lying Southwestarly of the Southwesterly line of the Southern Pacific Railroad Asphalto Branch, as granted to the SOUTHERN PACIFIC RAILROAD COMPANY, a Corporation, by deed, recorded October 21, 1893, Book 47, Page 356 of Deeds.

111

.

•...

EXCEPT that portion conveyed to the Kern County Water Agency, a political subdivision of the State of California, for the Cross Valley Canal by FINAL ORDER OF CONDEMNATION, SUPERIOR COURT OF KERN COUNTY, Case Number 126302; a certified copy thereof was recorded December 1, 1981, Book 5421, Page 1531, Official Records.

Containing an area, after said exception, of 166 acres, more or less.

ALSO EXCEPT all oil, gas and other hydrocarbons and all other minerals of whatever kind or character (all herein collectively called "minerals") now known to exist or hereafter discovered (it being intended that the word "minerals" as used herein shall be defined in the broadest sense of the word and shall include, but not be limited to, oil, gas, other hydrocarbons, and all other mineral substances and products, both metallic and nonmetallic, solid, liquid, or gaseous), which are upon, in, under, or may be produced from asid real property all salt water (water containing over 10,000 P.P.M. T.D.S.) which is in, under, or may be produced from said real property; together with the specific rights enumerated and made a part of therein, all as reserved by Tenneco West, Inc., a Delawara Corporation, in Deed recorded August 31, 1988, Book 6158, Page 1098, Official Records.

PARCEL 59: (XWB-4-B) (APN 160-070-28)

The South 1000 feet of the West 1000 feet of the Southwest quarter of the Northwest quarter of Section 13, Township 30 South, Range 25 East, Mount Diablo Meridian, according to the Official Plat thereof, containing an area of 23 acres, more or less.

PARCEL 60: (KWB-5-A)

UNIT A (APN 160-070-10)

The North 383 feet of the West 415 feet of Section 14, Township 30 South, Range 25 East, Mount Diablo Meridian, according to the Official Plat thereof, containing an area of 3.67 acres, more or less.

UNIT B (APN 160-010-40, 160-010-38, 160-010-43)

That portion of the East 5000 fast of the North half of Section 1, Township 30 South, Range 25 East, Mount Diablo Meridian, according to the Official Plat thereof, lying Southerly of the Northerly line of the Pionser Canal Easement as described in PARCEL C, P-O Canal Easement Deed, recorded December 6, 1978, Book 5159, Page 2217, Official Records of said County, containing an area of 8.37 acres, more or less.

NOV 2 1 1995

-34-

a,

n

UNIT C (APN 161-030-42)

That portion of the Northwest quarter of Section 6, Township 30 South, Range 26 East, Mount Diablo Meridian, according to the Official Plat thereof, lying Southerly of the Northerly line of the Pioneer Canal Easement as described in PARCEL C, P-O Canal Easement Deed, recorded December 6, 1978, Book 5159, Page 2217, Official Records of said County.

1 1 1

•

EXCEPTING THEREFROM that portion of said Northwest quarter lying Northeasterly of the Southwesterly property line of the Southern Pacific Railroad Asphalto Branch, as granted to the SOUTHERN PACIFIC RAILROAD COMPANY, a Corporation, by Deed, recorded October 21, 1893, Book 47, Page 356 of Deeds, records of said County, containing an area, after said exception, of 3.25 acres, more or less.

UNIT D (APN 160-010-41)

The South 1176.00 fest of the West 165.00 fest of the Northwest quarter of Section 1, Township 30 South, Range 25 East, Hount Diablo Meridian, according to the Official Plat thereof, containing an area of 4.45 acres, more or less.

PARCEL 61: (KRGW-29)

UNIT A (APN 161-040-26, 161-040-13)

That portion of the West half of the West half of Section 8, Township 30 South, Range 26 East, Mount Diablo Meridian, according to the Official Plat thereof, lying Southerly of the Southwesterly property line of the Southern Pacific Railroad Asphalto Branch, as said railroad is described in deed, recorded October 21, 1893, Book 47, Page 356, Deeds, records of Kern County.

EXCEPTING THEREFROM the Southerly 820 feet of the Southwest quarter of the Southwest quarter of said Section 8, as granted to the CITY OF BAKERSFIELD, a Municipal Corporation, by deed, recorded December 30, 1976, Book 4999, Page 436, Official Records.

SUBJECT TO all exceptions, reservations, terms, conditions, covenants, and restrictions contained and recited in that certain oil, gas, and/or mineral interest assignment and conveyance from TENNECO WEST, INC., to TENNECO OIL COMPANY, recorded November 18, 1988 in Book 6183, Page 1167, Official Records of said County.

Containing an area, after said exception, of 73 acres, more or less.

PARCEL 62: (KRGW-35-B) (APN 408-120-06, 408-120-07)

The North half of Section 31, Township 29 South, Range 26 East, Mount Diablo Meridian, in the unincorporated area of the County of Kern, State of California, according to the Official Plat thereof.

EXCEPT THEREFROM that portion conveyed to ROSEDALE RIO BRAVO WATER STORAGE DISTRICT by Deed, recorded December 22, 1975, Book 4930, Page 1621, Official Records, more particularly described as that portion of the Northeast quarter of the Northeast quarter of said Section, described as follows:

NOV 2 1 1995

-35-

n

BEGINNING at the Northeast Corner of said Section 31; thence along the North line of said Section 31, North 89° 22' 34" West, 225.00 feet; thence leaving said North line South 0° 31' 27" West, 73.70 feet; thence South 46° 16' 34" East, 200.69 feet; thence South 64° 06' 38" East, 87.10 feet to the East line of said Section 31; thence along said East line North 0° 31' 27" East, 248.00 feet to the Point of Beginning.

•

ø

Containing an area, after said exceptions, of 321 acres, more or loss.

ALSO EXCEPT all of the minerals and mineral ores of every kind and character now known to exist of hereafter discovered upon, within, or underlying said land or that may be produced therefrom, including, limiting the generality of the foregoing, all oil, natural gas and hydrocarbon substances, geothermal steam, brines and minerals in solution, and sand, gravel and aggregates, and products derived therefrom, together with the exclusive and perpetual right of Southern Pacific Company, a Corporation of the State of Delaware, its successore and assigna, or ingress and egress in, upon, or over said property to explore and prospect for, extract, develop, save, convey, store, refine, process, and remove the same and to make such use of said property and the surface thereof as is necessary or useful in connection therewith, which use may include the sinking, boring, digging or drilling of wells, shafts or tunnels, excevating; open pit mining and constructing, maintaining and removing roads, ways, pipelines, pole lines, tanks, buildings, structures and facilities as granted to BRAVO OIL COXPANY, a Corporation of the State of Texas, recorded December 29, 1965, Book 3906, Page 30, Official Records.

PARCEL 63: (KRGW-34-C) (APN 104-240-44)

The South half of Section 25, Township 29 South, Range 25 East, Mount Diablo Meridian, in the unincorporated area of the County of Kern, State of California, according to the Official Plat thereof.

EXCEPT THEREFROM that portion conveyed to ROSEDALE RIO BRAVO WATER STORAGE DISTRICT, by Deed recorded December 22, 1975, Book 4930, Page 1621, Official Records, described as that portion lying within the South half of the South half of said Section 25, described as follows:

BEGINNING at the Southwest corner of said Section 25; thence along the West line of said Section 25 North 01° 07' 07" East, 323.00 feet; thence South 89° 10' 11" East, 1171.33 fast; thence North 00° 49' 49" East, 127.00 feet; thence South 89° 10' 11" East, 1105.90 feet; thence North 00° 49' 49" East 95.00 feet; thence South 89° 10' 11" East 385.53 feet; thence South 89° 09' 24" East, 679.59 fast; thence North 00° 50' 36" East, 170.00 feet; thence South 89° 09' 24" East, 1983.75 feet to the East line of said Section 25; thence along said East line South 00° 44' 41" Weat 715.00 feet to the Southeast corner of said Section; thence along the South line of said Section North 89° 09' 24" Weat, 2664.51 feet; thence continuing along said South line North 89° 10' 11" West 2664.32 feet to the Point of Beginning.

Containing an area, after said exception, of 258 acres, more or less.

NOV 2 1 1995

-36-

n

ALSO EXCEPT all of the minerals and mineral ores of every kind and character now known to exist of hereafter discovered upon, within or underlying said land or that may be produced therefrom, including, limiting the generality of the foregoing, all oil, natural gas and hydrogarbon substances, geothermal steam, brines and minerals in solution, and sand, gravel and aggregates, and products derived therefrom, together with the exclusive and perpetual right of Southorn Pacific Company, a Corporation of the State of Delaware, its successors and assigns, or ingress and egress in, upon or over said property to explore and prospect for, extract, develop, mave, convey, store, refine, process, and remove the same and to make such use of said property and the surface thereof as is necessary or useful in connection therewith, which use may include the sinking, boring, digging or drilling of wells, shafts or tunnels, excavating, open pit mining and constructing, maintaining and removing roads, ways, pipelines, pole lines, tanks, buildings, structures and facilities as granted to BRAVO OIL COMPANY, a Corporation of the State of Texas, recorded December 29, 1965, Book 3906, Page 30, Official Records.

EXCEPTING AND RESERVING THEREFROM a perpetual easement and right of way to construct, operate, and maintain a State Highway over, through, and across those portions of the hereinabove described Sections 1, 11, 12, 13, 14, 23, 24, 25, 35, and 36, Township 30 South, Range 25 East, Mount Diablo Meridian, according to the Official Plat thereof, included within the lines of the parcels of land described in deads to the State of California, recorded December 15, 1934, Book 547, Page 56; recorded August 22, 1935, Book 596, Page 34; recorded May 20, 1977, Book 5028, Page 2074; and recorded May 20, 1977, Book 5028, Page 2077, all of Official Records of Kern County. (Affects Parcels 22, 32, 33, 37, 38, 40, 46, 48, 52, 55, 56, and 59).

ALSO EXCEPTING AND RESERVING THEREFROM a perpetual easement and right of way to construct, operate, and maintain a State Highway over, through, and across those portions of the hereinabove described Sections 34, 35, and 36, Township 30 South, Range 25 East, Mount Diablo Maridian, according to the Official Plat thereof, included within the lines of the parcels of land described in deeds to the State of California, recorded January 15, 1937, Book 683, Page 74, and recorded January 2, 1964 in Book 3677, Page 293, both of Official Records of Kern County. (Affects Parcels 21, 22 and 40).

ALSO EXCEPTING AND RESERVING THEREFROM a perpetual easement and right of way to construct, operate, and maintain a State Highway over, through, and across the South 30 feet of the hereinabove described Sections 32 and 33, Township 30 South, Range 26 East, Nount Diable Meridian, according to the Official Plat thereof. (Affects Parcels 44 and 45).

Bearings and distances used in the above description are based on the California Coordinate System, Zone V, 1927.



NOV 2 1 1995

-37-

The Department of Water Resources, State of California, hereby (1) reserves to itself title to one-half of the La Hacienda Program Water and one-half of the Berrenda Mesa Demonstration Program Water; and (2) grants to Kern County Water Agency one-half of the La Hacienda Program Water, one-half of the Berrenda Mesa Demonstration Program Water, all of the 1995 water, and all other water on, in, or under the real property which has not been reserved to the State herein. "Berrenda Mesa Demonstration Program Water" shall mean 2,532 acre of escrow on the property as part of the 1990 Berrenda Mesa Demonstration Program. "La Hacienda Program Water" shall mean 2,532 acre that has not been extracted by the State before the close of the groundwater purchased before the close of escrow of the 98,005 acre-feet of the groundwater purchased by the State from the Kern County Water Agency, and the Kern County Water Agency from La Hacienda, Inc., in 1991. "1995 Mater" shall mean all water on, in, or under the real property upon closing that was delivered to and spread upon the real property at any time during 1995 by or for the Kern County Water Agency or its member units or the members of the Kern Water Bank Authority. (Does Not Affect Parcels 62 and 63).

1 ~

1

-38-

**First American Title** 

л

Subject to special assessments, if any, restrictions, reservations, and easements of record.

The Director of Water Resources has determined that the said real property was acquired for State water development purposes, is no longer needed, and is not now being used for water development purposes.

The conveyance is executed pursuant to the authority vested in the Director of Water Resources by law.

1995. 13 December Dated STATE OF CALIFORNIA DEPARTMENT OF WATER RESOURCES APPROVED David N. Kennedy DIRECTOR OF WATER RESOURCES Assistant Chief

## STATE OF CALIFORNIA COUNTY OF SACRAMENTO \$ SS.

On <u>Dec. 13</u>, 19<u>95</u>, before me, <u>Roberta E. Clemens</u> personally appeared <u>DAVID</u> <u>N. KENNEDY</u> personally known to me (or proved to me on the basis of satisfactory evidence) to be the person(b) whose name(b) is/ we subscribed to the within instrument and acknowledged to me that he/ge/they executed the same in his/her/their authorized capacity(he), and that by his/her/their signature(e) on the instrument the person(h), or the entity upon

behalf of which the personial acted, executed the instrument.

WITNESS my hand and official scal.

(Scal)

Clemer



NOTARY PUBLIC IN AND FOR THE STATE OF CALIFORNIA

DWR 618-SP (Rev 12/92)

Page \_\_\_\_\_\_

	First	American	Title
--	-------	----------	-------

1 (8 1)    2 	
	•
n	I HEREBY CERTIFY UNDER PENALTY OF PERJURY THAT THE NOTARY SEAL OF
	ROBERTA E. CLEMENS AFFIXED TO THE WITHIN DOCUMENT, WHILE NOT BEING PHOTOGRAPHICALLY REPRODUCIBLE, CAN BE READ. I FURTHER CERTIFY THAT THE SAID NOTARY COMMISSION EXPIRES ON JANUARY 19, 1998
	THAT THE SAID NOTARY COMMISSION EXTINES ON <u>SANAART 19, 1995</u> THE NOTARY BOND AND COMMISSION IS FILED IN <u>BACRAMENTO</u> COUNTY. PLACE OF EXECUTION <u>SACRAMENTO, CA.</u>
	DATEDECEMBER_13, 1995

.

CHICAGO TITLE CO. BY Maule Mobly BY MARILYN MOBLEY, ESCROW

**First American Title** 

# CERTIFICATE OF ACCEPTANCE GOVERNMENT CODE SECTION 26281

i u iji

1.1

2

THIS IS TO CERTIFY that the Kern County Water Agency hereby accepts for public purposes, the within document and consents to the recordation thereof.

IN WITNESS WHEREOF, I have hereunto set my hand this (1999)

day of <u>August</u>, 1996.

1 III II II I

Ш

PAM BOSWORTH, Secretary to the Board

of Directors, Kern County Water Agency

[Seal]

11. Exception\_14\_0196102058\_CCR

# **ATTACHMENT**

Attached is the document you (or someone on your behalf) requested. As required by Section 12956.1(b)(1) of the California Government Code, please take note of the following:

"If the document contains any restriction based on race, color, religion, sex, sexual orientation, familial status, disability, handicap, national origin, genetic information, gender, gender identity, gender expression, source of income (as defined in California Government Code § 12955(p)) or ancestry, that restriction violates state and federal fair housing laws is void, and may be removed pursuant to Section 12956.2 of the Government Code. Lawful restrictions under state and federal law on the age of occupants in senior housing or housing for older persons shall not be construed as restrictions based on familial status." **First American Title** 

6

n

RECORDING REQUESTED BY: CHICAGO TITLE CO. ESCROW NO. B (23002- mm. RECORDING/REQUESTED BY/

AND MAIL TO:

KERN COUNTY WATER AGENCY POST OFFICE BOX 58 BAKERSFIELD, CALIFORNIA 93302-0058

EXEMPT FROM RECORDING FEE PURSUANT TO GOVERNMENT CODE SECTION 27383 James Maples Assessor-Recorder Kern County Official Records PATTI Pages: 57 8/09/1996 12 00:00

# DOCUMENT #:0196102058



Stat Types i

Fees Taxes Other TOTAL PAID

DECLARATION OF COVENANTS CONDITIONS & RESTRICTIONS

This Declaration is made this <u>14th</u> day of <u>Dec</u>, <sup>1995</sup> by the KERN WATER BANK AUTHORITY, a California Joint Powers Authority ("KWBA") for the benefit of the KERN COUNTY WATER AGENCY, a California public agency ("Agency").

WHEREAS, KWBA and Agency have entered into a Transfer and Exchange Agreement, dated December <u>13</u>, 1995, which at Section 3 provides for execution and recording of this Declaration upon the Agency transferring the Real Property described at Exhibit B to KWBA.

NOW, THEREFORE, KWBA DOES HEREBY PROVIDE THIS DECLARATION OF COVENANTS, CONDITIONS & RESTRICTIONS:

1.0 Definitions: The following definitions shall apply to this Declaration:

(a) <u>"Agency Basic Contract Member Units"</u>: shall mean those member units that entered into long-term water supply contracts with the Agency prior to January 1, 1996, for an entitlement to a portion of the State Water Project furnished to the Agency annually by the State of California pursuant to the Agency's November 15, 1963 water supply contract with the State of California and any amendments thereto.

(b) <u>"Agency Non-Basic Member Units</u>": shall mean any member units of the Agency other than Agency Basic Contract Member Units.

(c) <u>"Agency Member Units"</u>: shall mean member units of the Agency as that term is defined in Section 2(g) of the Kern County Water Agency Act, California Statutes 1961, Chapter 1003, as amended.

Ð

n

(d) <u>"Member Entities"</u>: shall mean those entities that have become members of the Kern Water Bank Authority by executing the Joint Powers Agreement for the Kern Water Bank Authority, and their successors and assigns that become members.

(c) <u>"Project"</u>: shall mean the Project described in Article V of the Joint Powers Agreement for the Kern Water Bank Authority.

(f) <u>"Property"</u>: shall mean the approximately 19,890 acres of real property together with all improvements thereon located within Kern County, California, more fully described in Exhibit A attached hereto and incorporated herein by reference.

(g) <u>"SWP Agricultural Contractors"</u>: for purposes of this Declaration shall mean the following State Water Project contractors: County of Kings; Dudley Ridge Water District; Empire West Side Irrigation District; Kern County Water Agency; Oak Flat Water District; and Tulare Lake Basin Water Storage District.

(h) <u>"SWP Urban Contractors"</u>: shall mean every State Water Project contractor other than the SWP Agricultural Contractors.

2.0 <u>General - Property Benefitted & Burdened By Declaration</u>: It is the intent of the parties that each restraint or restriction relating to the use, repair, maintenance or improvement of the Property shall constitute a covenant running with the land, binding upon all successive owners of all or any portion of the Property. Such covenants shall be for the benefit of the land of Agency as described in Exhibit A, and shall burden the Property described in Exhibit B.

## 3.0 Use Of Property:

3.1 The annual consumptive use of groundwater upon any of the Property by KWBA, any successor in interest to KWBA, or any transferee of any interest in the Property, shall be limited to 0.3 acre feet per acre; provided however, that KWBA, any successor in interest thereto, or any transferee of any interest in any of the Property may make arrangements for additional supplies, which may include water banked by KWBA and/or its Member Entities. In the event of a breach of the restrictions provided for in this Section. Agency shall have the rights and remedies provided for in Section 3.6.

3.2 Neither the whole, nor any part, nor any interest in the property described in Exhibit C, may be sold, transferred, leased, subleased, assigned, conveyed or encumbered without the express prior written consent of Agency Board of Directors, provided that (i) Agency shall not unreasonably withhold such consent; and (ii) upon consultation with the Agency, such property may be encumbered as a bona fide security for improvements upon this Property used for water banking purposes and such restrictions on transfer shall not apply to any transfere upon or deed in lieu of foreclosure of such permitted encumbrance or be binding upon any transfere pursuant to or in lieu of foreclosure or upon

such transferee's successors and assigns. In no event shall withholding of consent of the Agency be deemed unreasonable if Agency determines that the property involved can be used economically for groundwater storage and recovery for agricultural water use in Kern County, If Agency so determines, and KWBA disputes such determination, the matter shall be resolved by arbitration in accordance with the provisions of Title 9 (commencing with Section 1280) of Part 3 of the California Code of Civil Procedure. In determining whether the property affected can be economically used for groundwater storage and recovery for agricultural use in Kem County, the arbitrator shall not consider the possible economic returns from any other potential uses of the property. If the arbitrator determines that the property affected can not be used economically for such purpose, and KWBA thereafter elects to dispose of such property, Agency shall have a right of first refusal to purchase or lease such property on the same terms and conditions as those provided for in the proposed sale or lease. Any offer, acceptance, or agreement for such sale or lease by KWBA with a third party must state in writing that it is subject to such rights of Agency. KWBA shall serve written notice on Agency of the terms of such proposed sale or lease, and or any material amendments or modifications of such terms. Agency shall have 90 days after receipt of written notice of the terms of such sale or lease, or of any material amendments or modifications of such terms, whichever is later, to exercise such right of first refusal. In the event of a breach of the restrictions provided for in this Section, Agency shall have the rights and remedies specified in Section 3.6.

3.3 The property described in Exhibit D may be sold, transferred, leased, sublepsed, assigned, conveyed or encumbered; provided that all of the net proceeds from such disposition shall be used solely for the development, operation (including purchase of water) or maintenance of the Project, including any amortization of indebtedness incurred for such development, operation or maintenance, unless (i) substantially all the property described at Exhibit C has been or is being disposed of because it has been determined by the Agency or an arbitrator in accordance with the procedure set forth in Section 3.2 that the property described in Exhibit C can not be used economically for groundwater storage and recovery for agricultural water used in Kern County, or (ii) otherwise agreed to in writing by the Agency. In the event of a breach of the restrictions provided for in this Section, Agency shall have the rights and remedies provided for in Section 3.6.

3.4 The property described in Exhibit E may be sold, transferred, leased, subleased, assigned, conveyed or encumbered; provided that all of the net proceeds from such disposition shall be used solely for the development, operation (including purchase of water) or maintenance of the Project, including any amortization of indebtedness incurred for such development, operation or maintenance, unless (i) substantially all the property described at Exhibit C has been or is being disposed of because it has been determined by the Agency or an arbitrator in accordance with the procedure set forth in Section 3.2 that the property described in Exhibit C can not be used economically for groundwater storage and recovery for agricultural water used in Kern County, or (ii) otherwise agreed to in writing by the Agency. In the event that any of the property described in Exhibit E is sold, transferred, or eonveyed, and KWBA does not retain and reserve a fee interest or a permanent exclusive easement, to

each of the well sites located thereon described in Exhibit F, together with any pumps or motors or other equipment used in connection with such wells, Agency shall have and is hereby granted an option (the "Option") to purchase such property at the fair market value. Agency may exercise the Option only if KWBA attempts to sell, transfer or convey any property listed on Exhibit E without retaining and reserving the well sites located thereon listed on Exhibit F. The Option shall be exercised by the Agency providing written notice to KWBA of the exercise of such option within 30 days of Agency's receipt of written notice from KWBA or any record owner of title to such property of a proposed sale, conveyance or transfer. Within 90 days of the date the parties agree as to the fair market value of the Property or within 90 days of the date of the appraisal provided for below, whichever is earlier, Agency and the owner of such property shall enter into the purchase agreement attached hereto as Exhibit G. The purchase price for such property shall be the fair market value of the property. In the event that the parties can not agree to the fair market value of the property within 30 days after the exercise of the Option, the parties shall select an M.A.I. appraiser to appraise the property. Each party shall pay one-half of the cost of such appraisal. In the event that the parties do not agree upon an appraiser within 45 days after the exercise of the Option, each party shall name an appraiser, and those appraisers shall jointly name an appraiser to appraise such property. In no event shall KWBA consummate more than three transfers or other transactions subject to this section without retaining the rights to such well sites.

3.5 KWBA may request that Agency make property which is subject to the restrictions contained in 3.2, subject instead to the provisions of 3.3. Such modification shall be subject to the written consent of the Agency; provided. Agency shall not unreasonably withheld such consent. If the Agency so determines, and KWBA disputes such determination, the matter shall be resolved by arbitration in accordance with the provisions of Title 9 (commencing with Section 1280) of Part 3 of the California Code of Civil Procedure. In the event the Agency so consents, Agency and KWBA shall promptly execute, acknowledge and record an appropriate amendment to this Declaration containing such modification.

3.6 In the event that KWBA, or any successor in interest to KWBA, or any transferee, lessee, sublessee or assignee of the Property affected, shall violate any of the restrictions or restraints upon such Property, or enter into any agreement which would cause such restrictions or restraints to be violated, or otherwise breach the terms of Sections 3.2, 3.3, 3.4 or 3.5, Agency shall have the following rights and remedies, at its sole election:

3.6.1 Agency shall be entitled to a temporary restraining order, and preliminary and permanent injunctions, restraining the breach of such restrictions; and in addition; any sale, transfer, lease, sublease, assignment, conveyance, encumbrance or use in violation or breach of the terms of Sections 3.3, 3.4 or 3.5 of this Declaration shall be void and of no force or effect; and Agency shall further be entitled to declaratory relief so providing;

÷.

п

3.6.2 Agency shall be entitled to any other remedies it may have at law

.

or in equity.

3.7 The foregoing provisions of Sections 3.1 through 3.6 of this Declaration shall not apply if KWBA elects to change its form to another form of public entity, and in connection with such change of form transfers title to the Property to such successor entity, provided that (i) 66-2/3% of the members of the KWBA are members of or participants in the successor agency; and (ii) such successor agency assumes the obligations under this Declaration in the same manner as required of the KWBA. The foregoing provisions of Sections 3.1 through 3.6 of this Declaration also shall not apply to any succession to the rights, interests and obligations of KWBA pursuant to Section 5.6(c) of the Joint Powers Agreement of the KWBA, dated October 16, 1995, as amended from time to time, provided that the reconstituted Authority assumes the obligations under this Declaration in the same manner as required of the KWBA.

4.0 Priorities For Use Of The Project:

4.1. The KWBA Member Entities shall have the first priority right to use the Project for the recharge, storage and/or recovery of water primarily for the use within the boundaries of the Agency and Dudley Ridge Water District. Included within such priority will be uses of the Project for recharge of high flow Kern River flows under terms and conditions of agreement(s) entered into between the KWBA or any of its Member Entities and the holders of Kern River water rights. The KWBA and/or its Member Entities intend to enter into long term exchanges and programs with other entities including entities outside of Agency boundaries. Such exchanges will be subject to the following:

4.1.1 Any such exchange or program with interests outside the boundaries of the SWP Agricultural Contractors, shall be subject to the approval of Agency under the same terms and conditions as Agency applies to other Agency Member Units.

4.1.2 If approved, these transactions will be included in this first priority use category.

4.2 To the extent there is recharge, storage and/or recovery capacity available in the Project facilities beyond that needed for the first priority ("Excess Capacity"). Agency Basic Contract Member Units, including Agency and its improvement districts, shall have the second priority right to use the Project for the recharge and/or recovery of water for use in the boundaries of Agency if they pay the Fair Compensation for such use or a lesser amount agreed to by KWBA. The meaning of "Fair Compensation" shall be the same as that set forth in California Water Code section 1811. The KWBA Board of Directors may establish from time to time such rates consistent with said section 1811.

4.3 The third priority shall be any Agency Non-Basic Contract Member Unit for use within Kern County, subject to the approval of terms and conditions acceptable

.

to the KWBA and approval of Agency, where Agency approval would otherwise be required absent the Project.

.

4.4 The fourth priority shall be any person, entity or organization within the County of Kern for use within Kern County, subject to terms and conditions acceptable to KWBA and approval of Agency, where Agency approval would otherwise be required absent the Project.

4.5 Any excess Capacity available beyond that needed for these first four priorities can be made available to other persons, entities, or organizations, including SWP Urban Contractors, on terms and conditions acceptable to the KWBA and Agency.

6

IN WITNESS HEREOF, this Declaration has been executed the date first above

KERN WATER BANK AUTHORITY BY WILLIAM D. PHILLIMORE

Its: Chairman

KERN COUNTY WATER AGENCY

BY راي ADRIENNE JO MATHEWS Its: President

223315.2

written.

.

t

EXHIBIT A

7

.

# **First American Title**

## FARCEL 1:

n

All of Section 5, Township 30 South, Range 26 East, Mount Diablo Meridian, in the unincorporated area of the County of Kern, State of California, according to the Official Plat thermof, lying southerly of the southerly line of that portion thereof described in the Final Order of Condemnation, a certified copy of which was recorded December 1, 1981 in Book 5421, Page 1531 of Official Records.

•

### PARCEL 2:

That portion of the South half (S/2) of Section 5, Township 30 South, Range 26 East, Hount Diable Meridien, in the unincorporated area of the County of Kern, State of Celifornia, according to the Official Plat thereof, lying northeasterly of the northeasterly line of the Southern Pacific Railroad Company Asphalto Branch Right of Way, as conveyed in deed recorded October 21, 1893 in the Office of the Kern County Recorder, in Book 47 of Deeds, at page 356, and southerly of the southerly line of that portion of Section 6 described in the Final Order of Condomnation, a certified copy of which was recorded December 1, 1981, in Book 5421, Page 1531 of Official Records.

#### PARCEL 3:

That portion of Section 7, and the North half (N/2) of Section 8, Township 30 South, Range 26 East, Mount Diablo Heridian, in the unincorporated area of the County of Kern, State of California, according to the Official Plat thereof, lying northoseterly of the northeasterly right of way line of Southern Pacific Railroad Company's Asphalto Branch Line, as described in deed recorded October 21, 1893 in the Office of the Kern County Recorder, in Book 47 of Deeds, at page 356.

#### PARCEL 4:

The West helf of the Northwest Quarter of Section 9, Township 30 South, Range 26 East, Mount Diablo Heridian, in the unincorporated area, County of Kern, State of California, according to the Official Plat thereof.

#### PARCEL 5:

The Southeast quarter of the Northwost Quarter; the Northeast Quarter, and the South half of Section 10, Township 30 South, Range 26 Rest, Nount Diablo Meridian, in the unincorporated area, County of Korn, State of California, according to the Official Plat thereof.

EXCEPTING THEREFROM that portion thereof convoyed to the City of Bakersfield, a municipal corporation, in daed recorded August 3, 1988 in the Office of the Kern County Recorder, in Book 6149 of Official Records, at page 407.

```
/
/
/
/ Fage 1 of 2 pages
/
```

**First American Title** 

Ċ,

л

PARCEL 6:

All of Section 15. Township 30 South, Range 26 East, Hount Diablo Heridian, in the unincorporated eres. County of Kern, State of Californie, according to the Official Plat thereof.

.

EXCEPT that portion thereof conveyed to the Southern Pacific Railroad Company, in deed recorded October 21, 1893, in Book 47, Page 355 of Deeds.

ALSO EXCEPTING THEREFROM that portion thereof conveyed to the City of Bakersfield, a municipal corporation, in deed recorded August 3, 1988 in the Office of the Kern County Recorder, in Book 6143 of Official Records, at page 407.

#### PARCEL 7:

That portion of Section 16, Township 30 South, Range 26 East, Hount Diablo Heridian, in the unincorporated area of the County of Kern, Btate of California, according to the Sales Hap of Lands of Kern County Land Company fated May 23, 1892 and recorded May 28, 1892 in the Office of the Kern County Recorder, lying southerly of the southerly line of the Kern River Cenel as described in the deed recorded December 30, 1976, in Book 4999, page 431 of Official Records and emsterly and northeasterly of the lands conveyed to Southern Pacific Railroad Company, # corporation, in deeds recorded October 21, 1893 and July 2, 1894, in Book 47, Page 356 of Deeds and Book 54, Page 262 of Deeds, respectively;

..

Page 2 of 2 pages.

3

EXHIBIT B PLEASE SEE EXHIBIT 1.1A

?

.

a

KWB-2-AR

All that certain real property Situate in the unincorporated area of the County of Kern, State of California, described in Deeds to the STATE OF CALIFORNIA, recorded August 31, 1988, Book 6158, Pages 1098 through 1119; recorded March 22, 1990, Book 6360, Pages 1923 through 1925; March 7, 1990, in Book 6354, Pages 998 through 1000; and March 7, 1990, Book 6354, Pages 989 through 991, all of Official Records in the Office of the County Recorder of said Kern County, being more or less described herein as follows:

t

PARCEL 1: (KRGW-1 UNIT & Unit A1) (APN 159-010-02)

Section 12, Township 30 South, Range 24 East, Mount Diablo Meridian, in the unincorporated area of the County of Kern, State of California, according to the Official Plat thermof, and containing an area of 640 acres, more or lass.

EXCEPT all oil, gas and other hydrocarbons, and all other minerals of whatever kind or character (all herein collectively called "minerals") now known to exist or hereafter discovered (it being intended that the word "minerals" as used herein shall be defined in the broadest sense of the word and shall include, but not be limited to, oil, gas, other hydrocarbons, and all other mineral substances and products, both metallic and nonmetallic, solid, liquid, or gaseous), which are upon, in, under, or may be produced from said real property all salt water (water containing over 10,000 P.P.K. T.D.S.) which is in, under, or may be produced from said real property; together with the specific rights enumerated and made a part of therein, all as reserved by Tenneco West, Inc., a Delawase Corporation, in Deed recorded August 31, 1988. Book 6158 Page 1098, Official Records.

PARCEL 2: (KRWG-1 UNIT & Unit A2) (APN 159-180-03)

Section 13, Township 30 South, Range 24 East, Mount Diablo Meridian, in the unincorporated area of the County of Kern, State of California, according to the Official Plat thereof.

EXCEPTING the Southwest guarter of the Southwest guarter of said Section, and containing an area, after said exception, of 502 acres, more or less.

ALSO EXCEPT all oil, gas and other hydrocarbons and all other minerals of whatever kind or character (all herein collectivoly called "minerals") now known to exist or hereafter discovered (it being intended that the word "minerals" as used herein shall be defined in the broadest sense of the word and shall include, but not be limited to, oil, gas, other hydrocarbons and all other mineral substances and products, both metallic and nonmetallic, solid, liquid, or gaseous), which are upon, in, under, or may be produced from said real property all salt water (water containing over 10,000 P.P.M. T.D.S.) which is in, under, or may be produced from said real property; together with the specific rights enumerated and made a part of therein, all as reserved by Tenneco West, Inc., a Delaware Corporation, in Deed secorded August 31, 1988, Book 6158, Page 1098, Official Records.

**EXHIBIT 1.1.A** 

- NOV 2 1 1955

h,

n

PARCEL 3: (KRGW-1 UNIT & Unit A3) (APN 159-180-04)

The Northeast quarter, the Northeast quarter of the Southeast quarter, and the East half of the Northwest quarter of Section 24, Township 30 South, Range 24 East, Mount Diablo Meridian, in the unincorporated area of the County of Kern, State of California, according to the Official Plat thereof.

h

ł

EXCEPTING THEREFROM that portion of said Section 24 described in deed to the State of California, recorded January 23, 1933, Book 458, Page 481, Official Records of said County, described as follows:

BEGINNING at the Northwest corner of the Southeast quarter of the Northwest quarter of said Section 24, and thence South 51° 52° East a distance of 2130 feet, more or less, to a point on the South line of the North half of said Section 24; thence West along said South line a distance of 1672.8 feet to the Southwest corner of said Southeast quarter of the Northwest quarter of said Section 24; and thence North along the West line of said Southeast quarter of the Northwest quarter of said Southeast

Containing an area, after said exception, of 255 acres, more or less.

ALSO EXCEPT all oil, gas and other hydrocarbons, and all other minerals of whatswer kind or character (all heroin collectively called "minerals") now known to exist or hereafter discovered (it being intended that the word "minerals" as used herein shall be defined in the broadest sense of the word and shall include, but not be limited to, oil, gas, other hydrocarbons and all other mineral substances and products, both metallic and nonmetallic, solid, liquid, or gaseous), which are upon, in, under, or may be produced from said real property all salt water (water containing over 10,000 P.P.H. T.D.S.) which is in, under, or may be produced from said real property; together with the specific rights enumerated and made a part of therein, all as reserved by Tenneco West, Inc., a Delaware Corporation, in Deed racordad August 31, 1988, Book 5158, Page 1098, Official Records.

PARCEL 4: (KRGW-1 UNIT & Unit A8) (APN 160-090-01, 160-090-02)

Section 18, Township 30 South, Range 25 East, Mount Diablo Meridian, in the unincorporated area of the County of Kern, State of California, according to the Official Plat thereof, containing and area of 650 acres, more or less.

EXCEPT all oil, gas and other hydrocarbons, and all other minerals of whatever kind or character (all herein collectively called "minerals") now known to exist or hereafter discovered (it being intended that the word "minerals" as used herein shall be defined in the broadest sense of the word and shall include, but not be limited to, oil, gas, other hydrocarbons and all other mineral substances and products, both metallic and nonmetallic, solid, liquid, or gasaous), which are upon, in, under, or may be produced from said real property all salt water (water containing over 10,000 P.P.M. T.D.S.) which is in, under, or may be produced from said real property; together with the specific rights enumerated and made a part of therein, all as reserved by Tenneco West, Inc., a Delaware Corporation, in Deed recorded August 31, 1988, Book 6158, Page 1098, Official Records.

NOV 2 1 1995

Ð

n

PARCEL 5: (KRGW 1 UNIT A Unit A9 and UNIT B Unit 85) (APN 160-100-08, 160-100-02)

Section 19, Township 30 South, Range 25 East, Hount Diablo Meridian, in the unincorporated area of the County of Kern, State of California, according to the Official Plat thereof.

EXCEPT that portion conveyed to the Kern County Water Agency, a political subdivision of the State of California, for the Cross Valley Cenal by FINAL ORDER OF CONDENNATION, SUPERIOR COURT OF RERN COUNTY, Case Number 126302; a certified copy thereof was recorded December 1, 1981, Book 5421, Page 1531, Official Records of said County.

Containing an area of 626 acres, more or less.

ALSO EXCEPT from the East half of the Southeast guarter of the Southwest quarter of the Southwest guarter, the Southwest guarter of the Southeast quarter of the Southwest quarter of the Southwest quarter, and the West half of the Southwast quarter of the Southwest Quarter of said Section, all of the oil, gas, and other minerals of whatsoever kind or character whether now known to skist or hereafter discovered (it being intended that the word "minerals" as used in this MINERAL GRANT DEED shall be defined in the broadest send of the word and shall include, but not be limited to, all hydrocarbons and all other minerals substances and products, both metallic and nonmetallic, solid, liquid, or gaseous;, which are upon, in, under, or may be produced from the surface thereof down to a depth of 12,000 feet below the surface of said land, including all rights of reverter; all salt water which is in, under, or may be produced from said lands, the exclusive right, by whatsoever methods now or hereafter known, as grantee deems advisable, to prospect for, investigate, explore for, drill for, produce, mine, extract, remove, and reduce to grantee's exclusive possession and ownership, all oil, gas, salt water, and all other minerals which are upon, in, under, or may be produced from said lands, as granted to Tenneco LT Corporation, a Delaware Corporation, by dead recorded December 10, 1974, Book 4872, Page 170, Official Records.

EXCEPT all oil, gas and other hydrocarbons, and all other minerals of whatever kind or character (all herein collectively called "minerals") now known to exist or hereafter discovered (it being intended that the word "minerals" as used herein shall be defined in the broadest sense of the word and shall include, but not be limited to, oil, gas, other hydrocarbons, and all other mineral substances and products, both metallic and nonmetallic, solid, liquid, or gaseous), which are upon, in, under, or may be produced from said real property all sait water (water containing over 10,000 P.P.N. T.D.S.) which is in, under, or may be produced from said real property; together with the specific rights enumerated and made a part of therein, all as reserved by Tenneco West, Inc., a Delaware Corporation, in Deed recorded August 31, 1988, Book 6158, Page 1098, Official Records.

PARCEL 6: (KRGW-1 UNIT A Unit A4) (APN 160-030-14 Ptn.)

That portion of the South half of Section 6, Township 30 South, Range 25 East, Kount Diablo Meridian, in the unincorporated area of the County of Kern, State of California, according to the Official Plat thereof, lying Southwesterly of the Southwesterly line of the State Highway as granted to the State of

NOV 2 1 1995

:

.

to

California, by deed recorded March 24, 1967, Book 4037, Page 193, Official Records of said Kern County, and containing an area of 319 acres, more or less.

EXCEPT all oil, gas and other hydrocarbona, and all other minerals of whatever kind or character (all herein collectively called "minerals") now known to exist or hereafter discovered (it being intended that the word "minerals" as used herein shall be defined in the broadeat sense of the word and shall include, but not be limited to, oil, gas, other hydrocarbons and all other mineral substances and products, both metallic and nonmetallic, solid, liquid, or gaseous), which are upon, in, under, or may be produced from said real property all sait water (water containing over 10,000 P.P.N. T.D.S.) which is in, under, or may be produced from said real property; together with the specific rights enumerated and made a part of therein, all as reserved by Tenneco West, Inc., a Delaware Corporation, in Deed recorded August 31, 1988, Book 6158, Page 1098, Official Records.

PARCEL 7: (KRGW-1 UNIT & Unit A4) (APN 160-030-14, 160-030-12 Ptn.)

That portion of the Southwest quarter of Section 5, Township 30 South, Range 25 East, Nount Diablo Meridian, in the unincorporated area of the County of Kern, State of California, according to the Official Plat thereof, lying Southwesterly of the Southwesterly line of State Highway as granted to the State of California, by deed recorded March 24, 1967, Book 4037, Page 193, Official Records of said Kern County, and containing an area of 52 acres, more or less.

EXCEPT all oil, gas and other hydrocarbons, and all other minerals of whatever kind or character (all herein collectively called "minerals") now known to exist or hereafter discovered (it being intended that the word "minerals" as used herein shall be defined in the broadest sense of the word and shall include, but not be limited to, oil, gas, other hydrocarbons and all other mineral substances and products, both metallic and nonmetallic, solid, liquid, or gaseous), which are upon, in, under, or may be produced from said real property all salt water (water containing over 10,000 9.P.K. T.D.S.) which is in, under, or may be produced from said real property; together with the specific rights enumerated and made a part of therein, all as reserved by Tenneco West, Inc., a Delaware Corporation, in Deed recorded August 31, 1988. Book 6158, Page 1098, Official Records.

PARCEL 8: (KRGW-1 UNIT A Unit A5) (APN 160-040-01, 160-040-02)

Section 7, Township 30 South, Range 25 Esat, Mount Diablo Meridian, in the unincorporated area of the County of Kern, State of California, according to the Official Plat thereof, and containing an area of 653 acres, more or less.

EXCEPT all oil, gas and other hydrocarbons, and all other minerals of whatever kind or character (all herein collectively called "minerals") now known to exist or hereafter discovered (it being intended that the word "minerals" as used herein shall be defined in the broadest sense of the word and shall include, but not be limited to, oil, gas, other hydrocarbons and all other mineral substances and products, both metallic and nonmetallic, solid, liquid, or gaseous), which are upon, in, under, or may be produced from said real property all salt water (water containing over 10,000 P.P.M. T.D.S.) which is in, under, or may be produced from said real property; together with

WOV 2 1 1995

**First American Title** 

1

π

the specific rights enumerated and made a part of therein, all as reserved by Tenneco West, Inc., a Delaware Corporation, in Deed recorded August 31, 1988, Book 6158, Page 1098, Official Records.

PARCEL 9: (KRGW-1 UNIT & Unit A6) (APN 160-040-03 Ptn.)

That portion of Section 8, Township 30 South, Range 25 East, Mount Diablo Meridian, in the unincorporated area of the County of Kern, State of California, according to the Official Plat thereof, lying Southwesterly of the Southwesterly line of State Highway, as granted to the State of California, by deed recorded March 24, 1967, Book 4037, Page 193, Official Records of Said Kern County.

EXCEPT those portions conveyed to the Kern County Water Agency, a political subdivision of the State of California, for the Cross Valley Canal and Cross Valley Canal Pumping Plant Number 1, by FINAL ORDER OF CONDEMNATION, SUPERIOR COURT, KERN COUNTY, Case Number 126302, a certified copy thereof was recorded December 1, 1981, Book 5421, Page 1531, of Official Records.

Containing an area, after said exception, of 546 acres, more or less.

ALSO EXCEPT all oil, gas and other hydrocarbons, and all other minerals of whatever kind or character (all herein collectively called "minerals") now known to exist or hereafter discovered (it being intended that the word "minerals" as used herein ahall be defined in the broadest sense of the word and shall include, but not be limited to, oil, gas, other hydrocarbons and all other mineral substances and products, both metallic and nonmetallic, solid, liquid, or gaseous), which are upon, in, under, or may be produced from said real property all salt water (water containing over 10,000 p.P.N. T.D.S.) which is in, under, or may be produced from said real property; together with the specific rights enumerated and made a part of therein, all as reserved by Tenneco West, Inc., a Delaware Corporation, in Deed recorded August 31, 1988, Book 6158, Page 1098, Official Records.

PARCEL 10: (KRGW-1 UNIT B Unit B1) (APN 160-050-01 Ptn.)

That portion of Section 9, Township 30 South, Range 25 East, Nount Diablo Meridian, in the unincorporated area of the County of Kern, State of California, according to the Official Plat thersof, lying Southwesterly of the Southwesterly line of State Highway as granted to the State of California, by deed recorded March 24, 1967, Book 4037, Page 193, Official Records of said County.

EXCEPT those portions conveyed to the Kern County Water Agency, a political subdivision of the State of California, for the Cross Valley Canal and Cross Valley Canal Pumping Plant Number 1 by FINAL ORDER OF CONDEMNATION, SUPERIOR COURT OF KERN COUNTY, Case Number 126302; a certified copy thereof was recorded December 1, 1981, in Book 5421, Page 1531, Official Records.

Containing an area, after said exception, of 85 acres, more or less.

ALSO EXCEPT all oil, gas and other hydrocarbons, and all other minerals of whatever kind or character (all herein collectively called "minerals") now known to exist or hereafter discovered (it being intended that the word "minerals" as used herein shall be defined in the broadest sense of the word

NOV 2 1 1995

:

٩

۰.,

n

and shall include, but not be limited to, oil, gas, other hydrocarbons and all other mineral aubstances and products, both metallic and nonmetallic, solid, liquid, or gaseous), which are upon, in, under, or may be produced from said real property all salt water (water containing over 10,000 P.P.M. T.D.S.) which is in, under, or may be produced from said real property; together with the specific rights enumerated and made a part of therein, all as reserved by Tenneco West, Inc., a Delaware Corporation, in Deed recorded August 31, 1988, Book 6158, Page 1098, Official Records.

PARCEL 11: (KRGW-1 UNIT A Unit A7 and UNIT B Unit B4) (APN 160-090-03)

Section 17, Township 30 South, Range 25 East, Mount Diablo Meridian, in the unincorporated area of the County of Kern, State of California, according to the Official Plat thereof.

EXCEPT that portion conveyed to the Kern County Water Agency, a political subdivision of the State of California, for the Cross Valley Canal by the FINAL ORDER OF CONDEMNATION, SUPERIOR COURT OF KERN COUNTY, Case Number 126302; a certified copy thereof was recorded December 1, 1981, in Book 5421, Page 1531, Official Records.

Containing an area of 604 acres, more or less.

ALSO EXCEPT all oil, gas and other hydrocarbons, and all other minerals of whatever kind or character (all herein collectively called "minerals") now known to exist or hereafter discovered (it being intended that the word "minerals" as used herein shall be defined in the broadest sense of the word and shall include, but not be limited to, oil, gas, other hydrocarbons, and all other mineral substances and products, both metallic and nonmetallic, solid, liquid, or gaseous), which are upon, in, under, or may be produced from sald real property all salt water (water containing over 10,000 P.P.M. T.D.S.) which is in, under, or may be produced from eaid real property; together with the specific rights enumerated and made a part of therein, all as reserved by Tenneco West, Inc., a Delaware Corporation, in Osed recorded August 31, 1988, Book 6158, Page 1098, Official Records.

PARCEL 12: (KRGW-1 UNIT & Unit B3) (APN 160-080-01 Ptn.;

That portion of Section 16, Township 30 South, Ranga 25 East, Mount Diablo Meridian, in the unincorporated area of the County of Kern, State of California, according to the Official Plat thereof, lying Southwesterly of the Southwesterly line of State Highway, as granted to the State of California, by deed recorded March 24, 1967, Book 4037, Page 193, Official Records.

EXCEPT that portion conveyed to the Kern County Water Agency, a political subdivision of the State of California, for the Cross Valley Canal in FINAL ORDER OF CONDEXNATION, SUPERIOR COURT OF KERN COUNTY, Case Number 126302; a certified copy thereof was recorded December 1, 1981, Book 5421, Page 1531, Official Records.

Containing an area, after said exception, of 591 acres, more or less.

ALSO EXCEPT all oil, gas and other hydrocarbons, and all other minerals of whatever kind or character (all herein collectively called "minerals") now known to exist or hereafter discovered (it being intended that the word

NOV 2 | 1995

2

4

•

n

"minerals" as used herein shall be defined in the broadest sense of the word and shall include, but not be limited to, oil, gas, other hydrocarbons, and all other mineral substances and products, both metallic and nonmetallic, solid, liquid, or gaseous), which are upon, in, under, or may be produced from said real property all salt water (water containing over 10,000 P.P.M. T.D.S.) which is in, under, or may be produced from said real property; together with the specific rights enumerated and made a part of therein, all as reserved by Tenneco West, Inc., a Delaware Corporation, in Deed recorded Rugust 31, 1988, Book 6158, Page 1098, Official Records.

1

•

PARCEL 13: (KRGW-1 UNIT B Unit B2) (APN 160-080-02 Ptn.)

That portion of Saction 15, Township 30 South, Range 25 East, Mount Diablo Maridian, in the unincorporated area of the County of Kern, State of California, according to the Official Plat thereof, lying Southweaterly of the Southwesterly line of State Highway, granted to the State of California, by deed recorded March 24, 1967, Book 4037, Page 193, Official Records, Containing an area of 154 acres, more or less.

EXCEPT all oil, gas and other hydrocarbons, and all other minerals of whatever kind or character (all herein collectively called "minerals") now known to exist or hereafter discovered (it being intended that the word "minerels" as used herein shall be defined in the broadeat aense of the word and shall include, but not be limited to, oil, gas, other hydrocarbons and all other mineral substances and products, both metallic and nonmetallic, solid, liquid, or gameous), which are upon, in, under, or may be produced from said real property all salt water (water containing over 10,000 P.P.M. T.D.S.) which is in, under, or may be produced from aaid real property; together with the specific rights enumerated and made a part of therein, all as reserved by Tenneco West, Inc., a Delaware Corporation, in Deed recorded August 31, 1988, Book 6158, Page 1098, Official Records.

PARCEL 14: (KRGW-1 UNIT B Unit B6) (APN 160-100-09, 160-100-10, 160-100-04, 160-100-05)

Section 20, Township 30 South, Range 25 East, Hount Diablo Meridian, in the urincorporated area of the County of Kern, State of California, according to the Official Plat thereof.

EXCEPT that portion conveyed to the Kern County Water Agency, a political subdivision of the State of California, for the Cross Valley Canal by FINAL ORDER OF CONDEMNATION, SUPERIOR COURT, KERN COUNTY, Case Number 126302, a certified copy thereof was recorded December 1, 1981, Book 5421, Page 1531, Official Records.

Containing an area, after said exception, of 642 acree, mora or lass.

ALSO EXCEPT from the Southwest quarter of the Southwest quarter of the Southwest quarter and the South half of the Southwest quarter of the Southwest quarter of said Section, all of the oil, gas, and other minerals of whatsoever kind or character whether now known to exist or hereafter discovered (it bying intended that the work "minerals" as used in this mineral grant deed shall be defined in the broadest sense of the word and shall include, but not be limited to, all hydrocarbons and all other minerals substances and products,

NOV 21 1995

.

both metallic and nonmetallic, solid, liquid, or gaseous), which are upon. in, under, or may be produced from the surface thereof down to a depth of 12,000 feet below the surface of said land, including all rights of reverter; all salt water which is in, under, or may be produced from said lands, the exclusive right, by whatsoever methods now or hereafter known, as grantee deems advisable, to prospect for, investigate, explore for, drill for, produce, mine, extract, remove and reduce to grantee's exclusive possession and ownership, all oil, gas, salt water, and all other minerals which are upon, in, under, or may be produced from said lands, as granted to Tenneco LT Corporation, a Delaware Corporation, by deed recorded December 10, 1974, Book 4872, Page 170, Official Records.

ALSO EXCEPT all oil, gas and other hydrocarbons, and all other minerals of whatever kind or character (all herein collectively called "minerals") now known to exist or hereafter discovered (it being intended that the word "minerals" as used herein shall be defined in the broadest sense of the word and shall include, but not be limited to, oil, gas, other hydrocarbons and all other mineral substances and products, both metallic and nonmetallic, solid, liquid, or gaseous), which are upon, in, under, or may be produced from said real property all salt water (water containing over 10,000 P.P.M. T.D.S.) which is in, under, or may be produced from said real property; together with the specific rights enumerated and made a part of therein, all as reserved by Tenneco West, Inc., a Delaware Corporation, in Dead recorded August 31, 1988, Book 6158, Page 1098, Official Records.

PARCEL 15: (KRGW-1 UNIT B Unit B7) (APN 160-110-13)

The North half of Section 21, Township 30 South, Range 25 East, Nount Diable Meridian, in the unincorporated area of the County of Kern, State of California, according to the Official Plat thereof, containing an area of 320 acres, more or less.

EXCEPT all oil, gas and other hydrocarbons, and all other minerals of whatever kind or character (all herein collectively called "minerals") now known to exist or hereafter discovered (it being intended that the word "minerals" as used herein shall be defined in the broadest sense of the word and shall include, but not be limited to, oil, gas, other hydrocarbons, and all other mineral substances and products, both metallic and nonmetallic, solid, liquid, or gaseous), which are upon, in, under, or may be produced from said real property all salt water (water containing over 10,000 P.P.M. T.D.S.) which is in, under, or may be produced from said real property; together with the specific rights enumerated and made a part of therein, all as reserved by Tenneco West, Inc., a Delaware Corporation, in Deed recorded August 31, 1988, Book 6158, Page 1098, Official Records.

PARCEL 16: (KRGW-1 UNIT 8 Unit 88) (APN 160-110-10 Ptn.)

That portion of the Northeast quarter of Section 22, Township 30 South, Range 25 East, Mount Diablo Heridian, in the unincorporated area of the County of Kern, State of California, according to the Official Plat thereof, lying Southwesterly of the Southwesterly line of State Highway, as granted to State of California, by deed recorded March 24, 1967, Book 4037, Page 193, Official Records.

Containing an area of 138 acres, more or less.

MOV 2 1 1995

## **First American Title**

1

n

EXCEPT all oil, gas and other hydrocarbons, and all other minerals of whatever kind or character (all herein collectively called "minerals") now known to exist or hereafter discovered (it being intended that the word "minerals" as used herein shall be defined in the broadeat sense of the word and shall include, but not be limited to, oil, gas, other hydrocarbons, and all other mineral substances and products, both metallic and nonmetallic, solid, liquid, or gaseous), which are upon, in, under, or may be produced from eaid real property all salt water (water containing over 10,000 P.P.M. T.D.S.) which is in, under, or may be produced from eaid real property; together with the epecific rights enumerated and made a part of therein, all as reserved by Tanneco Mest, Inc., a Delaware Corporation, in Deed recorded August 31, 1988, Book 6156, Page 1098, Official Records.

Н

• -

1

.

PARCEL 17: (KRGW-1 UNIT B Unit B9 end UNIT C Unit C6) (APN 160-120-39, 160-120-40 Ptn.)

That portion of the West half and that portion of the Southeast quarter of Section 23, Township 30 South, Range 25 East, Mount Diablo Maridian, in the unincorporated area of the County of Kern, State of California, according to the Official Plat thereof, lying Southwesterly of the Southwesterly line of State Highway, as granted to State of California, by deed recorded March 24, 1967. Book 4037, Page 193, Official Records of Said County.

EXCEPT that portion conveyed to West Kern Mater District, by deed recorded August 22, 1988, Ecok 6155, Page 1405, Official Records. Containing an area, after said exception, of 99 acres, more or lass.

ALSO EXCEPT all oil, gas and other hydrocerbons, and all other minerals of whatever kind or character (all herein collectively called "minerels") now known to exist or hereafter diacovered (it being intended that the word "minerals" as used herein shall be defined in the broadest sense of the word and shall include, but not be limited to, oil, gas, other hydrocerbons, and all other mineral substances and products, both metallic and nonmetallic, solid, liquid, or gaseous), which are upon, in, under, or may be produced from eaid real property all salt water (water containing over 10,000 P.P.H. T.D.S.) which is in, under, or may be produced from said real property; together with the specific rights enumerated and made a part of therein, all as reaerved by Tennoco Weat, Inc., a Delaware Corporation, in Deed recorded August 31, 1988, Book 6158, Page 1098, Official Records.

PARCEL 18: (KRGW-1 UNIT C Unit C3) (APN 160-140-15, 160-140-18)

The Northeast guarter of Section 28, Township 30 South, Range 25 East, Mount Diablo Meridian, in the unincorporated area of the County of Kern, State of California, according to the Official Plat thereof, containing an area of 160 acres, more or less.

EXCEPT from the Southwest quarter of the Northeast quarter of the Northeast quarter; the South half of the Northwest quarter of the Northeast quarter; all of the oil, gas, and other minerals of whatsoever kind or character whether now known to exist or hereafter discovered (it being intended that the word "minerals" as used in this mineral grant deed shall be defined in the broadest sense of the word and shall include, but not be limited to, all hydrocarbons and all other minerals substances and products, both metallic and nonmetallic,

NOV 2 | 1995

ta

solid, liquid, or gaseous), which are upon, in, under, or may be produced from the surface thereof down to a depth of 12,000 feet below the surface of said land, including all rights of reverter; all salt water which is in, under, or may be produced from said lands, the exclusive right, by whatsoever methods now or hereafter known, as grantes deems advisable, to prospect for, investigate, explore for, drill for, produce, mine, extract, remove and reduce to grantes's exclusive possession and ownership, all oil, gas, salt water, and all other minerals which are upon, in, under, or may be produced from said lands, as granted to Tenneco LT Corporation, a Delaware Corporation, by deed recorded December 10, 1974, Book 4872, Page 170, Official Records.

ALSO EXCEPT all oil, gas, and other hydrocarbons, and all other minerals of whatever kind or character (all herein collectively called "minerals") now known to exist or hereafter discovered (it being intended that the word "minerals" as used herein shall be defined in the broadest sense of the word and shall include, but not be limited to, oil, gas, other hydrocarbons, and all other mineral aubstances and products, both metallic and nonmetallic, solid, liquid, or gaseous), which are upon, in, under, or may be produced from said real property all salt water (water containing over 10,000 P.P.M. T.D.S.) which is in, under, or may be produced from said real property; together with the specific rights enumerated and made a part of therein, all as reserved by Benok Mest, Page 1098, Official Records.

PARCEL 19: (KRGW-1 UNIT C Unit C2) (APN 160-140-03, 160-140-04)

Section 27, Township 30 South, Range 25 East, Mount Diablo Meridian, in the unincorporated area of the County of Kern, State of California, according to the Official Plat thereof, containing an area of 638 acres, more or less.

EXCEPT from the Southwest quarter of the Southwest quarter of the Northeast quarter; the Northwest guarter of the Southeast guarter of the Northwest quarter; the South half of the Southaast quarter of the Northwest guarter; the Southwest guarter of the Northwest guarter; the West half of the Northeast quarter of the Southeast quarter; the Northwest quarter of the Southeast quarter, the South helf of the Southeast quarter; and the Southwest quarter of said Section; all of the oil, gas and other minerals of whateoever kind or character whether now known to exist or hereafter discovered (it being intended that the word "minerals" as used in this mineral grant dead shall be defined in the broadest sense of the word and shall include, but not be limited to, all hydrocarbons and all other minerals substances and products, both metallic and nonmetallic, solid, liquid, or gaseous), which are upon, in, under, or may be produced from the surface thereof down to a depth of 12,000 feet below the surface of said land, including all righte of reverter; all salt water which is in, undar, or may be produced from eaid lands, the exclusive right, by whatsoever methods now or hereafter known, as grantee deeme advisable, to prospect for, investigate, explore for, drill for, produce, mine, extract, remove and reduce to grantee's exclusive possession and ownership, all oil, gas, salt water, and all other minerals which are upon, in, under, or may be produced from said lands, as granted to Tenneco LT Corporation, a Delaware Corporation, by deed recorded December 10, 1974, Book 4872, Page 170, Official Records.

NOV 21 1995

1

• -,

ALSO EXCEPT all oil, gas and other hydrocarbons and all other minarals of whatever kind or character (all herein collectively called "minerals") now known to exist or hereafter discovered (it being intended that the word "minerals" as used herein shall be defined in the broadest sense of the word and shall include, but not be limited to oil, gas, other hydrocarbons and all other mineral substances and products, both metallic and non-metallic, solid, liquid, or gaseous), which are upon, in, under or may be produced from eaid real property all salt water (water containing over 10,000 P.P.M. T.D.S.) which is in, under or may be produced from said real property; together with the specific rights enumerated and made a part of therein, all as reserved by Tenneco West, Inc., a Delaware Corporation, in Deed recorded August 31, 1988 in Book 6158 Page 1098, of Official Records.

PARCEL 20: (KRGW-1 UNIT C Unit C1) (APN 160-130-07)

The Northwest guarter of Section 26, Township 30 South, Range 25 East, Mount Diablo Meridian, in the unincorporated area of the County of Kern, State of California, according to the Official Plat thereof.

EXCEPTING the East half of the East half of said Northwest quartar, containing an area, after said exception, of 120 acres, more or less.

ALSO EXCEPT of whatever kind or character (all herein collectively called "minerals") now known to exist or hereafter discovered (it being intended that the word "minerals" as used herein shall be defined in the broadest sense of the word and shall include, but not os limited to, oil, gas, other hydrocarbons, and all other mineral substances and products, both metallic and nonmetallic, solid, liquid, or gaseous), which are upon, in, under, or may be produced from said real property all salt water (water containing over 10,000 P.P.M. T.D.S.) which is in, under, or may be produced from asid real property; together with the specific rights enumerated and made a part of therein, all as reserved by Tennaco Weat, Inc., a Dalaware Corporation, in Deed recorded August 31, 1988, Book 6158, Page 1098, Official Records.

PARCEL 21: (KRGW-1 UNIT C Unit C4) (APN 160-170-03, 160-170-04)

Section 34, Township 30 South, Range 25 East, Hount Diablo Meridian, in the unincorporated area of the County of Karn, State of California, according to the Official Plat thereof, containing an area of 639 acres, more or less.

EXCEPT from the North half; the North half of the South half, the Northeast quarter of the Southeast quarter of the Southwest quarter; the North half of the Southwest quarter of the Southeast quarter; the Southeast quarter of the Southwest quarter of the Southeast quarter; and the Southeast quarter of the Southeast quarter of said Section, all of the oil, gas and other minerals of whatsoever kind or character whether now known to exist or hereinafter discovered (it being intended that the word "minerals" as used in this Mineral Grant Deed shall be defined in the broadest sense of the word and shall include, but not be limited to, all hydrocarbons and all other mineral substances and products, both metallic and nonmetallic, solid, liquid, or queeous) which are upon, in, under, or may be produced from the surface thereof down to a depth of 12,000 fest below the surface of said land, including all rights of reverter; all salt water which is in, under, or may be produced from said lands, the exclusive right, by whatsoever methods now or hereafter known, as grantee deems advisable, to prospect for, investigate, explore for, drill

NOV 2 1 1995

ł

•

n

for, produce, mine, extract, remove and reduce to grantee's exclusive possession and ownership, all oil, gas, salt water, and all other minerals which are upon, in, under, or may be produced from said lands, as granted to Tenneco LT Corporation, a Delaware Corporation, by Deed recorded December 10, 1974, Book 4672, Page 170, Official Records.

ALSO EXCEPT all oil, gas and other hydrocarbons, and all other minerals of whatever kind or character (all herein collectively called "minerals") now known to exiat or hereafter discovered (it being intended that the word "minerals" as used herein shall be defined in the broadest sense of the word and shall include, but not be limited to, oil, gas, other hydrocarbons, and all other mineral substances and products, both metallic and nonmetallic, solid, liquid, or gaseous), which are upon, in, under, or may be produced from said real property all salt water (water containing ovar 10,000 P.P.M. T.D.S.) which is in, under, or may be produced from said real property; together with the specific rights enumerated and made a part of therain, all as reserved by Tenneco Weat, Inc., a Delaware Corporation, in Deed recorded August 31, 1988, Book 6158, Page 1098, Official Records.

PARCEL 22: (KRGW-1 UNIT C Unit C5) (APN 160-180-01, 160-180-02 Ptn.)

Section 35, Township 30 South, Range 25 East, Mount Diablo Meridian, in the unincorporated area of the County of Kern, State of Galifornia, according to the Official Plat thereof.

EXCEPTING THEREFROM that portion described in Director's Deed, KRGW-1-A, recorded March 22, 1990, Book 6360, Page 1927, Official Records, being more or less recited herein as follows:

That portion of Section 35, Township 30 South, Range 25 East, Mount Diabio Meridian, County of Kern, State of California, according to the Official Plat thereof, lying South of the South right of way line of State Highway 119, said right of way being more particularly described in State Highway Deed to the State of California, recorded January 15, 1937, Book 683 Page 74, Official Recorde of said Kern County.

EXCEPTING THEREFRON the East 758.43 feet of said Section 35, as described in Easement Deed to the State of California, recorded January 2, 1964, Book 3677, Page 293, Official Records of said County,

Containing an area, after said exception, of 638 acres, more or less.

EXCEPT from the West half; the Northwest guarter of the Northwest guarter of the Northeast guarter; the South helf of the Northwest guarter of the Northeast guarter; the Southwest guarter of the Northeast guarter of the Northeast guarter; the Southwest guarter of the Northeast guarter; the West half of the Southeast guarter of the Northeast guarter; the West of the Southeast guarter, the West half of the Northeast guarter of the Southeast guarter; the North half of the Southeast guarter of the Southeast guarter; the North half of the Southwest guarter of the Southeast guarter; the Southwest guarter of the Southwest guarter of the Southeast

NOV 2 1 1995

1

t

п

quarter; and the Northwest quarter of the Southeast quarter of the Southeast quarter of said Section, all of the oil, gas, and other minerals of whatsoever kind or character whether now known to exist or hereafter discovered (it being intended that he word "minerals" as used in this Mineral Grant Deed shall be defined in the broadest sense of the word and shall include, but not be limited to, all hydrocarbons and all other mineral substances and products. both metallic and nonmetallic, molid, liquid, or gaseous) which are upon, in, under, or may be produced from the surface thereof down to a depth of 12,000 feet below the surface of said land, including all rights of reverter; all salt water which is in, under, or may be produced from said lands, the exclusive right, by whatsoever methods now or hereafter known, as grantee deems advisable, to prospect for, investigate, explore for, drill for, produce, mine, extract, remove and reduce to grantee's exclusive possession and ownership, all oil, gas, ealt water, and all other minerals which are upon, in, under, or may be produced from said lands, as granted to Tenneco LT Corporation, a Delaware Corporation, by Deed recorded Decamber 10, 1974, Book 4872, Paga 170, Official Records.

ł

ALSO EXCEPT all oil, gas and other hydrocarbons, and all other minerals of whatever kind or character (all herein collectively called "minerals") now known to exist or hereafter discovered (it being intended that the word "minerals" as used herein shall be defined in the broadest sense of the word and shall include, but not be limited to, oil, gas, other hydrocarbons, and all other mineral substances and products, both metailic and nonmetallic, solid, liquid, or gaseous), which are upon, in, under, or may be produced from said real property all salt water (water containing over 10,000 P.P.N. T.D.S.) which is in, under, or may be produced from said real property; together with the epecific rights enumerated and made a part of therein, all as reserved by Tenneco West, Inc., a Delaware Corporation, in Deed recorded August 31, 1988. Book 6158, Page 1098, Official Records.

PARCEL 23: (KRGW-3 UNIT A Unit Al and UNIT B Unit B1) (APN 150-020-04)

The South half of Section 3, Township 30 South, Range 25 East, Hount Diablo Meridian, in the unincorporated area of the County of Kern, State of California, according to the Official Plat thereof.

EXCEPT that portion conveyed to the Kern County Water Agancy, a political subdivision of the State of California, for the Cross Valley Canal by FINAL ORDER OF CONDEMNATION, SUPERIOR COURT, KERN COUNTY, Case Number 126302; a certified copy thereof was recorded December 1, 1981, Sock 5421, Page 1531, Official Records.

Containing an area, after said exception, of 300 acrea, more or less.

ALSO EXCEPT all oil, gas and other hydrocarbons, and all other minerals of whatever kind or character (all herein collectively called "minerals") now known to exist or hereafter discovered (it being intended that the word "minerals" as used herein shall be defined in the broadest sense of the word and shall include, but not be limited to, oil, gas, other hydrocarbons, and all other mineral substances and products, both metallic and nonmetallic, solid, liquid, or gaseous), which are upon, in, under, or may be produced from said real property all salt water (water containing over 10,000 P.P.M. T.D.S.) which is in, under, or may be produced from said real property; together with

NOV 2 1 1995

First American Title

the specific rights enumerated and made a part of therein, all as reserved by Tenneco West, Inc., a Delaware Corporation, in Deed recorded August 31, 1988, Book 6158, Page 1098, Official Records.

PARCEL 24: (RRGW-3 UNIT A Unit A2 and UNIT B Unit B2) (APN 160-020-06)

The Southwest quarter of Section 4, Township 30 South, Range 25 Rast, Hount Diablo Meridian, in the unincorporated area of the County of Kern, State of California, according to the Official Plat thereof.

EXCEPT that portion conveyed to the Kern County Water Agency, a political subdivision of the State of California, for the Crose Valley Canal by FINAL ORDER OF CONDEMNATION, SUPERIOR COURT, KERN COUNTY, Case Number 126302; a certified copy thereof was recorded December 1, 1981, Book 5421, Page 1531, Official Records.

Containing an area, after said exceptions, of 159 acres, more or less.

ALSO EXCEPT all oil, gas and other hydrocarbons, and all other minerals of whatever kind or character (all herein collectively called "minerals") now known to exist or hereafter discovered (it being intended that the word "minerals" as used herein shall be defined in the broadest sense of the word end shall include, but not be limited to, oil, gas, other hydrocarbons, and all other mineral substances and products, both metallic and nonmetallic, solid, liquid, or gaseous), which are upon, in, under, or may be produced from said real property all sait water (water containing over 10,000 P.P.K. T.D.S.) which is in, under, or may be produced from said real property; together with the specific rights enumerated and made a part of therein, all as reserved by Tenneco West, Inc., a Delaware Corporation, in Deed recorded August 31, 1988, Book 5158, Page 1096, Official Records.

PARCEL 25: (KRGW-3 UNIT A Unit A2 and UNIT B Unit B2) (APN 160-020-08)

PARCEL 2, in the unincorporated area of the County of Kern, State of California, as shown on amended Parcel Map NO. 1450, filed February 6, 1974, in the Office of the County Recorder of Kern County.

EXCEPT that portion conveyed to the Kern County Water Agency, a political subdivision of the State of California, for the Crose Valley Canal by FINAL ORDER OF CONDEMNATION, SUPERIOR COURT, KERN COUNTY, Case Number 126302; a certified copy thereof was recorded December 1, 1981, Book 5421, Page 1531, Official Records.

Said land is a division of a portion of the East half of Section 4, Township 30 South, Range 25 East, Hount Diablo Meridian.

Containing an area, after said exception, of 153 acres, mora or less.

ALSO EXCEPT all oil, gas and other hydrocarbons, and all other minerals of whatever kind or character (all hersin collectively called "minerala") now known to exist or hersefter discovered (it being intended that the word "minerale" as used herein shall be defined in the broadest sense of the word and shall include, but not be limited to, oil, gas, other hydrocarbons, and all other mineral substances and products, both metallic and nonmetallic, solid, liquid, or gassous), which are upon, in, under, or may be produced from said

NOV 2 1 1995

£ ...

.

real property all malt water (water containing over 10,000 P.P.H. T.D.S.) which is in, under, or may be produced from said real property; together with the specific rights enumerated and made a part of therein, all as reserved by Tenneco West, Inc., a Delaware Corporation, in Deed recorded August 31, 1988, Book 6158, Page 1098, Official Records.

ļ

ł

.

PARCEL 26: (KRGW-3 UNIT & Unit A3) (APN 160-030-12 Ptn.)

That portion of the South half of Section 5, Township 30 South, Range 25 East, Mount Diablo Meridian, in the unincorporated area of the County of Kern, State of California, according to the Official Plat thereof, lying Northeasterly of the Northeasterly line of the State Highway, as granted to the State of California, by deed recorded March 24, 1967, Book 4037, Page 193, Official Records.

EXCEPT the Southeast quarter of the Southeast quarter of said Section 5.

Containing an area, after said exception, of 212 acres, more or less.

ALSO EXCEPT all oil, gas and other hydrocarbons, and all other minerals of whatever kind or character (all herein collectively called "minerals") now known to exist or hereafter discovered (it being intended that the word "minerals" as used herein shall be defined in the broadest sence of the word and enall include, but not be limited to, oil, gas, other hydrocarbone, and all other mineral substances and products, both metallic and nonmetallic, Solid, liquid, or gaseoue), which are upon, in, under, or may be produced from said real property all salt water (water containing over 10,000 P.P.K. T.D.S.) which is in, under, or may be produced from eaid real property; together with the epecific rights enumerated and made a part of therein, all as reserved by Tenneco Weet, Inc., a Delaware Corporation, in Deed recorded August 31, 1988, Book 6158, Fage 1098, Official Records.

PARCEL 27: (KRGH-3 UNIT & Unit A4) (APN 160-030-10)

The Southeast quarter of the Southeast quarter of Section 5, Township 30 South, Range 25 East, Hount Diablo Meridian, in the unincorporated area of the County of Kern, State of California, according to the Official Plat thereof.

Containing an area of 40 acres, more or less.

EXCEPT all oil, gas and other hydrocarbone, and all other minerals of whatever kind or character (all herein collectively called "minerals") now known to exist or hereafter discovered (it being intended that the word "minerals" as used herein shall be defined in the broadest sense of the word and shall include, but not be limited to, oil, gas, other hydrocarbons, and all other mineral aubstances and products, both metallic and nonmetallic, solid, liquid, or gaseous), which are upon, in, under, or may be produced from eaid real property all salt water (water containing over 10,000 P.P.M. T.D.S.) which is in, under, or may be produced from eaid real property; together with the specific rights enumerated and made a part of therein, all as reserved by Tenneco West, Inc., a Delaware Corporation, in Deed recorded August 31, 1988, Book 6158, Page 1098, Official Records.

NOV 2 1 1995

PARCEL 28: (KRGW-3 UNIT A Unit A5) (APN 160-030-14 Ptn.)

That portion of the Southeast quarter of Section 6, Township 30 South, Range 25 East, Hount Diablo Meridian, in the unincorporated area of the County of Kern, State of California, according to the Official Plat thereof, lying Northeasterly of the Northeasterly line of the State Highway, as granted to the State of California, by deed recorded March 24, 1967, Book 4037, Page 193, Official Records.

Containing an area of 2 acres, more or less.

EXCEPT all oil, gas and other hydrocarbons, and all other minerals of whatever kind or character (all herein collectively called "minerals") now known to exist or hereafter discovered (it being intended that the word "minerals" as used herein shall be defined in the broadest sense of the word and shall include, but not be limited to, oil, gas, other hydrocarbons, and all other mineral substances and products, both metallic and nonmetallic, solid, liquid, or gaseous), which are upon, in, under, or may be produced from eaid real property all salt water (water containing over 10,000 P.P.M. T.D.S.) which is in, under, or may be produced from said real property; together with the specific rights enumerated and made a part of therein, all as reserved by Tenneco West, Inc., a Delaware Corporation, in Deed recorded August 31, 1988, Book 6158, Page 1098, Official Records.

PARCEL 29: (KRGW-3 UNIT & Unit A6) (APN 160-040-03 Ptn.)

That portion of Section 8, Township 30 South, Range 25 East, Hount Diablo Meridian, in the unincorporated area of the County of Kern, State of California, according to the Official Plat thereof, lying Northeasterly of the Northeasterly line of the State Highway, as granted to the State of California, by deed recorded March 24, 1957, Book 4037, Fage 193, Official Records.

Containing an area of 70 acres, more or less.

EXCEPT all oil, gas and other hydrocarbons, and all other minerals of whatever kind or character (all herein collectively called "minerals") now known to exist or hereafter discovered (it being intended that the word "minerals" as used herein shall be defined in the broadset sense of the word and shall include, but not be limited to, oil, gas, other hydrocarbons, and all other mineral substances and products, both metallic and nonmetallic, solid, liquid, or gaseous), which are upon, in, under, or may be produced from said real property all sait water (water containing over 10,000 P.P.M. T.D.S.) which is in, under, or may be produced from said real property; together with the specific rights enumerated and made a part of therein, all as reserved by Tenneco West, Inc., a Delaware Corporation, in Deed recorded August 31, 1988, Book 6158, Page 1095, Official Records.

PARCEL 30: (KRGW-3 UNIT A Unit A7 and UNIT B Unit B3) (APS 160~050-01 Ptn.)

That portion of Section 9, Township 30 South, Range 25 East, Mount Diablo Meridian, in the unincorporated area of the County of Kern, State of California, according to the Official Plat thereof, lying Northeasterly of the

NOV 2 1 1995

٦

b

í

Northeasterly line of the State Highway, as granted to the State of California, by deed recorded Harch 24, 1967, Book 4037, Page 193, Official Records.

EXCEPT that portion conveyed to the Kern County Water Agency, a political subdivision of the State of California, for the Cross Valley Canal by FINAL ORDER OF CONDEMNATION, SUPERIOR COURT, KERN COUNTY, Case Number 126302; a certified copy thereof was recorded December 1, 1981, Book 5421, Page 1531, Official Records.

Containing an area, after said exception, of 505 acres, more or less.

ALSO EXCEPT all oil, gas and other hydrocarbone, and all other minarele of whatever kind or character (all herein collectively called "minarele") now known to exist or hereafter discovered (it being intended that the word "minarels" as used herein shall be defined in the broadest sense of the word and shall include, but not be limited to, oil, gas, other hydrocarbons, and all other minarel substances and products, both metallic and nonmetallic, solid, liquid, or gaseous), which are upon, in, under, or may be produced from eaid real property all salt water (water containing over 10,000 P.P.M. T.D.S.) which is in, under, or may be produced from said real property; together with the specific rights enumerated end made a part of therein, ell as reserved by Tenneco West, Inc., a Delaware Corporation, in Deed recorded August 31, 1988, Book 5158, Fage 1098, Officiel Records.

PARCEL 31: (KRGW-3 UNIT B Unit 84) (APN 160-050-04)

All of Section 10, Township 30 South, Range 25 East, Mount Dieblo Meridian, in the unincorporated area of the County of Kern, State of California, according to the Official Plat thereof.

Containing an area of 538 acres, more or less.

EXCEPT all oil, gas and other hydrocarbons, and all other minerals of whatever kind or character (all herein collectively called "minerals") now known to exist or hereafter discovered (it being intended that the word "minerals" as used herein shall be defined in the broadset samee of the word and shall include, but not be limited to, oil, gas, other hydrocarbons, and all other mineral substances and products, both metallic and nonmetallic, solid, liquid, or gassous), which are upon, in, under, or may be produced from said real property all salt water (water containing over 10,000 P.P.K. T.D.S.) which is in, under, or may be produced from said real property; together with the specific rights enumerated and made a part of therein, all as reserved by Tenneco West, Inc., a Delaware Corporation, in Deed recorded August 31, 1988, Book 6158, Page 1098, Official Records.

PARCEL 32: (KRGW-3 UNIT B Unit B5) (APN 160-060-01, 160-060-02, 160-060-03)

All of Section 11, Townsnip 30 South, Range 25 East, Mount Diablo Meridian, in the unincorporated area of the County of Kern, State of California, according to the Official Plat thereof.

Containing an area of 638 acres, more or less.

NOV 2 1 1995

ł

b

п

EXCEPT all oil, gas and other hydrocarbons, and all other minerals of whatever kind or character (all herein collectively called "minerals") now known to exist or hereafter discovered (it being intended that the word "minerals" as used herein shall be defined in the broadest sense of the word and shall include, but not be limited to, oil, gas, other hydrocarbons and all other mineral substances and products, both metallic and non-metallic, solid, liquid, or gaseous), which are upon, in, under, or may be produced from eaid real property all salt water (water containing over 10,000 P.P.H. T.D.S.) which is in, under, or may be produced from said real property; together with the specific rights enumerated and made a part of therein, all as reserved by Tennaco Weat, Inc., a Delaware Corporation, in Deed recorded August 31, 1988, Book 6158, Fage 1098, Official Recorda.

PARCEL 33: (KRGW-3 UNIT B Unit 86) (APN 160-070-03, 160-070-04, 160-070-02, 160-070-11)

All of Section 14, Township 30 South, Range 25 East, Hount Diablo Maridian, in the unincorporated area of the County of Kern, State of California, according to the Official Pist thereof.

EXCEPT that portion described as:

SEGINNING at the iron pipe with a 4 inch brass cap (stamped R.E. 2312, 1937) marking the Northwest corner of Section 14, Township 30 South, Range 25 East, Hount Diablo Heridian, and running thence South 89\* 39' East, along the Northerly boundary line of said Section 14, a distance of 415.00 feet; thence along a line parallel with the Westerly boundary line of said Section 14, the following two courses and distances, namely: South 0° 17 1/2 West, 55.00 feet to a concrete monument with a 3 inch bronze cap (marked PAC. GAS & ELECT. CO. PROP.); and thence continuing South 0° 17 1/2 West, 330.00 feat to a concrete monument with a 3 inch pipe bronze CAP (marked PAC. GAS & ELECT. CO. PROP. COR.); thence along a line parallel with the Northerly boundary line of said Section 14 the following two courses and distances, namely; North 89° 39' West 360.00 fest to a concrete monument with a 3 inch bronze cap (marked PAC. GAS & ELECT. CO. PROP.); and thence continuing North 89\* 39' West, 55.00 feet to a point in the Westerly boundary line of said Section 14; thence North 0\* 17 1/2 East, along the Westerly boundary line of said Section 14, a distance of 385.00 feet to the Point of Beginning.

Containing an area, after said exception, of 634 acres, more or less.

ALSO EXCEPT all oil, gas and other hydrocarbons, and all other minerals of whatever kind or character (all herein collectively called "minerals") now known to exist or hereafter discovered (it being intended that the word "minerals" as used herein shall be defined in the broadest sense of the word and shall include, but not be limited to, oll, gas, other hydrocarbons, and all other mineral substances and products, both metallic and nonmetallic, solid, liquid, or gaseous), which are upon, in, under, or may be produced from said real property all salt water (water containing over 10,000 P.P.M. T.D.S.)

NOV 21 1995

2

۲

ħ

which is in, under, or may be produced from said real property; together with the specific rights enumerated and made a part of therein, all as reserved by Tenneco West, Inc., a Delsware Corporation, in Deed recorded August 31, 1988, Book 6158, Page 1098, Official Recorda.

٠.,

ŧ

PARCEL 34: (REGW-3 UNIT B Unit 87) (APN 160-080-02 Ptn., 160-080-03, 160-080-04)

That portion of Section 15, Township 30 South, Range 25 East, Hount Diablo Meridian, in the unincorporated area of the County of Kern, State of California, according to the Official Plat thereof, lying Northeasterly of the Northeasterly line of the State Highway, as granted to the State of California, by deed recorded March 24, 1967, Book 4037, Page 193, Official Records.

Containing an area of 451 acres, more or less.

EXCEPT all oil, gas and other hydrocarbone, and all other minerals of whatever kind or character (all herein collectively called "minerals") now known to exist or hereafter discovered (it being intended that the word "minerals" as used herein shall be defined in the broadest sense of the word and shall include, but not be limited to, oil, gas, other hydrocarbons, and all other mineral substances and products, both metallic and nonmetallic, solid, liquid, or gaaseus), which are upon, in, under, or may be produced from said real property all salt water (water containing over 10,000 P.P.K. T.D.S.) which is in, under, or may be produced from said real property; together with the specific rights enumerated and made a part of therein, all as reserved by Tenneco West, Inc., a Delaware Corporation, in Desd recorded August 31, 1988, Book 5158, Page 1098, Official Records.

PARCEL 35: (KRGW-3 UNIT 8 Unit 88) (APN 160-080-01)

That portion of Section 16, Township 30 South, Hange 25 East, Nount Diablo Meridian, in the unincorporated area of the County of Kern, State of California, according to the Official Plat thereof, lying Northeasterly of the Northeasterly line of the State Highway, as granted to the State of California, by deed recorded March 24, 1967, Book 4037, Page 193, Official Records.

Containing an area of 32 acres, more or less.

EXCEPT all oil, gas and other hydrocarbons, and all other minerals of whatever kind or character (all herein collectively called "minerals") now known to exist or hereefter diacovered (it being intended that the word "minerals" as used herein shall be defined in the broadest same of the word and shall include, but not be limited to, oil, gas, other hydrocarbons and all other mineral substances and products, both metallic and non-metallic, solid, liquid, or gaseous), which are upon, in, under, or may be produced from said real property all ealt water (water containing over 10,000 P.P.K. T.D.S.) which is in, under, or may be produced from said real property; together with the specific rights enumerated and made a part of therein, all as reserved by Tennoco West, Inc., a Delaware Corporation, in Deed recorded August 31, 1988, Book 5158, Page 1098, Official Records.

NOV 2 1 1995

#### **First American Title**

п

PARCEL 36: (KRGW-3 UNIT 8 Unit 89) (APN 160-110-10 Ptn.)

That portion of the Northeest quarter of Section 22, Township 30 South, Range 25 East, Mount Diablo Meridian, in the unincorporated area of the County of Kern, State of California, eccording to the Official Plat thereof, lying Northeasterly of the Northeasterly line of the State Highway, as grented to the State of California, by dead recorded March 24, 1967, Book 4037, Page 193, Official Records.

•

1

.

Containing an area of 11 acres, more or less.

EXCEPT all oil, gas and other hydrocarbons, and all other minerale of whatever kind or character (all herein collectively called "minerels") now known to exist or hereafter discovered (it being intended that the word "minerale" as used herein shall be defined in the broadest sense of the word and shall include, but not be limited to, oil, gas, other hydrocarbons, and all other mineral substances and products, both metallic and nonmatallic, solid, liquid, or gaseous), which are upon, in, under, or may be produced from said real property all aslt water (water containing over 10,000 P.P.K. T.D.S.) which is in, under, or may be produced from said real property; together with the specific rights enumerated and made a part of therein, all as reaerved by Tenneco West, Inc., a Delaware Corporation, in Deed recorded August 31, 1988, Bock 6158, Page 1098, Official Records.

PARCEL 37: (KRGW-3 UNIT B Unit 810) (APN 160-120-20 Ptn., 160-120-22 Ptn., 160-120-40 Ptn.)

That portion of Section 23, Township 30 South, Range 25 East, Hount Diablo Meridian, in the unincorporated area of the County of Kern, State of California, according to the Official Plat thereof, lying Northeasterly of the Northwasterly line of the State Highway, as granted to the State of California, by daed recorded March 24, 1967, Book 4037, Page 193, Official Records.

EXCEPT all that portion lying Southerly of the Northerly line of Parcel 2, as described in the deed to the City of Bakerofield, recorded December 30, 1976. Book 4999, Page 436, Official Records, said line being described as beginning at a point on the Northeasterly boundary line of the State Highway referred to above, at "the East-West centerline of eaid Section 23; thence along said centerline South 88° 41' 55" East, 2790.38 feet; thence North 55° 19'28" East, 330.00 feet; thence North 74° 21' 35" East, 450.00 feet, more or less, to the East line of said Section 23."

Containing an area, after eaid exception, of 282 acres, more or less.

ALSO EXCEPT all oil, gas and other hydrocarbons, and all other minerals of whatever kind or character (all herein collectively called "minerals") now known to exist or hereafter discovered (it being intended that the word "minerals" as used herein shall be defined in the broadest sense of the word and shall include, but not be limited to, oil, gas, other hydrocarbons, and all other mineral substances and products, both metallic and nonmetallic, solid, liquid, or gaseous), which are upon, in, under or may be produced from said real property all sait water (water containing over 10,000 P.P.M. T.D.S.) which is in, under, or may be produced from said real property; together with the specific rights enumerated and made a part of therein, all as reserved by

.

4

NOV 2.1 1995

**First American Title** 

NOV 21 1995

EXCEPT all oil, gas and other hydrocarbons, and all other minerals of whatever kind or character (all herein collectively called "minerals") now known to exist or hereafter discovered (it being intended that the word "minerals" as used herain shall be defined in the broadest eense of the word and shall include, but not be limited to, oil, gas, other hydrocarbons and all other liquid, or gaseous), which are upon, in, under, or may be produced from said real property all salt water (water containing over 10,000 p.P.M. T.D.S.) which is in, under, or may be produced from said real property; together with

Containing an area of 157 Acrea, more or lass.

That portion of the West half and the Southeast Quarter of Section 25, Township 30 South, Range 25 East, Mount Diablo Heridian, in the unincorporated Plat thereof, lying Southerly and Southwesterly of the Southwesterly boundary of that certain parcel conveyed to the State of California, for the purpose of a freeway, recorded March 24, 1967, Book 4037, Page 193, Official Records.

PARCEL 39: (KRGW-7 UNIT A) (APM 160-130-03 Ptn.)

ALSO EXCEPT all oil, Gas and other hydrocarbons, and all other minerals of whatever kind or character (all herein collectively called "minerals") now "minerals" as used herein shall be defined in the broadeet sense of the word and shall include, but not be limited to, oil, gas, other hydrocarbons, and all other mineral substances and products, both metallic and nonmetallic, solid, real property all salt water (water containing over 10,000 P.P.K. T.D.S.) the specific rights enumerated and made a part of therein, all as reserved by Book 6158, Page 1098, Official Records.

Containing an area, after said exceptions, of 55 acres, more or lees.

ALSO EXCEPT that portion conveyed to the City of Bakersfield, a Municipal Corporation, by deed recorded December 30, 1976, Book 4999, Page 436, Official Records.

EXCEPT that portion conveyed to the State of California by deed recorded March 24, 1967, Book 4037, Page 193, Official Records, described therein as

That portion of the South half of Section 23, Township 30 South, Range 25 East, Mount Diablo Meridian, in the unincorporated area of the County of Kern, State of California, according to the Official Plat thereof, lying Northeasterly of the Northeasterly line of the State Highway, described therein as Parcel 2, conveyed to the State of California, by deed recorded March 24, 1967, Rook 4037, Page 193, Official Records.

PARCEL 38: (KRGW-5 UNIT A) (APN 160-120-20, 160-120-22)

Tenneco West, Inc., & Delaware Corporation, in Deed recorded August 31, 1988, Book 6158, Page 1098, Official Records.

•、

â

.

**b** 

n

the specific rights enumerated and made a part of therein, all as reserved by Tenneco West, Inc., a Delaware Corporation, in Deed recorded August 31, 1988, Book 6158, Page 1098, Official Records.

PARCEL 40: (KRGW-7 UNIT 8) (APN 160-180-04 Ptn.)

That portion of Section 36, Township 30 South, Range 25 East, Mount Diablo Meridian, in the unincorporated area of the County of Kern, State of California, according to the Official Plat thereof, lying Southwesterly of the Southwesterly boundary of that certain parcel conveyed to the State of California, for the purposes of a freeway, recorded March 24, 1967, Book 4037, Page 193, Official Records.

EXCEPT the West half of the Southwest quarter of the Southwest quarter of said Section 36.

Containing an area, after said exception, of 553 acres, more or less.

ALSO EXCEPT all oil, gas and other hydrocarbons, and all other minerals of whatever kind or character (all herein collectively called "minerals") now known to exist or hereafter discovered (it being intended that the word "minerals" as used herein shall be defined in the broadest sense of the word and ehall include, but not be limited to, oil, gas, other hydrocarbons, and all other mineral substances and products, both metallic and nonmetallic, solid, liquid, or gaseous), which are upon, in, under, or may be produced from said real property all salt water (water containing over 10,000 P.P.K. T.D.S.) which is in, under, or may be produced from said rest property; together with the specific rights enumerated and made a part of therein, all as reserved by Tenneco West, Inc., a Delaware Corporation, in Deed recorded August 31, 1988, Book 6158, Page 1098, Official Records.

PARCEL 41: (KRGW-9 UNIT A) (APN 161-180-12 Ptn.)

That portion of the Northwest guarter of Section 31, Township 30 South, Range 26 East, Mount Diablo Meridian, in the unincorporated area of the County of Kern, State of California, according to the Official Plat thereof, lying Southwesterly of the Southwesterly line of the State Highway, conveyed to the State of California, by deed recorded March 24, 1967, Book 4037, Page 193, Official Records of Kern County.

Containing an area of 6 acres, more or less.

EXCEPT all oil, gas and other hydrocarbons, and all other minerals of whatever kind or character (all herein collectively called "minerals") now known to exist or hereafter discovered (it being intended that the word "minerals" as used herein shall be defined in the broadest sense of the word and shall include, but not be limited to, oil, gas, other hydrocarbons, and all other mineral substances and products, both metallic and nonmetallic, solid, liquid, or gaseous), which are upon, in, under, or may be produced from said real property all salt water (water containing over 10,000 P.P.H. T.D.S.) which is in, under, or may be produced from said real property; together with the specific rights enumerated and made a part of therein, all as reserved by Tenneco Weat, Inc., a Delaware Corporation, in Desd recorded August 31, 1988, Book 6158, Page 1098, Official Records.

NOV 2 | 1995

ł

٩

s

n

PARCEL 42: (KRGW-11 UNIT A Unit A1) (APN 161-160-02)

All of Section 28, Township 30 South, Range 26 East, Hount Diablo Meridian, in the unincorporated area of the County of Kern, State of California, according to the Official Plat thereof.

EXCEPT the Northwest quarter, the Northwest quarter of the Southwest quarter, the Northwest quarter of the Northeast quarter of the Southwest quarter, and said Section.

Containing an area, after said exception, of 420 acres, more or less.

ALSO EXCEPT all oil, gas and other hydrocerbons, and all other minerals of whatever kind or character (all herein collectively called "minerals") now "minerals" as used herein shall be defined in the broadest tanse of the word and shall include, but not be limited to, oil, gas, other hydrocarbons, and all other mineral substances and producte, both metallic and nonmetallic, solid, real property all salt water (water containing over 10,000 P.P.M. T.D.S.) which is in, under, or may be produced from said which is in, under, or may be produced from said real property; together with Tenneco West, Inc., a Delaware Corporation, in Deed recorded August 31, 1988, Book 6158, Page 1098, Official Records.

PARCEL 43: (XRGW-11 UNIT A Unit A2) (APN 161-180-12 Ptn.)

Thet portion of the North half of Section 31, Township 30 South, Range 26 East, Mount Diablo Meridian, in the unincorporated area of the County of Kern, State of California, according to the Official Flat thereof, lying State of California, by deed racorded March 24, 1967, Book 4037, Page 193, Official Records.

EXCEPT the Northeast quarter of the Northwast quarter of the Northwest quarter, the Northeast quarter of the Northwest quarter, the Northeast quarter of the Southeast quarter of the Northwest quarter, the Northwast quarter of the Northeast quarter, the Northeast quarter of the Northwast quarter and the North half of the South half of the Northeast quarter of eaid Section.

Containing an area, after said exception, of 135 acres, more or less.

ALSO EXCEPT all oil, gas and other hydrogarbons, and all other minerals of whatever kind or character (all herein collectively called "minerals") now known to exist or hereafter diacovered (it being intended that the word "minerals" as used herein shall be defined in the broadest sense of the word and shall include, but not be limited to, oil, gas, other hydrogarbons, and all other mineral aubstances and products, both metallic and nonmetallic, solid, liquid, or gaseous), which are upon, in, under, or may be produced from said real property all salt water (water containing over 10,000 P.P.H. T.D.S.) which is in, under, or may be produced from aaid real property; togather with the specific rights enumerated and made a part of therein, all as reserved by Book 6158, Page 1098, Official Records.

NOV 2 1 1995

1

٩

.

ħ

n

PARCEL 44: (KRGW-11 UNIT & Unit A3) (APN 161-180-04)

All of Section 32, Township 30 South, Range 26 East, Nount Diablo Meridian, in the unincorporated area of the County of Kern, State of California, according to the Official Plat thereof.

EXCEPT the North half of the South half of the Northwest quarter, the Southwest quarter of the Northwest quarter of the Northwest quarter, the North half of the Northwest quarter, the Northwest quarter of the Northwest quarter of the Northeast quarter, and the North half of the Northwest quarter of the Northeast quarter of said Section.

Containing an area, after said exception, of 480 acres, more or leas.

ALSO EXCEPT all oil, gas and other hydrocarbons, and all other minerals of whatever kind or character (all herein collectively called "minerals") now known to exist or hereafter discovered (it being intended that the word "minerals" as used herein shall be defined in the broadest same of the word and shall include, but not be limited to, oil, gas, other hydrocarbone, and all other mineral substances and products, both metallic and nonmetallic, solid, liquid, or gaseous), which are upon, in, under, or may be produced from said real property all salt water (water containing over 10,000 P.P.M. T.D.S.) which is in, under, or may be produced from eaid real property; together with the specific rights enumerated and made a part of therein, all as reserved by Tenneco West, Inc., a Delaware Corporation, in Deed recorded August 31, 1988, Book 6158, Page 1098, Official Records.

PARCEL 45: (RRGW-11 UNIT A Unit A4) (APN 161-190-05, 161-190-10, 161-190-09, 161-190-11)

All of Section 33, Township 30 South, Range 26 East, Mount Diablo Meridian, in the unincorporated area of the County of Kern, State of California, according to the Official Plat thereof.

Containing an area of 641 acres, more or less.

EXCEPT all oil, gas and other hydrodarbons, and all other minerals of whatever kind or character (all herein collectively called "minerals") now known to axiat or hereafter discovered (it being intended that the word "minerals" as used herein shall be defined in the broadeat sense of the word and shall include, but not be limited to, oil, gas, other hydrodarbons and all other mineral substances and products, both metallic and non-metallic, solid, liquid, or gaseous), which are upon, in, under, or may be produced from said real property all salt water (water containing over 10,000 P.P.M. T.D.S.) which is in, under, or may be produced from said real property; together with the specific rights enumerated and made a part of therein, all as reserved by Tenneco West, Inc., a Delawire Corporation, in Deed recorded August 31, 1988, Book 6158, Page 1098, Official Records.

PARCEL 46: (KRGW-13 UNIT A) (APN 160-130-03 Ptn.)

That portion of Section 25, Township 30 South, Range 25 East, Mount Diablo Meridian, in the unincorporated area of the County of Karn, State of California, according to the Official Plat thereof, lying Northeasterly of the Northeasterly line of the State Highway, conveyed to the State of California,

NOV 2 1 1995

2

4

17

'n

by deed recorded March 24, 1967, Book 4037, Page 193, Official Records of Kern County.

\*~

1

٠

÷.

EXCEPT the Northeast quarter, the Northeast quarter of the Southeast quarter, the Northeast quarter of the Northwest quarter of the Southeast quarter, and said Section.

Containing an area, after said exception, of 215 acres, more or less.

ALSO EXCEPT all oil, gas and other hydrocarbons, and all other minerals of whatever kind or character (all herein collectively called "minerals") now "minerals" as used herein shall be defined in the broadest sense of the word and shall include, but not be limited to, oil, gas, other hydrocarbons end all other mineral aubstances and products, both metallic and nonmetallic, solid, liquid, or gaseoue), which are upon, in, under, or may be produced from said which is in, under, or may be produced from said real property together with tenneco West, Inc., a Delaware Corporation, in Deed recorded August 31, 1988, Ecok 6158, Page 1098, Official Records.

FARCEL 47: (KRGW-13 UNIT B) (APN 160-180-04)

That portion of Section 36, Township 30 South, Pange 25 East, Mount Diablo Meridian, in the unincorporated area of the County of Kern, State of California, according to the Official Plat thereof, lying Northeasterly of tha Northeasterly line of the State Highway, conveyed to the State of California, by deed recorded March 24, 1967, Book 4037, Page 193, Official Recorde.

Containing an area of 25 acres, more or leas.

EXCEPT all oil, gas and other hydrocarbona, and all other minerals of whatever kind or character (all herein collectively callad "minerals") now known to exiet or hereafter discovered (it being intended that the word "minerals" as used herein shall be defined in the broadest sense of the word and shall include, but not be limited to, oil, gas, other hydrocarbons, and all other mineral substances and products, both metallic and nonmetallic, solid, liquid, or gaseous), which are upon, in, under, or may be produced from said real property all salt water (water containing over 10,000 P.P.M. T.D.S.) which is in, under, or may be produced from said real property; together with tenneco West, Inc., a Delaware Corporation, in Deed recorded August 31, 1988, Book 6158, Page 1098, Official Records.

PARCEL 48: (KRGW~15 UNIT A Unit A1) (APN 160-120-12, 160-120-05, 160-120-18, 160-120-25)

That portion of Section 24, Township 30 South, Range 25 East, Mount Diablo Meridian, in the unincorporated area of the County of Kern, Stata of California, according to the Official Plat thereof, lying Southerly of a line described as follows:

NOY 2 1 1995

b

BEGINNING at a point on the East line of said Section 24, distant thereon South 00° 22′ 38° East, 1526.381 feat from the Northeast corner thereof, which point lies on the Northerly boundary line of the Kern River Canal right of way, as hereinafter described; thence along said Northerly boundary line, South 32° 29′ 42° West, 1202.846 feat to the Mesterly terminus of the concrete lined section of said canal; thence South 07° 30′ 18° East, 100.00 feat; thence along the Southerly boundary of the earthen section of said canal, South 32° 29′ 42° West, 2181.995 feet; thence, leaving said boundary South 39° 25′ 12° West, 876.787 feet; thence South 77° 55′ 12° West, 1400.00 feet, more or less, to a point on the West line of said Section 24, distent thereof.

EXCEPT that portion of said Section 24 granted to the State of California for freeway purposes by deed, recorded March 24, 1967, Book 4037, Page 193, of eaid Official Records, more particularly described therein.

ALSO EXCEPT any portion thereof lying Northerly of the Southerly line of the Xern River Canal.

ALSO EXCEPT the Southeast quarter of the Southeast quarter, and the Southeast quarter of the Southwest quarter of the Southeast guarter of said Section 24.

Containing an area, after said exceptions, of 325 arres, more or less.

ALSO EXCEPT all oil, gas and other hydrocarbons, and all other minerals of whatever kind or character (all herein collectively called "minerals") now known to exist or hereafter discovered (it being intended that the word "minerals" as used herein shall be defined in the broadest sense of the word and shall include, but not be limited to, oil, gas, other hydrocarbons and all other mineral substances and products, both metallic and nonmetallic, solid, liquid, or gaseous), which are upon, in, under, or may be produced from said real property all ealt water (water containing over 10,000 P.P.M. T.D.S.) which is in, under, or may be produced from said real property; together with the specific rights enumerated and made a part of therein, all as reserved by Tenneco West, Inc., a Delaware Corporation, in Deed recorded August 31, 1988, Book 6158, Page 1098, Official Records.

PARCEL 49: (KRGW-15 UNIT & Unit A3) (APN 161-100-25)

All that portion of Section 19, Township 20 South, Range 26 East, Mount Diablo Meridian, in the unincorporated area of the County of Kern, State of California, according to the Official Plat thereof, lying Southerly of the Southerly line of the Kern River Canal, as said canal is described in dead, recorded December 30, 1976, Book 4999, Page 431, Official Records.

EXCEPT the South half of the South half of the South half, and the Northwest quarter of the Southwest quarter of the Southwest quarter of said Section 19.

Containing an area, after said exception, of 408 acres, more or less.

NOV 2 1 1995

1

•

• -

b

ALSO EXCEPT all oil, gas and other hydrocarbons, and all other minerals of whatever kind or character (all herein collectively called "minerals") now known to exist or hereafter discovered (it being intended that the word "minerals" as used herein shall be defined in the broadest sense of the word and shall include, but not be limited to, oil, gas, other hydrocarbons, and all other mineral substances and products, both metallic and nonmetallic, solid, liquid, or gaseous), which are upon, in, under, or may be produced from said real property all sait water (water containing over 10,000 P.P.M. T.D.S.) which is in, under or may be produced from said real property; together with the specific rights enumerated and made a part of therein, all as reserved by Tenneco West, Inc., a Delaware Corporation, in Deed recorded August 31, 1988, Book 5158, Page 1098, Official Records.

1

٠.

1

.

PARCEL SO: (KRGW-15 UNIT A Unit A4) (APN 161-100-13)

All that portion of Section 20, Township 30 South, Range 26 East, Mount Diablo Meridian, in the unincorporated area of the County of Kern, State of California, according to the Official Plat thereof, lying Southerly of the Southerly line of the Kern River Canal, as said canal is described in deed, recorded December 30, 1976, Book 4999, Page 431, Official Records.

EXCEPT the South half of the Southeast quarter, the Southeast quarter of the Northwest quarter of the Southeast quarter, the South half of the Northeast quarter of the Southeast quarter, the South half of the South half of the Southwest quarter, the North half of the Southeast quarter of the Southwest quarter, and the Northeast quarter of the Southwest quarter of the Southwest quarter of said Section 20.

Containing an area, after said exception, of 457 acres, more or less.

ALSO EXCEPT all oil, gas and other hydrocarbons, and all other minerals of whatever kind or character (all herein collectively called "minerals") now known to exist or hereafter discovered (it being intended that the word "minerals" as used herein ahall be defined in the broadest sense of the word and shall include, but not be limited to, oil, gas, other hydrocarbons, and all other mineral substances and products, both metallic and nonmetallic, solid, liquid, or gaseous), which are upon, in, under, or may be produced from said real property all salt water (water containing over 10,000 P.P.M. T.D.S.) which is in, under, or may be produced from said real property, together with the specific rights enumerated and made a part of therein, all as reserved by Tenneco Weet, Inc., a Delaware Corporation, in Deed recorded August 31, 1988, Book 6158, Page 1098, Official Records.

PARCEL 51: (KROW 15 UNIT A Unit A2) (APN 161-090-07)

All that portion of Section 17, Township 30 South, Range 26 East, Kount Diablo Meridian, in the unincorporated area of the County of Kern, State of California, according to the Official Plat thereof, lying Southerly of the Southerly line of the Kern River Canal, as said canal is described in Grant Deed, recorded December 30, 1976, Sook 4999, Page 431, Official Records.

Containing an area of 155 acres, more or less.

NOV 2 | 1995

ŧ

EXCEPT all oil, gas and other hydrocarbons, and all other minerale of whatever kind or character (all herein collectively called "minerals") now known to exist or hereafter discovered (it being intended that the word "minerals" as used herein shall be defined in the broadest sense of the word and shall include, but not be limited to, oil, gas, other hydrocarbons, and all other mineral substances and producte, both metallic and nonmetallic, solid, liquid, or gaseous), which are upon, in, under, or may be produced from eaid real property all salt water (water containing over 10,000 P.P.H. T.D.S.) which is in, under, or may be produced from eaid real property; together with the specific rights enumerated and made a part of therein, all as reserved by Tenneco West, Inc., a Delaware Corporation, in Deed recorded August 31, 1988, Book 6158, Page 1098, Official Recorde.

1

.

PARCEL 52: (KRGW-17 UNIT A Unit Al) (APN 160-070-06, 160-070-20, 160-070-14, 160-070-22, 160-070-19)

Section 13. Township 30 South, Range 25 East, Hount Diablo Meridian, in the unincorporated area of the County of Kern, State of California, according to the Official Plat thereof.

EXCEPT the South half of the Southeast guarter of said Section 13.

ł

ALSO EXCEPT the South 1000 feet of the West 1000 feet of the Southwest quarter of the Northwest quarter of asid Section 13, containing an area, after said exception, of 540 acres, more or less.

ALSO EXCEPT all oil, gas and other hydrocarbone, and all other minerals of whatever kind or character (all herein collectively called "minerals") now known to exist or hereafter discovered (it being intended that the word "minerals" as used herein shall be defined in the broadest sense of the word and ahall include, but not be limited to, oil, gas, other hydrocarbons, and all other mineral substances and producte, both metallic and nonmetallic, solid, liquid, or gaseous), which are upon, in, under, or may be produced from said real property all salt water (water containing over 10,000 P.P.M. T.D.S.) which is in, under, or may be produced from said real property; together with the specific rights enumorated and made a part of therein, all as reserved by Tenneco West, Inc., a Delaware Corporation, in Deed recorded August 31, 1988, Book 6158, Page 1098, Official Records.

PARCEL 53: (RRGW 17 UNIT & Unit A2) (APN 160-120-17)

The Northwest quarter of the Northwest quarter and the West half of the West half of the Northeast quarter of the Northwest quarter of Section 24, Township 30 South, Range 25 East, Hount Diablo Meridian, in the unincorporated area of the County of Kern, State of California, according to the Official Plat thereof, containing an area of 50 acres, more or less.

EXCEPT all oil, gas and other hydrocarbons, and all other minerale of whatever kind or character (all herein collectively called "minerals") now known to exist or hereafter discovered (it being intended that the word "minerals" as used herein shall be defined in the broadest sense of the word and ahall includa, but not be limited to, oil, gas, other hydrocarbons, and all other mineral substances and products, both metallic and nonmetallic, solid, liquid, or gaseous), which are upon, in, under, or may be produced from seid real property all salt water (water containing over 10,000 P.P.H. T.D.S.)

NOV 2 | 1995

Ł

t

which is in, under, or may be produced from said real property; together with the specific rights enumerated and made a part of therein, all as reserved by Tenneco West, Inc., a Delaware Corporation, in Deed recorded August 31, 1988, Book 6158, Page 1098, Official Records.

PARCEL 54: (KRGH-17 UNIT & Unit A3) (AFN 161-090-10, 161-090-01)

The North half of Section 18, Township 30 South, Range 26 East, Mount Diablo Meridian, in the unincorporated area of the County of Kern, State of California, according to the Official Plat thereof.

EXCEPT the Easterly 1700 feet of the South half of the South half of the Northwest quarter, the South half of the South half of the Northeast quarter, the Easterly 900 feet of the Northeast quarter of the Northeast quarter, and the Easterly 900 feet of the North half of the Southeast quarter of the Northeast quarter of said Section 18, containing an area, after eaid exception, of 222 acres, more or less.

ALSO EXCEPT all oil, gas end other hydrocarbone, and all other minerala of whatever kind or character (all herain collectively called "minerala") now known to exist or hereafter discovered (it being intended that the word "minerala" as used herein shall be defined in the broadest sense of the word and shall include, but not be limited to, oil, gas, other hydrocarbons and all other mineral substances and products, both metallic and nonmetallic, solid, liquid, or gaseous), which are upon, in, under, or may be produced from said real property all salt water (water containing over 10,000 P.P.K. T.D.S.) which is in, under, or may be produced from said real property; together with the specific rights enumerated and made a part of therein, all as reserved by Tenneco West, Inc., a Delaware Corporation, in Deed recorded August 31, 1988, Book 6158, Page 1098, Official Records.

PARCEL 55: (KRGW-19 UNIT A Unit A1 and UNIT B) (APN 160-010-12, 160-010-14, 160-010-24, 160-010-13, 160-010-26, 160-010-17)

The South half of Section 1, Township 30 South, Range 25 East, Mount Diablo Meridian, in the unincorporated area of the County of Kern, State of California, according to the Official Plat thereof.

EXCEPT that portion conveyed to the Xern County Water Agency, a political subdivision of the State of California, for the Cross Valley Canal by FINAL ORDER OF CONDEMNATION, SUPERIOR COURT OF KERN COUNTY, Case Number 126302; a certified copy thereof was recorded December 1, 1981, Book 5421, Page 1531, Official Records.

Containing an area, after said exception, of 306 acres, more or less.

ALSO EXCEPT all oil, gas and other hydrocarbone, and all other minerals of whatever kind or character (all herein collectively called "minerals") now known to exist or hareafter discovered (it being intended that the word "minerals" as used herein shall be defined in the broadest sense of the word and shall include, but not be limited to oil, gas, other hydrocarbons, and all other mineral substances and products, both metallic and nonmetallic, colid, liquid, or gaseous), which are upon, in, under, or may be produced from said real property all salt water (water containing over 10,000 P.P.N. T.D.S.)

NOV 2 1 1995

2

٠

•.,

1

þ

D.

which is in, under, or may be produced from said real property; together with the specific rights enumerated and made a part of therein, all as reserved by Tenneco West, Inc., a Delaware Corporation, in Deed recorded August 31, 1988, Book 6158, Page 1098, Official Records.

PARCEL 56: (KRGW-19 UNIT & Unit A2) (APN 160-060-17, 160-060-04, 160-060-21, 160-060-20, 160-060-06, 160-060-18, 160-060-19, 160-060-15, 160-060-07, 160-060-09)

Section 12, Township 30 South, Range 25 East, Mount Diablo Meridian, in the unincorporated area of the County of Kern, State of California, according to the Official Plat thereof.

EXCEPT the South half of the Southwest guarter of said Section, containing an area, after said exception, of 561 acres, more or less.

ALSO EXCEPT all oil, gas and other hydrocarbons, and all other minerals of whatever kind or character (all herein collectively called "minerals") now known to exist or hereafter discovered (it being intended that the word "minerals" as used herein shall be defined in the broadest sense of the word and shall include, but not be limited to, oil, gat, other hydrocarbons, and all other mineral substances and products, both metallic and nonmetallic, solid, liquid, or gaseous), which are upon, in, under, or may be produced from said real property all salt water (water containing over 10,000 P.F.K. T.D.S.) which is in, under, or may be produced from said the specific righte enumerated and made a part of therein, all as reserved by Tenneco West, Inc., a Delaware Corporation, in Deed recorded August 31, 1988, Book 6158, Page 1098, Official Records.

PARCEL 57: (KRGW-19 UNIT & Unit A3) (APN 161-040-20, 161-040-02, 161-040-09, 161-040-10, 161-040-11)

That portion of Section 7, Township 30 South, Range 26 East, Hount Diablo Maridian, in the unincorporated area of the County of Kern, State of California, according to the Official Plat thereof, lying Southwesterly of the Southwesterly line of the Southern Pacific Railroad Asphalto Branch, as granted to SOUTHERN PACIFIC RAILROAD COMPANY, a Corporation, by deed, recorded October 21, 1893, Sock 47, Page 356 of Deeds, Records of said County.

Containing an area of 637 acres, more or lese.

EXCEPT all oil, gas and other hydrocarbons, and all other minerals of whatever kind or character (all herein collectively callad "minerals") now known to exist or hereafter discovered (it being intended that the word "minerals" as used herein shall be defined in the broadest sense of the word and shall include, but not be limited to, oil, gas, other hydrocarbons, and all other mineral substances and products, both metallic and nonmetallic, solid, liquid, or gassous), which are upon, in, under, or may be produced from said real property all salt water (water containing over 10,000 P.P.K. T.D.S.) which is in, under, or may be produced from aaid real property; together with the specific rights enumerated and made a part of therein, all as reserved by Tenneco Weat, Inc., a Delaware Corporation, in Deed recorded August 31, 1988, Book 6158, Page 1098, Official Records.

NOV 21 1995

1

b

a

PARCEL 58: (KRGW-30 UNIT A and UNIT B) (APN 161-030-23, 161-030-08, 161-030-24)

That portion of the South half of Section 6, Township 30 South, Range 26 East, Mount Diablo Meridian, in the unincorporated area of the County of Kern, State of California, according to the Official Plat thereof, lying Southwesterly of the Southwesterly line of the Southern Pacific Relicoed Asyhalto Branch, as granted to the SOUTHERN PACIFIC RAILROAD COMPANY, a Corporation, by deed, recorded October 21, 1893, Book 47, Page 356 of Deeds.

1

٩

EXCEPT that portion conveyed to the Kern County Water Agency, a political subdivision of the State of California, for the Cross Valley Canal by FINAL ORDER OF CONDEMNATION, SUPERIOR COURT OF KERN COUNTY, Case Number 126302; a certified copy thereof was recorded December 1, 1981, Book 5421, Page 1531, Official Records.

Containing an area, after said exception, of 156 acras, more or less.

ALSO EXCEPT all oil, gas and other hydrocarbons and all other minerals of whatever kind or character (all herain collectively called "minerals") now known to exist or hereafter discovered (it being intended that the word "minerals" as used herein shall be defined in the broadest sense of the word and shall include, but not be limited to, oil, gas, other hydrocarbone, and all other mineral substances and producte, both metallic and nonmetallic, solid, liquid, or gassous), which are upon, in, under, or may be produced from said real property all salt water (water containing over 10,000 P.P.M. T.D.S.) which is in, under, or may be produced from said real property; togather with the specific righte enumerated and made a part of therein, all as reserved by Tenneco West, Inc., a Delaware Corporation, in Deed recorded Auguet 31, 1988, Book 6158, Page 1098, Official Records.

PARCEL 59: (XWB-4-B) (APN 160-070-28)

The South 1000 fest of the West 1000 feat of the Southwest quarter of the Northwest quarter of Section 13, Township 30 South, Range 25 East, Mount Diablo Meridian, according to the Official Plat thereof, containing an area of 23 acres, more or less.

PARCEL 60: (KWB-5-A)

UNIT A (APN 160-070-10)

The North 385 feet of the West 415 feet of Section 14, Township 30 South, Range 25 East, Mount Diablo Meridian, according to the Official Plat thereof, containing an area of 3.67 acres, more or less.

UNIT B (APM 160-010-40, 160-010-38, 160-010-43)

That portion of the East 5000 feet of the North half of Section 1, Township 30 South, Range 25 East, Mount Diablo Heridian, according to the Official Plat thereof, lying Southerly of the Northerly line of the Pioneer Canal Easement as described in PARCEL C, P-O Canal Easement Deed, recorded December 6, 1978, Book 5159, Page 2217, Official Records of said County, containing an area of 8.37 acres, more or less.

NOV 2 1 1995

**First American Title** 

t

n

UNIT C (APN 161-030-42)

That portion of the Northwest quarter of Section 6, Township 30 South, Range 26 East, Hount Diable Heridian, according to the Official Plat thereof, lying Southerly of the Northerly line of the Pioneer Canal Easement as described in PARCEL C, P-O Canal Easement Deed, recorded December 5, 1978, Book 5159, Page 2217, Official Records of Seid County.

EXCEPTING THEREFROM that portion of seid Northwest querter lying Northeasterly of the Southwesterly property line of the Southern Pacific Railroad Asphalto Branch, as granted to the SOUTHERN PACIFIC RAILROAD COMPANY, a Corporation, by Dead, recorded October 21, 1893, Book 47, Page 356 of Deade, records of said County, containing an area, after said exception, of 3.25 acres, more or less.

UNIT D (APN 160-010-41)

The South 1176.00 feet of the West 165.00 feet of the Northwest quarter of Section 1, Township 30 South, Range 25 East, Mount Diablo Meridian, according to the Official Plat thereof, containing an erea of 4.45 across, more or less.

PARCEL 61: (KRGW-29)

UNIT A (APN 161-040-26, 161-040-13)

That portion of the West half of the West half of Section 8, Township 30 South, Range 26 East, Hount Diablo Meridian, according to the Official Plat thereof, lying Southerly of the Southwesterly property line of the Southern Pacific Railroad Asphalto Branch, 45 said railroad is described in deed, recorded October 21, 1893, Book 47, Page 356, Deeds, records of Kern County.

EXCEPTING THEREFROM the Southerly 820 feet of the Southwest quarter of the Southwest quarter of said Section 8, as granted to the CITY OF BAKERSFIELD, a Municipal Corporation, by deed, recorded December 30, 1976, Book 4999, Page 436, Official Records.

SUBJECT TO all exceptions, reservations, terms, conditions, covenants, and restrictions contained and recited in that certain oil, gas, and/or mineral interest essignment and conveyance from TENNECO WEST, INC., to TENNECO OIL COMPANY, recorded November 18, 1988 in Book 6183, Page 1167, Official Records of said County.

Containing an area, after said exception, of 73 acres, more or less.

~

ŋ

л

EXCEPTING AND RESERVING THEREFROM a perpetual easement and right of way to construct, operate, and maintain a State Highway over, through, and across those portions of the hereinabove described Sections 1, 11, 12, 13, 14, 23, 24, 25, 35 & 36, Township 30 South, Range 25 East, Mount Diablo Meridian, according to the Official Plat thereof, included within the lines of the parcels of land described in deeds to the State of California, recorded December 15, 1934, Book 547, Page 56; recorded August 22, 1935, Book 596, Page 34; recorded May 20, 1977, hook 5028, Page 2074; and recorded May 20, 1977, Book 5028, Page 2077, all of Official Records of Kern County. (Affects Parcels 22, 32, 33, 37, 38, 40, 46, 48, 52, 55, 56 and 59).

ALSO EXCEPTING AND RESERVING THEREFROM a perpetual easement and right of way to construct, operate and maintain a State Highway over, through, and across those portions of the hereinabove described Sections 34, 35 and 36, township 30 South, Range 25 East, Mount Diablo Meridian, according to the Official Plat thereof, included within the lines of the parcels of land described in deeds to the State of California, recorded January 15, 1937, Book 683, Page 74, and recorded January 2, 1964 in Book 3677, Page 293, both of Official Records of Kern County. (Affects Parcels 21, 22 and 40).

ALSO EXCEPTING AND RESERVING THEREFROM a perpetual easement and right of way to construct, operate, and maintain a State Highway over, through, and across the South 30 feet of the hereinabove described Sections 32 and 33, Township 30 South, Range 26 East, Mount Diablo Meridian, according to the Official Plat thereof. (Affects Parcels 44 and 45).

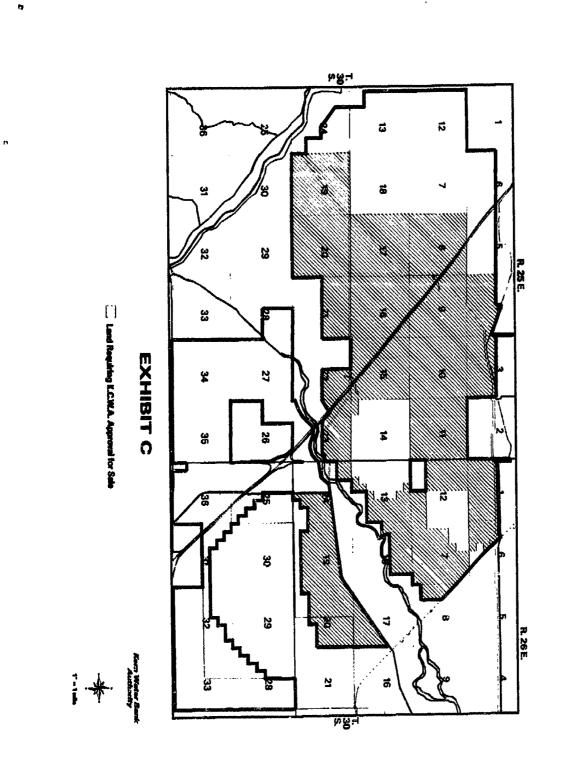
Bearings and distances used in the above description are based on the California Coordinate System, Zone V, 1927.

The Director's Deed of this property from the Department of Water Resources contains the following reservation:

"The Department of Water Resources, State of California, hereby (1) reserves to itself title to one-half of the La Hacienda Program Water and one-half of the Berrenda Mesa Demonstration Program Water; and (2) grants to Kern County Water Agency one-half of the La Hacienda Program Water, one-half of the Berrenda Mesa Demonstration Program Water, all of the 1995 water and all other water on, in, or under the real property which has not been reserved to the State herein. "Berrenda Mesa Demonstration Program Water" shall mean 2,532 acre feet of groundwater that has not been extracted by the State before the Close of Escrow on the property as part of the 1990 Berrenda Mesa Demonstration Program. "La Hacienda Program Water" shall mean the 83,127 acre feet of water that has not been extracted before the close of escrow of the 98,005 acre-feet of the groundwater purchased by the State from the Kem County Water Agency, and the Kern County Water Agency from La Hacienda, Inc., in 1991. "1995 Water" shall mean all water on, in, or under the real property upon closing that was delivered to and spread upon the real property at any time during 1995 by or for the Kern County Water Agency or its member units or the members of the Kern Water Bank Authority. (Does Not Affect Parcels 62 and 63)."

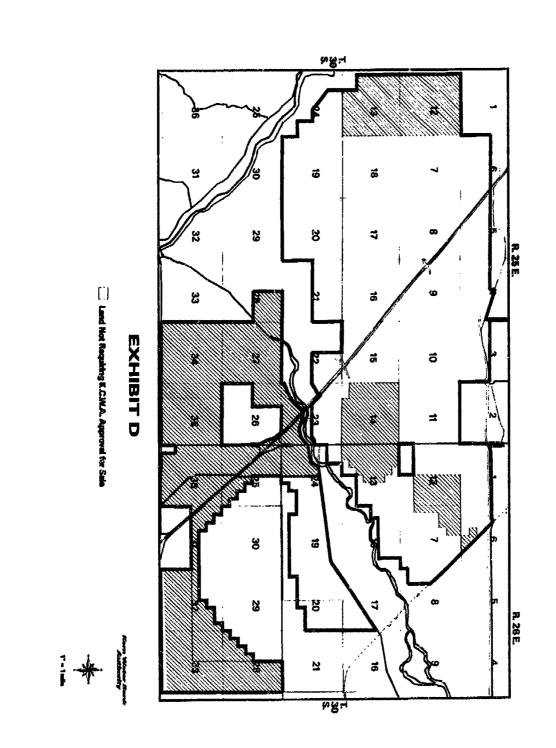
The water described in this reservation, which is not otherwise reserved by Department of Water Resources, is conveyed to the Kern Water Bank Authority.





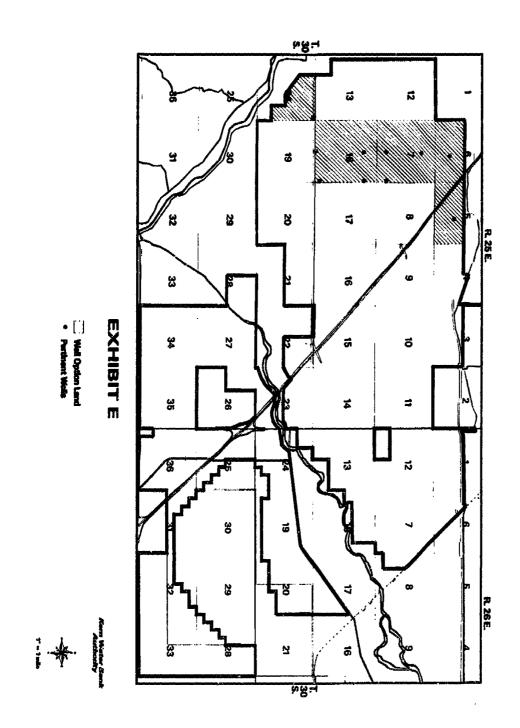
12

n



Ð

п



•

÷

First American Title

# **First American Title**

ta,

Ħ

11/20/95	ò		PAGE	i
		BANK WATER WELLS		
WELL LOC.	WELL NUMBER	WALL Status	DES	SC.
302424 302507 302508 302508 302518 302518 302518 302505 302505 302505 302505 302505 302508 302509 302515 302515 302515 302516 302518 302519 302528 302518 302518 302519 302528 302518 302518 302519 302528 302518 302519 302528 302519 302528 302528 302528 302528 302528 302528 302528 302528 302528 302528 302528 302528 302528 302528 302528 302528 302528 302528 302509 302508 302508 302508 302508 302508 302508 302508 302508 302508 302508 302508 302508 302508 302508 302508 302518 302518 302518 302518 302518 302518 302518 302518 302518 302518 302518 302518 302518 302518	24A1 7P1 7R1 6J1 11A1 18C1 18A1 4L1 6K1 7G1 6F1 6J1 15C1 15C1 18F1 18F1 18F1 18F1 18F1 18F1 18F1 18	OPERATIONAL OPERATIONAL		PAN PAN PAN PAN PAN PAN PAN PAN HAC HAC HAC HAC HAC HAC HAC HAC HAC HAC
302538 28	•••	OPERATIONAL		
302819 302820 302820	20L1	NONOPERATION Nonoperation Nonoperation	AL L	AHAC AHAC AHAC
3		NONOPERATION	AL	
31				

EXHIBIT F

• ·

.

\*

.

q

Exhibit G to Declaration of Covenants, Conditions & Restrictions

#### PURCHASE AGREEMENT AND ESCROW INSTRUCTIONS

This Purchase Agreement and Escrow Instructions ("Agreement") is made by and between Kern County Water Agency, a public agency ("Buyer"), and

a joint powers agency ("Seller"), with reference to the following facts:

#### RECITALS

A. Seller owns certain real property consisting of approximately \_\_\_\_\_ acres of located in

County, California, as more particularly described in Exhibit "A" and incorporated herein by this reference (the "Real Property").

B. Buyer and the Department of Water Resources, State of California ("DWR"), have entered into that certain Agreement for the Exchange of the Kern Fan Element of the Kern Water Bank dated \_\_\_\_\_\_, 1995 (the "Master Agreement"). Pursuant to the terms of the Master Agreement, DWR transferred certain real property, including the Real Property herein, to Buyer.

C. Seller and Buyer have entered into that certain Transfer And Exchange Agreement dated as of \_\_\_\_\_\_, 1995, (the "Transfer Agreement") and that certain Declaration of Covenants, Conditions and Restrictions dated \_\_\_\_\_, 1995 (the "Declaration"). Pursuant to the terms of the Transfer Agreement, Buyer transferred most of the real property acquired by Buyer from DWR under the Master Agreement, to Seller herein.

D. Pursuant to Section 3 of the Transfer Agreement, the Declaration shall create restrictions and covenants running with the Real Property. Pursuant to Section 3.4 of the Declaration, Buyer has an option on certain property described therein, on the terms and conditions described therein (the "Option").

E. Seller has exercised the Option as to the Real Property. Pursuant to Section 3.4 of the Declaration, the parties hereto are entering into this Agreement for the purchase and sale of the Real Property.

-1-

h

**n** 

NOW, THEREFORE, in consideration of the mutual covenants and conditions herein contained, and for other good and valuable consideration moving between parties, Buyer and Seller agree as follows:

#### AGREEMENT

1. <u>Definition of Property</u>. Seller shall convey, transfer, assign, and deliver the Real Property to Buyer, as provided by this Agreement. The Real Property shall also include all of the following additional real, personal, and mixed property located on or relating to the Real Property: (i) all water rights and water contracts owned or used by Seller relating to the Real Property, excepting water in storage underlying the Property in the Kern Water Bank; (ii) all buildings, improvements and fixtures; (iii) all wells, pumps, motors and equipment; and (iv) all permits, approvals, easements, licenses, or other rights appurtenant to, or relating to the Property. The Real Property and the additional property described herein are collectively referred to as the "Property".

#### 2. Purchase and Sale: Price.

2.1 Seller agrees to sell to Buyer and Buyer agrees to buy from Seller, all of the Property. The purchase price for the Property is the fair market value as determined in Section 2.2 (the "Purchase Price"). At least one business day prior to the Close of Escrow, Buyer shall deposit with the Escrow Holder, a bank cashier's, certified check or wire transfer in the amount of the Purchase Price.

2.2 The Purchase Price is determined in the manner provided for in Section 3.4 of the Declaration. That section provides that the purchase price for such property shall be the fair market value of the property. In the event that the parties can not agree to the fair market value of the property within 30 days after the exercise of the Option, the parties shall select an M.A.I. appraiser to appraise the property. Each party shall pay one-half of the cost of such appraisal. In the event that the parties do not agree upon an appraiser within 45 days after the exercise of the Option, each party shall name an appraiser, and those appraisers shall jointly name an appraiser to appraise such property.

3. Escrow. "Escrow Holder" shall be Chicago Title Insurance Company, located at 4700 Stockdale Highway, Bakersfield, California 93309. This Agreement shall, to the extent possible, act as escrow instructions. The parties agree to execute all further escrow instructions required by Escrow Holder, which further instructions shall be consistent with this Agreement. "Close of Escrow" is defined to be the recordation of the Grant Deed from Seller to Buyer for the Real Property, which shall occur on or before

agree in writing. or on such other date as the parties hereto shall mutually

4. <u>Costs and Fees</u>. Buyer and Seller shall each pay one-half of (1) Escrow Holder's fees; (ii) the cost of preparing, executing, and acknowledging any deeds or other

-2-

t

11

instruments required to convey title to Buyer; (iii) the cost of recording the Grant Deed required to convey title to the Real Property to Buyer or its nominee; and (iv) any taxes imposed on the conveyance of title to the Real Property to Buyer under the Documentary Transfer Tax Act. Seller shall pay any other closing costs, including the cost of the title insurance policy provided for in this Agreement.

1

5. <u>Title</u>.

5.1 Upon Close of Escrow, the title to the Real Property shall be subject only to those exceptions numbered \_\_\_\_\_\_ on Preliminary Title Report No. \_\_\_\_\_\_ (dated \_\_\_\_\_\_) ("Preliminary Title Report").

5.2 Upon Close of Escrow, the Property shall be free of all other liens or encumbrances, and Seller shall, except as to the Declaration, at its sole costs and expense, cause any title exceptions not expressly approved in 5.1 above to be removed from the Preliminary Title Report and policy of title insurance prior to Close of Escrow.

6. <u>Possession</u>. Full possession of the Property shall be delivered to Buyer at Close of Escrow.

7. <u>Representations and Warranties of Seller</u>. Seller hereby represents and warrants to Buyer that:

7.1 Seller is a California joint powers agency in good standing and has full power and authority to execute and enter into this Agreement and to consummate the transactions contemplated hereunder. This Agreement constitutes a valid and binding agreement of Seller enforceable in accordance with its terms.

7.2 To the best of Seiler's actual knowledge, during Seiler's ownership of the Property, Seiler's ownership, use, and operation of the Property has been and is in compliance with all applicable state, federal and local statutes, ordinances, orders, requirements, laws or regulations affecting the Property.

7.3 At Close of Escrow, the Property will not be subject to any liens, or encumbrances other than those approved in Sections 5.1 and 5.2 above, and except as disclosed on Exhibit 7.3 there is no pending or to the best of Seiler's actual knowledge threatened iltigation or administrative proceedings affecting the Property or this Agreement. Buyer is not assuming any monetary liabilities, ilens, encumbrances, or obligations of any kind (whether contractual or otherwise) related to the ownership and use of the Property by Seiler prior to the Close of Escrow.

7.4 To the best of Seller's actual knowledge, during Seller's ownership of the Property, except as listed on Exhibit 7.4 hereto:

-3-

ì

7.4.1 There have been no Hazardous Substances, or storage tanks containing Hazardous Substances, placed in, on, under, or about the Real Property, except as disclosed in the Master Agreement.

7.4.2 Seller has not conducted or authorized the generation, transportation, storage, treatment, or disposal on the Real Property of any Hazardous Substance;

7.4.3 The Real Property is not in violation of any federal, state, or local law, ordinance, regulation, order, decree or judgment relating to environmental conditions on, under, or about the Real Property.

7.4.4 There have been no (i) pending or threatened litigation or proceedings before any administrative agency; (ii) pending notices from any governmental authority, or employee or agent thereof; or (iii) communications, notices, or agreements with any governmental agency or private party any of which relate in any way to the presence, release, threat of release, placement, generation, transportation, storage, treatment, or disposal of any Hazardous Substance.

7.5 As used herein, the term actual knowledge shall mean (i) such actual knowledge of any executive, managerial, professional or technical employee of such party whose job or management duties relate in whole or in material part to the Kern Water Bank project, or (ii) information contained in written files, records or documents in the possession or control of the party to be charged with such knowledge.

"Hazardous Substance" shall have the meaning given to such term in Section 1.7 of the Master Agreement.

8. <u>Representations and Warranties of Buyer</u>. Buyer hereby represents and warrants to Seller that:

8.1 Buyer has the full power and authority to execute and enter into this Agreement and to consummate the transactions contemplated hereunder; and

8.2 This Agreement constitutes a valid and binding agreement of Buyer enforceable in accordance with its terms.

9. <u>Survival of Representations and Warranties</u>. All of the representations and warranties of Buyer and Seller made in conjunction with or pursuant to this Agreement shall survive the Close of Escrow and the delivery of the Grant Deed.

10. <u>Buyer's Conditions of Closing</u>. The Close of Escrow and Buyer's obligation to purchase the Property pursuant to this Agreement are expressly conditioned on:

-4-

.

10.1 The conveyance to Buyer of good and marketable title to such Property, as evidenced by a standard form CLTA Title Insurance Policy in the amount of Dollars (\$\_\_\_\_\_\_), issued by Escrow Holder, subject only to such liens or encumbrances, as are expressly approved by Buyer in paragraph 5.1 of this Agreement. a

10.2 Buyer's final inspection and reasonable approval of the condition of the Property.

10.3 Seller having delivered into escrow all documents or instruments required by this Agreement, and having complied with all other covenants and conditions to be performed or complied with by Seller; and

10.4 The representations and warranties of Seller contained in this Agreement being true on and as of the Close of Escrow as if the same were made on and as of such date.

11. Failure of Buyer's Conditions. Buyer shall notify Seller and Escrow Holder prior to the Close of Escrow of the failure of any of the conditions set forth in this Agreement. Should any of the conditions to Buyer's obligation to close the escrow and complete purchase of Property as specified in this Agreement fail to occur prior to the date established herein for the Close of Escrow, Buyer shall have the power, exercisable by giving written notice to the Escrow Holder and to Seller, to waive the condition or to cancel the Escrow, terminate this Agreement, and recover all amounts paid to Seller or to the Escrow Holder on account of the Purchase Price for the Property. The Escrow Holder shall be, and is hereby irrevocably instructed by Seller and Buyer, on any such failure of conditions and receipt of such cancellation and termination notice from Buyer, to immediately refund and deliver to Buyer all monies and instruments deposited by Buyer in Escrow pursuant to this Agreement, and to deliver to Seller all instruments deposited by Seller in escrow pursuant to this Agreement.

12. <u>Seller's Conditions of Closing</u>. The Close of Escrow and Seller's obligation to complete the sale of the Property to Buyer is conditioned on:

12.1 The representations and warranties of Buyer contained in this Agreement being true on and as of the Close of Escrow as if the same were made on and as of such date; and

12.2 Buyer having delivered into escrow the Purchase Price and all other funds as required by this Agreement and having complied with all other covenants and conditions to be performed or complied with by Buyer.

13. <u>Failure of Seller's Conditions</u>. Should any of the conditions to Seller's obligation to close the escrow and complete the sale of the Property as specified in this

- 5 -

# 

Agreement fail to occur prior to the date established herein for the Close of Escrow, Seller shall have the power, exercisable by giving written notice to the Escrow Holder and to Buyer, to cancel the Escrow and terminate this Agreement. Seller's cancellation of the Escrow pursuant to this paragraph shall not constitute a waiver of any other rights or remedies available to Seller from breach of this Agreement by Buyer. The Escrow Holder shall be, and is hereby irrevocably instructed by Seller and Buyer, on any such failure of conditions and receipt of such cancellation and termination notice from Seller, to immediately refund to Buyer all monles and instruments deposited by Buyer in Escrow pursuant to this Agreement, and to deliver to Seller all instruments deposited by Seller in Escrow pursuant to this Agreement.

14. Items to be Delivered at Close of Escrow.

14.1 Seller shall execute in Escrow or deliver to Escrow Holder for delivery to Buyer at Close of Escrow:

14.1.1 A bill of sale in a form satisfactory to the parties, covering any of the Property which is personal property, a description of which is attached hereto as Exhibit 14.1.1;

14.1.2 A deed for the Property, in a form corresponding to the form of the deed, by which Seller acquired the Property (the "Deed");

14.2 Buyer shall execute and deliver to Escrow Holder, for delivery or disbursement at the Close of Escrow:

14.2.1 A bank cashier's, certified check or wire transfer in an amount equal to the Purchase Price; plus the amount of Buyer's share of other costs and expenses to be borne by Buyer as set forth herein.

14.3 Escrow Holder shall:

14.3.1 Record the Deed.

14.3.2 Cause the final policy of title insurance to be issued and delivered to Buyer.

14.3.3 Deliver the Bill of Sale to Buyer.

14.3.4 Deliver the escrow proceeds to Seller minus its share of the costs and expenses, as herein provided.

-6-

b.

15. <u>Title of Personal Property</u>. Title to any personal property shall be conveyed to Buyer by the Bill of Sale free and clear of any mortgages, liens, charges, encumbrances, licenses, or other agreements, judgments, obligations, or other matters affecting title. 

#### 16. Indemnification.

16.1 From and after the Close of Escrow, Seller shall indemnify and hold harmless Buyer (and Buyer's directors, officers, agents and employees) against and in respect of any and all claims, demands, damages, liabilities, losses, judgments, assessments, costs and expenses (including reasonable attorneys' fees) of any kind or nature whatsoever which may be asserted by anyone against Buyer (or Buyer's directors, officers, agents or employees):

16.1.1 By reason of any act, omission, or event relating to the Real Property arising, or occurring during Seller's ownership of the Property; or

16.1.2 Based upon or related to a breach of any representation, warranty, or covenant made by Seiler in this Agreement or in any exhibit, document, statement, schedule or certificate delivered pursuant to this Agreement.

16.2 From and after the Close of Escrow, Buyer shall indemnify and hold harmless Seller (and seller's members, officers, agents and employees) against and in respect of any and all claims, demands, damages, liabilities, losses, judgments, assessments, costs, and expenses (including reasonable attorneys' fees) of any kind or nature whatsoever which may be asserted by anyone against Seller (or Seller's members, officers, agents or employees):

16.2.1 By reason of any act, omission, or event arising, or occurring during Buyer's ownership of the Property; or

16.2.2 Based upon or related to a breach of any representation, warranty, or covenant made by Buyer in this Agreement or in any exhibit, document, statement, schedule or a certificate delivered pursuant to this Agreement.

17. Entire Agreement. This Agreement constitutes the sole and only agreement between Buyer and Seller concerning the Property and their rights and duties in connection with the Property. Any prior or other agreements or representations between Buyer and Seller regarding those matters are null and void unless expressly set forth in this Agreement.

18. <u>Governing Law</u>. This Agreement shall be construed in accordance with and governed by the laws of the State of California.

19. <u>Notices</u>. All notices and demands of any kind which either party may be required or desires to serve upon the other party shall be in writing and shall be served upon

#### -7-

17

such other party by personal service, facsimile transmission, or by mailing a copy thereof, certified or registered mail, postage prepaid, addressed as follows:

 $\mathbf{\hat{}}$ 

۵

If to Seller:	
If to Buyer:	

Service shall be deemed complete on the date of personal service, facsimile transaction or the actual delivery as shown on the addressee's return receipt, whichever is earlier. The addresses to which notices and demands shall be delivered or sent may be changed from time to time by notice to the other party.

20. <u>Counterparts</u>. This Agreement may be executed in any number of counterparts, each of which shall be deemed an original, but all of which when taken together shall constitute one and the same agreement.

SELLER:

By: \_\_\_\_\_

By: \_\_\_\_\_

Dated:

BUYER:

Dated:

223313.2

-8-

**First American Title** 

•

.

н

~

.

.

CALIFORNIA ALL-PURPOSE ACKNOWLEDGEMENT

• •				
State of California County of <u>Kern</u>				
councy or <u>kern</u>				
On <u>Dec. 14, 1995</u> before me, <u>Pam Hyles</u> , personally appeared				
Adrienne J. Mathews				
personally known to me -ORproved to me on the basis of satisfactory evidence to be the person(s) whose name(s) is/erre subscribed to the within instrument and acknowledged to me that he/she/they executed the same in his/ her/theis authorized capacity(ies), and that by his/her/their signature(s) on the instrument the person(s), or the entity upon behalf of which the person(s) Arth(CONNY				
Capacity Claimed by Signer: IndividualCorporate Officer(s)Title(s) Partner(s)LimitedGeneral Attorney-in-FactTrustee(s)Guardian/Conservator				
Signer is Representing Person/Entity				
· OPTIONAL SECTION ·				
Title or Type of Document				
Number of Pages Date of Document				
Signer(s) other than named above				

· · · ·

4

п

CALIFORNIA ALL-PURPOSE ACKNOWLEDGEMENT

► <sup>1</sup>

.

State of California } County of Kern				
· · · · · · · · · · · · · · · · · · ·				
On <u>Dec. 14, 1995</u> before m	e, <u>Pam Hyles</u> , personally appeared			
William Phillimore				
Participation and the same	WITNESS my hand and official seal.			
- OPTIONAL SECTION				
Capacity Claimed by Signer: Individual Corporate Officer(s) Title(s)				
Partner(s) Li	mited General ustee(s) Guardian/Conservator			
Other	son/Entity			
- OPTIONAL SECTION -				
Title or Type of Document Number of Pages Date of Document				
Signer(s) other than named	above			

# **First American Title**

# 12. Exception\_15\_0196107584

MILL i James Maples Assessor-Recorder PATTI Kern County Official Records Pages: 44 8/22/1996 11:56:15 DOCUMENT #:0196107584 **RECORDING REQUESTED BY** ) AND WHEN RECORDED MAIL TO: ) Nossaman, Guthner, Knox & Elliott ) Fees 445 S. Figueroa Street, 31st Floor ) Taxes Los Angeles, California 90071 ) Other . Attention: Fredric W. Kessler, Esq. )

Stat. Types: I TOTAL PAID Space Above Line for Recorder's Use Only

Exempt from recording fee pursuant to Government Code §27383. This document is exempt from Documentary Transfer Tax.

Declarant, of Law Offices of Young Wooldridge Attorneys for Kern Water Bank Authority

# **TRUST AGREEMENT**

by and between

# WESTSIDE MUTUAL WATER COMPANY, LLC,

a California Limited Liability Company

("Westside"),

and

# KERN WATER BANK AUTHORITY,

a public entity created pursuant to the

Joint Exercise of Powers Act

(the "Authority")

As of October 17, 1995

**First American Title** 

1

# **TRUST AGREEMENT**

This Trust Agreement is made and entered into as of October 17, 1995 by and between WESTSIDE MUTUAL WATER COMPANY, LLC, a California Limited Liability Company ("Westside"), and KERN WATER BANK AUTHORITY (the "Authority" or the "Trustee"), a public entity created pursuant to the Joint Exercise of Powers Act, Articles 1 and 2 of Chapter 5 of Subdivision 7 of Title 1 of the Government Code of the State of California (the "Law").

#### RECITALS

A. Westside is a party to that certain Joint Powers Agreement for the Kern Water Bank Authority dated October 16, 1995 (the "JP Agreement") which created the Authority for the purpose of developing, operating and maintaining the Kern Fan Element Property (approximately 19,890 acres) and related assets of the Kern Water Bank (the "Project") for the Authority's benefit and the benefit of Westside and the other entities which are members of the Authority (together, the "Members"). The Project is more particularly described in Exhibit A attached hereto and made a part hereof.

B. Pursuant to Section 5.8(b) of the JP Agreement, Westside has the right, exercisable by the delivery of written notice to the Authority, to elect to vest title to all water Westside spreads on the Project, for itself, its lessees and contracting parties, in the Authority, in trust for the benefit of Westside. Westside has made such election and delivered such notice to the Authority. As further authorized by Section 5.8(b) of the JP Agreement, Westside and the Authority now desire to better confirm such trust and establish its terms by this Trust Agreement.

C. This Trust Agreement, as originally executed or as it may from time to time be supplemented, modified or amended, is hereinafter referred to as the "Trust Agreement".

# ARTICLE I

## PURPOSE; ACCEPTANCE OF TRUST; DUTIES OF TRUSTEE

Section 1.1. Purpose. This trust is formed for the purpose of vesting title to all water to which Westside or its lessees or contracting parties are lawfully entitled and which Westside spreads or causes to be spread on the Project from time to time, for itself, its lessees and contracting parties (the "Water"), in the Authority, in trust for the benefit of Westside.

Section 1.2. Trustee Accepts Trust. By execution of this Trust Agreement the Trustee agrees to serve as Trustee and hold in trust and administer the Water pursuant to this Trust Agreement. The Trustee shall perform such duties as are expressly and specifically set forth in this Trust Agreement and such other duties as are reasonably

LA\961410072 6/13/96

First American Title

incidental thereto. The Trustee shall have and exercise such of the rights and powers vested in it by this Trust Agreement and available to the Trustee under the laws of the State of California and reasonably necessary to perform the duties of the Trustee hereunder. In the performance of its duties, the Trustee shall use the same degree of care and skill in their exercise as a prudent person would exercise or use under like circumstances in the conduct of such person's own affairs.

## Section 1.3. Duties of Trustee.

(a) The Trustee shall receive and retain in trust under the terms of this Trust Agreement all Water spread on the Project by or for the benefit of Westside, its lessees and contracting parties. Westside shall direct the Trustee in the recharge, recovery, sale, transfer, delivery or other disposition of all Water and the Trustee agrees that it shall take no action with respect thereto in the absence of such direction, other than the actions required or permitted to be taken by the Authority under the terms of the JP Agreement and the Operating Rules and Regulations (as defined in Section 2.4(n) of the JP Agreement in effect from time to time (the "Operating Rules and Regulations").

(b) Westside hereby authorizes and directs the Trustee to execute and deliver, from time to time only as Westside may direct, any and all agreements and documents which may be required in order to recharge, recover, sell, transfer, deliver or otherwise dispose of any of the Water.

# ARTICLE II

# TRANSFER; REVOCATION; TERMINATION; SUCCESSOR TRUSTEE

Section 2.1. Transfer in Trust; Duration of Title to Water. Westside hereby grants, transfers and assigns to Trustee, in trust, on all the terms and conditions of this Trust Agreement, all Water heretofore or hereafter spread on the Project. Trustee shall be vested with title to Water in trust from the date the Water enters onto the Project until the date the Water is extracted from and conveyed outside the surface boundaries of the Project by or on behalf of Westside. Such period of vesting shall be automatic, without necessity of executing any further document or instrument of transfer. Subject to loss allocations under the certain Memorandum of Understanding Regulating Operatings and Monitoring of the Kern Water Bank Groundwater Banking Program dated October 26, 1995, title to Water during such period of vesting shall be and remain vested in Trustee in trust regardless of where the Water in underground storage is physically located from time to time.

Section 2.2. Trust Revocable. Irrespective of any other provision of this Trust Agreement, Westside may at its option at any time revoke this trust and vest title to the Water in (or as directed by) Westside by delivery of written instructions to such effect to the Trustee. Upon receipt of such instructions, the Trustee shall transfer title to the

LA\961410072 6/13/96 Water to (or as directed by) Westside and the trusts created hereby shall thereupon terminate.

Section 2.3. Termination of Trust Upon Termination of Authority or Voiding of Trust Agreement. The trust shall be terminated automatically (a) in the event of the termination of the Authority by mutual consent of the Members or (b) if for any reason a party to this Trust Agreement has and exercises any statutory right to declare this Trust Agreement void. The Trustee shall thereupon transfer title to the Water to (or as directed by) Westside and the trusts created hereby shall thereupon terminate.

Section 2.4. Successor Trustee. Under Section 5.6(c) of the JP Agreement, any transfer of a Member's interest in the Authority will effect an immediate and automatic dissolution of the Authority and the immediate and automatic reconstitution of a new joint powers authority (the "New Authority") with rights, obligations and liabilities identical to those of the Authority. In such event , the New Authority shall immediately and automatically succeed the Trustee hereunder; provided, however, if requested by Westside, the successor Trustee shall signify its acceptance of such appointment by executing and delivering to Westside a written acceptance thereof including its agreement to be bound by this Trust Agreement. The successor Trustee, without any further act, deed or conveyance, shall become vested with title to the Water and all other properties, rights, powers, trust duties and obligations of the predecessor Trustee, with like effect as if originally named Trustee herein; but nevertheless the predecessor Trustee shall execute and deliver any and all instruments of conveyance or further assurance, and do such other things as may reasonably be required for more fully and certainly vesting in and confirming to such successor Trustee all the right, title and interest of such predecessor Trustee in and to the Water and any other property held by it under this Trust Agreement and shall pay over, transfer, assign and deliver to the successor Trustee any property subject to the trusts.

#### ARTICLE III

#### COSTS AND EXPENSES; INDEMNIFICATION;

## LIABILITY OF TRUSTEE

Section 3.1. Costs, Expenses and Indemnification The Trustee shall not be entitled to receive any fee or other compensation for serving as Trustee under this Trust Agreement. The Trustee shall bear all routine costs and expenses in administration of the trust which would be incurred absent creation of this trust (such as general overhead and office expense, personnel, accounting and non-litigation legal services), such routine costs and expenses to be funded from the Authority's budget under the JP Agreement. Westside shall indemnify and save the Trustee and its Members harmless against any liabilities which it or they may incur (other than such routine costs and expenses) in the exercise and performance of Trustee's powers and duties hereunder, including the enforcement of any remedies and the defense of any suit, and which are not due to Trustee's negligence or breach of fiduciary obligation (unless such

LA\961410072 6/13/96 negligence or breach occurs at the direction of or by persons under the supervision and control of Westside or its members, officers or agents). Such duty of Westside to indemnify the Trustee and its Members shall survive the termination and discharge of this Trust Agreement and the JP Agreement. Notwithstanding the foregoing, Westside shall have no obligation to indemnify or hold harmless Trustee or its Members in the exercise or performance by Trustee of powers and duties which are exercised pursuant to, rather than in addition to, its powers and duties under the JP Agreement and the Operating Rules and Regulations.

Section 3.2. Liability.

(a) The Trustee and its Members shall not be liable in connection with the performance of Trustee's duties hereunder, except for Trustee's own negligence or breach of fiduciary obligation (unless such negligence or breach occurs at the direction of or by persons under the supervision and control of Westside or its members, officers or agents). The Trustee and its Members shall not be liable for any action taken or omitted by Trustee in good faith and believed by it to be authorized or within the discretion or rights or powers conferred upon it by this Trust Agreement.

(b) The Trustee and its Members shall not be liable for any error of judgment made in good faith by a responsible officer of the Trustee unless it shall be proved that the Trustee was negligent in ascertaining the pertinent facts (provided that if such negligence is proven, Trustee nevertheless shall not be liable if it proves that such negligence occurred at the direction of or by persons under the supervision and control of Westside or its members, officers or agents).

(c) The Trustee and its Members shall not be liable for any action taken by an agent of the Trustee so long as such agent was selected by the Trustee with due care.

Section 3.3. Right to Rely on Documents. The Trustee shall be protected in acting upon any notice, resolution, request, consent, order, certificate, report, opinion or other paper or document believed by it to be genuine and to have been signed or presented by the proper party or parties. The Trustee may consult with counsel for Westside with regard to legal questions, and the opinion of such counsel shall be full and complete authorization and protection in respect of any action taken or suffered by it hereunder in good faith and in accordance therewith. Whenever in the administration of the trust established hereunder the Trustee shall deem it necessary or desirable that a matter be proved or established prior to taking or suffering any action hereunder, such matter may be deemed to be conclusively proved and established by a written certificate of Westside; and such written certificate shall be full warrant to the Trustee for any action taken or suffered in good faith under the provisions of this Trust Agreement in reliance upon such written certificate. In its ciscretion the Trustee may accept other evidence of such matter in lieu of a certificate of Westside as it may deem reasonable.

LA\961410072 6/13/96

a

# **ARTICLE IV**

### **MISCELLANEOUS**

Section 4.1. Integration with JP Agreement. Nothing contained in this Trust Agreement is intended or shall be construed as changing or superseding any of the provisions of the JP Agreement or the Operating Rules and Regulations. To the maximum extent practicable, the provisions of this Trust Agreement shall be construed and interpreted in a manner supplementary to and consistent with the provisions of the JP Agreement and Operating Rules and Regulations; but in the event of any irreconcilable conflict, the latter provisions shall control.

Section 4.2. Amendments Permitted. This Trust Agreement and the rights and obligations of Westside and the Trustee may be modified or amended from time to time and at any time by written amendment executed by Westside and the Trustee.

Section 4.3. Preservation and Inspection of Documents. All documents received by the Trustee under the provisions of this Trust Agreement shall be retained in its possession and shall be subject during business hours and upon 24 hours notice to inspection by Westside and its agents and representatives duly authorized in writing.

Section 4.4. Notices. All notices and communications required or permitted to be given hereunder shall be in writing and shall be deemed to have been given when mailed, postage prepaid, or delivered during working hours to the following addresses, or to such changed addressed as are communicated to the other party in writing:

if to Westside:	Westside Mutual Water Company, LLC c/o Paramount Farming Company 33141 East Lerdo Hwy. Bakersfield, California 93308
if to the Trustee:	Kern Water Bank Authority c/o The Law Offices of Young Woodridge 1800 30th Street, Fourth Floor Bakersfield, California 93301

Section 4.5. Governing Law. This Trust Agreement shall be governed and construed in accordance with the laws of the State of California.

Section 4.6. Execution in Several Counterparts. This Trust Agreement may be executed in any number of counterparts and each such counterpart shall for all purposes be deemed to be an original; and all such counterparts, or as many of them

LA\961410072 6/13/96

- 5 -

Þ

as Westside and the Trustee shall preserve undestroyed, shall together constitute but one and the same instrument.

IN WITNESS WHEREOF, this Trust Agreement has been executed as of the day and year first written above.

WESTSIDE MUTUAL WATER COMPANY, LLC

By D. PHILLIMORE WILLIAM Name: KVP Title:

## KERN WATER BANK AUTHORITY

By Name: WILLIAM 3 Title: VICE CHEIRMAN

LA\961410072

- 6 -

•

.

,

# EXHIBIT A

Legal Description of the Project

LA\961410072 6/13/96

- 8 -

.

١

KWB-2-AR

All that certain real property situate in the unincorporated area of the County of Kern, State of California, described in Deeds to the STATE OF CALIFORNIA, recorded August 31, 1988, Book 6153, Pages 1098 through 1119; recorded March 22, 1990, Book 6360, Pages 1923 through 1925; March 7, 1990, in Book 6354, Pages 998 through 1000; and March 7, 1990, Book 6354, Pages 939 through 991, all of Official Records in the Office of the County Recorder of said Kern County, being more or less described herein as follows:

PARCEL 1: (KRGW-1 UNIT A Unit A1) (APN 159-010-02)

Section 12, Township 30 South, Range 24 East, Mount Diablo Meridian, in the unincorporated area of the County of Kern, State of California, according to the Official Plat thereof, and containing an area of 640 acres, more or less.

EXCEPT all oil, gas and other hydrocarbons, and all other minerals of whatever kind or character (all herein collectively called "minerals") now known to exist or hereafter discovered (it being intended that the word "minerals" as used herein shall be defined in the broadest sense of the word and shall include, but not be limited to, oil, gas, other hydrocarbons, and all other mineral substances and products, both metallic and nonmetallic, solid, liquid, or gaseous), which are upon, in, under, or may be produced from said real property all salt water (water containing over 10,000 P.P.M. T.D.S.) which is in, under, or may be produced from said real property; together with the specific rights enumerated and made a part of therein, all as reserved by Tenneco West, Inc., a Delaware Corporation, in Deed recorded August 31, 1983, Book 6158 Page 1096, Official Records.

PARCEL 2: (KRWG-1 UNIT A Unit A2) (APN 159-180-03)

Section 13, Township 30 South, Range 24 East, Mount Diablo Meridian, in the unincorporated area of the County of Kern, State of California, according to the Official Plat thereof.

EXCEPTING the Southwest quarter of the Southwest quarter of said Section, and containing an area, after said exception, of 602 acres, more or less.

ALSO EXCEPT all oil, gas and other hydrocarbons and all other minerals of whatever kind or character (all herein collectively called "minerals") now known to exist or hereafter discovered (it being intended that the word "minerals" as used herein shall be defined in the broadest sense of the word and shall include, but not be limited to, oil, gas, other hydrocarbons and all other mineral substances and products, both metallic and nonmetallic, solid, liquid, or gaseous], which are upon, in, under, or may be produced from said real property all salt water (water containing over 10,000 P.P.M. T.D.S.) which is in, under, or may be produced from said real property; together with the specific rights enumerated and made a part of therein, all as reserved by Tenneco West, Inc., a Delaware Corporation, in Dend recorded August 31, 1933, Book 6158, Page 1098, Official Records.

NEN 2 1 1995

RECORDERS MEMO. POOR RECORDEL REPRODUCTION DUE TO QUALITY OF PRINT OR TYPE ON ORIGINAL DOCUMENT. EXHIBIT A

.

PARCEL 3: (KRGW-1 UNIT A Unit A3) (APN 159-180-04)

The Northeast quarter, the Northeast quarter of the Southeast quarter, and the East half of the Northwest quarter of Section 24, Township 30 South, Range 24 East, Mount Diablo Meridian, in the unincorporated area of the County of Kern, State of California, according to the Official Plat thereof.

\*

٩

EXCEPTING THEREFROM that portion of said Section 24 described in deed to the State of California, recorded January 23, 1933, Bock 458, Page 481, Official Records of said County, described as follows:

BEGINNING at the Northwest corner of the Southeast quarter of the Northwest quarter of said Section 24, and thence South 51° 52' East a distance of 2130 feet, more or less, to a point on the South line of the North half of said Section 24; thence West along said South line a distance of 1672.8 feet to the Southwest corner of said Southeast quarter of the Northwest quarter of said Section 24; and thence North along the West line of said Southeast quarter of the Northwest quarter of said Section 24 to the Point of Beginning.

Containing an area, after said exception, of 255 acres, more or less.

ALSO EXCEPT all oil, gas and other hydrocarbons, and all other minerals of whatever kind or character (all herein collectively called "minerals") now known to exist or hereafter discovered (it being intended that the word "minerals" as used herein shall be defined in the broadest sense of the word and shall include, but not be limited to, oil, gas, other hydrocarbons and all other mineral substances and products, both metallic and nonmetallic, solid, liquid, or gaseous), which are upon, in, under, or may be produced from said real property all salt water (water containing over 10,000 P.P.M. T.D.S.) which is in, under, or may be produced from said real property; together with the specific rights enumerated and made a part of therein, all as reserved by Tenneco West, Inc., a Delaware Corporation, in Deed recorded August 31, 1988, Book 6158, Page 1098, Official Records.

PARCEL 4: (KRGW-1 UNIT A Unit A8) (APN 160-090-01, 160-090-02)

Section 18, Township 30 South, Range 25 East, Mount Diablo Meridian, in the unincorporated area of the County of Kern, State of California, according to the Official Plat thereof, containing and area of 650 acres, more or less.

EXCEPT all oil, gas and other hydrocarbons, and all other minerals of whatever kind or character (all herein collectively called "minerals") now known to exist or hereafter discovered (it being intended that the word "minerals" as used herein shall be defined in the broadest sense of the word and shall include, but not be limited to, oil, gas, other hydrocarbons and all other mineral substances and products, both metallic and nonmetallic, solid, liquid, or gaseous), which are upon, in, under, or may be produced from said real property all salt water (water containing over 10,000 P.P.M. T.O.S.) which is in, under, or may be produced from said real property; together with the specific rights enumerated and made a part of therein, all as reserved by Tenneco West, Inc., a Delaware Corporation, in Deed recorded August 31, 1933, Book 6158, Page 1093, Official Records.

. .

NOV 2 1 1995

.

.

PARCEL 5: (KRGW 1 UNIT A Unit A9 and UNIT B Unit B5) (APN 160-100-08, 160-100-07, 160-100-02)

المعومين والالمانية والاستهادية والمرابعة والمرابع

Section 19, Township 30 South, Range 25 East, Mount Diablo Meridian, in the unincorporated area of the County of Kern, State of California, according to the Official Plat thereof.

•

EXCEPT that portion conveyed to the Kern County Water Agency, a political subdivision of the State of California, for the Cross Valley Canal by FINAL ORDER OF CONDEMNATION, SUPERIOR COURT OF KERN COUNTY, Case Number 125302; a certified copy thereof was recorded December 1, 1981, Book 5421, Page 1531, Official Records of said County.

Containing an area of 626 acres, more or less.

ALSO EXCEPT from the East half of the Southeast quarter of the Southwest quarter of the Southwest quarter, the Southwest quarter of the Southeast quarter of the Southwest quarter of the Southwest quarter, and the West half of the Southeast quarter of the Southwest quarter of said Section, all of the oil, gas, and other minerals of whatsoever kind or character whether now known to exist or hereafter discovered (it being intended that the word "minerals" as used in this MINERAL GRANT DEED shall be defined in the broadest send of the word and shall include, but not be limited to, all hydrocarbons and all other minerals substances and products, both metallic and nonmetallic, solid, liquid, or gaseous), which are upon, in, under, or may be produced from the surface thereof down to a depth of 12,000 feet below the surface of said land, including all rights of reverter; all salt water which is in, under, or may be produced from said lands, the exclusive right, by whatsoever methods now or hereafter known, as grantee deems advisable, to prospect for, investigate, explore for, drill for, produce, mine, extract, remove, and reduce to grantee's exclusive possession and ownership, all oil, gas, salt water, and all other minerals which are upon, in, under, or may be produced from said lands, as granted to Tenneco LT Corporation, a Delaware Corporation, by deed recorded December 10, 1974, Book 4872, Page 170, Official Records.

EXCEPT all oil, gas and other hydrocarbons, and all other minerals of whatever kind or character (all herein collectively called "minerals") now known to exist or hereafter discovered (it being intended that the word "minerals" as used herein shall be defined in the broadest sense of the word and shall include, but not be limited to, oil, gas, other hydrocarbons, and all other mineral substances and products, both metallic and nonmetallic, solid, liquid, or gaseous), which are upon, in, under, or may be produced from said real property all salt water (water containing over 10,000 P.P.M. T.D.S.) which is in, under, or may be produced from said real property; together with the specific rights enumerated and made a part of therein, all as reserved by Tenneco West, Inc., a Delaware Corporation, in Deed recorded August 31, 1938, Book 6158, Page 1098, Official Records.

PARCEL 6: (KRGP-1 UNIT A Unit A4) (APN 160-030-14 Ptn.)

That portion of the South half of Section 6, Township 30 South, Range 25 East, Hount Diablo Meridian, in the unincorporated area of the County of Kern, State of California, according to the Official Plat thereof, lying Southwesterly of the Southwesterly line of the State Highway as granted to the State of

California, by deed recorded March 24, 1957, Book 4037, Page 193, Official Records of said Kern County, and containing an area of 319 acres, more or less.

EXCEPT all oil, gas and other hydrocarbons, and all other minerals of whatever kind or character (all herein collectively called "minerals") now known to exist or hereafter discovered (it being intended that the word "minerals" as used herein shall be defined in the broadest sense of the word and shall include, but not be limited to, oil, gas, other hydrocarbons and all other mineral substances and products, both metallic and nonmetallic, solid, liquid, or gaseous), which are upon, in, under, or may be produced from said real property all salt water (water containing over 10,000 P.P.M., T.D.S.) which is in, under, or may be produced from said real property; together with the specific rights enumerated and made a part of therein, all as reserved by Tenneco West, Inc., a Delaware Corporation, in Deed recorded August 31, 1938, Book 6153, Page 1098, Official Records.

PARCEL 7: (KRGW-1 UNIT A Unit A4) (APN 160-030-14, 160-030-12 Ptn.)

That portion of the Southwest quarter of Section 5, Township 30 South, Range 25 East, Mount Diablo Meridian, in the unincorporated area of the County of Kern, State of California, according to the Official Plat thereof, lying Southwesterly of the Southwesterly line of State Highway as granted to the State of California, by deed recorded March 24, 1967, Book 4037, Page 193, Official Records of said Kern County, and containing an area of 52 acres, more or less.

EXCEPT all oil, gas and other hydrocarbons, and all other minerals of whatever kind or character (all herein collectively called "minerals") now known to exist or hereafter discovered (it being intended that the word "minerals" as used herein shall be defined in the broadest sense of the word and shall include, but not be limited to, oil, gas, other hydrocarbons and all other mineral substances and products, both metallic and nonmetallic, solid, liquid, or gaseous), which are upon, in, under, or may be produced from said real property all salt water (water containing over 10,000 P.P.M. T.D.S.) which is in, under, or may be produced from said real property; together with the specific rights enumerated and made a part of therein, all as reserved by Tenneco West, Inc., a Delaware Corporation, in Deed recorded August 31, 1938, Book 6158, Page 1098, Official Records.

PARCEL 8: (KRGW-1 UNIT A Unit A5) (APN 160-040-01, 160-040-02)

Section 7, Township 30 South, Range 25 East, Mount Diablo Meridian, in the unincorporated area of the County of Kern, State of California, according to the Official Plat thereof, and containing an area of 553 acres, more or less.

EXCEPT all oil, gas and other hydrocarbons, and all other minerals of whatever kind or character (all herein collectively called "minerals") now known to exist or hereafter discovered (it being intended that the word "minerals" as used herein shall be defined in the broadest sense of the word and shall include, but not be limited to, oil, gas, other hydrocarbons and all other mineral substances and products, both metallic and nonmetallic, solid, liquid, or gaseous), which are upon, in, under, or may be produced from said real property all salt water (water containing over 10,000 P.P.M. T.D.S.) which is in, under, or may be produced from said real property; together with

:

. . .

the specific rights enumerated and made a part of therein, all as reserved by Tenneco West, Inc., a Delaware Corporation, in Deed recorded August 31, 1988, Book 6158, Page 1098, Official Records.

the factor property and the second second

. . . . . . . .

٩

والمسارية والمراجع والمراجع والمراجع

z.

PARCEL 9: (KRGW-1 UNIT & Unit A6) (APN 160-040-03 Ptn.)

a an an an ann an a

That portion of Section 8, Township 30 South, Range 25 East, Mount Diablo Meridian, in the unincorporated area of the County of Kern, State of California, according to the Official Plat thereof, lying Southwesterly of the Southwesterly line of State Highway, as granted to the State of California, by deed recorded March 24, 1967, Book 4037, Page 193, Official Records of Said Kern County.

EXCEPT those portions conveyed to the Kern County Water Agency, a political subdivision of the State of California, for the Cross Valley Canal and Cross Valley Canal Pumping Plant Number 1, by FINAL ORDER OF CONDEMNATION, SUPERIOR COURT, KERN COUNTY, Case Number 126302, a certified copy thereof was recorded December 1, 1981, Book 5421, Page 1531, of Official Records.

Containing an area, after said exception, of 546 acres, more or less.

ALSO EXCEPT all oil, gas and other hydrocarbons, and all other minerals of whatever kind or character (all herein collectively called "minerals") now known to exist or hereafter discovered (it being intended that the word "minerals" as used herein shall be defined in the broadest sense of the word and shall include, but not be limited to, oil, gas, other hydrocarbons and all other mineral substances and products, both metallic and nonmetallic, solid, liquid, or gaseous), which are upon, in, under, or may be produced from said real property all salt water (water containing over 10,000 P.P.M. T.D.S.) which is in, under, or may be produced from said real property; together with the specific rights enumerated and made a part of therein, all as reserved by Tenneco West, Inc., a Delaware Corporation, in Deed recorded August 31, 1988, Book 6158, Page 1098, Official Records.

PARCEL 10: (KRGW-1 UNIT B Unit B1) (APN 160-050-01 Ptn.)

That portion of Section 9, Township 30 South, Range 25 East, Mount Diablo Meridian, in the unincorporated area of the County of Kern, State of California, according to the Official Plat thereof, lying Southwesterly of the Southwesterly line of State Highway as granted to the State of California, by deed recorded March 24, 1967, Book 4037, Page 193, Official Records of said County.

EXCEPT those portions conveyed to the Kern County Water Agency, a political subdivision of the State of California, for the Cross Valley Canal and Cross Valley Canal Pumping Plant Number 1 by FINAL ORDER OF CONDEMNATION, SUPERIOR COURT OF KERN COUNTY, Case Number 126302; a certified copy thereof was recorded December 1, 1981, in Book 5421, Page 1531, Official Records.

Containing an area, after said exception, of 85 acres, more or less.

ALSO EXCEPT all oil, gas and other hydrocarbons, and all other minerals of whatever kind or character (all herein collectively called "minerals") now known to exist or hereafter discovered (it being intended that the word "minerals" as used herein shall be defined in the broadest sense of the word

..

NG¥ 2 1 1995

3

سار ومحمد سنا الحاف بالمحمد والتواليو ورا

and shall include, but not be limited to, oil, gas, other hydrocarbons and all other mineral substances and products, both metallic and nonmetallic, solid, liquid, or gaseous), which are upon, in, under, or may be produced from said real property all salt water (water containing over 10,000 P.P.M. T.D.S.) which is in, under, or may be produced from said real property; together with the specific rights enumerated and made a part of therein, all as reserved by Tenneco West, Inc., a Delaware Corporation, in Deed recorded August 31; 1938, Book 6158, Page 1098, Official Records.

նալին է է ներունը նախագրհները է, որվաք գրաց նվեր այն նրատանցել չնկցել չներ, այս գալան նրարենալ է է ենք է եր նրարդենը պարոն, եր է է է է է

. . . . . . . . .

2

PARCEL 11: (KRGW-1 UNIT A Unit A7 and UNIT B Unit B4) (APN 160-090-03)

Section 17, Township 30 South, Range 25 East, Mount Diablo Meridian, in the unincorporated area of the County of Kern, State of California, according to the Official Plat thereof.

EXCEPT that portion conveyed to the Kern County Water Agency, a political subdivision of the State of California, for the Cross Valley Canal by the FINAL ORDER OF CONDEMNATION, SUPERIOR COURT OF KERN COUNTY, Case Number 126302; a certified copy thereof was recorded December 1, 1981, in Book 5421, Page 1531, Official Records.

Containing an area of 604 acres, more or less.

ALSO EXCEPT all oil, gas and other hydrocarbons, and all other minerals of whatever kind or character (all herein collectively called "minerals") now known to exist or hereafter discovered (it being intended that the word "minerals" as used herein shall be defined in the broadest sense of the word and shall include, but not be limited to, oil, gas, other hydrocarbons, and all other mineral substances and products, both metallic and nonmetallic, solid, liquid, or gaseous), which are upon, in, under, or may be produced from said real property all salt water (water containing over 10,000 P.P.H. T.D.S.) which is in, under, or may be produced from said real property; together with the specific rights enumerated and made a part of therein, all as reserved by Tenneco West, Inc., a Delaware Corporation, in Deed recorded August 31, 1988, Book 6158, Page 1098, Official Records.

PARCEL 12: (KRGW-1 UNIT B Unit B3) (APN 160-080-01 Ftn.)

That portion of Section 16, Township 30 South, Range 25 East, Mount Diablo Meridian, in the unincorporated area of the County of Kern, State of California, according to the Official Plat thereof, lying Southwesterly of the Southwesterly line of State Highway, as granted to the State of California, by deed recorded March 24, 1967, Book 4037, Page 193, Official Records.

EXCEPT that portion conveyed to the Kern County Water Agency, a political subdivision of the State of California, for the Cross Valley Canal in FINAL ORDER OF CONDEMNATION, SUPERIOR COURT OF KERN COUNTY, Case Number 126302; a certified copy thereof was recorded December 1, 1981, Book 5421, Page 1531, Official Records.

Containing an area, after said exception, of S91 acres, more or less.

ALSO EXCEPT all oil, gas and other hydrocarbons, and all other minerals of whatever kind or character (all herein collectively called "minerals") now known to exist or hereafter discovered (it being intended that the word

RECORDERS MEMO POOR RECORDEL REPRODUCTION DUE TO QUALITY OF PRINT OR TYPE ON ORIGINAL DOCUMENT.

٩

NOV 2 1 1995

"minerals" as used herein shall be defined in the broadest sense of the word and shall include, but not be limited to, oil, gas, other hydrocarbons, and all other mineral substances and products, both metallic and nonmetallic, solid, liquid, or gaseous), which are upon, in, under, or may be produced from said real property all salt water (water containing over 10,000 p.p.M. T.D.S.) which is in, under, or may be produced from said real property; together with the specific rights enumerated and made a part of therein, all as reserved by Tenneco West, Inc., a Delaware Corporation, in Deed recorded August 31, 1938, Book 6158, Page 1098, Official Records.

PARCEL 13: [KRGW-1 UNIT B Unit B2] (APN 160-080-02 Ptn.)

That portion of Section 15, Township 30 South, Range 25 East, Mount Diablo Meridian, in the unincorporated area of the County of Kern, State of California, according to the Official Plat thereof, lying Southwesterly of the Southwesterly line of State Highway, granted to the State of California, by dead recorded March 24, 1967, Book 4037, Page 193, Official Records, containing an area of 154 acres, more or less.

EXCEPT all oil, gas and other hydrocarbons, and all other minerals of whatever kind or character (all herein collectively called "minerals") now known to exist or hereafter discovered (it being intended that the word "minerals" as used herein shall be defined in the broadest sense of the word and shall include, but not be limited to, oil, gas, other hydrocarbons and all other mineral substances and products, both metallic and nonmetallic, solid, liquid, or gaseous), which are upon, in, under, or may be produced from said real property all salt water (water containing over 10,000 P.P.M. T.D.S.) which is in, under, or may be produced from said real property; together with the specific rights enumerated and made a part of therein, all as reserved by Tennaco West, Inc., a Delaware Corporation, in Deed recorded August 31, 1988, Book 6158, Page 1098, Official Records.

PARCEL 14: [KRGW-1 UNIT B Unit B6] (APN 160-100-09, 160-100-10, 160-100-04, 160-100-05)

Section 20, Township 30 South, Range 25 East, Hount Diablo Meridian, in the unincorporated area of the County of Kern, State of California, according to the Official Plat thereof.

EXCEPT that portion conveyed to the Kern County Water Agency, a political subdivision of the State of California, for the Cross Valley Canal by FINAL ORDER OF CONDEMNATION, SUPERIOR COURT, KERN COUNTY, Case Number 126302, a certified copy thereof was recorded December 1, 1961, Book 5421, Page 1531, Official Records.

Containing an area, after said exception, cf 642 acres, more or less.

ALSO EXCEPT from the Southwest quarter of the Southeast quarter of the Southwest quarter and the South half of the Southwest quarter of the Southwest quarter of said Section, all of the oil, gas, and other minerals of whatsoever kind or character whether now known to exist or hereafter discovered (it being intended that the work "minerals" as used in this mineral grant deed shall be defined in the broadest sense of the word and shall include, but not be limited to, all hydrocarbons and all other minerals substances and products,

. -

NON D (995)

**First American Title** 

both metallic and nonmetallic, solid, liquid, or gasebus), which are upon, in, under, or may be produced from the surface thereof down to a depth of 12,000 feet below the surface of said land, including all rights of reverter; all salt water which is in, under, or may be produced from said lands, the exclusive right, by whatsoever methods now or hereafter known, as grantee deems advisable, to prospect for, investigate, explore for, drill for, produce, mine, extract, remove and reduce to grantee's exclusive possession and ownership, all oil, gas, salt water, and all other minerals which are upon, in, under, or may be produced from said lands, as granted to Tenneco LT Corporation, a Delaware Corporation, by deed recorded December 10, 1974, Book 4872, Page 170, Official Records.

ALSO EXCEPT all oil, gas and other hydrocarbons, and all other miherals of whatever kind or character (all herein collectively called "minerals") now known to exist or hereafter discovered (it being intended that the word "minerals" as used herein shall be defined in the broadest sense of the word and shall include, but not be limited to, oil, gas, other hydrocarbons and all other mineral substances and products, both metallic and nonmetallic, solid, liquid, or gaseous), which are upon, in, under, or may be produced from said real property all salt water (water containing over 10,000 P.P.M. T.D.S.) which is in, under, or may be produced from said real property; together with the specific rights enumerated and made a part of therein, all as reserved by Tenneco West, Inc., a Delaware Corporation, in Deed recorded August 31, 1988, Book 6158, Page 1098, Official Records.

PARCEL 15: (KRGW-1 UNIT B Unit B7) (APN 160-110-13)

The North half of Section 21, Township 30 South, Rance 25 East, Mount Diablo Meridian, in the unincorporated area of the County of Kern, State of California, according to the Official Plat thereof, containing an area of 320 acres, more or less.

EXCEPT all oil, gas and other hydrocarbons, and all other minerals of whatever kind or character (all herein collectively called "minerals") now known to exist or hereafter discovered (it being intended that the word "minerals" as used herein shall be defined in the broadest sense of the word and shall include, but not be limited to, oil, gas, other hydrocarbons, and all other mineral substances and products, both metallic and nonmetallic, solid, liquid, or gaseous), which are upon, in, under, or may be produced from said real property all salt water (water containing over 10,000 P.P.M. T.D.S.) which is in, under, or may be produced from said real property; together with the specific rights enumerated and made a part of therein, all as reserved by Tenneco West, Inc., a Delaware Corporation, in Deed recorded August 31, 1988, Book 6158, Page 1098, Official Records.

PARCEL 16: (KRGW-1 UNIT B Unit 88) (APN 160-110-10 Ptn.)

That portion of the Northeast quarter of Section 22, Township 30 South, Range 25 East, Mount Diablo Meridian, in the unincorporated area of the County of Kern, State of California, according to the Official Plat thereof, lying Southwesterly of the Southwesterly line of State Highway, as granted to State of California, by deed recorded March 24, 1967, Book 4037, Page 193, Official Records.

Containing an area of 138 acres, more or less.

NOV 2 1 1995

EXCEPT all oil, gas and other hydrocarbons, and all other minerals of whatever kind or character (all herein collectively called "minerals") now known to exist or hereafter discovered (it being intended that the word "minerals" as used herein shall be defined in the broadest sense of the word and shall include, but not be limited to, oil, gas, other hydrocarbons, and all other mineral substances and products, both metallic and nonmetallic, solid, liquid, or gaseous), which are upon, in, under, or may be produced from said real property all salt water (water containing over 10,000 P.P.M. T.D.S.) which is in, under, or may be produced from said real property; together with the specific rights enumerated and made a part of therein, all as reserved by Tenneco West, Inc., a Delaware Corporation, in Deed recorded August 31, 1988, Book 6158, Page 1098, Official Records.

PARCEL 17: (KRGW-1 UNIT B Unit B9 and UNIT C Unit C6) (APN 160-120-39, 160-120-40 Ptn.)

That portion of the West half and that portion of the Southeast quarter of Section 23, Township 30 South, Range 25 East, Mount Diablo Meridian, in the unincorporated area of the County of Kern, State of California, according to the Official Plat thereof, lying Southwesterly of the Southwesterly line of State Highway, as granted to State of California, by deed recorded March 24, 1967, Book 4037, Page 193, Official Records of said County.

EXCEPT that portion conveyed to West Kern Water District, by deed recorded August 22, 1988, Book 6155, Page 1405, Official Records. Containing an area, after said exception, of 99 acres, more or less.

ALSO EXCEPT all oil, gas and other hydrocarbons, and all other minerals of whatever kind or character (all herein collectively called "minerals") now known to exist or hereafter discovered (it being intended that the word "minerals" as used herein shall be defined in the broadest sense of the word and shall include, but not be limited to, oil, gas, other hydrocarbons, and all other mineral substances and products, both metallic and nonmetallic, solid, liquid, or gaseous), which are upon, in, under, or may be produced from said real property all salt water (water containing over 10,000 P.P.M. T.D.S.) which is in, under, or may be produced from said real property; together with the specific rights enumerated and made a part of therein, all as reserved by Tenneco West, Inc., a Delaware Corporation, in Deed recorded August 31, 1938, Spok 6148, Page 1093, Official Records.

PARCEL 18: (KRGW-1 UNIT C Unit C3) (APN 160-140-15, 160-140-18)

The Northeast quarter of Section 28, Township 30 South, Range 25 East, Mount Diablo Meridian, in the unincorporated area of the County of Kern, State of California, according to the Official Plat thereof, containing an area of 160 acres, more or less.

EXCEPT from the Southwest quarter of the Northeast guarter of the Northeast quarter; the South half of the Northwest quarter of the Northeast quarter; all of the oil, gas, and other minerals of whatsoever kind or character whether now known to exist or hereafter discovered (it being intended that the word "minerals" as used in this mineral grant deed shall be defined in the broadest sense of the word and shall include, but not be limited to, all hydrocarbons and all other minerals substances and products, both metallic and nonmetallic,

NGV 2 1 1995

3

solid, liquid, or gaseous), which are upon. in, under, or may be produced from the surface thereof down to a depth of 12,000 feet below the surface of said land, including all rights of reverter; all salt water which is in, under, or may be produced from said lands, the exclusive right, by whatsoever methods now or hereafter known, as grantee deems advisable, to prospect for, investigate, explore for, drill for, produce, mine, extract, remove and reduce to grantee's exclusive possession and ownership, all oil, gas, salt water, and all other minerals which are upon, in, under, or may be produced from said lands, as granted to Tenneco LT Corporation, a Delaware Corporation, by deed recorded December 10, 1974, Book 4872, Page 170, Official Records.

ALSO EXCEPT all oil, gas, and other hydrocarbons, and all other minerals of whatever kind or character (all herein collectively called "minerals") now known to exist or hereafter discovered (it being intended that the word "minerals" as used herein shall be defined in the broadest sense of the word and shall include, but not be limited to, oil, gas, other hydrocarbons, and all other mineral substances and products, both metallic and nonmetallic, solid, liquid, or gaseous), which are upon, in, under, or may be produced from said real property all salt water (water containing over 10,000 P.P.M. T.D.S.) which is in, under, or may be produced from said real property; together with the specific rights enumerated and made a part of therein, all as reserved by Tenneco West, Inc., a Delaware Corporation, in Deed recorded August 31, 1988, Book 6158, Page 1098, Official Records.

PARCEL 19: (KRGW-1 UNIT C Unit C2) (APN 160-140-03, 160-140-04)

Section 27, Township 30 South, Range 25 East, Mount Diablo Meridian, in the unincorporated area of the County of Kern, State of California, according to the Official Plat thereof, containing an area of 638 acres, more or less.

EXCEPT from the Southwest quarter of the Southwest quarter of the Northeast quarter; the Northwest quarter of the Southeast quarter of the Northwest quarter; the South half of the Southeast quarter of the Northwest quarter; the Southwest quarter of the Northwest quarter; the West half of the Northeast quarter of the Southeast quarter; the Northwest quarter of the Southeast quarter, the South half of the Southeast quarter; and the Southwest quarter of said Section; all of the oil, gas and other minerals of whatsoever kind or character whether now known to exist or hereafter discovered (it being intended that the word "minerals" as used in this mineral grant deed shall be defined in the broadest sense of the word and shall include, but not be limited to, all hydrocarbons and all other minerals substances and products, both metallic and nonmetallic, solid, liquid, or gaseous), which are upon, in, under, or may be produced from the surface thereof down to a depth of 12,000 feet below the surface of said land, including all rights of reverter; all salt water which is in, under, or may be produced from said lands, the exclusive right, by whatsoever methods now or hereafter known, as grantee deems advisable, to prospect for, investigate, explore for, drill for, produce, mine, extract, remove and reduce to grantee's exclusive possession and ownership, all oil, gas, salt water, and all other minerals which are upon, in, under, or may be produced from said lands, as granted to Tenneco LT Corporation, a Delaware Corporation, by deed recorded December 10, 1974, Book 4872, Page 170, Official Records.

NOV 2 1 1995

a

ALSO EXCEPT all oil, gas and other hydrocarbons and all other minerals of whatever kind or character (all herein collectively called "minerals") now known to exist or hereafter discovered (it being intended that the word "minerals" as used herein shall be defined in the broadest sense of the word and shall include, but not be limited to oil, gas, other hydrocarbons and all other mineral substances and products, both metallic and non-metallic, solid, liquid, or gaseous), which are upon, in, under or may be produced from said real property all salt water (water containing over 10,000 P.P.H. T.D.S.) which is in, under or may be produced from said real property; together with the specific rights enumerated and made a part of therein, all as reserved by Tenneco West, Inc., a Delaware Corporation, in Deed recorded August 31, 1988 in Book 6158 Page 1098, of Official Records.

PARCEL 20: (XRGW-1 UNIT C Unit Cl) (APN 160-130-07)

The Northwest quarter of Section 26, Township 30 South, Range 25 East, Mount Diablo Meridian, in the unincorporated area of the County of Kern, State of California, according to the Official Plat thereof.

EXCEPTING the East half of the East half of said Northwest quarter, containing an area, after said exception, of 120 acres, more or less.

ALSO EXCEPT of whatever kind or character (all herein collectively called "minerals") now known to exist or hereafter discovered (it being intended that the word "minerals" as used herein shall be defined in the broadest sense of the word and shall include, but not be limited to, oil, gas, other hydrocarbons, and all other mineral substances and products, both metallic and nonmetallic, solid, liquid, or gaseous), which are upon, in, under, or may be produced from said real property all salt water (water containing over 10,000 P.P.M. T.D.S.) which is in, under, or may be produced from said real property; together with the specific rights enumerated and made a part of therein, all as reserved by Tenneco West, Inc., a Delaware Corporation, in Deed recorded August 31, 1988, Book 6158, Page 1098, Official Records.

PARCEL 21: (KRGW-1 UNIT C Unit C4) (APN 160-170-03, 160-170-04)

Section 34, Township 30 South, Range 25 East, Mount Diablo Meridian, in the unincorporated area of the County of Kern, State of California. according to the Official Plat thereof, containing an area of 639 acco. more or less.

EXCEPT from the North half; the North half of the South half, the Northeast quarter of the Southeast quarter of the Southwest quarter; the North half of the Southwest quarter of the Southeast quarter; the Southeast quarter of the Southwest quarter of the Southeast quarter; and the Southeast quarter of the Southeast quarter of said Section, all of the oil, gas and other minerals of whatsoever kind or character whether now known to exist or hereinafter discovered (it being intended that the word "minerals" as used in this Mineral Grant Deed shail be defined in the broadest sense of the word and shall include, but not be limited to, all hydrocarbons and all other mineral substances and products, both metallic and nonmetallic, solid, liquid, or gaseous) which are upon, in, under, or may be produced from the surface thereof down to a depth of 12,000 feet below the surface of said land, including all rights of reverter; all salt water which is in, under, or may be produced from said lands, the exclusive right, by whatsoever methods now or hereafter known, as grantee deems advisable, to prospect for, investigate, explore for, drill

NCV 2 1 1995

÷

a

for, produce, mine, extract, remove and reduce to grantee's exclusive possession and ownership, all oil, gas, salt water, and all other minerals which are upon, in, under, or may be produced from said lands, as granted to Tenneco LT Corporation, a Delaware Corporation, by Deed recorded December 10, 1974, Book 4872, Page 170, Official Records.

ALSO EXCEPT all oil, gas and other hydrocarbons, and all other minerals of whatever kind or character (all herein collectively called "minerals") now known to exist or hereafter discovered (it being intended that the word "minerals" as used herein shall be defined in the broadest sense of the word and shall include, but not be limited to, oil, gas, other hydrocarbons, and all other mineral substances and products, both metallic and nonmetallic, solid, liquid, or gaseous), which are upon, in, under, or may be produced from said real property all salt water (water containing over 10,000 P.P.M. T.D.S.) which is in, under, or may be produced from said real property; together with the specific rights enumerated and made a part of therein, all as reserved by Tenneco West, Inc., a Delaware Corporation, in Deed recorded August 31, 1983, Book 6158, Page 1098, Official Records.

PARCEL 22: (KRGW-1 UNIT C Unit C5) (APN 160-180-01, 160-180-02 Ptn.)

Section 35, Township 30 South, Range 25 East, Mount Diablo Meridian, in the unincorporated area of the County of Kern, State of California, according to the Official Plat thereof.

EXCEPTING THEREFROM that portion described in Director's Deed, KRGW-1-A, - recorded March 22, 1990, Book 6360, Page 1927, Official Records, being more or less recited herein as follows:

That portion of Section 35, Township 30 South, Range 25 East, Mount Diablo Meridian, County of Kern, State of California, according to the Official Plat thereof, lying South of the South right of way line of State Highway 119, Baid right of way being more particularly described in State Highway Deed to the State of California, recorded January 15, 1937, Book 683 Page 74, Official Records of said Kern County.

EXCEPTING THEREFROM the East 758.43 feet of said Section 35, as described in Easement Deed to the State of California, recorded January 2, 1964, Book 3677, Page 293, Official Records of said County,

Containing an area, after said exception, of 638 acres, more or less.

EXCEPT from the West half; the Northwest quarter of the Northwest quarter of the Northeast quarter; the South half of the Northwest quarter of the Northeast quarter; the Southwest quarter of the Northeast quarter of the Northeast quarter; the Southwest quarter of the Northeast quarter; the West half of the Southeast quarter of the Northeast quarter; the Northwest quarter of the Southeast quarter, the West half of the Northeast quarter of the Southeast quarter; the North half of the Southwest quarter of the Southeast quarter; the North half of the Southwest quarter of the Southeast quarter; the Southwest quarter of the Southwest quarter of the Southeast

NOV 2 1 1995

.

. .

quarter; and the Northwest quarter of the Southeast quarter of the Southeast quarter of said Section. all of the oil, gas, and other minerals of whatscever kind or character whether now known to exist or hereafter discovered (it being intended that he word "minerals" as used in this Mineral Grant Deed shall be defined in the broadest sense of the word and shall include, but not be limited to, all hydrocarbons and all other mineral substances and products, both metallic and nonmetallic, solid, liquid, or gaseous) which are upon, in. under, or may be produced from the surface thereof down to a depth of 12,000 feet below the surface of said land, including all rights of reverter; all salt water which is in, under, or may be produced from said lands, the exclusive right, by whatsoever methods now or hereafter known, as grantee deems advisable, to prospect for, investigate, explore for, drill for, produce, mine, extract, remove and reduce to grantee's exclusive possession and ownership, all oil, gas, salt water, and all other minerals which are upon, in, under, or may be produced from said lands, as granted to Tenneco LT Corporation, a Delaware Corporation, by Deed recorded December 10, 1974, Book 4872, Page 170, Official Records.

ALSO EXCEPT all oil, gas and other hydrocarbons, and all other minerals of whatever kind or character (all herein collectively called "minerals") now known to exist or hereafter discovered (it being intended that the word "minerals" as used herein shall be defined in the broadest sense of the word and shall include, but not be limited to, oil, gas, other hydrocarbons, and all other mineral substances and products, both metallic and nonmetallic, solid, liquid, or gaseous), which are upon, in, under, or may be produced from said real property all salt water (water containing over 10,000 P.P.M. T.D.S.) which is in, under, or may be produced from said real property; together with the specific rights enumerated and made a part of therein, all as reserved by Tenneco West, Inc., a Delaware Corporation, in Deed recorded August 31, 1938, Book 6158, Page 1098, Official Records.

PARCEL 23: (KRGW-3 UNIT A Unit A1 and UNIT B Unit B1) (APN 160-020-04)

The South half of Section 3, Township 30 South, Range 25 East, Mount Diablo Meridian, in the unincorporated area of the County of Kern, State of California, according to the Official Plat thereof.

EXCEPT that portion conveyed to the Kern County Water Agency, a political subdivision of the State of California, for the Cross Valley Canal by FINAL ORDER OF CONDEMNATION, SUPERIOR COURT, KLRN COUNTY, Case Number 126302; a certified copy thereof was recorded December 1, 1981, Book 5421, Page 1531, Official Records.

Containing an area, after said exception, of 300 acres, more or less.

ALSO EXCEPT all oil, gas and other hydrocarbons, and all other minerals of whatever kind or character (all herein collectively called "minerals") now known to exist or hereafter discovered (it being intended that the word "minerals" as used herein shall be defined in the broadest sense of the word and shall include, but not be limited to, oil, gas, other hydrocarbons, and all other mineral substances and products, both metallic and nonmetallic, solid, liquid, or gaseous), which are upon, in, under, or may be produced from said real property all salt water (water containing over 10,000 P.P.M. T.D.S.) which is in, under, or may be produced from said real property; together with

...

NOV 2 1 1995

Ĩ

the specific rights enumerated and made a part of therein, all as reserved by Tenneco West, Inc., a Delaware Corporation, in Deed recorded August 31, 1983, Book 6158, Page 1098, Official Records.

÷

٩.

PARCEL 24: (KRGW-3 UNIT A Unit A2 and UNIT B Unit B2) (APN 150-020-06)

The Southwest quarter of Section 4, Township 30 South, Range 25 East, Mount Diablo Meridian, in the unincorporated area of the County of Kern, State of California, according to the Official Plat thereof.

EXCEPT that portion conveyed to the Kern County Water Agency, a political subdivision of the State of California, for the Cross Valley Canal by FINAL ORDER OF CONDEMNATION, SUPERIOR COURT, KERN COUNTY, Case Number 126302; a certified copy thereof was recorded December 1, 1981, Book 5421, Page 1531, Official Records.

Containing an area, after said exceptions, of 159 acres, more or less.

ALSO EXCEPT all oil, gas and other hydrocarbons, and all other minerals of whatever kind or character (all herein collectively called "minerals") now known to exist or hereafter discovered (it being intended that the word "minerals" as used herein shall be defined in the broadest sense of the word and shall include, but not be limited to, oll, gas, other hydrocarbons, and all other mineral substances and products, both metallic and nonmetallic, solid, liquid, or gaseous), which are upon, in, under, or may be produced from said real property all salt water (water containing over 10,000 P.P.M. T.D.S.) which is in, under, or may be produced from said real property; together with the specific rights enumerated and made a part of therein, all as reserved by Tenneco West, Inc., a Delaware Corporation, in Deed recorded August 31, 1988, Book 6158, Page 1098, Official Records.

PARCEL 25: (KEGW-3 UNIT & Unit A2 and UNIT B Unit B2) (APN 160-020-08)

PARCEL 2, in the unincorporated area of the County of Kern, State of California, as shown on amended Parcel Map NO. 1450, filed February 6, 1974, in the Office of the County Recorder of Kern County.

EXCEPT that portion conveyed to the Kern County Water Agency. a political subdivision of the State of California, for the Cross Valley Canal by FINAL ORDER OF CONDEMNATION, SUPERIOR COURT, KERN COUNTY, Case Number 126302; a certified copy thereof was recorded December 1, 1981, Book 5421, Page 1531, Official Records.

Said land is a division of a portion of the East half of Section 4, Township 30 South, Range 25 East, Mount Diablo Meridian.

Containing an area, after said exception, of 153 acres, more or less.

ALSO EXCEPT all oil, gas and other hydrocarbons, and all other minerals of whatever kind or character (all herein collectively called "minerals") now known to exist or hereafter discovered (it being intended that the word "minerals" as used herein shall be defined in the broadest sense of the word and shall include, but not be limited to, oil, gas, other hydrocarbons, and all other mineral substances and products, both metallic and nonmetallic, solid, liquid, or gaseous), which are upon, in, under, or may be produced from said

NOV 2 1 1995

real property all salt water (water containing over 10,000 P.P.M. T.D.S.) which is in, under, or may be produced from said real property; together with the specific rights enumerated and made a part of therein, all as reserved by Tenneco West, Inc., a Delaware Corporation, in Deed recorded August 31, 1933, Book 6158, Page 1098, Official Records.

ł

٦

PARCEL 26: (KRGW-3 UNIT A Unit A3) (APN 160-030-12 Pta.)

That portion of the South half of Section 5, Township 30 South, Range 25 East, Mount Diablo Meridian, in the unincorporated area of the County of Kern, State of California, according to the Official Plat thereof, lying Northeasterly of the Northeasterly line of the State Highway, as granted to the State of California, by deed recorded March 24, 1967, Book 4037, Page 193, Official Records.

EXCEPT the Southeast quarter of the Southeast quarter of said Section 5.

Containing an area, after said exception, of 212 acres, more or less.

ALSO EXCEPT all oil, gas and other hydrocarbons, and all other minerals of whatever kind or character (all herein collectively called "minerals") now known to exist or hereafter discovered (it being intended that the word "minerals" as used herein shall be defined in the broadest sense of the word and snall include, but not be limited to, oil, gas, other hydrocarbons, and all other mineral substances and products, both metallic and nonmetallic, solid, liquid, or gaseous), which are upon, in, under, or may be produced from said real property all salt water (water containing over 10,000 P.P.M. T.D.S.) which is in, under, or may be produced from said real property; together with the specific rights enumerated and made a part of therein, all as reserved by Tenneco West, Inc., a Delaware Corporation, in Deed recorded August 31, 1988, Book 6158, Page 1098, Official Records.

PARCEL 27: (KRGW-3 UNIT & Unit A4) (APN 160-030-10)

The Southeast quarter of the Southeast quarter of Section 5, Township 30 South, Range 25 East, Mount Diablo Meridian, in the unincorporated area of the County of Kern, State of California, according to the Official Plat thereof.

Containing an area of 41 acres, more or less.

EXCEPT all oil, gas and other hydrocarbons, and all other minerals of whatever kind or character (all herein collectively called "minerals") now known to exist or hereafter discovered (it being intended that the word "minerals" as used herein shall be defined in the broadest sense of the word and shall include, but not be limited to, oil, gas, other hydrocarbons, and all other mineral substances and products, both metallic and nonmetallic, solid, liquid, or gaseous), which are upon, in, under, or may be produced from said real property all salt water (water containing over 10,000 P.P.M. T.D.S.) which is in, under, or may be produced from said real property; together with the specific rights enumerated and made a part of therein, all as reserved by Tenneco West, Inc., a Delaware Corporation, in Deed recorded August 31, 1933, Book 6158, Page 1098, Official Records.

NOV 2 1 1995

PARCEL 28: (KRGW-3 UNIT & Unit A5) (APN 160-030-14 Ptr.)

That portion of the Southeast quarter of Section 6, Township 30 South, Range 25 East, Mount Diablo Meridian, in the unincorporated area of the County of Kern, State of California, according to the Official Plat thereof, lying Northeasterly of the Northeasterly line of the State Highway, as granted to the State of California, by deed recorded March 24, 1967, Book 4037, Page 193, Official Records.

Containing an area of 2 acres, more or less.

EXCEPT all oil, gas and other hydrocarbons, and all other minerals of whatever kind or character (all herein collectively called "minerals") now known to exist or hereafter discovered (it being intended that the word "minerals" as used herein shall be defined in the broadest sense of the word and shall include, but not be limited to, oil, gas, other hydrocarbons, and all other mineral substances and products, both metallic and nonmetallic, solid, liquid, or gaseous), which are upon, in, under, or may be produced from said real property all salt water (water containing over 10,000 P.P.M. T.D.S.) which is in, under, or may be produced from said real property; together with the specific rights enumerated and made a part of therein, all as reserved by Tenneco West, Inc., a Delaware Corporation, in Deed recorded August 31, 1988, Book 6158, Page 1098, Official Records.

PARCEL 29: (KRGW-3 UNIT A Unit A6) (APN 160-040-03 Ptn.)

That portion of Section 8, Township 30 South, Range 25 East, Mount Diablo Meridian, in the unincorporated area of the County of Kern, State of California, according to the Official Plat thereof, lying Northeasterly of the Northeasterly line of the State Highway, as granted to the State of California, by deed recorded March 24, 1967, Book 4037, Page 193, Official Records.

Containing an area of 70 acres, more or less.

EXCEPT all oil, gas and other hydrocarbons, and all other minerals of whatever kind or character (all herein collectively called "minerals") now known to exist or hereafter discovered (it being intended that the word "minerals" as used herein shall be defined in the bro Jost sense of the word and shall include, but not be limited to, oil, gas, other hydrocarbons, and all other mineral substances and products, both metallic and nonmetallic, solid, liquid, or gaseous), which are upon, in, under, or may be produced from said real property all salt water (water containing over 10,000 P.P.M. T.D.S.) which is in, under, or may be produced from said real property; together with the specific rights enumerated and made a part of therein, all as reserved by Tenneco West, Inc., a Delaware Corporation, in Deed recorded August 31, 1988, Book 6158, Page 1098, Official Records.

PARCEL 30: (KRGW-3 UNIT A Unit A7 and UNIT B Unit B3; (APN 160-050-01 Ptn.)

That portion of Section 9, Township 30 South, Range 25 East, Mount Diablo Meridian, in the unincorporated area of the County of Kern, State of California, according to the Official Plat thereof, lying Northeasterly of the

NO7 2 1 1995

First American Title

Ŧ

Northeasterly line of the State Highway, as granted to the State of California, by deed recorded March 24, 1967, Book 4037, Page 193, Official Records.

÷

1

EXCEPT that portion conveyed to the Kern County Water Agency, a political subdivision of the State of California, for the Cross Valley Canal by FINAL ORDER OF CONDEMNATION, SUPERIOR COURT, KERN COUNTY, Case Number 126302; a certified copy thereof was recorded December 1, 1981, Book 5421, Page 1531, Official Records.

Containing an area, after said exception, of 505 acres, more or less.

ALSO EXCEPT all oil, gas and other hydrocarbons, and all other minerals of whatever kind or character (all herein collectively called "minerals") now known to exist or hereafter discovered (it being intended that the word "minerals" as used herein shall be defined in the broadest sense of the word and shall include, but not be limited to, oil, gas, other hydrocarbons, and all other mineral substances and products, both metallic and nonmetallic, solid, liquid, or gaseous), which are upon, in, under, or may be produced from said real property all salt water (water containing over 10,000 P.P.M. T.D.S.) which is in, under, or may be produced from said real property; together with the specific rights enumerated and made a part of therein, all as reserved by Tenneco West, Inc., a Delaware Corporation, in Deed recorded August 31, 1988, Book 6158, Page 1098, Official Records.

PARCEL 31: (KRGW-3 UNIT B Unit B4) (APN 160-050-04)

All of Section 10, Township 30 South, Range 25 East, Mount Diablo Meridian, in the unincorporated area of the County of Kern, State of California, according to the Official Plat thereof.

Containing an area of 638 acres, more or less.

EXCEPT all oil, gas and other hydrocarbons, and all other minerals of whatever kind or character (all herein collectively called "minerals") now known to exist or hereafter discovered (it being intended that the word "minerals" as used herein shall be defined in the broadest sense of the word and shall include, but not be limited to, cil; gas, other hydrocarbons, and all other mineral substances and products, both metallic and nonmetallic, solid, liquid, or gaseous), which are upon, in, under, or may be produced from said real property all salt water (water containing over 10,000 P.P.M. T.D.S.) which is in, under, or may be produced from said real property; together with the specific rights enumerated and made a part of therein, all as reserved by Tenneco West, Inc., a Delaware Corporation, in Deed recorded August 31, 1988, Book 6158, Page 1098, Official Records.

PARCEL 32: (KRGW-3 UNIT B Unit 85) (APN 160-060-01, 160-060-02, 160-060-03)

All of Section 11, Township 30 South, Range 25 East, Mount Diablo Meridian, in the unincorporated area of the County of Kern, State of California, according to the Official Plat thereof.

..

Containing an area of 638 acres, more or less.

NOV 2 1 1995

unga - taka kada ing kalana saka saka sa sa sa

Ì

٩

EXCEPT all oil, gas and other hydrocarbons, and all other minerals of whatever kind or character (all herein collectively called "minerals") now known to exist or hereafter discovered (it being intended that the word "minerals" as used herein shall be defined in the broadest sense of the word and shall include, but not be limited to, oil, gas, other hydrocarbons and all other mineral substances and products, both metallic and non-metallic, solid, liquid, or gaseous), which are upon, in, under, or may be produced from said real property all salt water (water containing over 10,000 p.p.M. T.D.S.) which is in, under, or may be produced from said real property; together with the specific rights enumerated and made a part of therein, all as reserved by Tenneco West, Inc., a Delaware Corporation, in Deed recorded August 31, 1983, Book 6158, Page 1098, Official Records.

م بد بیشمو در ۲۰

PARCEL 33: (KRGW-3 UNIT B Unit 86) (APN 160-070-03, 160-070-04, 160-070-02, 160-070-11)

All of Section 14, Township 30 South, Range 25 East, Mount Diablo Meridian, in the unincorporated area of the County of Kern, State of California, according to the Official Plat thereof.

EXCEPT that portion described as:

And the set of the s

BEGINNING at the iron pipe with a 4 inch brass cap (stamped R.E. 2312, 1937) marking the Northwest corner of Section 14, Township 3D South, Range 25 East, Mount Diablo Meridian, and running thence South 89° 39' East, along the Northerly boundary line of said Section 14, a distance of 415.00 feet; thence along a line parallel with the Westerly boundary line of said Section 14, the following two courses and distances, namely: South 0° 17 1/2 West, 55.00 feet to a concrete monument with a 3 inch bronze cap (marked PAC. GAS & ELECT. CO. PROP.); and thence continuing South 0° 17 1/2 West, 330.00 feet to a concrete monument with a 3 inch pipe bronze cap (marked PAC. GAS & ELECT. CO. PROP. COR.); thence along a line parallel with the Northerly boundary line of said Section 14 the following two courses and distances, namely; North 89° 39' West 360.00 feet to a concrete monument with a 3 inch bronze cap (marked PAC, GAS & ELECT, CO. PROP.); and thence continuing worth 89° 39' West, 55.00 feet to a point in the Westerly boundary line of said Section 14; thence North 0° 17 1/2 East, along the Westerly boundary line of said Section 14, a distance of 385.00 feet to the Point of Beginning.

Containing an area, after said exception, of 634 acres, more or less.

ALSO EXCEPT all oil, gas and other hydrocarbons, and all other minerals of whatever kind or character (all herein collectively called "minerals") now. known to exist or hereafter discovered (it being intended that the word "minerals" as used herein shall be defined in the broadest sense of the word and shall include, but not be limited to, oil, gas, other hydrocarbons, and all other mineral substances and products, both metallic and nonmetallic, solid, liquid, or gaseous), which are upon, in, under, or may be produced from said real property all salt water (water containing over 10,000 P.P.M. T.D.S.)

. .

NOV 2 1 1995

which is in, under, or may be produced from said real property; together with the specific rights enumerated and made a part of therein, all as reserved by Tenneco West, Inc., a Delaware Corporation, in Deed recorded August 31, 1938, Book 6153, Page 1098, Official Records.

PARCEL 34: (KRGW-3 UNIT B Unit B7) (APN 160-080-02 Ptn., 160-080-03, 160-080-04)

That portion of Section 15, Township 30 South, Range 25 East, Mount Diablo Meridian, in the unincorporated area of the County of Kern, State of California, according to the Official Plat thereof, lying Northeasterly of the Northeasterly line of the State Highway, as granted to the State of California, by deed recorded March 24, 1967, Book 4037, Page 193, Official Records.

Containing an area of 451 acres, more or less.

EXCEPT all oil, gas and other hydrocarbons, and all other minerals of whatever kind or character (all herein collectively called "minerals") now known to exist or hereafter discovered (it being intended that the word "minerals" as used herein shall be defined in the broadest sense of the word and shall include, but not be limited to, oil, gas, other hydrocarbons, and all other mineral substances and products, both metallic and nonmetallic, solid, liquid, or gaseous), which are upon, in, under, or may be produced from said real property all salt water (water containing over 10,000 P.P.M. T.D.S.) which is in, under, or may be produced from said real property; together with the specific rights enumerated and made a part of therein, all as reserved by Tenneco West, Inc., a Delaware Corporation, in Deed recorded August 31, 1983, Book 6158, Page 1098, Official Records.

PARCEL 35: (KRGW-3 UNIT B Unit 83) (APN 160-080-01)

That portion of Section 16, Township 30 South, Range 25 East, Mount Diablo Meridian, in the unincorporated area of the County of Kern, State of California, according to the Official Plat thereof, lying Northeasterly of the Northeasterly line of the State Highway, as granted to the State of California, by deed recorded March 24, 1967, Book 4037, Page 193, Official Records.

Containing an area of 32 acres, more or less.

EXCEPT all oil, gas and other hydrocarbons, and all other minerals of whatever kind or character (all herein collectively called "minerals") now known to exist or hereafter discovered (it being intended that the word "minerals" as used herein shall be defined in the broadest sense of the word and shall include, but not be limited to, oil, gas, other hydrocarbons and all other mineral substances and products, both metallic and non-metallic, solid, liquid, or gaseous), which are upon, in, under, or may be produced from said real property all salt water (water containing over 10.000 P.P.M. T.D.S.) which is in, under, or may be produced from said real property; together with the specific rights enumerated and made a part of therein, all as reserved by Tenneco West, Inc., a Delaware Corporation, in Deed recorded August 31, 1933, Book 6158, Page 1098, Official Records.

NOV 2 1 1995

ł

PARCEL 36: (KRGW-3 UNIT 8 Unit 89) (APN 160-110-10 Ptn.)

That portion of the Northeast quarter of Section 22. Township 30 South, Range 25 East, Mount Diablo Meridian, in the unincorporated area of the County of Kern, State of California, according to the Official Plat thereof, lying Northeasterly of the Northeasterly line of the State Highway, as granted to the State of California, by deed recorded March 24, 1967, Book 4037, Page 193, Official Records.

4

Containing an area of 11 acres, more or less.

EXCEPT all oil, gas and other hydrocarbons, and all other minerals of whatever kind or character (all herein collectively called "minerals") now known to exist or hereafter discovered (it being intended that the word "minerals" as used herein shall be defined in the broadest sense of the word and shall include, but not be llmited to, oil, gas, other hydrocarbons, and all other mineral substances and products, both metallic and nonmetallic, solid, liquid, or gaseous), which are upon, in, under, or may be produced from said real property all salt water (water containing over 10,000 P.P.M. T.D.S.) which is in, under, or may be produced from said real property; together with the specific rights enumerated and made a part of therein, all as reserved by Tenneco West, Inc., a Delaware Corporation, in Deed recorded August 31, 1988, Book 6158, Page 1098, Official Records.

PARCEL 37: (KRGW-3 UNIT B Unit B10) (APN 160-120-20 Ptn., 160-120-22 Ptn., 160-120-40 Ptn.)

That portion of Section 23, Township 30 South, Range 25 East, Mount Diablo Meridian, in the unincorporated area of the County of Kern, State of California, according to the Official Plat thereof, lying Northeasterly of the Northeasterly line of the State Highway, as granted to the State of California, by deed recorded March 24, 1967, Book 4037, Page 193, Official Records.

EXCEPT all that portion lying Southerly of the Northerly line of Parcel 2, as described in the deed to the City of Bakersfield, recorded December 30, 1976. Book 4999, Page 436, Official Records, said line being described as beginning at a point on the Northeasterly boundary line of the State Highway referred to above at "the East-West centerline of said Section 23; thence along said centerline South 88° 41' 55" East, 2790.38 feet; thence North 55° 19'28" East, 330.00 feet; thence North 74° 21' 35" East, 450.00 feet, more or less, to the East line of said Section 23."

Containing an area, after said exception, of 282 acres, more or less.

ALSO EXCEPT all oil, gas and other hydrocarbons, and all other minerals of whatever kind or character (all herein collectively called "minerals") now known to exist or hereafter discovered (it being intended that the word "minerals" as used herein shall be defined in the broadest sense of the word and shall include, but not be limited to, oil, gas, other hydrocarbons, and all other mineral substances and products, both metallic and nonmetallic, solid, liquid, or gaseous), which are upon, in, under or may be produced from said real property all salt water (water containing over 10,000 P.P.M. T.D.S.) which is in, under, or may be produced from said real property; together with the specific rights enumerated and made a part of therein, all as reserved by

. •

NOV 2 1 1995

Tenneco West, Inc., a Delaware Corporation, in Deed recorded August 31, 1988, Book 6158, Page 1098, Official Records.

PARCEL 38: (KRGW-5 UNIT A) (APN 160-120-20, 160-120-22)

That portion of the South half of Section 23, Township 30 South, Range 25 East, Mount Diablo Meridian, in the unincorporated area of the County of Kern, State of California, according to the Official Plat thereof, lying Northeasterly of the Northeasterly line of the State Highway, described therein as Parcel 2, conveyed to the State of California, by deed recorded March 24, 1967, Book 4037, Page 193, Official Records.

EXCEPT that portion conveyed to the State of California by deed recorded March 24, 1967, Book 4037, Page 193, Official Records, described therein as Parcel 1.

ALSO EXCEPT that portion conveyed to the City of Bakersfield, a Municipal Corporation, by deed recorded December 30, 1976, Book 4999, Page 436, Official Records.

Containing an area, after said exceptions, of 65 acres, more or less.

ALSO EXCEPT all oil, gas and other hydrocarbons, and all other minerals of whatever kind or character (all herein collectively called "minerals") now known to exist or hereafter discovered (it being intended that the word "minerals" as used herein shall be defined in the broadest sense of the word and shall include, but not be limited to, oil, gas, other hydrocarbons, and all other mineral substances and products, both metallic and nonmetallic, solid, liquid, or gaseous), which are upon, in, under, or may be produced from said real property all salt water (water containing over 10,000 P.P.M. T.D.S.) which is in, under, or may be produced from said real property; together with the specific rights enumerated and made a part of therein, all as reserved by Tenneco West, Inc., a Delaware Corporation, in Deed recorded August 31, 1988, Book 6158, Page 1098, Official Records.

PARCEL 39: (KRGW-7 UNIT A) (APN 160-130-03 Ptn.)

That portion of the West half and the Southeast quarter of Section 25, Township 30 South, Range 25 East, Mount Diablo Meridan, in the unincorporated area of the County of Kern, State of California, according to the Official Plat thereof, lying Southerly and Southwesterly of the Southwesterly boundary of that certain parcel conveyed to the State of California, for the purpose of a freeway, recorded March 24, 1967, Book 4037, Page 193, Official Records.

Containing an area of 157 acres, more or less.

EXCEPT all oil, gas and other hydrocarbons, and all other minerals of whatever kind or character (all herein collectively called "minerals") now known to exist or hereafter discovered (it being intended that the word "minerals" as used herein shall be defined in the broadest sense of the word and shall include, but not be limited to, oil, gas, other hydrocarbons and all other mineral substances and products, both metallic and nonmetallic, solid, liquid, or gaseous), which are upon, in, under, or may be produced from said real property all salt water (water containing over 10,000 P.P.M. T.D.S.) which is in, under, or may be produced from said real property; together with

NOV 2 1 1995

the specific rights enumerated and made a part of therein, all as reserved by Tenneco West, Inc., a Delaware Corporation, in Deed recorded August 31, 1983, Book 6158, Page 1098, Official Records.

PARCEL 40: (KRGW-7 UNIT B) (APN 160-180-04 Ptn.)

That portion of Section 36, Township 30 South, Range 25 East, Hount Diable Meridian, in the unincorporated area of the County of Kern, State of California, according to the Official Plat thereof, lying Southwesterly of the Southwesterly boundary of that certain parcel conveyed to the State of California, for the purposes of a freeway, recorded March 24, 1967, Book 4037. Page 193, Official Records.

EXCEPT the West half of the Southwest quarter of the Southwest quarter of said Section 36.

Containing an area, after said exception, of 583 acres, more or less.

ALSO EXCEPT all oil, gas and other hydrocarbons, and all other minerals of whatever kind or character (all herein collectively called "minerals") now known to exist or hereafter discovered (it being intended that the word "minerals" as used herein shall be defined in the broadest sense of the word and shall include, but not be limited to, oil, gas, other hydrocarbons, and all other mineral substances and products, both metallic and nonmetallic, solid, liquid, or gaseous), which are upon, in, under, or may be produced from said real property all salt water (water containing over 10,000 P.P.M. T.D.S.) which is in, under, or may be produced from said real property; together with the specific rights enumerated and made a part of therein, all as reserved by Tenneco West, Inc., a Delaware Corporation, in Deed recorded August 31, 1988, Sook 6158, Page 1098, Official Records.

PARCEL 41: (KRGW-9 UNIT A) (APN 161-190-12 Ptn.)

That portion of the Northwest quarter of Section 31, Township 30 South, Range 26 East, Mount Diablo Meridian, in the unincorporated area of the County of Kern, State of California, according to the Officiai Plat thereof, lying Southwesterly of the Southwesterly line of the State Highway, conveyed to the State of California, by deed recorded March 24, 1967, Book 4037, Page 193, Official Records of Kern County.

Containing an area of 6 acres, more or less.

EXCEPT all oil, gas and other hydrocarbons, and all other minerals of whatever kind or character (all herein collectively called "minerals") now known t exist or hereafter discovered (it being intended that the word "minerals" as used herein shall be defined in the broadest sense of the word and shall include, but not be limited to, oil, gas, other hydrocarbons, and all other mineral substances and products, both metallic and nonmetallic, solid, liquid, or gaseous), which are upon, in, under, or may be produced from said real property all salt water (water containing over 10,000 P.P.M. T.O.S.) which is in, under, or may be produced from said real property; together with the specific rights enumerated and made a part of therein, all as reserved by Tenneco West, Inc., a Delaware Corporation, in Deed ecorded August 31, 1988, Book 5158, Page 1098, Official Records.

NOV 2 1 1995

**First American Title** 

ļ

.

. .

PARCEL 42: (KPGW-11 UNIT A Unit A1) (APM 161-160-02)

All of Section 28, Township 30 South, Range 26 East, Mount Diablo Meridian, in the unincorporated area of the County of Kern, State of California, according to the Official Plat thereof.

1

EXCEPT the Northwest quarter, the Northwest quarter of the Southwest quarter, the Northwest quarter of the Northeast quarter of the Southwest quarter, and the Northwest quarter of the Southwest quarter of the Southwest quarter of said Section.

Containing an area, after said exception, of 420 acres, more or less.

ALSO EXCEPT all oil, gas and other hydrocarbons, and all other minerals of whatever kind or character (all herein collectively called "minerals") now known to exist or hereafter discovered (it being intended that the word "minerals" as used herein shall be defined in the breadest sense of the word and shall include, but not be limited to, oil, gas, other hydrocarbons, and all other mineral substances and products, both metallic and nonmetallic, solid, liquid, or gaseous), which are upon, in, under, or may be produced from said real property all salt water (water containing over 10,000 P.P.M. T.D.S.) which is in, under, or may be produced from said real property; together with the specific rights enumerated and made a part of therein, all as reserved by Tenneco West, Inc., a Delaware Corporation, in Deed recorded August 31, 1988, Book 6158, Page 1098, Official Records.

PARCEL 43: (KRGW-11 UNIT A Unit A2) (APN 161-180-12 Ptn.)

That portion of the North half of Section 31, Township 30 South, Range 26 East, Mount Diablo Merldian, in the unincorporated area of the County of Kern, State of California, according to the Official Plat thereof, lying Northeasterly of the Northeasterly line of the State Highway, conveyed to the State of California, by deed recorded March 24, 1967, Book 4037, Page 193, Official Records.

EXCEPT the Northeast quarter of the Northwest quarter of the Northwest quarter, the Northeast quarter of the Northwest quarter, the Northeast quarter of the Southeast quarter of the Northwest quarter, the Northwest quarter of the Northeast quarter, the Northeast guarter of the Northeast quarter and the North half of the South half of the Northeast quarter of said Section.

Containing an area, after said exception, of 135 acres, more or less.

ALSO EXCEPT all oil, gas and other hydrocarbons, and all other minerals of whatever kind or character (all herein collectively called "minerals") now known to exist or hereafter discovered (it being intended that the word "minerals" as used herein shall be defined in the broadest sense of the word and shall include, but not be iimited to, oil, gas, other hydrocarbons, and all other mineral substances and products, both metallic and nonmetallic, solid, liquid, or gaseous), which are upon, in, under, or may be produced from said real property all salt water (water containing over 10,000 P.P.M. T.D.S.) which is in, under, or may be produced from said rea' property; together with the specific rights enumerated and made a part of therein, all as reserved by Tenneco West, Inc., a Delaware Corporation, in Deed recorded August 31, 1933, Book 6158, Page 1098, Official Records.

. .

1.09 2 1 1995

· . 3 PARCEL 44: (KRGW-11 UNIT & Unit A3) (APN 161-190-04) All of Section 32, Township 30 South, Range 26 East, Mount Diablo Meridian, in the unincorporated area of the County of Kern, State of California, according to the Official Plat thereof. EXCEPT the North half of the South half of the Northwest quarter, the Southwest quarter of the Northwest quarter of the Northeast quarter, the North half of the Northwest quarter, the Northwest quarter of the Northeast quarter of the Northeast quarter, and the North half of the Northwest quarter of the Northeast quarter of said Section. Containing an area, after said exception, of 480 acres, more or less. ALSO EXCEPT all oil, gas and other hydrocarbons, and all other minerals of whatever kind or character (all herein collectively called "minerals") now known to exist or hereafter discovered (it being intended that the word "minerals" as used herein shall be defined in the broadest sense of the word and shall include, but not be limited to, oil, gas, other hydrocarbons, and all other mineral substances and products, both metallic and nonmetallic, solid, liquid, or gaseous), which are upon, in, under, or may be produced from said real property all salt water (water containing over 10,000 P.P.M. T.D.S.) which is in, under, or may be produced from said real property; together with the specific rights enumerated and made a part of therein, all as reserved by Tenneco West, Inc., a Delaware Corporation, in Deed recorded August 31, 1988, Book 6158, Page 1098, Official Records. PARCEL 45: [KRGW-11 UNIT A Unit A4] (APN 161-190-05, 161-190-10, 161-190-09, 161 - 190 - 11)All of Section 33, Township 30 South, Range 26 East, Hount Diablo Meridian. in the unincorporated area of the County of Fern, State of California, according to the Official Plat thereof. Containing an area of 641 acres, more or less.

> EXCEPT all oil, gas and other hydrocarbons, and all other minerals of whatever kind or character (all herein collectively called "minerals") now known to exist or hereafter discovered (it being intended their the word "minerals" as used herein shall be defined in the broadest sense of the word and shall include, but not be limited to, oil, gas, other hydrocarbons and all other mineral substances and products, both metallic and non-metallic, solid, liquid, or gaseous), which are upon, in, under, or may be produced from said real property all salt water (water containing over 10,000 P.P.M. T.D.S.) which is in, under, or may be produced from said real property; together with the specific rights enumerated and made a part of therein, all as reserved by Tenneco West, Inc., a Delaware Corporation, in Deed recorded August 31, 1988, Book 6158, Page 1098, Official Records.

PARCEL 46: (KRGW-13 UNIT A) (APN 160-130-03 Ptn.)

That portion of Section 25, Township 30 South, Range 25 East, Mount Diablo Meridian, in the unincorporated area of the County of Kern, State of California, according to the Official Plat thereof, lying Northeasterly of the Northeasterly line of the State Highway, conveyed to the State of California,

. .

•

MOV 2 1 1995

- .

by deed recorded March 24, 1967, Book 4037, Page 193, Official Records of Kern County.

-----

٩

· ·····

٠

EXCEPT the Northeast quarter, the Northeast quarter of the Southeast quarter, the Northeast quarter of the Northwest quarter of the Southeast quarter, and the Northeast quarter of the Southeast quarter of the Southeast quarter of said Section.

Containing an area, after said exception, of 215 acres, more or less.

ALSO EXCEPT all oil, gas and other hydrocarbons, and all other minerals of whatever kind or character (all herein collectively called "minerals") now known to exist or hereafter discovered (it being intended that the word "minerals" as used herein shall be defined in the broadest sense of the word and shall include, but not be limited to, oil, gas, other hydrocarbons and all other mineral substances and products, both metallic and nonmetallic, solid, liquid, or gaseous), which are upon, in, under, or may be produced from said real property all salt water (water containing over 10,000 P.P.M. T.D.S.) which is in, under, or may be produced from said real property; together with the specific rights enumerated and made a part of therein, all as reserved by Tenneco West, Inc., a Delaware Corporation, in Deed recorded August 31, 1988, Book 6158, Page 1098, Official Records.

PARCEL 47: (KRGW-13 UNIT B) (APN 160-180-04)

والمحاج والمستعلم والمتعالية والمتعادية والمعامية والمتعامية والمتعامية والمتعارية والمتعامية والمتعامية والمتعا

That portion of Section 36, Township 30 South, Range 25 East, Mount Diablo Meridian, in the unincorporated area of the County of Kern, State of California, according to the Official Plat thereof, lying Northeasterly of the Northeasterly line of the State Highway, conveyed to the State of California, by deed recorded March 24, 1967, Book 4037, Page 193, Official Records.

Containing an area of 25 acres, more or less.

EXCEPT all oil, gas and other hydrocarbons, and all other minerals of whatever kind or character (all herein collectively called "minerals") now known to exist or hereafter discovered (it being intended that the word "minerals" as used herein shall be defined in the broadest sense of the word and shall include, but not be limited to, oil, gas, other hydrocarbons, and all other mineral substances and products, both metallic and nonmetallic, solid, liquid, or gaseous), which are upon, in, under, or may be produced from said real property all salt water (water containing over 10,000 P.P.M. T.D.S.) which is in, under, or may be produced from said real property; together with the specific rights enumerated and made a part of therein, all as reserved by Tenneco West, Inc., a Delaware Corporation, in Deed recorded August 31, 1988, Book 6158, Page 1098, Official Records.

PARCEL 48: (KRGW-15 UNIT A Unit Al) (APN 160-120-12, 160-120-05, 160-120-18, 160-120-25)

That portion of Section 24, Township 30 South, Range 25 East, Hount Ciablo Meridian, in the unincorporated area of the County of Kern, State of California, according to the Official Plat thereof, lying Southerly of a line described as follows:

. •

hey 2 1 1995

**.** .

. . .

BEGINNING at a point on the East line of said Section 24, distant thereon South 00° 22' 38" East, 1526.351 feet from the Northeast corner thereof, which point lies on the Northerly boundary line of the Kern River Canal right of way, as hereinafter described; thence along said Northerly boundary line, South 82° 29' 42" West, 1202.846 feet to the Westerly terminus of the concrete lined section of said canal; thence South 07° 30' 18" East, 100.00 feet; thence along the Southerly boundary of the earthen section of said canal, South 82° 29' 42" West, 2181.995 feet; thence, leaving said boundary South 39° 25' 12" West, 875.787 feet; thence South 77° 55' 12" West, 1400.00 feet, more or less, to a point on the West line of said Section 24, distant thereon 340.00 feet Southerly of the West one-quarter corner thereof.

EXCEPT that portion of said Section 24 granted to the State of California for freeway purposes by deed, recorded March 24, 1967, Book 4037, Page 193, of said Official Records, more particularly described therein.

ALSO EXCEPT any portion thereof lying Northerly of the Southerly line of the Kern River Canal.

ALSO EXCEPT the Southeast quarter of the Southeast quarter, and the Southeast quarter of the Southwest quarter of the South quarter of said Section 24.

Containing an area, after said exceptions, of 325 acres, more or less.

ALSO EXCEPT all oil, gas and other hydrocarbons, and all other minerals of whatever kind or character (all herein collectively called "minerals") now known to exist or hereafter discovered (it being intended that the word "minerals" as used herein shall be defined in the broadest sense of the word and shall include, but not be limited to, oil, gas, other hydrocarbons and all other mineral substances and products, both metallic and nonmetallic, solid, liquid, or gaseous), which are upon, in, under, or may be produced from said real property all salt water (water containing over 10,000 P.P.M. T.D.S.) which is in, under, or may be produced from said real property; together with the specific rights enumerated and made a part of therein, all as reserved by Tenneco West, Inc., a Delaware Corporation, in Deed recorded August 31, 1988, Book 6158, Page 1098, Official Records.

PARCEL 49: (KRGW-15 UNIT A Unit AJ) (APN 161-100-25)

All that portion of Section 19, Township 30 South, Range 26 East, Mount Diablo Meridian, in the unincorporated area of the County of Kern, State of California, according to the Official Plat thereof, lying Southerly of the Southerly line of the Kern River Canal, as said canal is described in deed, recorded December 30, 1976, Book 4999, Page 431, Official Records.

EXCEPT the South half of the South half of the South half, and the Northwest quarter of the Southwest quarter of the Southwest quarter of said Section 19.

••

Containing an area, after said exception, of 408 acres, more or less.

NOV 2 1 1995

ALSO EXCEPT all oil, gas and other hydrocarbons, and all other minerals of whatever kind or character (all herein collectively called "minerals") now known to exist or hereafter discovered (it being intended that the word "minerals" as used herein shall be defined in the broadest sense of the word and shall include, but not be limited to, oil, gas, other hydrocarbons, and all other mineral substances and products, both metallic and nonmetallic, solid, liquid, or gaseous), which are upon, in, under, or may be produced from said real property all salt water (water containing over 10,000 P.P.M. T.D.S.) which is in, under or may be produced from said real property; together with the specific rights enumerated and made a part of therein, all as reserved by Tenneco West, Inc., a Delaware Corporation, in Deed recorded August 31, 1988, Book 6158, Page 1098, Official Records.

PARCEL 50: (KRGW-15 UNIT A Unit A4) (APN 161-100-13)

All that portion of Section 20, Township 30 South, Range 26 East, Mount Diablo Meridian, in the unincorporated area of the County of Kern, State of California, according to the Official Plat thereof, lying Southerly of the Southerly line of the Kern River Canal, as said canal is described in deed, recorded December 30, 1976, Book 4999, Page 431, Official Records.

EXCEPT the South half of the Southeast quarter, the Southeast quarter of the Northwest quarter of the Southeast quarter, the South half of the Northeast quarter of the Southeast quarter, the South half of the South half of the Southwest quarter, the North half of the Southeast quarter of the Southwest quarter, and the Northeast quarter of the Southwest quarter of the Southwest quarter of said Section 20.

Containing an area, after said exception, of 457 acres, more or less.

ALSO EXCEPT all oi), gas and other hydrocarbons, and all other minerals of whatever kind or character (all herain collectively called "minerals") now known to exist or hereafter discovered (it being intended that the word "minerals" as used herein shall be defined in the broadest sense of the word and shall include, but not be limited to, oil, gas, other hydrocarbons, and all other mineral substances and products, both metallic and nonmetallic, solid, liquid, or gaseous), which are upon, in, under, or may be produced from said real property all salt water (water containing over 10,000 P.P.M. T.D.S.) which is in, under, or may be produced from said real property; together with the specific rights enumerated and made a part of therein, all as reserved by Tenneco West, Inc., a Delaware Corporation, in Deed recorded August 31, 1988, Book 6158, Page 1098, Official Records.

PARCEL 51: (KRGW 15 UNIT A Unit A2) (APN 161-090-07)

All that portion of Section 17, Township 30 South, Range 26 East, Mount Diablo Meridian, in the unincorporated area of the County of Kern, State of California, according to the Official Plat thereof, lying Southerly of the Southerly line of the Kern River Canal, as said canal is described in Grant Deed, recorded December 30, 1976, Book 4999, Page 431, Official Records.

Containing an area of 155 acres, more or less.

20V 2 1 1995

· · · · ·

which is in, under, or may be produced from said real property; together with the specific rights enumerated and made a part of therein, all as reserved by Tenneco West, Inc., a Delaware Corporation, in Deed recorded August 31, 1933, Book 6158, Page 1098, Official Records.

PARCEL 56: (KRGW-19 UNIT A Unit A2) (APN 160-060-17, 160-060-04, 160-060-21, 160-060-20, 160-060-06, 160-060-18, 160-060-19, 160-060-15, 160-060-07, 160-060-09)

Section 12, Township 30 South, Range 25 East, Mount Diablo Meridian, in the unincorporated area of the County of Kern, State of California, according to the Official Plat thereof.

EXCEPT the South half of the Southwest quarter of said Section, containing an area, after said exception, of 561 acres, more or less.

ALSO EXCEPT all oil, gas and other hydrocarbons, and all other minerals of whatever kind or character (all herein collectively called "minerals") now known to exist or hereafter discovered (it being intended that the word "minerals" as used herein shall be defined in the broadest sense of the word and shall include, but not be limited to, oil, gas, other hydrocarbons, and all other mineral substances and products, both metallic and nonmetallic, solid, liquid, or gaseous), which are upon, in, under, or may be produced from said real property all salt water (water containing over 10,000 P.P.M. T.D.S.) which is in, under, or may be produced from said real property; together with the specific rights enumerated and made a part of therein, all as reserved by Tenneco West, Inc., a Delaware Corporation, in Deed recorded August 31, 1988, Book 6158, Page 1098, Official Records.

PARCEL 57: (KRSW-19 UNIT A Unit A3) (APN 161-040-20, 161-040-02, 161-040-09, 161-040-10, 161-040-11)

That portion of Section 7, Township 30 South, Range 26 East, Mount Diablo Meridian, in the unincorporated area of the County of Kern, State of California, according to the Official Plat thereof, lying Southwesterly of the Southwesterly line of the Southern Pacific Railroad Asphalto Branch, as granted to SOUTHERN PACIFIC RAILROAD COMPANY, a Corporation, by deed, recorded October 21, 1893, Book 47, Page 356 of Deeds, Records of said County.

Containing an area of 637 acres, more or less.

EXCEPT all oil, gas and other hydrocarbons, and all other minerals of whatever kind or character (all herein collectively called "minerals") now known to exist or hereafter discovered (it being intended that the word "minerals" as used herein shall be defined in the broadest sense of the word and shall include, but not be limited to, oil, gas, other hydrocarbons, and all other mineral substances and products, both metallic and nonmetallic, solid, liquid, or gaseous), which are upon, in, under, or may be produced from said real property all salt water (water containing over 10,000 P.P.M. T.D.S.) which is in, under, or may be produced from said real property; together with the specific rights enumerated and made a part of therein, all as reserved by Tenneco West, Inc., a Delaware Corporation, in Deed recorded August 31, 1938, Book 6158, Page 1098, Official Records.

. •

110V 2 + 1995

.

والمراجع متسابعه ومتراجع والمتعام بتغيب محماسه معراميه معرا

EXCEPT all oil, gas and other hydrocarbons, and all other minerals of whatever kind or character (all herein collectively called "minerals") now known to exist or hereafter discovered (it being intended that the word "minerals" as used herein shall be defined in the broadest sense of the word and shall include, but not be limited to, oil, gas, other hydrocarbons, and all other mineral substances and products, both metallic and nonmetallic, solid, liquid, or gaseous), which are upon, in, under, or may be produced from said real property all salt water (water containing over 10,000 P.P.M. T.D.S.) which is in, under, or may be produced from said real property; together with the specific rights enumerated and made a part of therein, all as reserved by Tenneco West, Inc., a Delaware Corporation, in Deed recorded August 31, 1988, Book 6158, Page 1098, Official Records.

satisfies the second

. . . .

٦

1

PARCEL 52: (KRGW-17 UNIT A Unit A1) (APN 160-070-06, 160-070-20, 160-070-14, 160-070-22, 160-070-15)

Section 13, Township 30 South, Range 25 East, Mount Diablo Meridian, in the unincorporated area of the County of Kern, State of California, according to the Official Plat thereof.

EXCEPT the South half of the Southeast quarter of said Section 13.

ALSO EXCEPT the South 1000 feet of the West 1000 feet of the Southwest quarter of the Northwest quarter of said Section 13, containing an area, after said exception, of 540 acres, more or less.

ALSO EXCEPT all cil, gas and other hydrocarbons, and all other minerals of whatever kind or character (all herein collectively called "minerals") now known to exist or hereafter discovered (it being intended that the word "minerals" as used herein shall be defined in the broadest sense of the word and shall include. but not be limited to, oil, gas, other hydrocarbons, and all other mineral substances and products, both metallic and nonmetallic, solid, liquid, or gaseous), which are upon, in, under, or may be produced from said real property all salt water (water containing over 10,000 P.P.M. T.D.S.) which is in, under, or may be produced from said real property; together with the specific rights enumerated and made a part of therein, all as reserved by Tenneco West, Inc., a Delaware Corporation, in Deed recorded August 31, 1983, Buok 6153, Page 1098, Official Records.

PARCEL 53: (KRGW 17 UNIT A Unit A2) (APN 160-120-17)

The Northwest quarter of the Northwest quarter and the West half of the West half of the Northeast quarter of the Northwest quarter of Section 24, Township 30 South, Range 25 East, Mount Diablo Meridian, in the unincorporated area of the County of Kern, State of California, according to the Official Plat thereof, containing an area of 50 acres, more or less.

EXCEPT all oil, gas and other hydrocarbons, and all other minerals of whatever kind or character (all herein collectively called "minerals") now known to exist or hereafter discovered (it being intended that the word "minerals" as used herein shall be defined in the broadest sense of the word and shall include, but not be limited to, oil, gas, other hydrocarbons, and all other mineral substances and products, both metallic and nonmetallic, solid, liquid, or gaseous), which are upon, in, under, or may be produced from said real property all salt water (water containing over 10,000 2.2.M. T.D.S.)

NOV 0 1 1995

. -

.

which is in, under, or may be produced from said real property; together with the specific rights enumerated and made a part of therein, all as reserved by Tenneco West, Inc., a Delaware Corporation, in Deed recorded August 31, 1988, Book 6158, Page 1098, Official Records.

ىيىنى ئىلىلىغۇغۇلە ۋەۋەتىي بىرى ئىلىدىنىڭ ، دەر يەر يەتىيىن يېلىك يىلى ئەتۇر بىيە تە<sup>ر</sup> 144 دىك ، ئەتەر بە ئەت ، دە

1

2

PARCEL 54: (KRGW-17 UNIT & Unic A3) (APN 161-090-10, 161-090-01)

からまである、あるないのまだがあった。 うな 1回 と いい うちのう と うういいの Malbaue - からながあからち ち - キャンター (Angle Angle Angle

The North half of Section 18, Township 30 South, Range 26 East, Mount Diablo Meridian, in the unincorporated area of the County of Kern, State of California, according to the Official Plat thereof.

EXCEPT the Easterly 1700 feet of the South half of the South half of the Northwest guarter, the South half of the South half of the Northeast guarter, the Easterly 900 feet of the Northeast guarter of the Northeast guarter, and the Easterly 900 feet of the North half of the Southeast guarter of the Northeast guarter of said Section 18, containing an area, after said exception, of 222 acres, more or less.

ALSO EXCEPT all oil, gas and other hydrocarbons, and all other minerals of whatever kind or character (all herein collectively called "minerals") now known to exist or hereafter discovered (it being intended that the word "minerals" as used herein shall be defined in the broadest sense of the word and shall include, but not be limited to, oil, gas, other hydrocarbons and all other mineral substances and products, both metallic and nonmetallic, solid, liquid, or gaseous), which are upon, in, under, or may be produced from said real property all salt water (water containing over 10,000 P.P.M. T.D.S.) which is in, under, or may be produced from said real property; together with the specific rights enumerated and made a part of therein, all as reserved by Tenneco West, Inc., a Delaware Corporation, in Deed recorded August 31, 1988, Book 6158, Page 1098, Official Records.

PARCEL 55: (KRGW-19 UNIT A Unit Al and UNIT B) (APN 160-010-12, 160-010-14, 160-010-24, 160-010-13, 160-010-26, 160-010-17)

The South half of Section 1, Township 30 South, Range 25 East, Mount Diablo Meridian, in the unincorporated area of the County of Kern, State of California, according to the Official Plat thereof.

EXCEPT that portion conveyed to the Kern County Water Agency, a political subgivision of the State of California, for the Cross Valley Canal by FINAL ORDER OF CONDEMNATION, SUPERIOR COURT OF KERN COUNTY, Case Number 126302; a certified copy thereof was recorded December 1, 1981, Book 5421, Page 1531, Official Records.

Containing an area, after said exception, of 306 acres, more or less.

ALSO EXCEPT all oil, gas and other hydrocarbons, and all other minerals of whatever kind or character (all herein collectively called "minerals") now known to exist or hereafter discovered (it being intended that the word "minerals" as used herein shall be defined in the broadest sense of the word and shall include, but not be limited to oil, gas, other hydrocarbons, and all other mineral substances and products, both metallic and nonmetallic, solid, liquid, or gaseous), which are upon, in, under, or may be produced from said real property all salt water (water containing over 10,000 P.P.H. T.D.S.)

. •

NOV 2 1 1995

• •

.....

PARCEL 58: (KRGW-30 UNIT A and UNIT B) (APN 161-030-23, 161-030-08, 161-030-24)

That portion of the South half of Section 6, Township 30 South, Range 26 East, Mount Diablo Meridian, in the unincorporated area of the County of Kern, State of California, according to the Official Plat thereof, lying Southwesterly of the Southwesterly line of the Southern Pacific Railroad Asphalto Branch, as granted to the SOUTHERN PACIFIC RAILROAD COMPANY, a Corporation, by deed, recorded October 21, 1893, Book 47, Page 356 of Deeds.

1

.

EXCEPT that portion conveyed to the Kern County Water Agency, a political subdivision of the State of California, for the Cross Valley Canal by FINAL ORDER OF CONDEENATION, SUPERIOR COURT OF KERN COUNTY, Case Number 126302; a certified copy thereof was recorded December 1, 1981, Book 5421, Page 1531, Official Records.

Containing an area, after said exception, of 166 acres, more or less.

ALSO EXCEPT all oil, gas and other hydrocarbons and all other minerals of whatever kind or character (all herein collectively called "minerals") now known to exist or hereafter discovered (it being intended that the word "minerals" as used herein shall be defined in the broadest sense of the word and shall include, but not be limited to, oil, gas, other hydrocarbons, and all other mineral substances and products, both metallic and nonmetallic, solid, liquid, or gaseous), which are upon, in, under, or may be produced from said real property all salt water (water containing over 10,000 P.P.M. T.D.S.) which is in, under, or may be produced from said real property; together with the specific rights enumerated and made a part of therein, all as reserved by Tenneco West, Inc., a Delaware Corporation, in Deed recorded August 31, 1988, Book 6158, Page 1098, Official Records.

PARCEL 59: (KWB-4-B) (APN 160-070-28)

The South 1000 feet of the West 1000 feet of the Southwest quarter of the Northwest quarter of Section 13, Township 30 South, Range 25 East, Mount Diablo Meridian, according to the Official Plat thereof, containing an area of 23 acres, more or less.

- PARCEL 60: (XW8-5-A)

UNIT A (APN 160-070-10)

The North 385 feet of the West 415 feet of Section 14, Township 30 South, Range 25 East, Mount Diablo Meridian, according to the Official Plat thereof, containing an area of 3.67 acres, more or less.

UNIT B (APN 160-010-40, 160-010-38, 160-010-43)

That portion of the East 5000 feet of the North half of Section 1, Township 30 South, Range 25 East, Mount Diablo Meridian, according to the Official Plat thereof, lying Southerly of the Northerly line of the Pioneer Canal Easement as described in PARCEL C, P-O Canal Easement Deed, recorded December 6, 1973, Book 5159, Page 2217, Official Records of said County, containing an area of 8.37 acres, more or less.

٠

NOV 2 1 1995

#### UNIT C (APN 161-030-42)

That portion of the Northwest quarter of Section 6. Township 30 South, Range 26 East, Nount Diablo Meridian, according to the Official Plat thereof, lying Southerly of the Northerly line of the Pioneer Canal Easement as described in PARCEL C, P-O Canal Easement Deed, recorded December 6, 1973, Book 5159, Page 2217, Official Records of said County.

EXCEPTING THEREFROM that portion of said Northwest quarter lying Northeasterly of the Southwesterly property line of the Southern Pacific Railroad Asphalto Branch, as granted to the SOUTHERN PACIFIC RAILROAD COMPANY, a Corporation, by Deed, recorded October 21, 1893, Book 47, Page 356 of Deeds, records of said County, containing an area, after said exception, of 3.25 acres, more or less.

UNIT D (APN 160-010-41)

The South 1176.00 feet of the West 165.00 feet of the Northwest quarter of Section 1, Township 30 South, Range 25 East, Mount Diablo Meridian, according to the Official Plat thereof, containing an area of 4.45 acres, more or less.

PARCEL 61: (KRGW-29)

UNIT A (APN 161-040-26, 161-040-13)

That portion of the West half of the West half of Section 8, Township 30 South, Range 26 East, Mount Diablo Meridian, according to the Official Plat thereof, lying Southerly of the Southwesterly property line of the Southern Pacific Railroad Asphalto Branch, as said railroad is described in deed, recorded October 21, 1893, Book 47, Page 356, Deeds, records of Kern County.

EXCEPTING THEREFROM the Southerly 820 feet of the Southwest quarter of the Southwest quarter of said Section 8, as granted to the CITY OF EAKERSFIELD, a Municipal Corporation, by deed, recorded December 30, 1976, Book 4999, Page 436, Official Records.

SUBJECT TO all exceptions, reservations, terms, conditions, covenants, and restrictions contained and recited in that certain oil, gas, and/or mineral interest assignment and conveyance from TENNECO WEST, INC., to TENNECO OIL COMPANY, recorded November 18, 1988 in Book 6183, Page 1167, Official Records of said County.

Containing an area, after said exception, of 73 acres, more or less.

a

Intent EXCEPTING AND RESERVING THEREFROM a perpetual easement and right of way to construct, operate, and maintain a State Highway over, through, and across those portions of the hereinabove described Sections 1, 11, 12, 13, 14, 23, 24, 25, 35 & 36, Township 30 South, Range 25 East, Mount Diablo Meridian, according to the Official Plat thereof, included within the lines of the parcels of land described in deeds to the State of California, recorded December 15, 1934, Book 547, Page 56; recorded August 22, 1935, Book 596, Page 34; recorded May 20, 1977, book 5028, Page 2074; and recorded May 20, 1977, Book 5028, Page 2077, all of Official Records of Kem County. (Affects Parcels 22, 32, 33, 37, 38, 40, 46, 48, 52, 55, 56 and 59).

ALSO EXCEPTING AND RESERVING THEREFROM a perpetual easement and right of way to construct, operate and maintain a State Highway over, through, and across those portions of the hereinabove described Sections 34, 35 and 36, township 30 South, Range 25 East, Mount Diablo Meridian, according to the Official Plat thereof, included within the lines of the parcels of land described in deeds to the State of California, recorded January 15, 1937, Book 683, Page 74, and recorded January 2, 1964 in Book 3677, Page 293, both of Official Records of Kern County. (Affects Parcels 21, 22 and 40).

ALSO EXCEPTING AND RESERVING THEREFROM a perpetual easement and right of way to construct, operate, and maintain a State Highway over, through, and across the South 30 feet of the hereinabove described Sections 32 and 33, Township 30 South, Range 26 East, Mount Diablo Meridian, according to the Official Plat thereof. (Affects Parcels 44 and 45).

Bcarings and distances used in the above description are based on the California Coordinate System, Zone V, 1927.

The Director's Deed of this property from the Department of Water Resources contains the following reservation:

"The Department of Water Resources, State of California, hereby (1) reserves to itself title to one-half of the La Hacienda Program Water and one-half of the Berrenda Mesa Demonstration Program Water, and (2) grants to Kern County Water Agency one-half of the La Hacienda Program Water, one-half of the Berrenda Mesa Demonstration Program Water, all of the 1995 water and all other water on, in, or under the real property which has not been reserved to the State herein. "Berrenda Mesa Demonstration Program Water" shall mean 2,532 acre feet of groundwater that has not been extracted by the State before the Close of Escrow on the property as part of the 1990 Berrenda Mesa Demonstration Program. "La Hacienda Program Water" shall mean the 83,127 acre feet of water that has not been extracted before the close of escrow of the 98,005 acre-feet of the groundwater purchased by the State from the Kern County Water Agency, and the Kern County Water Agency from La Hacienda, Inc., in 1991. "1995 Water" shall mean all water on, in, or under the real property upon closing that was delivered to and spread upon the real property at any time during 1995 by or for the Kern County Water Agency or its member units or the members of the Kern Water Bank Authority. (Does Not Affect Parcels 62 and 63)."

The water described in this reservation, which is not otherwise reserved by Department of Water Resources, is conveyed to the Kern Water Bank Authority.

### CERTIFICATE OF ACCEPTANCE GOVERNMENT CODE SECTION 26281

# THIS IS TO CERTIFY that the Kern Water Bank Authority hereby accepts

for public purposes, the within document and consents to the recordation thereof.

IN WITNESS WHEREOF, I have hereunto set my hand this <u>17</u> day

<u>me</u>, 1996. of 👡

PEGGY J. POOR, Secretary to the Board of Directors, Kern Water Bank Authority

. . .

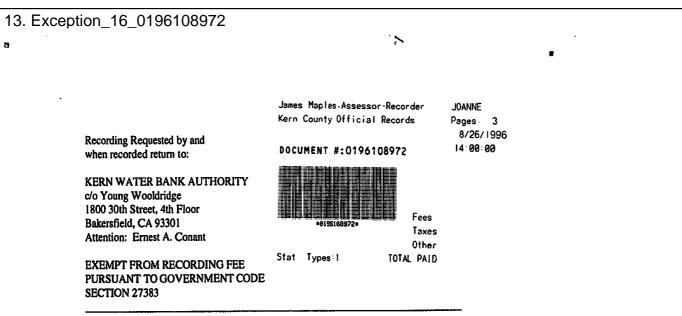
.

0	
State of California	16115 - Die
County of Kern	
	Pro Pro
On before me	e, Cynt Flice, Jourg, Notary, Aublic,
personally appeared <u>William A.</u>	e. Cynthia Yung, Notary Public
CYNTHA YOUNG Commission # 1098251 Notary Public California Reim County My Comm. Explose May 19,2000	ne on the basis of satisfactory evidence to be the person(s) whose name(s) is/are subscribed to the within instrument and acknowledged to me that he/she/they executed the same in his/her/their authorized capacity(ies), and that by his/her/their signature(s) on the instrument the person(s), or the entity upon behalf of which the person(s) acted, executed the instrument. WITNESS my hand and official seal.
	- Ciprittel (1 - Signalive of Notary Public
	Signa ure of Notary Public
Though the information below is not required by law, it may	OPTIONAL
Though the information below is not required by law, it may	DPTIONAL
Though the information below is not required by law, it ma fraudulent removal and reating	av prove valuable to persons relying on the document and could prevent
Though the information below is not required by law, it may fraudulent removal and reath Description of Attached Document	ay prove valuable to persons relying on the document and could prevent achment of this form to another document.
Though the information below is not required by law, it may fraudulent removal and reath Description of Attached Document	ay prove valuable to persons relying on the document and could prevent achment of this form to another document.
Though the information below is not required by law, it may fraudulent removal and reath Description of Attached Document	av prove valuable to persons relying on the document and could prevent
Though the information below is not required by law, it ma traudulent removal and reath Description of Attached Document Title or Type of Dccument: <u>Tyust</u> Document Date: <u>10, 17, 95</u>	ay prove valuable to persons relying on the document and could provent achment of this form to another document.
Though the information below is not required by law, it manages is not required by law, it	ay prove valuable to persons relying on the document and could provent achment of this form to another document.
Though the information below is not required by law, it madulant removal and really         Description of Attached Document         Title or Type of Dccument:         Document Date:         10         Signer(s) Other Than Named Above:         Capacity(ies) Claimed by Signer(s)	ay prove valuable to persons relying on the document and could provent achment of this form to another document.
Though the information below is not required by law, it ma fraudulent removal and reating Description of Attached Document Title or Type of Document: Trust Ag Document Date: 10-17.95 Signer(s) Other Than Named Above: Capacity(ies) Claimed by Signer(s) Signer's Name: (Jillian A, Taube	Signer's Name:
Though the information below is not required by law, it ma fraudulent removal and really Description of Attached Document Title or Type of Document: <u>Trust</u> Document Date: <u>10, 17, 95</u> Signer(s) Other Than Named Above: Capacity(ies) Claimed by Signer(s) Signer's Name: <u>(Jillian A. Taubk</u>	Signer's Name: I for the local provent and could provent Signer's Name: I for the local provent prove
Though the information below is not required by law, it ma traudulent removal and reality <b>Description of Attached Document</b> Title or Type of Document: <u>Trust</u> Document Date: <u>10, 17, 95</u> Signer(s) Other Than Named Above: <b>Capacity(ies) Claimed by Signer(s)</b> Signer's Name: <u>(Jill'sum A, Taube</u> ) [] Individual [] Corporate Officer Title(s):	Signer's Name:  I corporate Officer  Title(s):
Though the information below is not required by law, it ma traudulent removal and reality <b>Description of Attached Document</b> Title or Type of Document: <u>Trust</u> Ag Document Date: <u>10, 17, 95</u> Signer(s) Other Than Named Above: <b>Capacity(ies) Claimed by Signer(s)</b> Signer's Name: <u>(Dilligun A, Tauble</u> ) Individual Corporate Officer Title(s): Partner — II Limited LI General	Signer's Name: ) Individual Corporate Officer Title(s): ) Attorney-in-Fect
Though the information below is not required by law, it material fraudulent removal and reality         Description of Attached Document         Title or Type of Document:         Trustee         Document Date:         10         Document Date:         10         Signer(s) Other Than Named Above:         Capacity(ies) Claimed by Signer(s)         Signer's Name:         10         10         11         10         11         11         11         12         12         13         14         14         15         16         16         17         17         17         17         17         17         17         17         17         17         17         18         19         19         10         10         11         12         13         14         14         15 <tr< td=""><td>Signer's Name:   Individual   Corporate Officer Title(s):   Partner</td></tr<>	Signer's Name:   Individual   Corporate Officer Title(s):   Partner
Though the information below is not required by law, it matrix traudulent removal and reality         Description of Attached Document         Title or Type of Dccument:         Trustee         Document Date:         10.17.95         Signer(s) Other Than Named Above:         Capacity(ies) Claimed by Signer(s)         Signer's Name:         [.] Individual         [.] Corporate Officer         Title(s):         [.] Partner         [.] Attorney-in-Fact         [.] Trustee         [.] Guardian or Conservator         Mother:         Vief (Date: Net)	Signer's Name:   Individual   Corporate Officer Title(s):   Partner
Though the information below is not required by law, it matrix traudulent removal and reality         Description of Attached Document         Title or Type of Dccument:         Trustee         Document Date:         10.17.95         Signer(s) Other Than Named Above:         Capacity(ies) Claimed by Signer(s)         Signer's Name:         [.] Individual         [.] Corporate Officer         Title(s):         [.] Partner         [.] Attorney-in-Fact         [.] Trustee         [.] Guardian or Conservator         Mother:         Vief (Date: Net)	Signer's Name:   Individual   Corporate Officer Title(s):   Partner
Though the information below is not required by law, it matrix traudulent removal and reality         Description of Attached Document         Title or Type of Dccument:         Trustee         Document Date:         10.17.95         Signer(s) Other Than Named Above:         Capacity(ies) Claimed by Signer(s)         Signer's Name:         [.] Individual         [.] Corporate Officer         Title(s):         [.] Partner         [.] Attorney-in-Fact         [.] Trustee         [.] Guardian or Conservator         Mother:         Vief (Date: Net)	Signer's Name:   Individual   Corporate Officer Title(s):   Partner
Though the information below is not required by law, it matrix tradulent removal and reality         Description of Attached Document         Title or Type of Dccument:         Trustee         Document Date:         10         Signer(s) Other Than Named Above:         Capacity(ies) Claimed by Signer(s)         Signer's Name:         10         11         12         13         14         15         16         17         17         19         10         10         11         12         13         14         15         15         16         17         17         17         18         19         19         10         10         10         11         12         13         14         15         16         17         18         19         19         10         10<	Signer's Name:   Individual   Corporate Officer Title(s):   Partner

- .-

Care .	
State of California	
A Kara	
a 1/12/4/2	- Cunthia Young
On <u>Critice</u> Deloten	Name and Title of Office (e.g., "Jane Doe, Notary Public")
personally appeared	ne, Cynthia Young Name and Trile of Office (eg., "Jane Doe, Notary Public") Phylin w C Name(s) of Signer(s)
CWNTHA YOUNG CONTHA YOUNG Commission # 1098251 Notary Public Catromic Ken County My Comm. Expires May 19,2000	me on the basis of satisfactory evidence to be the person(s) whose name(s) is/are subscribed to the within instrumen and acknowledged to me that he/she/they executed the same in his/her/their authorized capacity(ies), and that by his/her/their signature(s) on the instrument the person(s) or the entity upon behalf of which the person(s) acted executed the instrument. WITNESS my hand and official seal.
	Action 11
	Cyrittica Jourg
Though the information below is not required by law, it m fraudulent removal and rea Description of Attached Document	<b>OPTIONAL</b> may prove valuable to persons relying on the document and could prevent ttachment of this form to another document.
Though the information below is not required by law, it m fraudulent removal and rea Description of Attached Document	ay prove valuable to persons relying on the document and could prevent titachment of this form to another document.
Though the information below is not required by law, it m fraudulent removal and real <b>Description of Attached Document</b> Title or Type of Document: $\underline{Trust}$	ay prove valuable to persons relying on the document and could prevent trachment of this form to another document.
Though the information below is not required by law, it m fraudulent removal and real <b>Description of Attached Document</b> Title or Type of Document: $\underline{Tvust}$ Age Document Date: $\underline{10-17-95}$ Signer(s) Other Than Named Above: <b>Capacity(ies) Claimed by Signer(s)</b>	Number of Pages: _42
Though the information below is not required by law, it m fraudulent removal and real <b>Description of Attached Document</b> Title or Type of Document: $\underline{Tvust}$ Age Document Date: $\underline{10-17-95}$ Signer(s) Other Than Named Above: <b>Capacity(ies) Claimed by Signer(s)</b>	Number of Pages: _42
Though the information below is not required by law, it m fraudulent removal and real <b>Description of Attached Document</b> Title or Type of Document: $\underline{Tvust}$ Age Document Date: $\underline{10-17-95}$ Signer(s) Other Than Named Above: <b>Capacity(ies) Claimed by Signer(s)</b>	Image prove valuable to persons relying on the document and could prevent that the form to another document.         Image: Ima

 Construction
 Base Ave., P.O. Box 7184 + Canoga Park, CA 91309-7184
 Prod. No. 5907
 Reorder: Call Toll-Free 1-800-876-5827



### MEMORANDUM OF TRANSFER OF WATER IN STORAGE

THIS MEMORANDUM is to acknowledge that on this date the Kern Water Bank Authority, a public agency, conveyed to each of its Member Entities identified below in the quantities specified, that certain water in ground water storage totalling 42,829.5 acre feet, which was conveyed by a Director's Deed recorded August 9, 1996 as Document No. 0196101605 of the Official Records of Kern County by the State of California, acting by and through its Director of Water Resources, to the Kern County Water Agency, a public agency, and in turn by Deed recorded the same date as Document No. 0196101606 of the Official Records of Kern County, the Kern County Water Agency conveyed said water in storage to the Kern Water Bank Authority.

The quantities of water in storage conveyed this date to each of the Member Entities of the Kern Water Bank Authority are as follows:

Dudley Ridge Water District	4,120
Kern County Water Agency	4,120
Semitropic Water Storage District	2,857
Tejon-Castac Water District	856.5
Kern Water Bank Authority, Trustee, for the	
benefit of Westside Mutual Water Company, LLC	20,584
Wheeler Ridge-Maricopa Water Storage District	<u>10.292</u>
TOTAL	42,829.5 acre-feet

This memorandum shall not in any manner conflict with or modify the conditions under which said water was transferred pursuant to said documents delivered this date to each of the Member Entities entitled "Transfer of Water and Storage."

c:\winwordNewba\transfer.mem

1

.

D,

n

~

,

4

IN WITNESS HEREOF, this Memorandum has been duly executed by authorized representatives of the Kern Water Bank Authority this 23rd day of August, 1996.

KERN WATER BANK AUTHORITY By n William D. Phillimore, Chairman

Sem Pan By Peggy J. Pocr. Secretary

c:\winword\kwba\mansfer.mem

2

q

3

State ofCALIFORNIA	
County of KERN	
On <u>August 23, 1996</u> before me	Cynthia Young Nume and The of Officer (e.g., "Jane Doe, Natury Pusts")
personally appeared <u>William D. Phi</u>	illimore and Peggy J. Poor
E personally known to me – OR – E proved to m CYNRRA YOUN2 Commission # 1096231 Notary Public – Cationia Keen County My Comm. Dipites May 19.2000	Namery of Spectral the on the basis of satisfactory evidence to be the person(s) whose name(s) is/are subscribed to the within instrument and acknowledged to me that he/she/they executed the same in his/her/their signature(s) on the instrument the person(s), or the entity upon behalf of which the person(s) acted executed the instrument. WITNESS my hand and official seal.
Though the Information below is not required by law, it may fraudulent removal and reatta Description of Attached Document	PTIONAL
Though the Information below is not required by law, it may fraudulant removal and reated Description of Attached Document Title or Type of Document:	y prove valuable to persons relying on the document and could prevent achment of this form to another document. Lum of Transfer of Water in Storage
Though the Information below is not required by law, it may fraudulant removal and reated Description of Attached Document Title or Type of Document:	y prove valuable to persons relying on the document and could prevent schment of this form to another document.
Though the Information below is not required by law, it may fraudulant removal and realta Description of Attached Document Title or Type of Document: <u>Memorand</u> Document Date: <u>August 23, 1996</u>	y prove valuable to persons relying on the document and could prevent achment of this form to another document. Lum of Transfer of Water in Storage
Though the Information below is not required by law, it may fraudulant removal and reatta Description of Attached Document Title or Type of Document: <u>Memorand</u> Document Date: <u>August 23, 1996</u> Signer(s) Other Than Named Above:	y prove valuable to persons relying on the document and could prevent achment of this form to another document. Lum of Transfer of Water in Storage Number of Pages:2
Though the Information below is not required by law, it may fraudulant removal and realta Description of Attached Document Title or Type of Document: <u>Memorand</u> Document Date: <u>August 23, 1996</u>	y prove valuable to persons relying on the document and could prevent achment of this form to another document. Lum of Transfer of Water in Storage Number of Pages:2
Though the Information below is not required by law, it may fraudulant removal and roated Description of Attached Document Title or Type of Document: Memorand Document Date:August 23, 1996 Signer(s) Other Than Named Above: Capacity(ies) Claimed by Signer(s) Signer's Name: <u>William D. Phillimore</u>  Individual Corporate Officer	y prove valuable to persona relying on the document and could prevent achment of this form to another document. lum of Transfer of Water in Storage 
Though the Information below is not required by law, it may fraudulent removed and roated Description of Attached Document Title or Type of Document: Memorand Document Date:August 23, 1996 Signer(s) Other Than Named Above: Capacity(ies) Claimed by Signer(s) Signer's Name: <u>William D. Phillimore</u> Individual	y prove valuable to persons relying on the document and could prevent achment of this form to another document.
Though the Information below is not required by law, it may fraudulant removal and roated Description of Attached Document Title or Type of Document: Memorand Document Date:August 23, 1996 Signer(s) Other Than Named Above: Capacity(ies) Claimed by Signer(s) Signer's Name: William D. Phillimore Individual Corporate Officer Title(s): Partner — Q Limited C General Attomay-in-Fact	y prove valuable to persons relying on the document and could prevent achment of this form to another document.
Though the Information below is not required by law, it man fraudulent removal and roated Description of Attached Document Title or Type of Document: Memorand Document Date:August 23, 1996 Signer(s) Other Than Named Above: Capacity(ies) Claimed by Signer(s) Signer's Name: William D. Phillimore Individual Corporate Officer Title(s): Partner — Climited C General Attomey-in-Fact Trustee Guardian or Conservator	y prove valuable to persons relying on the document and could prevent achment of this form to another document.
Though the Information below is not required by law, it man fraudulent removal and roated Description of Attached Document Title or Type of Document: Memorand Document Date:August 23, 1996 Signer(s) Other Than Named Above: Capacity(ies) Claimed by Signer(s) Signer's Name: William D. Phillimore Individual Corporate Officer Title(s): Partner — Climited C General Attomey-in-Fact Trustee Guardian or Conservator	y prove valuable to persons relying on the document and could prevent achment of this form to another document.
Though the Information below is not required by law, it man fraudulent removal and roated Description of Attached Document Title or Type of Document: Memorand Document Date:August 23, 1996 Signer(s) Other Than Named Above: Capacity(ies) Claimed by Signer(s) Signer's Name: William D. Phillimore Individual Corporate Officer Title(s): Partner — Climited C General Attomey-in-Fact Trustee Guardian or Conservator	y prove valuable to persons relying on the document and could prevent achment of this form to another document.

>

nel Ave PO Box 7164 + Cancga Park, CA 91309 Prod No 590 on • 8236 Rem Q 1995 N al Notary Assoc

# 14. Exception\_17\_0197070612

WILL CALL James Maples Assessor-Recorder SABRINA Kern County Official Records Pages: 2 Producer 88 - Revised EOG Form 386 (Rev. 11/90) California Standard Short Form 5/28/1997 DOCUMENT #:0197070612 13:28:13 Recording Requested by and When Recorded Mail to: 10.00 Fees.... Sucramento Energy, Taxes... . Inc 3.50 Other... 2019 Westwind Drive TOTAL Bukastrad, (A 93301 13.50 PAID. AP # Space above provided for record Stat. Types: Ð ین آو خطور البا به اب OIL AND GAS LEASE (Short Form) ni na fail W na inan T st: σ Rover Hartley

THIS AGREEMENT made this <u>7th</u> day of <u>July</u>, 1995, between Enron Oil & Gas Company, a Delaware Corporation, 1625 Broadway, Suite 1300, Denver, Colorado 80202, Lessor, and Sacramento Energy, Inc., Lessee.

#### WITNESSETH:

That Lessor hereby leases to Lessee, and Lessee leases ... Vessor, In consideration of the covenants of the Lesse set forth in that certain Oil and Lease of even date between the parties hereto, which is hereby referred to for the particulars thereof, and for the term and subject to the conditions and provisions and for the purposes set forth in said Oil and Gas Lease, all those certain lands situate in the County of <u>Kern</u>, State of California, and particularly described as follows, to wit:

Township 30 South, Range 26 East, M.D.B.&M. Section 27: SW/4SW/4, SE/4SW/4, W/2SW/4SE/4 Section 33: SE/4NE/4 except N/2NW/4SE/4NE/4 Section 34: N/2 except W/2NW/4NW/4

IN WITNESS WHEREOF, said parties have caused this lease to be duly executed as of the date first hereinabove written.

By:

LESSOR:

LESSEE:

President

ENRON OIL & GAS COMPANY

UA

Dr 8 David S. Hartley

SACRAMENTO ENERGY, INC.

By: <u>D. Weaver</u>

Agent and Attorney-in-Fact

c.\egmfelsec.dot

sh

ALIFUMMA ALUFUMPUSE AUMUMLEDUMENT State of Colorado OPTIONAL SECTION County of Denver CAPACITY CLAIMED BY SIGNER Though state does not require the I fell in the data below, doing so me invaluable is persone relying on the do 9-18-95 Debbie Christy, Notary Public On before me, 47 P HOWOUNL D. Weaver as Agent and Attorney-in-Fact personally appeared\_ CORPORATE OFFICER(S) MALLECT OF S **Ø pers** to me - OR - proved to me on the basis of satisfactory evidence CHRIS 211.60 red to me on the person (s) whose name(s) is/are to be the person(s) whose name(s) is/are subscribed to the within instrument and ac-knowledged to me that he/chathey executed the name is her instrument and ac-PARTINER(S) UMITED GENERAL ATTORNEY-IN-FACT Ö the same in his/her/their authorized TRUSTEE(6) the same in nisher/their authorized capacity(ke), and that by his/her/their signature(s) on the instrument the person(e), or the entity upon behalf of which the person(e) acted, executed the instrument. GUARDWICONSERVATOR OTHER: VBL OF COLOR DERUE CHRISTY SIGNER IS REPRESENTING: WITNESS my hand and official seal. Notary Public State of Colorado Enron 011 & Gas Company h My Appointment Expires MAR 27, 1997 THIS CERTIFICATE MUST BE ATTACHED TO THE DOCUMENT DESCRIBED AT RIGHT: OPTIONAL SECTION TITLE OR TYPE OF DOCUMENT, NUMBER OF PAGES high the date requested here is not required by to suid prevent insuddent reattechment of this form. DATE OF DOCUMENT SIGHER(S) OTHER THAN NAMED ABOVE. 0000000000000 OTHER NATIONAL NOTARY ASSOCIATION + 8238 PM ment Are., P.O. Bet 7161 - Canoge Park, CA 81308-7164

STATE OF CALIFORNIA COUNTY OF <u>VO(0</u>

DENISE DE MATTEI UENIGE DE WALLE COMM. #988258 NOTARY PUBLIC CALIFORNIA VOLO COUNTY NY COMM. EXPIRES FEB. 28, 1997

On <u>Splembir 14, 1995</u> before me. <u>Den isc</u> <u>Dem Hei</u> personally appeared <u>David.5. Hartuy</u> personally known to me (or proved on the basis of satisfactory evidence) to be the <u>per-</u> <u>son(s)</u> whose <u>name(s)</u> is/or e subscribed in the within instrument and acknowledged to me that <u>he/she/they</u> executed the same in <u>his/her/their</u> authorized <u>capacity(ics)</u>, and that by <u>his/her/their signature(s)</u> on the instrument the <u>person(s)</u>, or the entity upon behalf of which the <u>person(s)</u> acted, executed the instrument.

WITNESS my hand and official seal. Nenise natter

This document in only a general form which may be proper for use in single transactions and in no way acts, or is theredol to act, as a substitute for the editive of an start warranty, alther express or impled, as to the legal which you have brown in a substitute for the editive of an start Condery's Form No. LUC --- ACKNOWLEDIGMENT -- General (Civil Code 1189(a)) (Revised 1993) £7

\$.

•• .

15. Exception\_17a\_0198185643

James Maples Assessor-Record	der	PATTI	
Kern County Official Record	8	Pages	4
DOCUMENT #:0198185643		12/31/1 9:44:1	
	Fees Taxes Other TOTAL PAID.	16	5 00 5 00
	Stat. T	ypes: I	

RECORDING REQUESTED BY AND WHEN RECORDED RETURN TO:

SACRAMENTO ENERGY, INC. 1712 19<sup>th</sup> Street Bekersfield, CA 93301

4

# PARTIAL SURRENDER AND QUITCLAIM OF OIL, GAS AND MINERAL LEASE

#### KNOW ALL MEN BY THESE PRESENTS:

That the undersigned, SACRAMENTO ENERGY, INC., a California corporation ("Secremento"), for valuable consideration, subject to the conditions and reservations hereinafter set forth, does hereby surrender and forever quitclaim to the record owner or owners, as their respective interests appear of record, all right, title and interest in and to that certain Oil, Gas and Mineral Lesse (the "Lesse") covering lands located in Kem County, California, which Lesse is more particularly described on Exhibit "A" attached hereto and made a part hereof by this reference, BUT iNSOFAR AND ONLY INSOFAR as the Lesse covers that portion of land described on Exhibit "A" hereto.

Cacramento horoby reserves and retains all right, titls, and interest in and to the Lesse Insofer as the Lease covers the RETAINED LANDS specifically described on Exhibit "A" hereto.

IN WITNESS WHEREOF, Secremento has executed this instrument as of the 28<sup>th</sup> day of December, 1996.

**BACRAMENTO ENERGY, INC.** 

David S. Hartley, President

First A	Amer	ican	Title
---------	------	------	-------

•

•'

_	
State ofCalifornia	·····
County of Kern	
On December 28, 1998 before	e me, C.M. Russell Notury Public
personally appeared	Name and take of Officer (8 g., "Jana Doe, Notary Plene")
	Name(s) of Signar(s)
C Personally womine me - OH - 22 proved	to me on the basis of satisfactory evidence to be the person(s) whose name(s) la/are subscribed to the within instrument and acknowledged to me that he/she/they executed the same in his/her/their authorized capacity(ies), and that by his/her/their skynature(s) on the instrument the person(s), or the entity upon behalf of which the person(s) acted,
C.M.RYSEL	executed the instrument.
Commission # 1191730	WITNESS my hand and official seal.
Kern County	- 1
My Comm. Biplins Aug 3, 2002	C.M. Rysel
	Signature of Notary Public
Though the information below to not a series of the	OPTIONAL may prove valuable to persone relying on the document and could prever, attachment of the form to another document
freedown of the second by RW, R	(THEY DIDYS VELISHIE to nervone white an the st
recoulers removal and re	attachment of this form to another document and could preven.
<b>Description of Attached Document</b>	
<b>Description of Attached Document</b>	
Description of Attached Document Title or Type of Document: <u>Partial</u> Surre	ander and Quitclaim of Q11, Gan and Mineral La.
Description of Attached Document Title or Type of Document: <u>Partial Surre</u> Document Date: <u>December 28, 1998</u>	ander and Quitclaim of 011, Gan and Minoral Le.
Description of Attached Document Title or Type of Document: <u>Partial</u> Surre	ander and Quitclaim of 011, Gan and Minoral Le.
Description of Attached Document Title or Type of Document: <u>Partial Surre</u> Document Date: <u>December 28, 1998</u> Signer(s) Other Than Named Above: <u>NOV</u>	ander and Quitclaim of 011, Gan and Minoral Le.
Description of Attached Document Title or Type of Document: <u>Partial Surre</u> Document Date: <u>December 28, 1998</u> Signer(s) Other Than Named Above: <u>NOV</u> Capacity(ies) Claimed by Signer(s)	ander end Quitclaim of 011, Gan and Minural Le. Number of Pages: 7400
Description of Attached Document Title or Type of Document: <u>Partial Surre</u> Document Date: <u>December 28</u> , 1998 Signer(s) Other Than Named Above: <u>NOV</u> Capacity(ies) Claimed by Signer(s) Signer's Name: <u>David S. Hartley</u>	ender and Quitclaim of 011, Can and Minoral Le. Number of Pages: ¥120
Description of Attached Document Title or Type of Document: <u>Partial Surre</u> Document Date: <u>December 28</u> , 1998 Signer(s) Other Than Named Above: <u>NOY</u> <b>Capacity(ies) Claimed by Signer(s)</b> Signer's Name: <u>David S. Hartley</u> Individual	ander end Quitclaim of 011, Gan and Minural Le. Number of Pages: 7400
Description of Attached Document Title or Type of Document: <u>Partial Surre</u> Document Date: <u>December 28</u> , 1998 Signer(s) Other Than Named Above: <u>NOV</u> <b>Capacity(les) Claimed by Signer(s)</b> Signer's Name: <u>David S. Hartley</u> Individual Electroporte Officer	ender and Quitclaim of Oil, Can and Minoral Le.
Description of Attached Document The or Type of Document: <u>Partial Surre</u> Document Date: <u>December 28, 1998</u> Signer(s) Other Than Named Above: <u>NOY</u> <b>Capacity(ies) Claimed by Signer(s)</b> Signer's Name: <u>David S. Hartley</u> Individual Compose Officer The(s): Freedent	ander end Quitclaim of 011, Can and Minoral Le. Number of Pages: ¥420
Description of Attached Document The or Type of Document: <u>Partial Surre</u> Document Date: <u>December 28, 1998</u> Signer(s) Other Than Named Above: <u>NOY</u> Capacity(ies) Claimed by Signer(s) Signer's Name: <u>David S. Hartley</u> Individual G. Corporate Officer This(s): <u>President</u> Paner — Uimited — General	
Description of Attached Document Title or Type of Document: <u>Partial Surre</u> Document Date: <u>December 28</u> , 1998 Signer(s) Other Than Named Above: <u>NOV</u> Capacity(les) Claimed by Signer(s) Signer's Name: <u>David S. Hartley Individual Signer's Name: <u>Partiely</u> Individual Signer's Corporate Officer Title(s): <u>President</u> Partner — Ulmited □ General Attorney-In-Fact Truese</u>	
Description of Attached Document This or Type of Document: <u>Partial Surre</u> Document Date: <u>December 28</u> , 1998 Signer(s) Other Than Named Above: <u>NOY</u> Capacity(ies) Claimed by Signer(s) Signer's Name: <u>David S. Hartley</u> Individual Generat Officer This(s): <u>President</u> Pather — Umited Generat Atomey-in-Fact Truetee Guerdian or Conservator	ander end Quitclaim of 011, Gag and Mineral Le.
Description of Attached Document Title or Type of Document: <u>Partial Surre</u> Document Date: <u>December 28, 1998</u> Signer(s) Other Than Named Above: <u>NOY</u> Capacity(ies) Claimed by Signer(s) Signer's Name: <u>David S. Hartley</u> Individual GCorporate Officer The(s): <u>President</u> Pather — Limited General Attomey-in-Faci	
Description of Attached Document This or Type of Document: <u>Partial Surre</u> Document Date: <u>December 28</u> , 1998 Signer(s) Other Than Named Above: <u>NOY</u> Capacity(ies) Claimed by Signer(s) Signer's Name: <u>David S. Hartley</u> Individual Generat Officer This(s): <u>President</u> Pather — Umited Generat Atomey-in-Fact Truetee Guerdian or Conservator	ander and Quitclaim of O11, Can and Mineral Le.
Description of Attached Document This or Type of Document: <u>Partial Surre</u> Document Date: <u>December 28</u> , 1998 Signer(s) Other Than Named Above: <u>NOY</u> Capacity(ies) Claimed by Signer(s) Signer's Name: <u>David S. Hartley</u> Individual Generat Officer This(s): <u>President</u> Pather — Umited Generat Atomey-in-Fact Truetee Guerdian or Conservator	
Description of Attached Document The or Type of Document: <u>Partial Surre</u> Document Date: <u>December 28</u> , 1998 Signer(s) Other Than Named Above: <u>NOY</u> Capacity(ies) Claimed by Signer(s) Signer's Name: <u>David S. Hartley Individual General Comporte Officer This(s): <u>President</u> Pathor — Limited General Attorney-in-Fact Truetee Guerdian or Conservator Other: Top of frume to </u>	ender end Quitclaim of Oil, Gan and Minural Le.
Description of Attached Document The or Type of Document: <u>Partial Surre</u> Document Date: <u>December 28</u> , 1998 Signer(s) Other Than Named Above: <u>NOY</u> Capacity(ies) Claimed by Signer(s) Signer's Name: <u>David S. Hartley</u> Individual Corporate Officer This(s): <u>President</u> Pather — Umited General Attorney-in-Fact Truetee Guardian or Conservator Other: Signer is Representing:	
Description of Attached Document The or Type of Document: <u>Partial Surre</u> Document Date: <u>December 28</u> , 1998 Signer(s) Other Than Named Above: <u>NOY</u> Capacity(ies) Claimed by Signer(s) Signer's Name: <u>David S. Hartley</u> Individual Corporate Officer This(s): <u>President</u> Pather — Umited General Attorney-in-Fact Truetee Guardian or Conservator Other: Signer is Representing:	ender end Quitclaim of Oil, Gan and Minural Le.
Description of Attached Document The or Type of Document: <u>Partial Surre</u> Document Date: <u>December 28</u> , 1998 Signer(s) Other Than Named Above: <u>NOY</u> Capacity(ies) Claimed by Signer(s) Signer's Name: <u>David S. Hartley Individual General Comporte Officer This(s): <u>President</u> Pathor — Limited General Attorney-in-Fact Truetee Guerdian or Conservator Other: Top of frume to </u>	ender end Quitclaim of Oil, Gan and Minural Le.

١

I.

### EXHIBIT "A"

1

Attached to and made a part of that certain Partial Surrender and Quitclaim of Oil, Gas and Mineral Lease executed by Sacramento Energy, Inc. dated as of December 28, 1998.

Lesse Date:	July 7, 1995
Lessor:	Enron Oil & Gas Company
Lesee:	Sacramento Energy, Inc.
Recording Data:	May 28, 1997, Instrument Number #0197070612,
	Official Records of Kern County, California
Description:	Township 30 South, Rance 26 East, M.D.B.&M.
	Section 27: SW/4SW/4, SE/4SW/4, W/2SW/4SE/4
	Section 33: SE/4NE/4 except N/2NW/4SE/4NE/4
	Section 34: N/2 except W/2NW/4NW/4
	LESS AND EXCEPT the RETAINED LANDS, described below

#### **RETAINED LANDS:**

ALL THOSE PORTIONS OF THE NORTHEAST QUARTER OF SECTION 33, AND THE NORTHWEST QUARTER OF SECTION 34, TOWNSHIP 30 SOUTH, RANGE 26 EAST, M.D.B.&M., DESCRIBED AS FOLLOWS:

BEGINNING AT THE NORTH QUARTER CORNER OF SAID SECTION 34;

- THENCE (1) SCUTICO'50'55" WEST ALONG THE EAST LINE OF SAID NORTHWEST GUARTER OF SAID SECTION 34, A DISTANCE OF 661.21 FEET, TO THE SOUTHEAST CORNER OF THE NORTHEAST QUARTER OF THE NORTHEAST QUARTER OF THE NORTHWEST QUARTER OF SAID SECTION 34;
- THENCE (2) DEPARTING FROM SAID EAST LINE, SOUTH 64°02'26" WEST, 1483.63 FEET TO THE SOUTHWEST CORNER OF THE NORTHEAST QUARTER OF THE NORTHWEST QUARTER OF SAID SECTION 34;
- THENCE (3) SOUTH 64\*03'44" WEST, 1483.27 FEET, TO THE SOUTHWEST CORNER OF THE NORTHWEST QUARTER OF THE SOUTHWEST QUARTER OF THE NORTHWEST QUARTER OF SAID SECTION 34;
- THENCE (4) SOUTH 64\*04'25" WEST, 1481.84 FEET, TO THE SOUTHWEST CORNER OF THE SOUTHEAST QUARTER OF THE NORTHEAST QUARTER OF SAID SECTION 33;

Page 1 of 2

THENCE (6)	NORTH 00"59'30" EAST, 990.84 FEET, TO THE NORTHWEST CORNER
	OF THE SOUTHWEST QUARTER OF THE NORTHWEST QUARTER OF
	THE SOUTHEAST QUARTER OF THE NORTHEAST QUARTER OF SAID SECTION 33;

- THENCE (6) SOUTH 89°27'16" EAST, 680.62 FEET, TO THE NORTHEAST CORNER OF THE SOUTHEAST QUARTER OF THE NORTHWEST QUARTER OF THE SOUTHEAST QUARTER OF THE NORTHEAST QUARTER OF SAID SECTION 33;
- THENCE (7) MORTH 00°59'02" EAST, 330.28 FEET, TO THE NORTHWEST CORNER OF THE NORTHEAST QUARTER OF THE SOUTHEAST QUARTER OF THE NORTHEAST QUARTER OF SAID SECTION 33;
- THENCE (8) SOUTH 89°27'15" EAST, 660.57 FEET, TO THE NORTHEAST CORNER OF THE SOUTHEAST QUARTER OF THE NORTHEAST QUARTER OF SAID SECTION 33;
- THENCE (9) SOUTH 89°29'40" EAST, 661.33 FEET, TO THE NORTHEAST CORNER OF THE NORTHWEST QUARTER OF THE SOUTHWEST QUARTER OF THE NORTHWEST QUARTER OF SAID SECTION 34;
- THENCE (10) NORTH 00°58'39" EAST, 843.84 FEET, ALONG THE EAST LINE OF THE WEST HALF OF THE NORTHWEST QUARTER OF THE NORTHWEST QUARTER OF SAID SECTION 34;
- THENCE (11) NORTH 6410206" EAST, 1072.48 FEET, TO A POINT ON THE NORTH LINE OF SAID SECTION 34;
- THENCE (12) SOUTH 89"31'24" EAST, ALONG SAID NORTH LINE, 1027.99 FEET TO THE POINT OF BEGINNING.

CONTAINS 80.00 ACRES

-- END OF EXHIBIT "A" --

Page 2 of 2

**First American Title** 

1

# 16. Exception 17b 0208121918

# **RECORDING REQUESTED BY AND** WHEN RECORDED RETURN TO:

Sacramento Energy, Inc. P. O. Box 2551 Bakersfield, California 93303

James W. Fitch, Assessor – Recorder Kern County Official Records		TELF0 7/31	TELFORDT 7/31/2008	
Recorded at <b>Public</b>	the request of		11:1:	3 AM
D0C#:	0208121918	Stat Types: 1	Pages:	6
		Fees	42	2.00
		Taxes	0	.00

Others

PAID

0.00

0.00

\$42.00

## PARTIAL SURRENDER AND QUITCLAIM OF OIL, GAS AND MINERAL LEASE

WHEREAS, Sacramento Energy, Inc., a California corporation ("Sacramento") entered into the following Oil, Gas and Mineral Lease (the "Lease") with Enron Oil & Gas Company:

Lease Date:	July 7, 1995
Lessor:	Enron Oil & Gas Company
Lessee:	Sacramento Energy, Inc.
Recording Data:	May 28, 1997, Document #:0197070612, Official Records of Kern County, California

and:

WHEREAS, by the terms of the Lease, Sacramento has heretofore executed the Partial Surrender and Quitclaim of Oil, Gas and Mineral Lease effective as of December 28, 1998, recorded on December 31, 1998, Document #:0198185643, Official Records of Kern County, California, and

WHEREAS, Sacramento is obligated to release and surrender to lessor the undeveloped deep rights underlying each well tract as required by the terms of the Lease:

**NOW THEREFORE**, in consideration of the above premises and other good and valuable consideration, subject to the conditions and reservations hereinafter set forth, Sacramento does hereby surrender and forever guitclaim to Vintage Production California LLC, successor in interest to Enron Oil & Gas Company, all right, title and interest in and to the Lease and the lands covered thereby, BUT INSOFAR AND ONLY INSOFAR as the Lease covers the Surrendered Interval set forth and described on Exhibit "A" attached hereto and made a part hereof by this reference.

Sacramento hereby reserves and retains all right, title and interest in and to the Lease insofar as the Lease covers the Retained Interval lying within the Well Tract,

Page 1 of 2

.

.

both of which are specifically described on Exhibit "A" hereto. The boundary of the **Well Tract** is depicted on Exhibit "B" attached hereto.

**IN WITNESS WHEREOF,** Sacramento has executed this instrument as of the 21st day of July, 2008.

Sacramento Energy, Inc.

By:\_

Roger Hartley Corporate Secretary

Page 2 of 2

١

•

CALIFORNIA ALL-PURPOSE	ACKNOWLEDGMENT	:
State of California	)	
1/exil	}	
County of ECV /	J	
31 TILLY 2005 1	AUTOLFREE BAYTON NOTAN PUBLIC, Here insert Name and Title Officer	
Dn <u>31 JUY 2008</u> before me, L	Here Insert Name and Title of the Officer	
	& Hartley	
ersonally appeared	Name(s) of Signer(s)	
LAURA TOLFREE BARTON Commission # 1792947	who proved to me on the basis of satisfactory evidence to be the person(a) whose name(a) is are subscribed to the within instrument and acknowledged to me that he/sho/they executed the same in his/her/their authorized capacity(ies), and that by his/her/their signature(s) on the instrument the person(s), or the entity upon behalf of	
Notary Public - Catitornia	which the person(s) acted, executed the instrument.	
Kern County MyComm.Biplies Mcr 30, 2012	I certify under PENALTY OF PERJURY under the laws of the State of California that the foregoing paragraph is true and correct.	
	WITNESS my hand and official seal.	
	1 MINON MOODOOPPOIT	
Place Notary Seal Above	Signature of Notary Public	•
	OPTIONAL ———	
	by law, it may prove valuable to persons relying on the document al and reattachment of this form to another document.	
Description of Attached Document		
Fitle or Type of Document: PUTAL S	Whender and Dutclauni OFDil, Gast	Miner
TUNIN DAD		uas
Document Date: 20009 200	Number of Pages:	
Signer(s) Other Than Named Above:		
Capacity(ies) Claimed by Signer(s)		
Signer's Name:	Signer's Name: Individual	
Corporate Officer — Title(s):	Individual     Corporate Officer — Title(s):	
Partner — I imited General		
Attorney in Fact	IUMBPRINT	
Trustee Top of th	Top of thumb here	
Guardian or Conservator	Guardian or Conservator	
] Other:	□ Other:	
Signer Is Representing:	Signer Is Representing:	

# EXHIBIT "A"

Attached to and made a part of that certain Partial Surrender and Quitclaim of Oil, Gas and Mineral Lease executed by Sacramento Energy, Inc. dated as of July 21, 2008.

# Surrendered Interval

The "Surrendered Interval" shall be defined as all depths, intervals, horizons, and/or formations lying one hundred feet (100') and more below the **base of the Upper** Stevens Sand, as defined below, in and to the Well Tract, as described below.

## Retained Interval

The "**Retained Interval**" shall mean all depths, intervals, horizons, and/or formations lying above the **Surrendered Interval** (as defined above) as to the **Well Tract** (as described below).

## Base of the Upper Stevens Sand

As used herein, the "**base of the Upper Stevens Sand**" shall be defined as the stratigraphic equivalent of the drilled depth of 8118 feet, as shown in the Schlumberger Array Induction/SP/Sonic/Caliper combo log for the Sacramento Energy, Inc. "Enron" 1-34 well, API No. 030-09108, located in Section 34, Township 30 South, Range 26 East, MDB&M, Kern County, California.

## Well Tract

ALL THOSE PORTIONS OF THE NORTHEAST QUARTER OF SECTION 33, AND THE NORTHWEST QUARTER OF SECTION 34, TOWNSHIP 30 SOUTH, RANGE 26 EAST, MDB&M, DESCRIBED AS FOLLOWS:

BEGINNING AT THE NORTH QUARTER CORNER OF SAID SECTION 34;

- THENCE (1) SOUTH 00°58'55" WEST ALONG THE EAST LINE OF SAID NORTHWEST QUARTER OF SAID SECTION 34, A DISTANCE OF 661.21 FEET, TO THE SOUTHEAST CORNER OF THE NORTHEAST QUARTER OF THE NORTHEAST QUARTER OF THE NORTHWEST QUARTER OF SAID SECTION 34;
- THENCE (2) DEPARTING FROM SAID EAST LINE, SOUTH 64°02'26" WEST, 1483.63 FEET TO THE SOUTHWEST CORNER OF THE NORTHEAST QUARTER OF THE NORTHWEST QUARTER OF SAID SECTION 34;

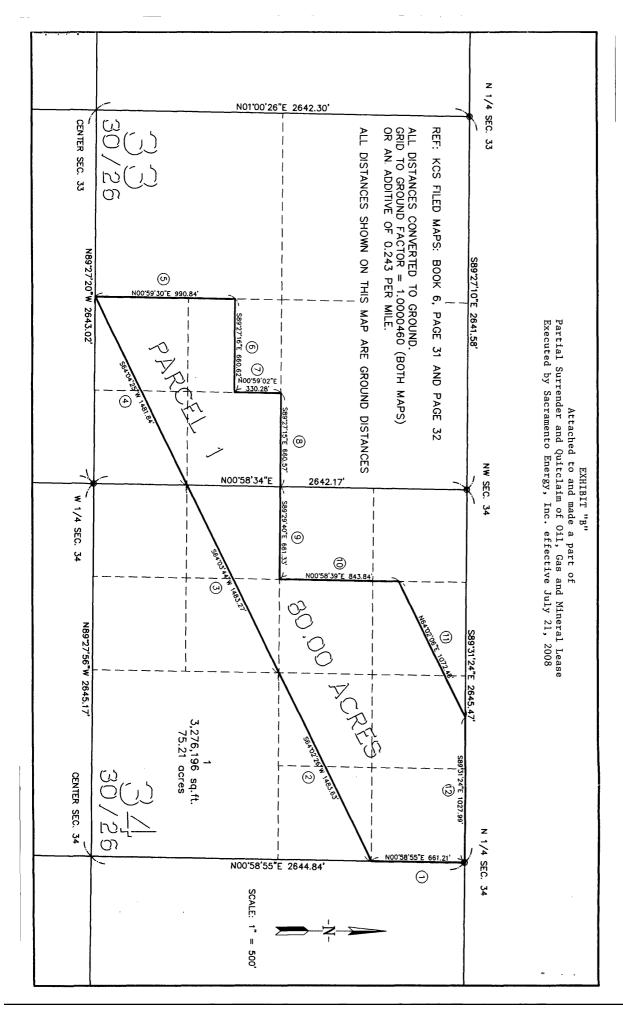
Page 1 of 2

.

•

- THENCE (3) SOUTH 64°03'44" WEST, 1483.27 FEET, TO THE SOUTHWEST CORNER OF THE NORTHWEST QUARTER OF THE SOUTHWEST QUARTER OF THE NORTHWEST QUARTER OF SAID SECTION 34;
- THENCE (4) SOUTH 64°04'25" WEST, 1481.84 FEET, TO THE SOUTHWEST CORNER OF THE SOUTHEAST QUARTER OF THE NORTHEAST QUARTER OF SAID SECTION 33;
- THENCE (5) NORTH 00°59'30" EAST, 990.84 FEET, TO THE NORTHWEST CORNER OF THE SOUTHWEST QUARTER OF THE NORTHWEST QUARTER OF THE SOUTHEAST QUARTER OF THE NORTHEAST QUARTER OF SAID SECTION 33;
- THENCE (6) SOUTH 89°27'16" EAST, 660.62 FEET, TO THE NORTHEAST CORNER OF THE SOUTHEAST QUARTER OF THE NORTHWEST QUARTER OF THE SOUTHEAST QUARTER OF THE NORTHEAST QUARTER OF SAID SECTION 33;
- THENCE (7) NORTH 00°59'02" EAST, 330.28 FEET, TO THE NORTHWEST CORNER OF THE NORTHEAST QUARTER OF THE SOUTHEAST QUARTER OF THE NORTHEAST QUARTER OF SAID SECTION 33;
- THENCE (8) SOUTH 89°27'15" EAST, 660.57 FEET, TO THE NORTHEAST CORNER OF THE SOUTHEAST QUARTER OF THE NORTHEAST QUARTER OF SAID SECTION 33;
- THENCE (9) SOUTH 89°29'40" EAST, 661.33 FEET, TO THE NORTHEAST CORNER OF THE NORTHWEST QUARTER OF THE SOUTHWEST QUARTER OF THE NORTHWEST QUARTER OF SAID SECTION 34;
- THENCE (10)NORTH 00°58'39" EAST, 843.84 FEET, ALONG THE EAST LINE OF THE WEST HALF OF THE NORTHWEST QUARTER OF THE NORTHWEST QUARTER OF SAID SECTION 34;
- THENCE (11)NORTH 64°02'06" EAST, 1072.48 FEET, TO A POINT ON THE NORTH LINE OF SAID SECTION 34;
- THENCE(12)SOUTH 89°31'24" EAST, ALONG SAID NORTH LINE, 1027.99 FEET TO THE POINT OF BEGINNING.

**CONTAINS 80.00 ACRES** 



17. Exception\_18\_0203256936

Recording Requested by CHICAGO TITLE INSURANCE Order No.\_\_\_\_\_

RECORDING REQUESTED BY: C. CCHICAGO TITLE COMPANY 696028 JH/MB RECORDING REQUESTED BY AND WHEN RECORDED MAIL TO:

> WELLS FARGO BANK, NATIONAL ASSOCIATION c/o Chapman and Cutler LLP 595 Market Street, Suite 2600 San Francisco, CA 94105 Attn: Gregory S. Clore

James W. Fitch, Assessor – Recorder Kern County Official Records Recorded at the request of Chicago Title			JASON 11/25/2003 8:00 AM	
_ DOC#:	0203256936	Stat Types: 3	Pages:	53
		Fees	177.00	
		Taxes	0.00	
	Others	0.00		
		PAID	\$177.00	

Space above this line for Recorder's Use

### DEED OF TRUST, ASSIGNMENT OF RENTS AND LEASES AND FIXTURE FILING

This Deed of Trust, Assignment of Rents and Leases and Fixture Filing ("Deed of Trust") is made as of November 1, 2003, by Kern Water Bank Authority, as trustor (together with any successor thereto, "Trustor"), to AMERICAN SECURITIES COMPANY, a corporation ("Trustee"), for the benefit of WELLS FARGO BANK, NATIONAL ASSOCIATION ("Beneficiary").

### WITNESSETH:

WHEREAS, Trustor and Beneficiary have entered into that certain Reimbursement Agreement, dated as of November 1, 2003 (as amended, modified and/or supplemented from time to time, the "Reimbursement Agreement"); and

WHEREAS, a condition precedent to the Reimbursement Agreement is the execution of this Deed of Trust by Trustor for the benefit of Beneficiary.

NOW, THEREFORE, for good and valuable consideration, the receipt and sufficiency of which are hereby acknowledged, Trustor, Trustee and Beneficiary agree as follows:

#### 1. <u>GRANT IN TRUST</u>.

1.1 The Property. For the purpose of securing payment and performance of the Secured Obligations defined in Section 2 below, Trustor hereby irrevocably and unconditionally grants, conveys, transfers and assigns (collectively, the "Security Grant") to Trustee, in trust for the benefit of Beneficiary, with power of sale and right of entry and possession, all estate, right, title and interest which Trustor now has or may later acquire in the following property (collectively, the "Property"):

(a) The real property located in the County of Kern, State of California, as described on Exhibit A attached hereto;

(b) All buildings, structures, improvements, fixtures and appurtenances now or hereafter placed on such real property, and all apparatus and equipment now or hereafter attached in any manner to the real property or any building on the real property, including all pumping plants, engines, pipes, ditches and flumes, all of which shall be considered to the fullest extent of the law to be real property for purposes of this Deed of Trust;

1593054.03.01

- 1 -

· . E

(c) All development rights, governmental or quasi-governmental licenses, permits or approvals, zoning rights and other similar rights or interests which relate to the development, use or operation of, or that benefit or are appurtenant to, such real property;

(d) All easements and rights of way appurtenant to such real property; all development rights or credits and air rights; all mineral rights, oil and gas rights, air rights and water and water rights of Trustor (whether riparian, appropriative, or otherwise, and whether or not appurtenant to such real property) and all shares and other rights pertaining to such water or water rights of Trustor, ownership of which affect such real property (but shall not include water, including water in storage, owned solely by any Member Entity (as defined in the Reimbursement Agreement or held in trust solely for the benefit of a Member Entity); all minerals, oil, gas, and other hydrocarbon substances and rights thereto in, on, under, or upon such real property;

(e) All right, title and interest of Trustor, now owned or hereafter acquired, in and to any land lying within the right-of-way of any street, open or proposed, adjoining such real property, and any and all sidewalks, alleys and strips and gores of land adjacent to or used in connection with such real property;

(f) All proceeds, including all claims to and demands for them, of the voluntary or involuntary conversion of any of the real property, any buildings located thereon or the other property described above into cash or liquidated claims, including proceeds of all present and future fire, hazard or casualty insurance policies and all condemnation awards or payments now or later to be made by any public body or decree by any court of competent jurisdiction for any taking or in connection with any condemnation or eminent domain proceeding, and all causes of action and their proceeds for any breach of warranty, misrepresentation, damage or injury to, or defect in, the real property, any buildings located thereon or the other property described above or any part thereof; and

(g) All proceeds of, additions and accretions to, substitutions and replacements for, and changes in any of the property described above.

1.2 <u>Fixture Filing</u>. This Deed of Trust constitutes a financing statement filed as a fixture filing under Section 9502(c) of the California Uniform Commercial Code, as amended or recodified from time to time, covering any Property which now is or later may become a fixture attached to the real property described in Section 1.1(a) or any building located thereon.

### 2. THE SECURED OBLIGATIONS.

2.1 <u>Purpose of Securing</u>. Trustor makes the grant, conveyance, transfer and assignment set forth in Section 1 for the purpose of securing the following obligations (the "Secured Obligations") in any order of priority that Beneficiary may choose:

(a) Payment of all obligations of Trustor to Beneficiary arising under the Reimbursement Agreement together with the payment and performance of any indebtedness or obligations incurred in connection with the credit accommodation evidenced by the Reimbursement Agreement, whether or not specifically referenced therein;

(b) Payment of all obligations of Trustor to Beneficiary or any of its affiliates arising under any interest rate swap agreement(s) entered into between Trustor and Beneficiary or any such affiliate at any time (each such agreement, a "Swap Agreement");

(c) Payment and performance of all obligations of Trustor under this Deed of Trust, together with all advances, payments or other expenditures made by the Beneficiary or Trustee as or for the payment or performance of any such obligations of Trustor;

1593054.03.01

- 2 -

(d) Payment and performance of all future advances and other obligations that Trustor may agree to pay and/or perform (whether as principal, surety or guarantor) to or for the benefit of Beneficiary, when a writing signed by Trustor evidences said parties' agreement that such advance or obligation be secured by this Deed of Trust; and

(e) All modifications, extensions and renewals of any of the Secured Obligations (including, without limitation, (i) modifications, extensions or renewals at a different rate of interest, or (ii) deferrals or accelerations of the required principal payment dates or interest payment dates or both, in whole or in part), however evidenced, whether or not any such modification, extension or renewal is evidenced by a new agreement.

This Deed of Trust does not secure any obligation which expressly states that it is unsecured, whether contained in the foregoing Reimbursement Agreement or in any other document, agreement or instrument.

All capitalized terms used but not defined in this Deed of Trust shall have the meanings given to them in the Reimbursement Agreement.

2.2 <u>Terms of Secured Obligations</u>. All persons who may have or acquire an interest in all or any part of the Property will be considered to have notice of, and will be bound by, the terms of the Reimbursement Agreement described in Section 2.1(a) and each other agreement or instrument made or entered into in connection with each of the Secured Obligations. The Reimbursement Agreement, among other things, provides an interest rate that may vary from time to time on one or more of the obligations arising under the Reimbursement Agreement.

Revenues; Subordination of Security Grant; Conflict with Indenture. To the extent that 2.3 any of the Property, the Rents (as defined in Section 3.1) or the Claims (as defined in Section 4.4) constitutes "Revenues" as that term is defined in the Indenture of Trust, dated as of November 1, 2003 (as the same may be amended, modified and/or supplemented from time to time, the "Indenture"), by and between Trustor and Zions First National Bank, as trustee (together with its successors in such capacity, the "Bond Trustee"), the Security Grant contained in Section 1.1 and the assignments contained in Sections 3.1 and 4.4 are made subject and subordinate to the lien of the Indenture in favor of the Bond Trustee, the Qualified Swap Provider and the Credit Provider over the Revenues for so long as such lien remains in effect and for so long as such Property, Rents or Claims remains part of Revenues, and Trustee and Beneficiary each agree that, notwithstanding any provision to the contrary contained in this Deed of Trust, so long as the lien of the Bond Trustee, the Qualified Swap Provider and the Credit Provider over the Revenues remains in effect and so long as such Property, Rents or Claims remains part of Revenues, it shall take no action under this Deed of Trust to disturb the lien of the Bond Trustee, the Qualified Swap Provider and the Credit Provider over the Revenues. Under no circumstances shall the lien of the Bond Trustee, the Qualified Swap Provider and the Credit Provider over the Revenues be construed under this Deed of Trust as an adverse claim against the Property, Rents or Claims. Notwithstanding any provision to the contrary contained in this Deed of Trust, to the extent that any provision of this Deed of Trust conflicts with any provision of the Indenture, the conflicting provision of the Indenture shall prevail and, to the extent that Trustor timely complies with a conflicting provision of the Indenture, Trustor's failure to comply with the conflicting provision of this Deed of Trust shall not constitute an Event of Default under this Deed of Trust. Notwithstanding the foregoing or any other provision in this Deed of Trust, the defined terms Property, Rents and Claims shall not include (i) capital use or improvement fees levied on the Members (as defined in the Indenture) pursuant to Section 4.5(a) of the Agreement (as defined in the Indenture); (ii) grants which are designated by the grantor for a specific purpose and are therefore not available for other purposes; or (iii) money received or receivable by the Trustor from the sale of a Member's water, including standby fees relating to the sale or proposed sale of a Member's water, and held for the benefit of such Member.

1593054.03.01

- 3 -

### 3. ASSIGNMENT OF RENTS.

Assignment. Subject to Section 2.3, for the purposes and upon the terms and conditions 3.1 set forth herein, Trustor irrevocably assigns to Beneficiary all of Trustor's right, title and interest in, to and under all leases, licenses, rental agreements and other agreements of any kind relating to the use or occupancy of any of the Property, whether existing as of the date hereof or at any time hereafter entered into, together with all guarantees of and security for any tenant's or lessee's performance thereunder, and all amendments, extensions, renewals and modifications thereto (each, a "Lease" and collectively, the "Leases"), together with any and all other rents, issues and profits of the Property (collectively, "Rents"). This assignment shall not impose upon Beneficiary any duty to produce Rents from the Property, nor cause Beneficiary to be: (a) a "mortgagee in possession" for any purpose; (b) responsible for performing any of the obligations of the lessor or landlord under any Lease; or (c) responsible for any waste committed by any person or entity at any time in possession of the Property or any part thereof, or for any dangerous or defective condition of the Property, or for any negligence in the management, upkeep, repair or control of the Property. This is an absolute assignment, not an assignment for security only, and Beneficiary's right to Rents is not contingent upon and may be exercised without taking possession of the Property. Trustor agrees to execute and deliver to Beneficiary, within five (5) days of Beneficiary's written request, such additional documents as Beneficiary or Trustee may reasonably request to further evidence the assignment to Beneficiary of any and all Leases and Rents. Beneficiary or Trustee, at Beneficiary's option and without notice, may notify any lessee or tenant of this assignment of the Leases and Rents.

3.2 Grant of License. Notwithstanding the provisions of Section 3.1, Beneficiary hereby confers upon Trustor a license ("License") to collect and retain the Rents as they become due and payable, so long as no Event of Default, as defined in Section 5.2, shall exist and be continuing. If an Event of Default has occurred and is continuing, Beneficiary shall have the right, which it may choose to exercise in its sole discretion, to terminate this License without notice to or demand upon Trustor, and without regard to the adequacy of the security for the Secured Obligations. Beneficiary or Trustee may also, at Beneficiary's option and without notice, either in person or by agent, with or without bringing any action, or by a receiver to be appointed by a court: (a) enter, take possession of, manage and operate the Property or any part thereof; (b) make, cancel, enforce or modify any Lease; (c) obtain and evict tenants, fix or modify Rents, and do any acts which Beneficiary or Trustee deems proper to protect the security hereof; and (d) either with or without taking possession of the Property, in its own name, sue for or otherwise collect and receive all Rents, including those past due and unpaid, and apply the same in accordance with the provisions of this Deed of Trust. The entering and taking possession of the Property, the collection of Rents and the application thereof as aforesaid, shall not cure or waive any Event of Default, nor waive, modify or affect any notice of default hereunder, nor invalidate any act done pursuant to any such notice. The License shall not grant to Beneficiary or Trustee the right to possession, except as provided in this Deed of Trust.

3.3. <u>Protection of Security</u>. To protect the security of this assignment, Trustor agrees:

(a) At Trustor's sole cost and expense: (i) to perform each obligation to be performed by the lessor or landlord under each Lease and to enforce or secure the performance of each obligation to be performed by the lessee or tenant under each Lease; (ii) not to modify any Lease in any material respect, nor accept surrender under or terminate the term of any Lease, other than those Leases which have annual rents payable thereunder not in excess of the aggregate amount of \$50,000.00; (iii) not to anticipate the Rents under any Lease; and (iv) not to waive or release any lessee or tenant of or from any Lease obligations. Trustor assigns to Beneficiary all of Trustor's right and power to modify the terms of any Lease, to accept a surrender under or terminate the term of or anticipate the Rents under any Lease, and to waive or release any lessee or tenant of or the part of Trustor to exercise any such rights or powers without Beneficiary's prior written consent shall be a breach of the terms hereof.

1593054.03.01

**First American Title** 

(b) At Trustor's sole cost and expense, to defend any action in any manner connected with any Lease or the obligations thereunder, and to pay all costs of Beneficiary or Trustee, including reasonable attorneys' fees, in any such action in which Beneficiary or Trustee may appear.

(c) That, should Trustor fail to do any act required to be done by Trustor under a Lease, then Beneficiary or Trustee, but without obligation to do so and without notice to Trustor and without releasing Trustor from any obligation hereunder, may make or do the same in such manner and to such extent as Beneficiary or Trustee deems necessary to protect the security hereof, and, in exercising such powers, Beneficiary or Trustee may employ attorneys and other agents, and Trustor shall pay necessary costs and reasonable attorneys' fees incurred by Beneficiary or Trustee, or their agents, in the exercise of the powers granted herein. Trustor shall give prompt notice to Beneficiary of any default by any lessee or tenant under any Lease, and of any notice of default on the part of Trustor under any Lease received from a lessee or tenant thereunder, together with an accurate and complete copy thereof.

(d) To pay to Beneficiary immediately upon demand all sums expended under the authority hereof, including reasonable attorneys' fees, together with interest thereon at the highest rate per annum payable under any Secured Obligation, and the same, at Beneficiary's option, may be added to any Secured Obligation and shall be secured hereby.

### 4. <u>RIGHTS AND DUTIES OF THE PARTIES</u>

4.1 <u>Representations and Warranties</u>. Trustor represents and warrants that Trustor lawfully possesses and holds fee simple title to all of the Property, unless Trustor's present interest in the Property is described in Exhibit A as a leasehold interest, in which case Trustor lawfully possesses and holds a leasehold interest in the Property as stated in Exhibit A.

4.2 <u>Taxes. Assessments, Liens and Encumbrances</u>. Trustor shall pay prior to delinquency any and all taxes, levies, charges and assessments, including assessments on appurtenant water stock, imposed on the Property or Trustor by any public or quasi-public authority or utility company which are (or if not paid, may become) a lien on all or part of the Property or any interest in it, or which may cause any decrease in the value of the Property or any part of it. Trustor shall immediately discharge any lien on the Property which Beneficiary has not consented to in writing, and shall also pay when due each obligation secured by or reducible to a lien, charge or encumbrance which now or hereafter encumbers or appears to encumber all or part of the Property, whether the lien, charge or encumbrance is or would be senior or subordinate to this Deed of Trust. Promptly upon request by Beneficiary, Trustor shall furnish to Beneficiary satisfactory evidence of the payment of all of the foregoing. Beneficiary is hereby authorized to request and receive from the responsible governmental and non-governmental personnel written statements with respect to the accrual and payment of any of the foregoing.

4.3 <u>Performance of Secured Obligations</u>. Trustor shall pay and perform each Secured Obligation when due.

4.4 <u>Damages and Insurance and Condemnation Proceeds</u>.

(a) Subject to Section 2.3, Trustor hereby absolutely and irrevocably assigns to Beneficiary, and authorizes the payor to pay to Beneficiary, the following claims, causes of action, awards, payments and rights to payment (collectively, the "Claims"):

(i) all awards of damages and all other compensation payable directly or indirectly because of a condemnation, proposed condemnation or taking for public or private use which affects all or part of the Property or any interest in it;

1593054.03.01

(ii) all other awards, claims and causes of action, arising out of any breach of warranty or misrepresentation affecting all or any part of the Property, or for damage or injury to, or defect in, or decrease in value of all or part of the Property or any interest in it;

(iii) all proceeds of any insurance policies payable because of loss sustained to all or part of the Property; and

(iv) all interest which may accrue on any of the foregoing.

(b) Trustor shall immediately notify Beneficiary in writing if:

(i) any material damage occurs or any injury or loss is sustained to all or part of the Property, or any action or proceeding relating to any such damage, injury or loss is commenced; or

(ii) any offer is made, or any action or proceeding is commenced, which relates to any actual or proposed condemnation or taking of all or part of the Property.

If Beneficiary chooses to do so, it may in its own name appear in or prosecute any action or proceeding to enforce any cause of action based on breach of warranty or misrepresentation, or for damage or injury to, defect in, or decrease in value of all or part of the Property. Beneficiary, if it so chooses, may participate in any action or proceeding relating to condemnation or taking of all or part of the Property, and may join Trustor in adjusting any loss covered by insurance.

Subject to Section 2.3, all proceeds of the Claims assigned to Beneficiary under (c)this Section shall be paid to Beneficiary. In each instance, subject to Section 2.3, Beneficiary shall apply those proceeds first toward reimbursement of all of Beneficiary's costs and expenses of recovering the proceeds, including attorneys' fees. Subject to Section 2.3, Trustor further authorizes Beneficiary, at Beneficiary's option and in Beneficiary's sole discretion, and regardless of whether there is any impairment of the Property, (i) to apply the balance of such proceeds, or any portion of them, to pay or prepay or cash collateralize some or all of the Secured Obligations in such order or proportion as Beneficiary may determine, or (ii) to hold the balance of such proceeds, or any portion of them, in a non-interest-bearing account to be used for the cost of reconstruction, repair or alteration of the Property, or (iii) to release the balance of such proceeds, or any portion of them, to Trustor. If any proceeds are released to Trustor, neither Beneficiary nor Trustee shall be obligated to see to, approve or supervise the proper application of such proceeds. Subject to Section 2.3, if the proceeds are held by Beneficiary to be used to reimburse Trustor for the costs of restoration and repair of the Property, the Property shall be restored to the equivalent of its original condition, or such other condition as Beneficiary may approve in writing. Beneficiary may, at Beneficiary's option, condition disbursement of the proceeds on Beneficiary's approval of such plans and specifications prepared by an architect satisfactory to Beneficiary, contractor's cost estimates, architect's certificates, waivers of liens, sworn statements of mechanics and materialmen, and such other evidence of costs, percentage of completion of construction, application of payments, and satisfaction of liens as Beneficiary may reasonably require.

4.5 Insurance. Trustor shall provide and maintain in force at all times all risk property damage insurance on the Property and such other types of insurance on the Property as may be required by Beneficiary and as may be required pursuant to the terms of the Reimbursement Agreement, the Indenture and any other documents executed by Trustor in connection with the financing provided to Trustor pursuant to the Reimbursement Agreement and the Indenture. At Beneficiary's request, Trustor shall provide Beneficiary with a counterpart original of any policy, together with a certificate of insurance setting forth the coverage, the limits of liability, the carrier, the policy number and the expiration date.

1593054.03.01

- 6 -

Each such policy of insurance shall be in an amount, for a term, and in form and content satisfactory to Beneficiary, and shall be written only by companies approved by Beneficiary. In addition, each policy of hazard insurance shall include a Form 438BFU or equivalent loss payable endorsement in favor of Beneficiary.

4.6 Maintenance and Preservation of Property.

(a) Trustor shall keep the Property in good condition and repair.

(b) Trustor shall not commit or permit waste of the Property.

(c) Trustor shall not initiate or allow any change in any zoning or other land use classification which adversely affects the Property or any part of it, except with Beneficiary's express prior written consent in each instance.

(d) If all or part of the Property becomes damaged or destroyed, Trustor shall promptly and completely repair and/or restore the Property in a good and workmanlike manner in accordance with sound building practices, regardless of whether or not Beneficiary agrees to disburse insurance proceeds or other sums to pay costs of the work of repair or reconstruction under Section 4.4.

(e) Trustor shall not commit or allow any act upon or use of the Property which would violate any public or private covenant, condition, restriction or equitable servitude affecting the Property. Trustor shall not bring or keep any article on the Property or cause or allow any condition to exist on it, if that could invalidate or would be prohibited by any insurance coverage required to be maintained by Trustor on the Property or any part of it under this Deed of Trust.

(f) Trustor shall do all other acts which from the character or use of the Property may be reasonably necessary to maintain and preserve its value.

4.7 <u>Releases, Extensions, Modifications and Additional Security</u>. Without affecting the personal liability of any person, including Trustor, for the payment of the Secured Obligations or the lien of this Deed of Trust on the remainder of the Property for the unpaid amount of the Secured Obligations, Beneficiary and Trustee are respectively empowered as follows:

- (a) Beneficiary may from time to time and without notice:
  - (i) release any person liable for payment of any Secured Obligation;

(ii) extend the time for payment, or otherwise alter the terms of payment, of any Secured Obligation;

(iii) accept additional real or personal property of any kind as security for any Secured Obligation, whether evidenced by deeds of trust, mortgages, security agreements or any other instruments of security; or

(iv) alter, substitute or release any property securing the Secured Obligations.

(b) Trustee may perform any of the following acts when requested to do so by Beneficiary in writing:

(i) consent to the making of any plat or map of the Property or any part of it;

1593054.03.01

- 7 -

(ii) join in granting any easement or creating any restriction affecting the Property;

(iii) join in any subordination or other agreement affecting this Deed of Trust or the lien of it; or

(iv) reconvey the Property or any part of it without any warranty.

4.8 <u>Reconveyance</u>. When all of the Secured Obligations have been paid in full and no further commitment to extend credit continues, Trustee shall reconvey the Property, or so much of it as is then held under this Deed of Trust, without warranty to the person or persons legally entitled to it. In the reconveyance, the grantee may be described as "the person or persons legally entitled thereto," and the recitals of any matters or facts shall be conclusive proof of their truthfulness. Neither Beneficiary nor Trustee shall have any duty to determine the rights of persons claiming to be rightful grantees of any reconveyance.

4.9 <u>Compensation and Reimbursement of Costs and Expenses.</u>

(a) Trustor agrees to pay fees in the maximum amounts legally permitted, or reasonable fees as may be charged by Beneficiary and Trustee when the law provides no maximum limit, for any services that Beneficiary or Trustee may render in connection with this Deed of Trust, including Beneficiary's providing a statement of the Secured Obligations or Trustee's rendering of services in connection with a reconveyance. Trustor shall also pay or reimburse all of Beneficiary's and Trustee's costs and expenses which may be incurred in rendering any such services.

(b) Trustor further agrees to pay or reimburse Beneficiary for all costs, expenses and other advances which may be incurred or made by Beneficiary or Trustee to protect or preserve the Property or to enforce any terms of this Deed of Trust, including the exercise of any rights or remedies afforded to Beneficiary or Trustee or both of them under Section 5.3, whether any lawsuit is filed or not, or in defending any action or proceeding arising under or relating to this Deed of Trust, including attorneys' fees and other legal costs, costs of any sale of the Property and any cost of evidence of title.

(c) Trustor shall pay all obligations arising under this Section immediately upon demand by Trustee or Beneficiary. Each such obligation shall be added to, and considered to be part of, the principal of the Secured Obligations, and shall bear interest from the date the obligation arises at the rate provided in any instrument or agreement evidencing the Secured Obligations. If more than one rate of interest is applicable to the Secured Obligations, the highest rate shall be used for purposes hereof. If the instrument or agreement evidencing the Secured Obligations does not state a rate of interest, interest shall accrue at the rate of [ten percent (10%)] per annum.

4.10 Exculpation and Indemnification.

(a) Beneficiary shall not be directly or indirectly liable to Trustor or any other person as a consequence of any of the following:

(i) Beneficiary's exercise of or failure to exercise any rights, remedies or powers granted to it in this Deed of Trust;

(ii) Beneficiary's failure or refusal to perform or discharge any obligation or liability of Trustor under any agreement related to the Property or under this Deed of Trust;

1593054.03.01

(iii) Beneficiary's failure to produce Rents, if any, from the Property or to perform any of the obligations of the lessor or licensor under any lease or license covering the Property;

(iv) any waste committed by lessees of the Property or any other parties, or any dangerous or defective condition of the Property; or

(v) any loss sustained by Trustor or any third party resulting from any act or omission of Beneficiary in operating or managing the Property upon exercise of the rights or remedies afforded Beneficiary under Section 5.3, unless the loss is caused by the willful misconduct and bad faith of Beneficiary.

Trustor hereby expressly waives and releases all liability of the types described above, and agrees that no such liability shall be asserted against or imposed upon Beneficiary.

(b) Trustor agrees to indemnify Trustee and Beneficiary against and hold them harmless from all losses, damages, liabilities, claims, causes of action, judgments, court costs, attorneys' fees and other legal expenses, cost of evidence of title, cost of evidence of value, and other costs and expenses which either may suffer or incur in performing any act required or permitted by this Deed of Trust or by law or because of any failure of Trustor to perform any of its obligations. This agreement by Trustor to indemnify Trustee and Beneficiary shall survive the release and cancellation of any or all of the Secured Obligations and the full or partial release and/or reconveyance of this Deed of Trust.

4.11 Defense and Notice of Claims and Actions. At Trustor's sole expense, Trustor shall protect, preserve and defend the Property and title to and right of possession of the Property, and the security of this Deed of Trust and the rights and powers of Beneficiary and Trustee created under it, against all adverse claims. Trustor shall give Beneficiary and Trustee prompt notice in writing of any claim asserted or lawsuits filed against the Property and as required pursuant to the Reimbursement Agreement.

4.12 <u>Substitution of Trustee</u>. From time to time, Beneficiary may substitute a successor to any Trustee named in or acting under this Deed of Trust in any manner now or later to be provided at law, or by a written instrument executed and acknowledged by Beneficiary and recorded in the office of the recorder of the county where the Property is situated. Any such instrument shall be conclusive proof of the proper substitution of the successor Trustee, who shall automatically upon recordation of the instrument succeed to all estate, title, rights, powers and duties of the predecessor Trustee, without conveyance from it.

4.13 Impound Account. At the request of Beneficiary at any time after an Event of Default and during the continuance thereof, Trustor shall, until all Secured Obligations have been paid in full, pay to Beneficiary monthly, annually or as otherwise directed by Beneficiary an amount estimated by Beneficiary to be equal to: (a) all taxes, assessments, levies and charges imposed by any public or quasipublic authority or utility company which are or may become a lien upon the Property and will become due for the tax year during which such payment is so directed; and (b) premiums for fire, other hazard and mortgage insurance next due. If Beneficiary determines that amounts paid by Trustor are insufficient for the payment in full of such taxes, assessments, levies and/or insurance premiums, Beneficiary shall notify Trustor of the increased amount required for the payment thereof when due, and Trustor shall pay to Beneficiary such additional amount within thirty (30) days after notice from Beneficiary. All amounts so paid shall not bear interest, except to the extent and in the amount required by law. So long as there is no Event of Default, Beneficiary shall apply said amounts to the payment of, or at Beneficiary's sole option release said funds to Trustor for application to and payment of, such taxes, assessments, levies, charges and insurance premiums. If an Event of Default exists, Beneficiary at its sole option may apply all or any

1593054.03.01

- 9 -

part of said amounts to any Secured Obligation and/or to cure such Event of Default, in which event Trustor shall be required to restore all amounts so applied, as well as to cure any Event of Default not cured by such application. Trustor hereby grants and transfers to Beneficiary a security interest in all amounts so paid and held in Beneficiary's possession, and all proceeds thereof, to secure the payment and performance of each Secured Obligation. Upon assignment of this Deed of Trust, Beneficiary shall have the right to assign all amounts collected and in its possession to its assignee, whereupon Beneficiary and Trustee shall be released from all liability with respect thereto. The existence of said impounds shall not limit Beneficiary's rights under any other provision of this Deed of Trust or any other agreement, statute or rule of law. Within ninety-five (95) days following full repayment of all Secured Obligations (other than as a consequence of a foreclosure or conveyance in lieu of foreclosure of the liens and security interests securing any Secured Obligation), or at such earlier time as Beneficiary in its discretion may elect, the balance of all amounts collected and in Beneficiary's possession shall be paid to Trustor, and no other party shall have any right of claim thereto.

Acceptance of Trust; Powers and Duties of Trustee. Trustee accepts this trust when this 4.14 Deed of Trust is executed. From time to time, upon written request of Beneficiary and, to the extent required by applicable law presentation of this Deed of Trust for endorsement, and without affecting the personal liability of any person for payment of any indebtedness or performance of any of the Secured Obligations, Beneficiary, or Trustee at Beneficiary's direction, may, without obligation to do so or liability therefor and without notice: (a) reconvey all or any part of the Property from the lien of this Deed of Trust; (b) consent to the making of any map or plat of the Property; and (c) join in any grant of easement or declaration of covenants and restrictions with respect to the Property, or any extension agreement or any agreement subordinating the lien or charge of this Deed of Trust. Trustee or Beneficiary may from time to time apply to any court of competent jurisdiction for aid and direction in the execution of the trusts and the enforcement of its rights and remedies available under this Deed of Trust, and may obtain orders or decrees directing, confirming or approving acts in the execution of said trusts and the enforcement of said rights and remedies. Trustee has no obligation to notify any party of any pending sale or any action or proceeding (including, but not limited to, actions in which Trustor, Beneficiary or Trustee shall be a party) unless held or commenced and maintained by Trustee under this Deed of Trust. Trustee shall not be obligated to perform any act required of it under this Deed of Trust unless the performance of the act is requested in writing and Trustee is reasonably indemnified against all losses, costs, liabilities and expenses in connection therewith.

4.15 <u>Subrogation</u>. Beneficiary shall be subrogated to the lien of all encumbrances, whether or not released of record, paid in whole or in part by Beneficiary pursuant to this Deed of Trust or by the proceeds of any Secured Obligation.

### 5. ACCELERATING TRANSFERS, DEFAULT AND REMEDIES.

#### 5.1 Accelerating Transfers

(a) "Accelerating Transfer" means, other than in the ordinary course of Borrower's business, any sale, contract to sell, conveyance, encumbrance, lease, or other transfer, whether voluntary, involuntary, by operation of law or otherwise, of all or any significant part of the Property or any interest in it, including any transfer or exercise of any right of Trustor or that of its Member Entities to drill for or to extract any water (other than for Trustor's own use), oil, gas or other hydrocarbon substances or any mineral of any kind on or under the surface of the Property.

(b) Trustor agrees that Trustor shall not make any Accelerating Transfer, unless the transfer is preceded by Beneficiary's express prior written consent to the particular transaction and transferee. Beneficiary may withhold such consent in its sole discretion. If any Accelerating Transfer occurs without Beneficiary's prior written consent, Beneficiary and Trustee may invoke any rights and remedies provided by Section 5.3 of this Deed of Trust.

1593054.03.01

- 10 -

5.2 <u>Events of Default</u>. The occurrence of any one or more of the following events, at the option of Beneficiary, shall constitute an event of default ("Event of Default") under this Deed of Trust:

(a) Any "Event of Default" occurs under and as defined in the Reimbursement Agreement, any "Event of Default" occurs under and as defined in any Swap Agreement or any "event of default" occurs under and as defined in any other instrument or agreement evidencing any of the Secured Obligations and such event of default continues beyond any applicable cure period;

(b) Except as permitted pursuant to the terms of the Reimbursement Agreement or Section 5.1 of this Deed of Trust, Trustor or any successor in interest to Trustor in the property sells, conveys, alienates, assigns or transfers said property, or any part thereof, or any interest therein, or drills or extracts or enters into any lease for the drilling or extraction of oil, gas, or other hydrocarbon substances or any mineral of any kind or character therefrom or from any part thereof, or becomes divested of his title or any interest therein in any manner or way, whether voluntary or involuntary; or

(c) Anyone other than Trustor or any owner or new owner, assignee or transferor of any right to minerals conveyed prior to the date of this Deed of Trust establishes and exercises any right to develop, bore for or mine for any water, gas, oil, or mineral on or under the surface of the property;

(d) Trustor fails to make any payment when due (after giving effect to any applicable grace period) or perform any agreement or obligation under this Deed of Trust;

(e) Any representation or warranty made in connection with this Deed of Trust or the Secured Obligations proves to have been false or misleading in any material respect when made; or

(f) Any default occurs under any other deed of trust on all or any part of the Property, or under any obligation secured by such deed of trust, whether such deed of trust is prior to or subordinate to this Deed of Trust.

5.3 <u>Remedies</u>. At any time after the occurrence of an Event of Default, Beneficiary and Trustee shall be entitled to invoke any and all of the rights and remedies described below, as well as any other rights and remedies authorized by law. All rights, powers and remedies of Beneficiary and Trustee hereunder are cumulative and are in addition to all rights, powers and remedies provided by law or in any other agreements between Trustor and Beneficiary. No delay, failure or discontinuance of Beneficiary in exercising any right, power or remedy hereunder shall affect or operate as a waiver of such right, power or remedy; nor shall any single or partial exercise of any such right, power or remedy needed, waive or otherwise affect any other or further exercise thereof or the exercise of any other right, power or remedy.

(a) Beneficiary may declare any or all of the Secured Obligations to be due and payable immediately, irrespective of the maturity date specified in any note or written agreement evidencing the same, immediately due and payable without notice or demand, and no waiver of this right shall be effective unless in writing and signed by Beneficiary; [provided, however, in the event (i) the Letter of Credit is outstanding, in lieu of causing a mandatory purchase of the Bonds, Beneficiary may demand that Trustor deposit with Beneficiary in a non-interest bearing account cash in an amount equal to the then stated amount of the Letter of Credit and/or (ii) a Swap Agreement is in effect, in lieu of designating an "Early Termination Date" (as such term is defined in a Swap Agreement), Beneficiary may demand that Trustor deposit with Beneficiary in a non-interest bearing account cash in an amount equal to the amount, if any, payable to

1593054.03.01

- 11 -

Beneficiary under the terms of such Swap Agreement assuming an Early Termination Date had been so designated.]

(b) Beneficiary may apply to any court of competent jurisdiction for, and obtain appointment of, a receiver for the Property.

(c) Beneficiary may apply to a court of competent jurisdiction for and obtain appointment of a receiver of the Property as a matter of strict right and without regard to: (i) the adequacy of the security for the repayment of the Secured Obligations; (ii) the existence of a declaration that the Secured Obligations are immediately due and payable; or (iii) the filing of a notice of default; and Trustor consents to such appointment.

Beneficiary, in person, by agent or by court-appointed receiver, may enter, take (d) possession of, manage and operate all or any part of the Property, and in its own name or in the name of Trustor sue for or otherwise collect any and all Rents, including those that are past due, and may also do any and all other things in connection with those actions that Beneficiary may in its sole discretion consider necessary and appropriate to protect the security of this Deed of Trust. Such other things may include: entering into, enforcing, modifying, or canceling leases on such terms and conditions as Beneficiary may consider proper; obtaining and evicting tenants; fixing or modifying Rents; completing any unfinished construction; contracting for and making repairs and alterations; performing such acts of cultivation or irrigation as necessary to conserve the value of the Property. Trustor hereby irrevocably constitutes and appoints Beneficiary as its attorney-in-fact to perform such acts and execute such documents as Beneficiary in its sole discretion may consider to be appropriate in connection with taking these measures, including endorsement of Trustor's name on any instruments. Trustor agrees to deliver to Beneficiary all books and records pertaining to the Property, including computer-readable memory and any computer hardware or software necessary to access or process such memory, as may reasonably be requested by Beneficiary in order to enable Beneficiary to exercise its rights under this Section.

(e) Beneficiary may take and possess all documents, books, records, papers and accounts of Trustor or the then owner of the Property; to make or modify Leases of, and other agreements with respect to, the Property upon such terms and conditions as Beneficiary deems proper; and to make repairs, alterations and improvements to the Property deemed necessary, in Trustee's or Beneficiary's judgment, to protect or enhance the security hereof.

(f) Either Beneficiary or Trustee may cure any breach or default of Trustor, and if it chooses to do so in connection with any such cure, Beneficiary or Trustee may also enter the Property and/or do any and all other things which it may in its sole discretion consider necessary and appropriate to protect the security of this Deed of Trust. Such other things may include: appearing in and/or defending any action or proceeding which purports to affect the security of, or the rights or powers of Beneficiary or Trustee under, this Deed of Trust; paying, purchasing, contesting or compromising any encumbrance, charge, lien or claim of lien which in Beneficiary's or Trustee's sole judgment is or may be senior in priority to this Deed of Trust, such judgment of Beneficiary or Trustee to be conclusive as among the parties to this Deed of Trust; obtaining insurance and/or paying any premiums or charges for insurance required to be carried under this Deed of Trust; otherwise caring for and protecting any and all of the Property; and/or employing counsel, accountants, contractors and other appropriate persons to assist Beneficiary or Trustee. Beneficiary and Trustee may take any of the actions permitted hereunder either with or without giving notice to any person.

(g) Beneficiary may bring an action in any court of competent jurisdiction to foreclose this instrument or to obtain specific enforcement of any of the covenants or agreements

1593054.03.01

of this Deed of Trust, and Trustor agrees that such covenants shall be specifically enforceable by injunction or any other appropriate equitable remedy. For the purposes of any suit brought under this subsection, Trustor waives the defenses of laches and any applicable statute of limitations.

Beneficiary may cause the Property to be sold by Trustee as permitted by (h) applicable law. Before any such trustee's sale, Beneficiary or Trustee shall give such notice of default and election to sell as may then be required by law. When all time periods then legally mandated have expired, and after such notice of sale as may then be legally required has been given, Trustee shall sell the Property, either as a whole or in separate parcels, and in such order as Trustee may determine, at a public auction to be held at the time and place specified in the notice of sale. Neither Trustee nor Beneficiary shall have any obligation to make demand on Trustor before any trustee's sale. From time to time in accordance with then applicable law, Trustee may, and in any event at Beneficiary's request shall, postpone any trustee's sale by public announcement at the time and place noticed for that sale. At any trustee's sale, Trustee shall sell to the highest bidder at public auction for cash in lawful money of the United States. Any person, including Trustor, Trustee or Beneficiary, may purchase at the trustee's sale. Trustee shall execute and deliver to the purchaser(s) a deed or deeds conveying the property being sold without any covenant or warranty whatsoever, express or implied. The recitals in any such deed of any matters or facts, including any facts bearing upon the regularity or validity of any trustee's sale, shall be conclusive proof of their truthfulness. Any such deed shall be conclusive against all persons as to the facts recited in it.

(i) Upon sale of the Property at any judicial or non-judicial foreclosure, Beneficiary may credit bid (as determined by Beneficiary in its sole discretion) all or any portion of the Secured Obligations. In determining such credit bid, Beneficiary may, but is not obligated to, take into account all or any of the following: (i) appraisals of the Property as such appraisals may be discounted or adjusted by Beneficiary in its sole underwriting discretion; (ii) expenses and costs incurred by Beneficiary with respect to the Property prior to foreclosure; (iii) expenses and costs which Beneficiary anticipates will be incurred with respect to the Property after foreclosure, but prior to resale, including without limitation, costs of structural reports and other due diligence, costs to carry the Property prior to resale, costs of resale (e.g., commissions, attorneys' fees, and taxes), Hazardous Materials (as defined in the Reimbursement Agreement) clean-up and monitoring, deferred maintenance, repair, refurbishment and retrofit, and costs of defending or settling litigation affecting the Property; (iv) declining trends in real property values generally and with respect to properties similar to the Property; (v) anticipated discounts upon resale of the Property as a distressed or foreclosed property; (vi) the existence of additional collateral, if any, for the Secured Obligations; and (vii) such other factors or matters that Beneficiary deems appropriate. Trustor acknowledges and agrees that: (A) Beneficiary is not required to use any or all of the foregoing factors to determine the amount of its credit bid; (B) this Section does not impose upon Beneficiary any additional obligations that are not imposed by law at the time the credit bid is made; (C) the amount of Beneficiary's credit bid need not have any relation to any loan-to-value ratios specified in any agreement between Trustor and Beneficiary or previously discussed by Trustor and Beneficiary; and (D) Beneficiary's credit bid may be, at Beneficiary's sole discretion, higher or lower than any appraised value of the Property.

### 5.4 Application of Sale Proceeds and Rents.

(a) Beneficiary and Trustee shall apply the proceeds of any sale of the Property in the following manner: first, to pay the portion of the Secured Obligations attributable to the costs, fees and expenses of the sale, including costs of evidence of title in connection with the sale; and, second, to pay all other Secured Obligations in any order and proportions as Beneficiary in its sole discretion may choose. The remainder, if any, shall be remitted to the person or persons entitled thereto.

1593054.03.01

- 13 -

(b) Beneficiary shall apply any and all Rents collected by it, and any and all sums other than proceeds of any sale of the Property which Beneficiary may receive or collect under Section 5.3, in the following manner: first, to pay the portion of the Secured Obligations attributable to the costs and expenses of operation and collection that may be incurred by Trustee, Beneficiary or any receiver; and, second, to pay all other Secured Obligations in any order and proportions as Beneficiary in its sole discretion may choose. The remainder, if any, shall be remitted to the person or persons entitled thereto. Beneficiary shall have no liability for any funds that it does not actually receive.

5.5 Costs, Expenses and Attorneys' Fees. Trustor agrees to pay to Beneficiary immediately upon demand the full amount of all payments, advances, charges, costs and expenses, including court costs and reasonable attorneys' fees (to include outside counsel fees and all allocated costs of Beneficiary's in-house counsel), expended or incurred by Trustee or Beneficiary pursuant to this Section V, whether incurred at the trial or appellate level, in an arbitration proceeding or otherwise, and including any of the foregoing incurred in connection with any bankruptcy proceeding (including without limitation, any adversary proceeding, contested matter or motion brought by Beneficiary's ability to exercise any of its rights or remedies with respect thereto. All of the foregoing shall be paid by Trustor with interest from the date of demand until paid in full at the highest rate per annum payable under any Secured Obligation.

### 6. MISCELLANEOUS PROVISIONS

### 6.1 No Waiver or Cure.

(a) Each waiver by Beneficiary or Trustee must be in writing, and no waiver shall be construed as a continuing waiver. No waiver shall be implied from any delay or failure by Beneficiary or Trustee to take action on account of any default of Trustor. Consent by Beneficiary or Trustee to any act or omission by Trustor shall not be construed as a consent to any other or subsequent act or omission or to waive the requirement for Beneficiary's or Trustee's consent to be obtained in any future or other instance.

(b) If any of the events described below occurs, that event alone shall not cure or waive any breach, Event of Default or notice of default under this Deed of Trust or invalidate any act performed pursuant to any such default or notice; or nullify the effect of any notice of default or sale (unless all Secured Obligations then due have been paid and performed); or impair the security of this Deed of Trust; or prejudice Beneficiary, Trustee or any receiver in the exercise of any right or remedy afforded any of them under this Deed of Trust; or be construed as an affirmation by Beneficiary of any tenancy, lease or option, or a subordination of the lien of this Deed of Trust:

(i) Beneficiary, its agent or a receiver takes possession of all or any part of the Property;

(ii) Beneficiary collects and applies Rents, either with or without taking possession of all or any part of the Property;

(iii) Beneficiary receives and applies to any Secured Obligation proceeds of any Property, including any proceeds of insurance policies, condemnation awards, or other claims, property or rights assigned to Beneficiary under this Deed of Trust;

(iv) Beneficiary makes a site visit, observes the Property and/or conducts tests thereon;

1593054.03.01

(v) Beneficiary receives any sums under this Deed of Trust or any proceeds of any collateral held for any of the Secured Obligations, and applies them to one or more Secured Obligations; or

(vi) Beneficiary, Trustee or any receiver performs any act which it is empowered or authorized to perform under this Deed of Trust or invokes any right or remedy provided under this Deed of Trust.

#### 6.2 Powers of Beneficiary and Trustee.

(a) Trustee shall have no obligation to perform any act which it is empowered to perform under this Deed of Trust unless it is requested to do so in writing and is reasonably indemnified against loss, cost, liability and expense.

(b) Beneficiary may take any of the actions permitted under Sections 5.3(b) and/or 5.3(c) regardless of the adequacy of the security for the Secured Obligations, or whether any or all of the Secured Obligations have been declared to be immediately due and payable, or whether notice of default and election to sell has been given under this Deed of Trust.

(c) From time to time, Beneficiary or Trustee may apply to any court of competent jurisdiction for aid and direction in executing the trust and enforcing the rights and remedies created under this Deed of Trust. Beneficiary or Trustee may from time to time obtain orders or decrees directing, confirming or approving acts in executing this trust and enforcing these rights and remedies.

6.3 <u>Merger</u>. No merger shall occur as a result of Beneficiary's acquiring any other estate in or any other lien on the Property unless Beneficiary consents to a merger in writing.

6.4 <u>Applicable Law</u>. This Deed of Trust shall be governed by California law.

6.5 <u>Successors in Interest</u>. The terms, covenants and conditions of this Deed of Trust shall be binding upon and inure to the benefit of the heirs, successors and assigns of the parties. However, this Section does not waive the provisions of Section 5.1. Beneficiary reserves the right to sell, assign, transfer, negotiate or grant participations in all or any part of, or any interest in, Beneficiary's rights and benefits under the Reimbursement Agreement, any and all other Secured Obligations and this Deed of Trust. In connection therewith, Beneficiary may disclose all documents and information which Beneficiary now has or hereafter acquires relating to the Property, all or any of the Secured Obligations and/or Trustor and, as applicable, any partners, joint venturers or members of Trustor, whether furnished by any Trustor or otherwise.

6.6 Interpretation. Whenever the context requires, all words used in the singular will be construed to have been used in the plural, and vice versa, and each gender will include any other gender. The captions of the sections of this Deed of Trust are for convenience only and do not define or limit any terms or provisions. The word "include(s)" means "include(s), without limitation," and the word "including" means "including, but not limited to." The word "obligations" is used in its broadest and most comprehensive sense, and includes all primary, secondary, direct, indirect, fixed and contingent obligations. It further includes all principal, interest, prepayment charges, late charges, loan fees and any other fees and charges accruing or assessed at any time, as well as all obligations to perform acts or satisfy conditions. No listing of specific instances, items or matters in any way limits the scope or generality of any language of this Deed of Trust. The Exhibits to this Deed of Trust are hereby incorporated in this Deed of Trust.

1593054.03.01

6.7 <u>In-House Counsel Fees</u>. Whenever Trustor is obligated to pay or reimburse Beneficiary or Trustee for any attorneys' fees, those fees shall include the allocated costs for services of in-house counsel.

6.8 <u>Waiver of Marshaling</u>. Trustor waives all rights, legal and equitable, it may now or hereafter have to require marshaling of assets or to direct the order in which any of the Property will be sold in the event of any sale under this Deed of Trust, including any rights provided by California Civil Code Sections 2899 and 3433, as such Sections may be amended from time to time. Each successor and assignee of Trustor, including any holder of a lien subordinate to this Deed of Trust, by acceptance of its interest or lien agrees that it shall be bound by the above waiver, as if it had given the waiver itself.

6.9 <u>Severability</u>. If any provision of this Deed of Trust should be held unenforceable or void, that provision shall be deemed severable from the remaining provisions and in no way affect the validity of this Deed of Trust except that if such provision relates to the payment of any monetary sum, then Beneficiary may, at its option, declare all Secured Obligations immediately due and payable.

6.10 <u>Statement of Obligation</u>. Upon demand by Beneficiary, Trustor shall pay Beneficiary a fee not to exceed \$60.00 or such other maximum amount as may be imposed by law for furnishing any Statement of Obligation as provided by Section 2943 of the California Civil Code.

6.11 <u>Power to File Notices and Cure Defaults</u>. Trustor hereby irrevocably appoints Beneficiary and its successors and assigns as Trustor's true attorney-in-fact to perform any of the following powers, which agency is coupled with an interest: (a) to execute and/or record any notices of completion, cessation of labor, or any other notices that Beneficiary deems appropriate to protect Beneficiary's interest; and (b) upon the occurrence of any event, act or omission which with the giving of notice or the passage of time, or both, would constitute an Event Default, to perform any obligation of Trustor hereunder; provided however, that Beneficiary, as such attorney-in-fact, shall only be accountable for such funds as are actually received by Beneficiary, and Beneficiary shall not be liable to Trustor or any other person or entity for any failure to act under this Section.

6.12 Arbitration.

(a) <u>Arbitration</u>. The parties hereto agree, upon demand by any party, to submit to binding arbitration all claims, disputes and controversies between or among them (and their respective employees, officers, directors, attorneys, and other agents), whether in tort, contract or otherwise arising out of or relating to in any way (i) the loan and related loan and security documents which are the subject of this Deed of Trust and its negotiation, execution, collateralization, administration, repayment, modification, extension, substitution, formation, inducement, enforcement, default or termination; or (ii) requests for additional credit.

(b) <u>Governing Rules</u>. Any arbitration proceeding will (i) proceed in a location in California selected by the American Arbitration Association ("AAA"); (ii) be governed by the Federal Arbitration Act (Title 9 of the United States Code), notwithstanding any conflicting choice of law provision in any of the documents between the parties; and (iii) be conducted by the AAA, or such other administrator as the parties shall mutually agree upon, in accordance with the AAA's commercial dispute resolution procedures, unless the claim or counterclaim is at least \$1,000,000.00 exclusive of claimed interest, arbitration fees and costs in which case the arbitration shall be conducted in accordance with the AAA's optional procedures for large, complex commercial disputes (the commercial dispute resolution procedures or the optional procedures for large, complex commercial disputes to be referred to, as applicable, as the "Rules"). If there is any inconsistency between the terms hereof and the Rules, the terms and procedures set forth herein shall control. Any party who fails or refuses to submit to arbitration following a demand by any other party shall bear all costs and expenses incurred by such other party in

1593054.03.01

- 16 -

compelling arbitration of any dispute. Nothing contained herein shall be deemed to be a waiver by any party that is a bank of the protections afforded to it under 12 U.S.C. §91 or any similar applicable state law.

(c) <u>No Waiver of Provisional Remedies, Self-Help and Foreclosure</u>. The arbitration requirement does not limit the right of any party to (i) foreclose against real or personal property collateral; (ii) exercise self-help remedies relating to collateral or proceeds of collateral such as setoff or repossession; or (iii) obtain provisional or ancillary remedies such as replevin, injunctive relief, attachment or the appointment of a receiver, before during or after the pendency of any arbitration proceeding. This exclusion does not constitute a waiver of the right or obligation of any party to submit any dispute to arbitration or reference hereunder, including those arising from the exercise of the actions detailed in sections (i), (ii) and (iii) of this paragraph.

(d) Arbitrator Qualifications and Powers. Any arbitration proceeding in which the amount in controversy is \$5,000,000.00 or less will be decided by a single arbitrator selected according to the Rules, and who shall not render an award of greater than \$5,000,000.00. Any dispute in which the amount in controversy exceeds \$5,000,000.00 shall be decided by majority vote of a panel of three arbitrators; provided however, that all three arbitrators must actively participate in all hearings and deliberations. The arbitrator will be a neutral attorney licensed in the State of California or a neutral retired judge of the state or federal judiciary of California, in either case with a minimum of ten years experience in the substantive law applicable to the subject matter of the dispute to be arbitrated. The arbitrator will determine whether or not an issue is arbitratable and will give effect to the statutes of limitation in determining any claim. In any arbitration proceeding the arbitrator will decide (by documents only or with a hearing at the arbitrator's discretion) any pre-hearing motions which are similar to motions to dismiss for failure to state a claim or motions for summary adjudication. The arbitrator shall resolve all disputes in accordance with the substantive law of California and may grant any remedy or relief that a court of such state could order or grant within the scope hereof and such ancillary relief as is necessary to make effective any award. The arbitrator shall also have the power to award recovery of all costs and fees, to impose sanctions and to take such other action as the arbitrator deems necessary to the same extent a judge could pursuant to the Federal Rules of Civil Procedure, the California Rules of Civil Procedure or other applicable law. Judgment upon the award rendered by the arbitrator may be entered in any court having jurisdiction. The institution and maintenance of an action for judicial relief or pursuit of a provisional or ancillary remedy shall not constitute a waiver of the right of any party, including the plaintiff, to submit the controversy or claim to arbitration if any other party contests such action for judicial relief.

(e) <u>Discovery</u>. In any arbitration proceeding discovery will be permitted in accordance with the Rules. All discovery shall be expressly limited to matters directly relevant to the dispute being arbitrated and must be completed no later than 20 days before the hearing date and within 180 days of the filing of the dispute with the AAA. Any requests for an extension of the discovery periods, or any discovery disputes, will be subject to final determination by the arbitrator upon a showing that the request for discovery is essential for the party's presentation and that no alternative means for obtaining information is available.

(f) <u>Class Proceedings and Consolidations</u>. The resolution of any dispute arising pursuant to the terms of this Deed of Trust shall be determined by a separate arbitration proceeding and such dispute shall not be consolidated with other disputes or included in any class proceeding.

(g) <u>Payment Of Arbitration Costs And Fees</u>. The arbitrator shall award all costs and expenses of the arbitration proceeding.

1593054.03.01

(h) Real Property Collateral; Judicial Reference. Notwithstanding anything herein to the contrary, no dispute shall be submitted to arbitration unless: (i) Beneficiary specifically elects in writing to proceed with the arbitration; or (ii) all parties to the arbitration waive any rights or benefits that might accrue to them by virtue of the single action rule statute of California, thereby agreeing that all Secured Obligations, and all mortgages, liens and security interests securing any of the Secured Obligations, shall remain fully valid and enforceable. If any such dispute is not submitted to arbitration, the dispute shall be referred to a referee in accordance with California Code of Civil Procedure Section 638 et seq., and this general reference agreement is intended to be specifically enforceable in accordance with said Section 638. A referee with the qualifications required herein for arbitrators shall be selected pursuant to the AAA's selection procedures. Judgment upon the decision rendered by a referee shall be entered in the court in which such proceeding was commenced in accordance with California Code of Civil Procedure Sections 644 and 645.

(i) <u>Miscellaneous</u>. To the maximum extent practicable, the AAA, the arbitrators and the parties shall take all action required to conclude any arbitration proceeding within 180 days of the filing of the dispute with the AAA. No arbitrator or other party to an arbitration proceeding may disclose the existence, content or results thereof, except for disclosures of information by a party required in the ordinary course of its business or by applicable law or regulation. If more than one agreement for arbitration by or between the parties potentially applies to a dispute, the arbitration provision most directly related to the documents between the parties or the subject matter of the dispute shall control. This arbitration provision shall survive termination, amendment or expiration of any of the documents or any relationship between the parties.

6.13 <u>Notices</u>. Trustor hereby requests that a copy of notice of default and notice of sale be mailed to it at the address set forth below. That address is also the mailing address of Trustor as debtor under the California Uniform Commercial Code. Beneficiary's address given below is the address for Beneficiary as secured party under the California Uniform Commercial Code.

\* \* \*

1593054.03.01

- 18 -

IN WITNESS WHEREOF, Trustor has executed this Deed of Trust as of the date first set

forth above.

TRUSTOR PLEASE NOTE: IN THE EVENT OF YOUR DEFAULT, CALIFORNIA PROCEDURE PERMITS THE TRUSTEE TO SELL THE PROPERTY AT A SALE HELD WITHOUT SUPERVISION BY ANY COURT AFTER EXPIRATION OF A PERIOD PRESCRIBED BY LAW (SEE SECTION 5.3(h) ABOVE). UNLESS YOU PROVIDE AN ADDRESS FOR THE GIVING OF NOTICE, YOU MAY NOT BE ENTITLED TO OTHER NOTICE OF THE COMMENCEMENT OF SALE PROCEEDINGS. BY EXECUTION OF THIS DEED OF TRUST, YOU CONSENT TO SUCH PROCEDURE. IF YOU HAVE ANY QUESTIONS CONCERNING IT, YOU SHOULD CONSULT YOUR LEGAL ADVISOR. BENEFICIARY URGES YOU TO GIVE PROMPT NOTICE OF ANY CHANGE IN YOUR ADDRESS SO THAT YOU MAY RECEIVE PROMPTLY ANY NOTICE GIVEN PURSUANT TO THIS DEED OF TRUST.

Addresses for Notices to Trustor:

Kern Water Bank Authority P.O. Box 80607 Bakersfield, CA 93380-0607 Attention: Ms. Cheryl Harding, Project Coordinator

and

Kern Water Bank Authority 33141 E. Lerdo Highway Bakersfield, CA 93380 Attention: Ms. Cheryl Harding, Project Coordinator

Address for Notices to Beneficiary:

Wells Fargo Bank, National Association 5401 California Avenue, Suite 200 Bakersfield, CA 93309 Attention: John C. Smith

Address for Notices to Trustee:

American Securities Corporation c/o Specialize Service 401 West 24th Street National City, CA 91950 Trustor:

KERN WATER BANK AUTHORIT By:

Name: William D. Phillimore Its: Chairman

and By: Name: Cheryl Harding

Its: Administrator and Secretary to the Board

1593054.03.01

- 19 -

State of California

County of Kern

On <u>NOVEMBER 21</u>, 2003, before me, <u>TERESA MOSAEY</u> <u>NOTARY PROBALL</u> personally appeared <u>Lilkham S. PHILLIPPEE</u>, personally known to me (or

proved to me on the basis of satisfactory evidence) to be the person(s) whose name(s) is/are subscribed to the within instrument and acknowledged to me that he/she/they executed the same in his/her/their authorized capacity(ics), and that by his/her/their signature(s) on the instrument the person(s), or the entity upon behalf of which the person(s) acted, executed the instrument.

WITNESS my hand and official seal.

Juna Mary Signature\_

} } }

TERESA MOSLEY Comm ion # 1242

1593054.03.01

State of California

County of Kern

On <u>November</u> 21, 2003, before me, <u>Tele 25A</u> <u>MOSALY</u>, <u>MOTARY</u> <u>Public</u> personally appeared <u>AREYL</u> <u>MARAYNE</u>, personally known to me (or proved to me on the basis of satisfactory evidence) to be the person(s) whose name(s) is/are-subscribed to the within instrument and acknowledged to me that he/she/they executed the same in his/her/their authorized capacity(ies), and that by his/her/their signature(s) on the instrument the person(s), or the entity upon behalf of which the person(s) acted, executed the instrument.

WITNESS my hand and official seal.

Terow Signature\_

} }

}



1593054.03.01



P. O. Box 9929, Bakersfield, CA 93389 (661) 395-3700

I HEREBY CERTIFY UNDER PENALTY OF PERJURY THAT THE NOTARY SEAL OF <u>TERESA MOSLEY</u>, AFFIXED TO THE WITHIN DOCUMENT, WHILE NOT BEING PHOTOGRAPHICALLY REPRODUCIBLE, CAN BE READ.

I FURTHER CERTIFY THAT THE SAID NOTARY COMMISSION EXPIRES ON <u>DECEMBER 14, 2003</u>. THE NOTARY BOND AND COMMISSION IS FILED IN <u>KERN</u> COUNTY, STATE OF <u>CALIFORNIA</u>.

PLACE OF EXECUTION: BAKERSFIELD, CALIFORNIA DATE: 1/-2/-03

**CHICAGO TITLE COMPANY** 

Sunch BY

ESCROW OFFICER

Exhibit A to DEED OF TRUST, ASSIGNMENT OF RENTS AND LEASES AND FIXTURE FILING executed as of November 1, 2003, by Kern Water Bank Authority, as "Trustor", to American Securities Company, as "Trustee", for the benefit of Wells Fargo Bank, National Association, as "Beneficiary."

Description of Property

1593054.03.01

**First American Title** 

Exhibit A to DEED OF TRUST, ASSIGNMENT OF RENTS AND LEASES AND FIXTURE FILING executed as of November 1, 2003, by Kern Water Bank Authority, as "Trustor", to American Securities Company, as "Trustee", for the benefit of Wells Fargo Bank, National Association, as "Beneficiary."

#### **Description of Property**

ALL THAT CERTAIN REAL PROPERTY SITUATE IN THE UNINCORPORATED AREA OF THE COUNTY OF KERN, STATE OF CALIFORNIA, DESCRIBED IN DEEDS TO THE STATE OF CALIFORNIA, RECORDED AUGUST 31, 1988, BOOK 6158, PAGE 1098 THROUGH 1119; RECORDED MARCH 22, 1990 IN BOOK 6360, PAGES 1923 THROUGH 1925; MARCH 7, 1990 IN BOOK 6354, PAGE 998 THROUGH 1000; AND MARCH 7, 1990 IN BOOK 6354, PAGES 989 THROUGH 991, ALL OF OFFICIAL RECORDS IN THE OFFICE OF THE COUNTY RECORDER OF SAID KERN COUNTY, BEING MORE OR LESS DESCRIBED HEREIN AS FOLLOWS, AS TO PARCELS 1 THROUGH 61 INCLUSIVE:

PARCEL 1: (KRGW-1 UNIT A UNIT A1)

SECTION 12, TOWNSHIP 30 SOUTH, RANGE 24 EAST, MOUNT DIABLO MERIDIAN, IN THE UNINCORPORATED AREA OF THE COUNTY OF KERN, STATE OF CALIFORNIA, ACCORDING TO THE OFFICIAL PLAT THEREOF.

EXCEPT ALL OIL, GAS AND OTHER HYDROCARBONS AND ALL OTHER MINERALS OF WHATEVER KIND OR CHARACTER (ALL HEREIN COLLECTIVELY CALLED "MINERALS") NOW KNOWN TO EXIST OR HEREAFTER DISCOVERED (IT BEING INTENDED THAT THE WORD "MINERALS" AS USED HEREIN SHALL BE DEFINED IN THE BROADEST SENSE OF THE WORD AND SHALL INCLUDE, BUT NOT BE LIMITED TO OIL, GAS, OTHER HYDROCARBONS AND ALL OTHER MINERAL SUBSTANCES AND PRODUCTS, BOTH METALLIC AND NON-METALLIC, SOLID, LIQUID, OR GASEOUS), WHICH ARE UPON, IN, UNDER OR MAY BE PRODUCED FROM SAID REAL PROPERTY ALL SALT WATER (WATER CONTAINING OVER 10,000 P.P.M. T.D.S.) WHICH IS IN, UNDER OR MAY BE PRODUCED FROM SAID REAL PROPERTY; TOGETHER WITH THE SPECIFIC RIGHTS ENUMERATED AND MADE A PART OF THEREIN, ALL AS RESERVED BY TENNECO WEST, INC., A DELAWARE CORPORATION, IN DEED RECORDED AUGUST 31, 1988 IN BOOK 6158 PAGE 1098, OF OFFICIAL RECORDS.

PARCEL 2: (KRWG-1 UNIT A UNIT A2)

SECTION 13, TOWNSHIP 30 SOUTH, RANGE 24 EAST, MOUNT DIABLO MERIDIAN, IN THE UNINCORPORATED AREA OF THE COUNTY OF KERN, STATE OF CALIFORNIA, ACCORDING TO THE OFFICIAL PLAT THEREOF.

EXCEPT THE SOUTHWEST QUARTER OF THE SOUTHWEST QUARTER OF SAID SECTION.

ALSO EXCEPT ALL OIL, GAS AND OTHER HYDROCARBONS AND ALL OTHER MINERALS OF WHATEVER KIND OR CHARACTER (ALL HEREIN COLLECTIVELY CALLED "MINERALS") NOW KNOWN TO EXIST OR HEREAFTER DISCOVERED (IT BEING INTENDED THAT THE WORD "MINERALS" AS USED HEREIN SHALL BE DEFINED IN THE BROADEST SENSE OF THE WORD AND SHALL INCLUDE, BUT NOT BE LIMITED TO OIL, GAS, OTHER HYDROCARBONS AND ALL OTHER MINERAL SUBSTANCES AND PRODUCTS, BOTH METALLIC AND NON-METALLIC, SOLID, LIQUID, OR GASEOUS), WHICH ARE UPON, IN, UNDER OR MAY BE PRODUCED FROM SAID REAL PROPERTY ALL SALT WATER (WATER CONTAINING OVER 10,000 P.P.M. T.D.S.) WHICH IS IN, UNDER OR MAY BE PRODUCED FROM SAID REAL PROPERTY; TOGETHER WITH THE SPECIFIC RIGHTS ENUMERATED AND MADE A PART OF THEREIN, ALL AS RESERVED BY TENNECO WEST, INC., A DELAWARE CORPORATION, IN DEED RECORDED AUGUST 31, 1988 IN BOOK 6158 PAGE 1098, OF OFFICIAL RECORDS.

# PARCEL 3: (KRGW-1 UNIT A UNIT A3)

THE NORTHEAST QUARTER; THE NORTHEAST QUARTER OF THE SOUTHEAST QUARTER; AND THE EAST HALF OF THE NORTHWEST QUARTER OF SECTION 24, TOWNSHIP 30 SOUTH, RANGE 24 EAST, MOUNT DIABLO MERIDIAN, IN THE UNINCORPORATED AREA OF THE COUNTY OF KERN, STATE OF CALIFORNIA, ACCORDING TO THE OFFICIAL PLAT THEREOF.

EXCEPTING THEREFROM THAT PORTION OF SAID SECTION 24 DESCRIBED IN DEED TO THE STATE OF CALIFORNIA, RECORDED JANUARY 23, 1933, IN BOOK 458, PAGE 481, OFFICIAL RECORDS OF SAID COUNTY, DESCRIBED AS FOLLOWS:

BEGINNING AT THE NORTHWEST CORNER OF THE SOUTHEAST QUARTER OF THE NORTHWEST QUARTER OF SAID SECTION 24, AND THENCE SOUTH 51° 52' EAST A DISTANCE OF 2130 FEET; MORE OR LESS, TO A POINT ON THE SOUTH LINE OF THE NORTH HALF OF SAID SECTION 24; THENCE WEST ALONG SAID SOUTH LINE OF A DISTANCE OF 1672.8 FEET TO THE SOUTHWEST CORNER OF SAID SOUTHEAST QUARTER OF THE NORTHWEST QUARTER OF SAID SECTION 24; AND THENCE NORTH ALONG THE WEST LINE OF SAID SOUTHEAST QUARTER OF THE NORTHWEST QUARTER OF SAID SECTION 24 TO THE POINT OF BEGINNING.

ALSO EXCEPT ALL OIL, GAS AND OTHER HYDROCARBONS AND ALL OTHER MINERALS OF WHATEVER KIND OR CHARACTER (ALL HEREIN COLLECTIVELY CALLED "MINERALS") NOW KNOWN TO EXIST OR HEREAFTER DISCOVERED (IT BEING INTENDED THAT THE WORD "MINERALS" AS USED HEREIN SHALL BE DEFINED IN THE BROADEST SENSE OF THE WORD AND SHALL INCLUDE, BUT NOT BE LIMITED TO OIL, GAS, OTHER HYDROCARBONS AND ALL OTHER MINERAL SUBSTANCES AND PRODUCTS, BOTH METALLIC AND NON-METALLIC, SOLID, LIQUID, OR GASEOUS), WHICH ARE UPON, IN, UNDER OR MAY BE PRODUCED FROM SAID REAL PROPERTY ALL SALT WATER (WATER CONTAINING OVER 10,000 P.P.M. T.D.S.) WHICH IS IN, UNDER OR MAY BE PRODUCED FROM SAID REAL PROPERTY; TOGETHER WITH THE SPECIFIC RIGHTS ENUMERATED AND MADE A PART OF THEREIN, ALL AS RESERVED BY TENNECO WEST, INC., A DELAWARE CORPORATION, IN DEED RECORDED AUGUST 31, 1988 IN BOOK 6158 PAGE 1098, OF OFFICIAL RECORDS.

PARCEL 4: (KRGW-A UNIT A UNIT A8)

SECTION 18, TOWNSHIP 30 SOUTH, RANGE 25 EAST, MOUNT DIABLO MERIDIAN, IN THE UNINCORPORATED AREA OF THE COUNTY OF KERN, STATE OF CALIFORNIA, ACCORDING TO THE OFFICIAL PLAT THEREOF, CONTAINING AND AREA OF 650 ACRES, MORE OR LESS.

EXCEPT ALL OIL, GAS AND OTHER HYDROCARBONS AND ALL OTHER MINERALS OF WHATEVER KIND OR CHARACTER (ALL HEREIN COLLECTIVELY CALLED "MINERALS") NOW KNOWN TO EXIST OR HEREAFTER DISCOVERED (IT BEING INTENDED THAT THE WORD "MINERALS" AS USED HEREIN SHALL BE DEFINED IN THE BROADEST SENSE OF THE WORD AND SHALL INCLUDE, BUT NOT BE LIMITED TO OIL, GAS, OTHER HYDROCARBONS AND ALL OTHER MINERAL SUBSTANCES AND PRODUCTS, BOTH METALLIC AND NON-METALLIC, SOLID, LIQUID, OR GASEOUS), WHICH ARE UPON, IN, UNDER OR MAY BE PRODUCED FROM SAID REAL PROPERTY ALL SALT WATER (WATER CONTAINING OVER 10,000 P.P.M. T.D.S.) WHICH IS IN, UNDER OR MAY BE PRODUCED FROM SAID REAL PROPERTY; TOGETHER WITH THE SPECIFIC RIGHTS ENUMERATED AND MADE A PART OF THEREIN, ALL AS RESERVED BY TENNECO WEST, INC., A DELAWARE CORPORATION, IN DEED RECORDED AUGUST 31, 1988 IN BOOK 6158 PAGE 1098, OF OFFICIAL RECORDS.

PARCEL 5: (KRGW 1 UNIT A UNIT A9 AND UNIT B UNIT B5)

SECTION 19, TOWNSHIP 30 SOUTH, RANGE 25 EAST, MOUNT DIABLO MERIDIAN, IN THE UNINCORPORATED AREA OF THE COUNTY OF KERN, STATE OF CALIFORNIA, ACCORDING TO THE OFFICIAL PLAT THEREOF. Page 3 Order No. 696028

#### DESCRIPTION

EXCEPT THAT PORTION CONVEYED TO THE KERN COUNTY WATER AGENCY, A POLITICAL SUBDIVISION OF THE STATE OF CALIFORNIA, FOR THE CROSS-VALLEY CANAL BY FINAL ORDER OF CONDEMNATION, SUPERIOR COURT, KERN COUNTY, CASE NUMBER 126302, A CERTIFIED COPY THEREOF WAS RECORDED DECEMBER 1, 1981 IN BOOK 5421 PAGE 1531 OF OFFICIAL RECORDS OF SAID COUNTY.

ALSO EXCEPT FROM THE EAST HALF OF THE SOUTHEAST QUARTER OF THE SOUTHWEST QUARTER OF THE SOUTHWEST QUARTER, THE SOUTHWEST QUARTER OF THE SOUTHEAST QUARTER OF THE SOUTHWEST QUARTER OF THE SOUTHWEST QUARTER, AND THE WEST HALF OF THE SOUTHEAST QUARTER OF THE SOUTHWEST QUARTER OF SAID SECTION, ALL OF THE OIL, GAS AND OTHER MINERALS OF WHATSOEVER KIND OR CHARACTER WHETHER NOW KNOWN TO EXIST OR HEREAFTER DISCOVERED (IT BEING INTENDED THAT THE WORD "MINERALS" AS USED IN THIS MINERAL GRANT DEED SHALL BE DEFINED IN THE BROADEST SENSE OF THE WORD AND SHALL INCLUDE, BUT NOT BE LIMITED TO ALL HYDROCARBONS AND ALL OTHER MINERALS SUBSTANCES AND PRODUCTS, BOTH METALLIC AND NON-METALLIC, SOLID, LIQUID, OR GASEOUS), WHICH ARE UPON, IN, UNDER OR MAY BE PRODUCED FROM THE SURFACE THEREOF DOWN TO A DEPTH OF 12,000 FEET BELOW THE SURFACE OF SAID LAND, INCLUDING ALL RIGHTS OF REVERTER; ALL SALT WATER WHICH IS IN, UNDER OR MAY BE PRODUCED FROM SAID LANDS, THE EXCLUSIVE RIGHT, BY WHATSOEVER METHODS NOW OR HEREAFTER KNOWN, AS GRANTEE DEEMS ADVISABLE, TO PROSPECT FOR, INVESTIGATE, EXPLORE FOR, DRILL FOR, PRODUCE, MINE, EXTRACT, REMOVE AND REDUCE TO GRANTEE'S EXCLUSIVE POSSESSION AND OWNERSHIP, ALL OIL, GAS, SALT WATER AND ALL OTHER MINERALS WHICH ARE UPON, IN, UNDER OR MAY PRODUCED FROM SAID LANDS, AS GRANTED TO TENNECO LT CORPORATION, A DELAWARE CORPORATION, BY DEED RECORDED DECEMBER 10, 1974 IN BOOK 4872 PAGE 170 OF OFFICIAL RECORDS.

ALSO EXCEPT ALL OIL, GAS AND OTHER HYDROCARBONS AND ALL OTHER MINERALS OF WHATEVER KIND OR CHARACTER (ALL HEREIN COLLECTIVELY CALLED "MINERALS") NOW KNOWN TO EXIST OR HEREAFTER DISCOVERED (IT BEING INTENDED THAT THE WORD "MINERALS" AS USED HEREIN SHALL BE DEFINED IN THE BROADEST SENSE OF THE WORD AND SHALL INCLUDE, BUT NOT BE LIMITED TO OIL, GAS, OTHER HYDROCARBONS AND ALL OTHER MINERAL SUBSTANCES AND PRODUCTS, BOTH METALLIC AND NON-METALLIC, SOLID, LIQUID, OR GASEOUS), WHICH ARE UPON, IN, UNDER OR MAY BE PRODUCED FROM SAID REAL PROPERTY ALL SALT WATER (WATER CONTAINING OVER 10,000 P.P.M. T.D.S.) WHICH IS IN, UNDER OR MAY BE PRODUCED FROM SAID REAL PROPERTY; TOGETHER WITH THE SPECIFIC RIGHTS ENUMERATED AND MADE A PART OF THEREIN, ALL AS RESERVED BY TENNECO WEST, INC., A DELAWARE CORPORATION, IN DEED RECORDED AUGUST 31, 1988 IN BOOK 6158 PAGE 1098, OF OFFICIAL RECORDS.

PARCEL 6: (KRGW-1 UNIT A UNIT A4)

THAT PORTION OF THE SOUTH HALF OF SECTION 6, TOWNSHIP 30 SOUTH, RANGE 25 EAST, MOUNT DIABLO MERIDIAN, IN THE UNINCORPORATED AREA OF THE COUNTY OF KERN, STATE OF CALIFORNIA, ACCORDING TO THE OFFICIAL PLAT THEREOF, LYING SOUTHWESTERLY OF THE SOUTHWESTERLY LINE OF THE STATE HIGHWAY AS GRANTED TO THE STATE OF CALIFORNIA, BY DEED RECORDED MARCH 24, 1967 IN BOOK 4037 PAGE 193 OF OFFICIAL RECORDS OF SAID KERN COUNTY, AND CONTAINING AN AREA OF 319 ACRES, MORE OR LESS.

EXCEPT ALL OIL, GAS AND OTHER HYDROCARBONS AND ALL OTHER MINERALS OF WHATEVER KIND OR CHARACTER (ALL HEREIN COLLECTIVELY CALLED "MINERALS") NOW KNOWN TO EXIST OR HEREAFTER DISCOVERED (IT BEING INTENDED THAT THE WORD "MINERALS" AS USED HEREIN SHALL BE DEFINED IN THE BROADEST SENSE OF THE WORD AND SHALL INCLUDE, BUT NOT BE LIMITED TO OIL, GAS, OTHER HYDROCARBONS AND ALL OTHER MINERAL SUBSTANCES AND PRODUCTS, BOTH METALLIC AND NON-METALLIC, SOLID, LIQUID, OR GASEOUS), WHICH Page 4 Order No. 696028

## DESCRIPTION

ARE UPON, IN, UNDER OR MAY BE PRODUCED FROM SAID REAL PROPERTY ALL SALT WATER (WATER CONTAINING OVER 10,000 P.P.M. T.D.S.) WHICH IS IN, UNDER OR MAY BE PRODUCED FROM SAID REAL PROPERTY; TOGETHER WITH THE SPECIFIC RIGHTS ENUMERATED AND MADE A PART OF THEREIN, ALL AS RESERVED BY TENNECO WEST, INC., A DELAWARE CORPORATION, IN DEED RECORDED AUGUST 31, 1988 IN BOOK 6158 PAGE 1098, OF OFFICIAL RECORDS.

PARCEL 7: (KRGW-1 UNIT A UNIT A4)

THAT PORTION OF THE SOUTHWEST QUARTER OF SECTION 5, TOWNSHIP 30 SOUTH, RANGE 25 EAST, MOUNT DIABLO MERIDIAN, IN THE UNINCORPORATED AREA OF THE COUNTY OF KERN, STATE OF CALIFORNIA, ACCORDING TO THE OFFICIAL PLAT THEREOF, LYING SOUTHWESTERLY OF THE SOUTHWESTERLY LINE OF THE STATE HIGHWAY AS GRANTED TO THE STATE OF CALIFORNIA, BY DEED RECORDED MARCH 24, 1967 IN BOOK 4037 PAGE 193, OF OFFICIAL RECORDS OF SAID KERN COUNTY.

EXCEPT ALL OIL, GAS AND OTHER HYDROCARBONS AND ALL OTHER MINERALS OF WHATEVER KIND OR CHARACTER (ALL HEREIN COLLECTIVELY CALLED "MINERALS") NOW KNOWN TO EXIST OR HEREAFTER DISCOVERED (IT BEING INTENDED THAT THE WORD "MINERALS" AS USED HEREIN SHALL BE DEFINED IN THE BROADEST SENSE OF THE WORD AND SHALL INCLUDE, BUT NOT BE LIMITED TO OIL, GAS, OTHER HYDROCARBONS AND ALL OTHER MINERAL SUBSTANCES AND PRODUCTS, BOTH METALLIC AND NON-METALLIC, SOLID, LIQUID, OR GASEOUS), WHICH ARE UPON, IN, UNDER OR MAY BE PRODUCED FROM SAID REAL PROPERTY ALL SALT WATER (WATER CONTAINING OVER 10,000 P.P.M. T.D.S.) WHICH IS IN, UNDER OR MAY BE PRODUCED FROM SAID REAL PROPERTY; TOGETHER WITH THE SPECIFIC RIGHTS ENUMERATED AND MADE A PART OF THEREIN, ALL AS RESERVED BY TENNECO WEST, INC., A DELAWARE CORPORATION, IN DEED RECORDED AUGUST 31, 1988 IN BOOK 6158 PAGE 1098, OF OFFICIAL RECORDS.

PARCEL 8: (KRGW-1 UNIT A UNIT A5)

SECTION 7, TOWNSHIP 30 SOUTH, RANGE 25 EAST, MOUNT DIABLO MERIDIAN, IN THE UNINCORPORATED AREA OF THE COUNTY OF KERN, STATE OF CALIFORNIA, ACCORDING TO THE OFFICIAL PLAT THEREOF.

EXCEPT ALL OIL, GAS AND OTHER HYDROCARBONS AND ALL OTHER MINERALS OF WHATEVER KIND OR CHARACTER (ALL HEREIN COLLECTIVELY CALLED "MINERALS") NOW KNOWN TO EXIST OR HEREAFTER DISCOVERED (IT BEING INTENDED THAT THE WORD "MINERALS" AS USED HEREIN SHALL BE DEFINED IN THE BROADEST SENSE OF THE WORD AND SHALL INCLUDE, BUT NOT BE LIMITED TO OIL, GAS, OTHER HYDROCARBONS AND ALL OTHER MINERAL SUBSTANCES AND PRODUCTS, BOTH METALLIC AND NON-METALLIC, SOLID, LIQUID, OR GASEOUS), WHICH ARE UPON, IN, UNDER OR MAY BE PRODUCED FROM SAID REAL PROPERTY ALL SALT WATER (WATER CONTAINING OVER 10,000 P.P.M. T.D.S.) WHICH IS IN, UNDER OR MAY BE PRODUCED FROM SAID REAL PROPERTY; TOGETHER WITH THE SPECIFIC RIGHTS ENUMERATED AND MADE A PART OF THEREIN, ALL AS RESERVED BY TENNECO WEST, INC., A DELAWARE CORPORATION, IN DEED RECORDED AUGUST 31, 1988 IN BOOK 6158 PAGE 1098, OF OFFICIAL RECORDS.

PARCEL 9: (KRGW-A UNIT A UNIT A6)

THAT PORTION OF SECTION 8, TOWNSHIP 30 SOUTH, RANGE 25 EAST, MOUNT DIABLO MERIDIAN, IN THE UNINCORPORATED AREA OF THE COUNTY OF KERN, STATE OF CALIFORNIA, ACCORDING TO THE OFFICIAL PLAT THEREOF, LYING SOUTHWESTERLY OF THE SOUTHWESTERLY LINE OF THE STATE HIGHWAY AS GRANTED TO THE STATE OF CALIFORNIA BY DEED RECORDED MARCH 24, 1967 IN BOOK 4037 PAGE 193, OF OFFICIAL RECORDS OF SAID KERN COUNTY. Page5Order No.696028

#### DESCRIPTION

EXCEPT THOSE PORTIONS CONVEYED TO THE KERN COUNTY WATER AGENCY, A POLITICAL SUBDIVISION OF THE STATE OF CALIFORNIA, FOR THE CROSS-VALLEY CANAL AND CROSS-VALLEY CANAL PUMPING PLAT NUMBER 1, BY FINAL ORDER OF CONDEMNATION, SUPERIOR COURT, KERN COUNTY, CASE NUMBER 126302, A CERTIFIED COPY THEREOF WAS RECORDED DECEMBER 1, 1981 IN BOOK 5421 PAGE 1531, OF OFFICIAL RECORDS.

ALSO EXCEPT ALL OIL, GAS AND OTHER HYDROCARBONS AND ALL OTHER MINERALS OF WHATEVER KIND OR CHARACTER (ALL HEREIN COLLECTIVELY CALLED "MINERALS") NOW KNOWN TO EXIST OR HEREAFTER DISCOVERED (IT BEING INTENDED THAT THE WORD "MINERALS" AS USED HEREIN SHALL BE DEFINED IN THE BROADEST SENSE OF THE WORD AND SHALL INCLUDE, BUT NOT BE LIMITED TO OIL, GAS, OTHER HYDROCARBONS AND ALL OTHER MINERAL SUBSTANCES AND PRODUCTS, BOTH METALLIC AND NON-METALLIC, SOLID, LIQUID, OR GASEOUS), WHICH ARE UPON, IN, UNDER OR MAY BE PRODUCED FROM SAID REAL PROPERTY ALL SALT WATER (WATER CONTAINING OVER 10,000 P.P.M. T.D.S.) WHICH IS IN, UNDER OR MAY BE PRODUCED FROM SAID REAL PROPERTY; TOGETHER WITH THE SPECIFIC RIGHTS ENUMERATED AND MADE A PART OF THEREIN, ALL AS RESERVED BY TENNECO WEST, INC., A DELAWARE CORPORATION, IN DEED RECORDED AUGUST 31, 1988 IN BOOK 6158 PAGE 1098, OF OFFICIAL RECORDS.

PARCEL 10: (KRGW-1 UNIT B UNIT B1)

THAT PORTION OF SECTION 9, TOWNSHIP 30 SOUTH, RANGE 25 EAST, MOUNT DIABLO MERIDIAN, IN THE UNINCORPORATED AREA OF THE COUNTY OF KERN, STATE OF CALIFORNIA, ACCORDING TO THE OFFICIAL PLAT THEREOF, LYING SOUTHWESTERLY OF THE SOUTHWESTERLY LINE OF THE STATE HIGHWAY AS GRANTED TO THE STATE OF CALIFORNIA BY DEED RECORDED MARCH 24, 1967 IN BOOK 4037 PAGE 193, OF OFFICIAL RECORDS OF SAID COUNTY.

EXCEPT THOSE PORTIONS CONVEYED TO THE KERN COUNTY WATER AGENCY, A POLITICAL SUBDIVISION OF THE STATE OF CALIFORNIA, FOR THE CROSS-VALLEY CANAL AND CROSS-VALLEY CANAL PUMPING PLAT NUMBER 1, BY FINAL ORDER OF CONDEMNATION, SUPERIOR COURT, KERN COUNTY, CASE NUMBER 126302, A CERTIFIED COPY THEREOF WAS RECORDED DECEMBER 1, 1981 IN BOOK 5421 PAGE 1531, OF OFFICIAL RECORDS.

ALSO EXCEPT ALL OIL, GAS AND OTHER HYDROCARBONS AND ALL OTHER MINERALS OF WHATEVER KIND OR CHARACTER (ALL HEREIN COLLECTIVELY CALLED "MINERALS") NOW KNOWN TO EXIST OR HEREAFTER DISCOVERED (IT BEING INTENDED THAT THE WORD "MINERALS" AS USED HEREIN SHALL BE DEFINED IN THE BROADEST SENSE OF THE WORD AND SHALL INCLUDE, BUT NOT BE LIMITED TO OIL, GAS, OTHER HYDROCARBONS AND ALL OTHER MINERAL SUBSTANCES AND PRODUCTS, BOTH METALLIC AND NON-METALLIC, SOLID, LIQUID, OR GASEOUS), WHICH ARE UPON, IN, UNDER OR MAY BE PRODUCED FROM SAID REAL PROPERTY ALL SALT WATER (WATER CONTAINING OVER 10,000 P.P.M. T.D.S.) WHICH IS IN, UNDER OR MAY BE PRODUCED FROM SAID REAL PROPERTY; TOGETHER WITH THE SPECIFIC RIGHTS ENUMERATED AND MADE A PART OF THEREIN, ALL AS RESERVED BY TENNECO WEST, INC., A DELAWARE CORPORATION, IN DEED RECORDED AUGUST 31, 1988 IN BOOK 6158 PAGE 1098, OF OFFICIAL RECORDS.

PARCEL 11: (KRGW-A UNIT A UNIT A7 AND UNIT B UNIT B4)

SECTION 17, TOWNSHIP 30 SOUTH, RANGE 25 EAST, MOUNT DIABLO MERIDIAN, IN THE UNINCORPORATED AREA OF THE COUNTY OF KERN, STATE OF CALIFORNIA, ACCORDING TO THE OFFICIAL PLAT THEREOF.

EXCEPT THAT PORTION CONVEYED TO THE KERN COUNTY WATER AGENCY, A POLITICAL SUBDIVISION OF THE STATE OF CALIFORNIA, FOR THE CROSS-VALLEY CANAL BY FINAL

Page 6 Order No. 696028

#### DESCRIPTION

ORDER OF CONDEMNATION, SUPERIOR COURT, KERN COUNTY, CASE NUMBER 126302, A CERTIFIED COPY THEREOF WAS RECORDED DECEMBER 1, 1981 IN BOOK 5421 PAGE 1531, OF OFFICIAL RECORDS.

ALSO EXCEPT ALL OIL, GAS AND OTHER HYDROCARBONS AND ALL OTHER MINERALS OF WHATEVER KIND OR CHARACTER (ALL HEREIN COLLECTIVELY CALLED "MINERALS") NOW KNOWN TO EXIST OR HEREAFTER DISCOVERED (IT BEING INTENDED THAT THE WORD "MINERALS" AS USED HEREIN SHALL BE DEFINED IN THE BROADEST SENSE OF THE WORD AND SHALL INCLUDE, BUT NOT BE LIMITED TO OIL, GAS, OTHER HYDROCARBONS AND ALL OTHER MINERAL SUBSTANCES AND PRODUCTS, BOTH METALLIC AND NON-METALLIC, SOLID, LIQUID, OR GASEOUS), WHICH ARE UPON, IN, UNDER OR MAY BE PRODUCED FROM SAID REAL PROPERTY ALL SALT WATER (WATER CONTAINING OVER 10,000 P.P.M. T.D.S.) WHICH IS IN, UNDER OR MAY BE PRODUCED FROM SAID REAL PROPERTY; TOGETHER WITH THE SPECIFIC RIGHTS ENUMERATED AND MADE A PART OF THEREIN, ALL AS RESERVED BY TENNECO WEST, INC., A DELAWARE CORPORATION, IN DEED RECORDED AUGUST 31, 1988 IN BOOK 6158 PAGE 1098, OF OFFICIAL RECORDS.

PARCEL 12: (KRGW-1 UNIT B UNIT B3)

THAT PORTION OF SECTION 16, TOWNSHIP 30 SOUTH, RANGE 25 EAST, MOUNT DIABLO MERIDIAN, IN THE UNINCORPORATED AREA OF THE COUNTY OF KERN, STATE OF CALIFORNIA, ACCORDING TO THE OFFICIAL PLAT THEREOF, LYING SOUTHWESTERLY OF THE SOUTHWESTERLY LINE OF THE STATE HIGHWAY AS GRANTED TO THE STATE OF CALIFORNIA BY DEED RECORDED MARCH 24, 1967 IN BOOK 4037 PAGE 193, OF OFFICIAL RECORDS.

EXCEPT THAT PORTION CONVEYED TO THE KERN COUNTY WATER AGENCY, A POLITICAL SUBDIVISION OF THE STATE OF CALIFORNIA, FOR THE CROSS-VALLEY CANAL BY FINAL ORDER OF CONDEMNATION, SUPERIOR COURT, KERN COUNTY, CASE NUMBER 126302, A CERTIFIED COPY THEREOF WAS RECORDED DECEMBER 1, 1981 IN BOOK 5421 PAGE 1531, OF OFFICIAL RECORDS.

ALSO EXCEPT ALL OIL, GAS AND OTHER HYDROCARBONS AND ALL OTHER MINERALS OF WHATEVER KIND OR CHARACTER (ALL HEREIN COLLECTIVELY CALLED "MINERALS") NOW KNOWN TO EXIST OR HEREAFTER DISCOVERED (IT BEING INTENDED THAT THE WORD "MINERALS" AS USED HEREIN SHALL BE DEFINED IN THE BROADEST SENSE OF THE WORD AND SHALL INCLUDE, BUT NOT BE LIMITED TO OIL, GAS, OTHER HYDROCARBONS AND ALL OTHER MINERAL SUBSTANCES AND PRODUCTS, BOTH METALLIC AND NON-METALLIC, SOLID, LIQUID, OR GASEOUS), WHICH ARE UPON, IN, UNDER OR MAY BE PRODUCED FROM SAID REAL PROPERTY ALL SALT WATER (WATER CONTAINING OVER 10,000 P.P.M. T.D.S.) WHICH IS IN, UNDER OR MAY BE PRODUCED FROM SAID REAL PROPERTY; TOGETHER WITH THE SPECIFIC RIGHTS ENUMERATED AND MADE A PART OF THEREIN, ALL AS RESERVED BY TENNECO WEST, INC., A DELAWARE CORPORATION, IN DEED RECORDED AUGUST 31, 1988 IN BOOK 6158 PAGE 1098, OF OFFICIAL RECORDS.

PARCEL 13: (KRGW-1 UNIT B UNIT B2)

THAT PORTION OF SECTION 15, TOWNSHIP 30 SOUTH, RANGE 25 EAST, MOUNT DIABLO MERIDIAN, IN THE UNINCORPORATED AREA OF THE COUNTY OF KERN, STATE OF CALIFORNIA, ACCORDING TO THE OFFICIAL PLAT THEREOF, LYING SOUTHWESTERLY OF THE SOUTHWESTERLY LINE OF THE STATE HIGHWAY AS GRANTED TO THE STATE OF CALIFORNIA BY DEED RECORDED MARCH 24, 1967 IN BOOK 4037 PAGE 193, OF OFFICIAL RECORDS, CONTAINING AN AREA OF 154 ACRES, MORE OR LESS.

EXCEPT ALL OIL, GAS AND OTHER HYDROCARBONS AND ALL OTHER MINERALS OF WHATEVER KIND OR CHARACTER (ALL HEREIN COLLECTIVELY CALLED "MINERALS") NOW KNOWN TO EXIST Page 7 Order No. 696028

# DESCRIPTION

OR HEREAFTER DISCOVERED (IT BEING INTENDED THAT THE WORD "MINERALS" AS USED HEREIN SHALL BE DEFINED IN THE BROADEST SENSE OF THE WORD AND SHALL INCLUDE, BUT NOT BE LIMITED TO OIL, GAS, OTHER HYDROCARBONS AND ALL OTHER MINERAL SUBSTANCES AND PRODUCTS, BOTH METALLIC AND NON-METALLIC, SOLID, LIQUID, OR GASEOUS), WHICH ARE UPON, IN, UNDER OR MAY BE PRODUCED FROM SAID REAL PROPERTY ALL SALT WATER (WATER CONTAINING OVER 10,000 P.P.M. T.D.S.) WHICH IS IN, UNDER OR MAY BE PRODUCED FROM SAID REAL PROPERTY; TOGETHER WITH THE SPECIFIC RIGHTS ENUMERATED AND MADE A PART OF THEREIN, ALL AS RESERVED BY TENNECO WEST, INC., A DELAWARE CORPORATION, IN DEED RECORDED AUGUST 31, 1988 IN BOOK 6158 PAGE 1098, OF OFFICIAL RECORDS.

PARCEL 14: (KRGW-1 UNIT B UNIT B6)

SECTION 20, TOWNSHIP 30 SOUTH, RANGE 25 EAST, MOUNT DIABLO MERIDIAN, IN THE UNINCORPORATED AREA OF THE COUNTY OF KERN, STATE OF CALIFORNIA, ACCORDING TO THE OFFICIAL PLAT THEREOF.

EXCEPT THAT PORTION CONVEYED TO THE KERN COUNTY WATER AGENCY, A POLITICAL SUBDIVISION OF THE STATE OF CALIFORNIA, FOR THE CROSS-VALLEY CANAL BY FINAL ORDER OF CONDEMNATION, SUPERIOR COURT, KERN COUNTY, CASE NUMBER 126302, A CERTIFIED COPY THEREOF WAS RECORDED DECEMBER 1, 1981 IN BOOK 5421 PAGE 1531, OF OFFICIAL RECORDS.

ALSO EXCEPT FROM THE SOUTHWEST QUARTER OF THE SOUTHEAST QUARTER OF THE SOUTHWEST QUARTER AND THE SOUTH HALF OF THE SOUTHWEST QUARTER OF THE SOUTHWEST QUARTER OF SAID SECTION, ALL OF THE OIL, GAS AND OTHER MINERALS OF WHATSOEVER KIND OR CHARACTER WHETHER NOW KNOWN TO EXIST OR HEREAFTER DISCOVERED (IT BEING INTENDED THAT THE WORD "MINERALS" AS USED IN THIS MINERAL GRANT DEED SHALL BE DEFINED IN THE BROADEST SENSE OF THE WORD AND SHALL INCLUDE, BUT NOT BE LIMITED TO ALL HYDROCARBONS AND ALL OTHER MINERALS SUBSTANCES AND PRODUCTS, BOTH METALLIC AND NON-METALLIC, SOLID, LIQUID, OR GASEOUS), WHICH ARE UPON, IN, UNDER OR MAY BE PRODUCED FROM THE SURFACE THEREOF DOWN TO A DEPTH OF 12,000 FEET BELOW THE SURFACE OF SAID LAND, INCLUDING ALL RIGHTS OF REVERTER; ALL SALT WATER WHICH IS IN, UNDER OR MAY BE PRODUCED FROM SAID LANDS, THE EXCLUSIVE RIGHT, BY WHATSOEVER METHODS NOW OR HEREAFTER KNOWN, AS GRANTEE DEEMS ADVISABLE, TO PROSPECT FOR, INVESTIGATE, EXPLORE FOR, DRILL FOR, PRODUCE, MINE, EXTRACT, REMOVE AND REDUCE TO GRANTEE'S EXCLUSIVE POSSESSION AND OWNERSHIP, ALL OIL, GAS, SALT WATER AND ALL OTHER MINERALS WHICH ARE UPON, IN, UNDER OR MAY PRODUCED FROM SAID LANDS, AS GRANTED TO TENNECO LT CORPORATION, A DELAWARE CORPORATION, BY DEED RECORDED DECEMBER 10, 1974 IN BOOK 4872 PAGE 170 OF OFFICIAL RECORDS.

ALSO EXCEPT ALL OIL, GAS AND OTHER HYDROCARBONS AND ALL OTHER MINERALS OF WHATEVER KIND OR CHARACTER (ALL HEREIN COLLECTIVELY CALLED "MINERALS") NOW KNOWN TO EXIST OR HEREAFTER DISCOVERED (IT BEING INTENDED THAT THE WORD "MINERALS" AS USED HEREIN SHALL BE DEFINED IN THE BROADEST SENSE OF THE WORD AND SHALL INCLUDE, BUT NOT BE LIMITED TO OIL, GAS, OTHER HYDROCARBONS AND ALL OTHER MINERAL SUBSTANCES AND PRODUCTS, BOTH METALLIC AND NON-METALLIC, SOLID, LIQUID, OR GASEOUS), WHICH ARE UPON, IN, UNDER OR MAY BE PRODUCED FROM SAID REAL PROPERTY ALL SALT WATER (WATER CONTAINING OVER 10,000 P.P.M. T.D.S.) WHICH IS IN, UNDER OR MAY BE PRODUCED FROM SAID REAL PROPERTY; TOGETHER WITH THE SPECIFIC RIGHTS ENUMERATED AND MADE A PART OF THEREIN, ALL AS RESERVED BY TENNECO WEST, INC., A DELAWARE CORPORATION, IN DEED RECORDED AUGUST 31, 1988 IN BOOK 6158 PAGE 1098, OF OFFICIAL RECORDS.

PARCEL 15: (KRGW-1 UNIT B UNIT B7)

Page8Order No.696028

#### DESCRIPTION

THE NORTH HALF OF SECTION 21, TOWNSHIP 30 SOUTH, RANGE 25 EAST, MOUNT DIABLO MERIDIAN, IN THE UNINCORPORATED AREA OF THE COUNTY OF KERN, STATE OF CALIFORNIA, ACCORDING TO THE OFFICIAL PLAT THEREOF, CONTAINING AN AREA OF 320 ACRES, MORE OR LESS.

EXCEPT ALL OIL, GAS AND OTHER HYDROCARBONS AND ALL OTHER MINERALS OF WHATEVER KIND OR CHARACTER (ALL HEREIN COLLECTIVELY CALLED "MINERALS") NOW KNOWN TO EXIST OR HEREAFTER DISCOVERED (IT BEING INTENDED THAT THE WORD "MINERALS" AS USED HEREIN SHALL BE DEFINED IN THE BROADEST SENSE OF THE WORD AND SHALL INCLUDE, BUT NOT BE LIMITED TO OIL, GAS, OTHER HYDROCARBONS AND ALL OTHER MINERAL SUBSTANCES AND PRODUCTS, BOTH METALLIC AND NON-METALLIC, SOLID, LIQUID, OR GASEOUS), WHICH ARE UPON, IN, UNDER OR MAY BE PRODUCED FROM SAID REAL PROPERTY ALL SALT WATER (WATER CONTAINING OVER 10,000 P.P.M. T.D.S.) WHICH IS IN, UNDER OR MAY BE PRODUCED FROM SAID REAL PROPERTY; TOGETHER WITH THE SPECIFIC RIGHTS ENUMERATED AND MADE A PART OF THEREIN, ALL AS RESERVED BY TENNECO WEST, INC., A DELAWARE CORPORATION, IN DEED RECORDED AUGUST 31, 1988 IN BOOK 6158 PAGE 1098, OF OFFICIAL RECORDS.

PARCEL 16: (KRGW-1 UNIT B UNIT B8)

THAT PORTION OF THE NORTHEAST QUARTER OF SECTION 22, TOWNSHIP 30 SOUTH, RANGE 25 EAST, MOUNT DIABLO MERIDIAN, IN THE UNINCORPORATED AREA OF THE COUNTY OF KERN, STATE OF CALIFORNIA, ACCORDING TO THE OFFICIAL PLAT THEREOF, LYING SOUTHWESTERLY OF THE SOUTHWESTERLY LINE OF THE STATE HIGHWAY AS GRANTED TO STATE OF CALIFORNIA BY DEED RECORDED MARCH 24, 1967 IN BOOK 4037 PAGE 193, OF OFFICIAL RECORDS.

EXCEPT ALL OIL, GAS AND OTHER HYDROCARBONS AND ALL OTHER MINERALS OF WHATEVER KIND OR CHARACTER (ALL HEREIN COLLECTIVELY CALLED "MINERALS") NOW KNOWN TO EXIST OR HEREAFTER DISCOVERED (IT BEING INTENDED THAT THE WORD "MINERALS" AS USED HEREIN SHALL BE DEFINED IN THE BROADEST SENSE OF THE WORD AND SHALL INCLUDE, BUT NOT BE LIMITED TO OIL, GAS, OTHER HYDROCARBONS AND ALL OTHER MINERAL SUBSTANCES AND PRODUCTS, BOTH METALLIC AND NON-METALLIC, SOLID, LIQUID, OR GASEOUS), WHICH ARE UPON, IN, UNDER OR MAY BE PRODUCED FROM SAID REAL PROPERTY ALL SALT WATER (WATER CONTAINING OVER 10,000 P.P.M. T.D.S.) WHICH IS IN, UNDER OR MAY BE PRODUCED FROM SAID REAL PROPERTY; TOGETHER WITH THE SPECIFIC RIGHTS ENUMERATED AND MADE A PART OF THEREIN, ALL AS RESERVED BY TENNECO WEST, INC., A DELAWARE CORPORATION, IN DEED RECORDED AUGUST 31, 1988 IN BOOK 6158 PAGE 1098, OF OFFICIAL RECORDS.

PARCEL 17: (KRGW-1 UNIT B UNIT B9 AND UNIT C UNIT C6)

THAT PORTION OF THE WEST HALF, AND THAT PORTION OF THE SOUTHEAST QUARTER OF SECTION 23, TOWNSHIP 30 SOUTH, RANGE 25 EAST, MOUNT DIABLO MERIDIAN, IN THE UNINCORPORATED AREA OF THE COUNTY OF KERN, STATE OF CALIFORNIA, ACCORDING TO THE OFFICIAL PLAT THEREOF, LYING SOUTHWESTERLY OF THE SOUTHWESTERLY LINE OF THE STATE HIGHWAY AS GRANTED TO STATE OF CALIFORNIA BY DEED RECORDED MARCH 24, 1967 IN BOOK 4037 PAGE 193, OF OFFICIAL RECORDS.

EXCEPT THAT PORTION CONVEYED TO WEST KERN WATER DISTRICT, BY DEED RECORDED AUGUST 22, 1988, BOOK 6155, PAGE 1405, OFFICIAL RECORDS.

ALSO EXCEPT ALL OIL, GAS AND OTHER HYDROCARBONS AND ALL OTHER MINERALS OF WHATEVER KIND OR CHARACTER (ALL HEREIN COLLECTIVELY CALLED "MINERALS") NOW KNOWN TO EXIST OR HEREAFTER DISCOVERED (IT BEING INTENDED THAT THE WORD "MINERALS" AS Page 9 Order No. 696028

#### DESCRIPTION

USED HEREIN SHALL BE DEFINED IN THE BROADEST SENSE OF THE WORD AND SHALL INCLUDE, BUT NOT BE LIMITED TO OIL, GAS, OTHER HYDROCARBONS AND ALL OTHER MINERAL SUBSTANCES AND PRODUCTS, BOTH METALLIC AND NON-METALLIC, SOLID, LIQUID, OR GASEOUS), WHICH ARE UPON, IN, UNDER OR MAY BE PRODUCED FROM SAID REAL PROPERTY ALL SALT WATER (WATER CONTAINING OVER 10,000 P.P.M. T.D.S.) WHICH IS IN, UNDER OR MAY BE PRODUCED FROM SAID REAL PROPERTY; TOGETHER WITH THE SPECIFIC RIGHTS ENUMERATED AND MADE A PART OF THEREIN, ALL AS RESERVED BY TENNECO WEST, INC., A DELAWARE CORPORATION, IN DEED RECORDED AUGUST 31, 1988 IN BOOK 6158 PAGE 1098, OF OFFICIAL RECORDS.

PARCEL 18: (KRGW-1 UNIT C UNIT C3)

THE NORTHEAST QUARTER OF SECTION 28, TOWNSHIP 30 SOUTH, RANGE 25 EAST, MOUNT DIABLO MERIDIAN, IN THE UNINCORPORATED AREA OF THE COUNTY OF KERN, STATE OF CALIFORNIA, ACCORDING TO THE OFFICIAL PLAT THEREOF, CONTAINING AN AREA OF 160 ACRES, MORE OR LESS.

EXCEPT FROM THE SOUTHWEST QUARTER OF THE NORTHEAST QUARTER OF THE NORTHEAST QUARTER; THE SOUTH HALF OF THE NORTHWEST QUARTER OF THE NORTHEAST QUARTER; ALL OF THE OIL, GAS AND OTHER MINERALS OF WHATSOEVER KIND OR CHARACTER WHETHER NOW KNOWN TO EXIST OR HEREAFTER DISCOVERED (IT BEING INTENDED THAT THE WORD "MINERALS" AS USED IN THIS MINERAL GRANT DEED SHALL BE DEFINED IN THE BROADEST SENSE OF THE WORD AND SHALL INCLUDE, BUT NOT BE LIMITED TO ALL HYDROCARBONS AND ALL OTHER MINERALS SUBSTANCES AND PRODUCTS, BOTH METALLIC AND NON-METALLIC, SOLID, LIQUID, OR GASEOUS), WHICH ARE UPON, IN, UNDER OR MAY BE PRODUCED FROM THE SURFACE THEREOF DOWN TO A DEPTH OF 12,000 FEET BELOW THE SURFACE OF SAID LAND, INCLUDING ALL RIGHTS OF REVERTER; ALL SALT WATER WHICH IS IN, UNDER OR MAY BE PRODUCED FROM SAID LANDS, THE EXCLUSIVE RIGHT, BY WHATSOEVER METHODS NOW OR HEREAFTER KNOWN, AS GRANTEE DEEMS ADVISABLE, TO PROSPECT FOR, INVESTIGATE, EXPLORE FOR, DRILL FOR, PRODUCE, MINE, EXTRACT, REMOVE AND REDUCE TO GRANTEE'S EXCLUSIVE POSSESSION AND OWNERSHIP, ALL OIL, GAS, SALT WATER AND ALL OTHER MINERALS WHICH ARE UPON, IN, UNDER OR MAY PRODUCED FROM SAID LANDS, AS GRANTED TO TENNECO LT CORPORATION, A DELAWARE CORPORATION, BY DEED RECORDED DECEMBER 10, 1974 IN BOOK 4872 PAGE 170 OF OFFICIAL RECORDS.

ALSO EXCEPT ALL OIL, GAS AND OTHER HYDROCARBONS AND ALL OTHER MINERALS OF WHATEVER KIND OR CHARACTER (ALL HEREIN COLLECTIVELY CALLED "MINERALS") NOW KNOWN TO EXIST OR HEREAFTER DISCOVERED (IT BEING INTENDED THAT THE WORD "MINERALS" AS USED HEREIN SHALL BE DEFINED IN THE BROADEST SENSE OF THE WORD AND SHALL INCLUDE, BUT NOT BE LIMITED TO OIL, GAS, OTHER HYDROCARBONS AND ALL OTHER MINERAL SUBSTANCES AND PRODUCTS, BOTH METALLIC AND NON-METALLIC, SOLID, LIQUID, OR GASEOUS), WHICH ARE UPON, IN, UNDER OR MAY BE PRODUCED FROM SAID REAL PROPERTY ALL SALT WATER (WATER CONTAINING OVER 10,000 P.P.M. T.D.S.) WHICH IS IN, UNDER OR MAY BE PRODUCED FROM SAID REAL PROPERTY; TOGETHER WITH THE SPECIFIC RIGHTS ENUMERATED AND MADE A PART OF THEREIN, ALL AS RESERVED BY TENNECO WEST, INC., A DELAWARE CORPORATION, IN DEED RECORDED AUGUST 31, 1988 IN BOOK 6158 PAGE 1098, OF OFFICIAL RECORDS.

PARCEL 19: (KRGW-1 UNIT C UNIT C2)

SECTION 27, TOWNSHIP 30 SOUTH, RANGE 25 EAST, MOUNT DIABLO MERIDIAN, IN THE UNINCORPORATED AREA OF THE COUNTY OF KERN, STATE OF CALIFORNIA, ACCORDING TO THE OFFICIAL PLAT THEREOF, CONTAINING AN AREA OF 638 ACRES, MORE OR LESS.

EXCEPT FROM THE SOUTHWEST QUARTER OF THE SOUTHWEST QUARTER OF THE NORTHEAST

Page 10 Order No. 696028

#### DESCRIPTION

QUARTER; THE NORTHWEST QUARTER OF THE SOUTHEAST QUARTER OF THE NORTHWEST QUARTER; THE SOUTH HALF OF THE SOUTHEAST QUARTER OF THE NORTHWEST QUARTER; THE SOUTHWEST QUARTER OF THE NORTHWEST QUARTER; THE WEST HALF OF THE NORTHEAST QUARTER OF THE SOUTHEAST QUARTER; THE NORTHWEST QUARTER OF THE SOUTHEAST QUARTER: THE SOUTH HALF OF THE SOUTHEAST QUARTER; AND THE SOUTHWEST QUARTER OF SAID SECTION; ALL OF THE OIL, GAS AND OTHER MINERALS OF WHATSOEVER KIND OR CHARACTER WHETHER NOW KNOWN TO EXIST OR HEREAFTER DISCOVERED (IT BEING INTENDED THAT THE WORD "MINERALS" AS USED IN THIS MINERAL GRANT DEED SHALL BE DEFINED IN THE BROADEST SENSE OF THE WORD AND SHALL INCLUDE, BUT NOT BE LIMITED TO ALL HYDROCARBONS AND ALL OTHER MINERALS SUBSTANCES AND PRODUCTS, BOTH METALLIC AND NON-METALLIC, SOLID, LIQUID, OR GASEOUS), WHICH ARE UPON, IN, UNDER OR MAY BE PRODUCED FROM THE SURFACE THEREOF DOWN TO A DEPTH OF 12,000 FEET BELOW THE SURFACE OF SAID LAND, INCLUDING ALL RIGHTS OF REVERTER; ALL SALT WATER WHICH IS IN. UNDER OR MAY BE PRODUCED FROM SAID LANDS, THE EXCLUSIVE RIGHT, BY WHATSOEVER METHODS NOW OR HEREAFTER KNOWN, AS GRANTEE DEEMS ADVISABLE, TO PROSPECT FOR, INVESTIGATE, EXPLORE FOR, DRILL FOR, PRODUCE, MINE, EXTRACT, REMOVE AND REDUCE TO GRANTEE'S EXCLUSIVE POSSESSION AND OWNERSHIP, ALL OIL, GAS, SALT WATER AND ALL OTHER MINERALS WHICH ARE UPON, IN, UNDER OR MAY PRODUCED FROM SAID LANDS, AS GRANTED TO TENNECO LT CORPORATION, A DELAWARE CORPORATION, BY DEED RECORDED DECEMBER 10, 1974 IN BOOK 4872 PAGE 170 OF OFFICIAL RECORDS.

ALSO EXCEPT ALL OIL, GAS AND OTHER HYDROCARBONS AND ALL OTHER MINERALS OF WHATEVER KIND OR CHARACTER (ALL HEREIN COLLECTIVELY CALLED "MINERALS") NOW KNOWN TO EXIST OR HEREAFTER DISCOVERED (IT BEING INTENDED THAT THE WORD "MINERALS" AS USED HEREIN SHALL BE DEFINED IN THE BROADEST SENSE OF THE WORD AND SHALL INCLUDE, BUT NOT BE LIMITED TO OIL, GAS, OTHER HYDROCARBONS AND ALL OTHER MINERAL SUBSTANCES AND PRODUCTS, BOTH METALLIC AND NON-METALLIC, SOLID, LIQUID, OR GASEOUS), WHICH ARE UPON, IN, UNDER OR MAY BE PRODUCED FROM SAID REAL PROPERTY ALL SALT WATER (WATER CONTAINING OVER 10,000 P.P.M. T.D.S.) WHICH IS IN, UNDER OR MAY BE PRODUCED FROM SAID REAL PROPERTY; TOGETHER WITH THE SPECIFIC RIGHTS ENUMERATED AND MADE A PART OF THEREIN, ALL AS RESERVED BY TENNECO WEST, INC., A DELAWARE CORPORATION, IN DEED RECORDED AUGUST 31, 1988 IN BOOK 6158 PAGE 1098, OF OFFICIAL RECORDS.

PARCEL 20: (KRGW-1 UNIT C UNIT C1)

THE NORTHWEST QUARTER OF SECTION 26, TOWNSHIP 30 SOUTH, RANGE 25 EAST, MOUNT DIABLO MERIDIAN, IN THE COUNTY OF KERN, STATE OF CALIFRNIA, ACCORDING TO THE OFFICIAL PLAT THEREOF.

EXCEPT THE EAST HALF OF THE EAST HALF OF THE NORTHWEST QUARTER.

ALSO EXCEPT ALL OIL, GAS AND OTHER HYDROCARBONS AND ALL OTHER MINERALS OF WHATEVER KIND OR CHARACTER (ALL HEREIN COLLECTIVELY CALLED "MINERALS") NOW KNOWN TO EXIST OR HEREAFTER DISCOVERED (IT BEING INTENDED THAT THE WORD "MINERALS" AS USED HEREIN SHALL BE DEFINED IN THE BROADEST SENSE OF THE WORD AND SHALL INCLUDE, BUT NOT BE LIMITED TO OIL, GAS, OTHER HYDROCARBONS AND ALL OTHER MINERAL SUBSTANCES AND PRODUCTS, BOTH METALLIC AND NON-METALLIC, SOLID, LIQUID, OR GASEOUS), WHICH ARE UPON, IN, UNDER OR MAY BE PRODUCED FROM SAID REAL PROPERTY ALL SALT WATER (WATER CONTAINING OVER 10,000 P.P.M. T.D.S.) WHICH IS IN, UNDER OR MAY BE PRODUCED FROM SAID REAL PROPERTY; TOGETHER WITH THE SPECIFIC RIGHTS ENUMERATED AND MADE A PART OF THEREIN, ALL AS RESERVED BY TENNECO WEST, INC., A DELAWARE CORPORATION, IN DEED RECORDED AUGUST 31, 1988 IN BOOK 6158 PAGE 1098, OF OFFICIAL RECORDS. Page

11

#### DESCRIPTION

Order No. 696028 PARCEL 21: (KRGW-1 UNIT C UNIT C4)

SECTION 34, TOWNSHIP 30 SOUTH, RANGE 25 EAST, MOUNT DIABLO MERIDIAN, IN THE UNINCORPORATED AREA OF THE COUNTY OF KERN, STATE OF CALIFORNIA, ACCORDING TO THE OFFICIAL PLAT THEREOF, CONTAINING AN AREA OF 639 ACRES, MORE OR LESS.

EXCEPT FROM THE NORTH HALF; THE NORTH HALF OF THE SOUTH HALF, THE NORTHEAST QUARTER OF THE SOUTHEAST QUARTER OF THE SOUTHWEST QUARTER; THE NORTH HALF OF THE SOUTHWEST QUARTER OF THE SOUTHEAST QUARTER; THE SOUTHEAST QUARTER OF THE SOUTHWEST QUARTER OF THE SOUTHEAST QUARTER; AND THE SOUTHEAST QUARTER OF THE SOUTHEAST QUARTER OF SAID SECTION, ALL OF THE OIL, GAS AND OTHER MINERALS OF WHATSOEVER KIND OR CHARACTER WHETHER NOW KNOWN TO EXIST OR HEREAFTER DISCOVERED (IT BEING INTENDED THAT THE WORD "MINERALS" AS USED IN THIS MINERAL GRANT DEED SHALL BE DEFINED IN THE BROADEST SENSE OF THE WORD AND SHALL INCLUDE, BUT NOT BE LIMITED TO ALL HYDROCARBONS AND ALL OTHER MINERALS SUBSTANCES AND PRODUCTS, BOTH METALLIC AND NON-METALLIC, SOLID, LIQUID, OR GASEOUS), WHICH ARE UPON, IN, UNDER OR MAY BE PRODUCED FROM THE SURFACE THEREOF DOWN TO A DEPTH OF 12,000 FEET BELOW THE SURFACE OF SAID LAND, INCLUDING ALL RIGHTS OF REVERTER; ALL SALT WATER WHICH IS IN, UNDER OR MAY BE PRODUCED FROM SAID LANDS, THE EXCLUSIVE RIGHT, BY WHATSOEVER METHODS NOW OR HEREAFTER KNOWN, AS GRANTEE DEEMS ADVISABLE, TO PROSPECT FOR, INVESTIGATE, EXPLORE FOR, DRILL FOR, PRODUCE, MINE, EXTRACT, REMOVE AND REDUCE TO GRANTEE'S EXCLUSIVE POSSESSION AND OWNERSHIP, ALL OIL, GAS, SALT WATER AND ALL OTHER MINERALS WHICH ARE UPON, IN, UNDER OR MAY PRODUCED FROM SAID LANDS, AS GRANTED TO TENNECO LT CORPORATION, A DELAWARE CORPORATION, BY DEED RECORDED DECEMBER 10, 1974 IN BOOK 4872 PAGE 170 OF OFFICIAL RECORDS.

ALSO EXCEPT ALL OIL, GAS AND OTHER HYDROCARBONS AND ALL OTHER MINERALS OF WHATEVER KIND OR CHARACTER (ALL HEREIN COLLECTIVELY CALLED "MINERALS") NOW KNOWN TO EXIST OR HEREAFTER DISCOVERED (IT BEING INTENDED THAT THE WORD "MINERALS" AS USED HEREIN SHALL BE DEFINED IN THE BROADEST SENSE OF THE WORD AND SHALL INCLUDE, BUT NOT BE LIMITED TO OIL, GAS, OTHER HYDROCARBONS AND ALL OTHER MINERAL SUBSTANCES AND PRODUCTS, BOTH METALLIC AND NON-METALLIC, SOLID, LIQUID, OR GASEOUS), WHICH ARE UPON, IN, UNDER OR MAY BE PRODUCED FROM SAID REAL PROPERTY ALL SALT WATER (WATER CONTAINING OVER 10,000 P.P.M. T.D.S.) WHICH IS IN, UNDER OR MAY BE PRODUCED FROM SAID REAL PROPERTY; TOGETHER WITH THE SPECIFIC RIGHTS ENUMERATED AND MADE A PART OF THEREIN, ALL AS RESERVED BY TENNECO WEST, INC., A DELAWARE CORPORATION, IN DEED RECORDED AUGUST 31, 1988 IN BOOK 6158 PAGE 1098, OF OFFICIAL RECORDS.

PARCEL 22: (KRGW-1 UNIT C UNIT C5)

SECTION 35, TOWNSHIP 30 SOUTH, RANGE 25 EAST, MOUNT DIABLO MERIDIAN, IN THE UNINCORPORATED AREA OF THE COUNTY OF KERN, STATE OF CALIFORNIA, ACCORDING TO THE OFFICIAL PLAT THEREOF.

EXCEPTING THEREFROM THAT PORTION DESCRIBED IN DIRECTOR'S DEED, KRGW-1-A, RECORDED MARCH 22, 1990, IN BOOK 6360, PAGE 1927 OF OFFICIAL RECORDS BEING MORE OR LESS RECITED HEREIN AS FOLLOWS:

THAT PORTION OF SECTION 35, TOWNSHIP 30 SOUTH, RANGE 25 EAST, MOUNT DIABLO MERIDIAN, COUNTY OF KERN, STATE OF CALIFORNIA, ACCORDING TO THE OFFICIAL PLAT THEREOF, LYING SOUTH OF THE SOUTH RIGHT OF WAY LINE OF STATE HIGHWAY 119, SAID RIGHT OF WAY BEING MORE PARTICULARLY DESCRIBED IN STATE HIGHWAY DEED TO THE STATE OF CALIFORNIA, RECORDED JANUARY 15, 1937, BOOK 683 PAGE 74, OFFICIAL RECORDS OF SAID KERN COUNTY. Page 12 Order No. 696028

# DESCRIPTION

EXCEPTING THEREFROM THE EAST 758.43 FEET OF SAID SECTION 35, AS DESCRIBED IN EASEMENT DEED TO THE STATE OF CALIFORNIA, RECORDED JANUARY 2, 1964 IN BOOK 3677 PAGE 293, OF OFFICIAL RECORDS OF SAID COUNTY.

EXCEPT FROM THE WEST HALF; THE NORTHWEST QUARTER OF THE NORTHWEST QUARTER OF THE NORTHEAST QUARTER; THE SOUTH HALF OF THE NORTHWEST QUARTER OF THE NORTHEAST QUARTER; THE SOUTHWEST QUARTER OF THE NORTHEAST QUARTER OF THE NORTHEAST QUARTER; THE SOUTHWEST QUARTER OF THE NORTHEAST QUARTER; THE WEST HALF OF THE SOUTHEAST QUARTER OF THE NORTHEAST QUARTER: THE NORTHWEST QUARTER OF THE SOUTHEAST QUARTER; THE WEST HALF OF THE NORTHEAST QUARTER OF THE SOUTHEAST QUARTER; THE NORTH HALF OF THE SOUTHWEST QUARTER OF THE SOUTHEAST QUARTER; THE SOUTHWEST QUARTER OF THE SOUTHWEST QUARTER OF THE SOUTHEAST QUARTER; AND THE NORTHWEST QUARTER OF THE SOUTHEAST QUARTER OF THE SOUTHEAST QUARTER OF SAID SECTION, ALL OF THE OIL, GAS AND OTHER MINERALS OF WHATSOEVER KIND OR CHARACTER WHETHER NOW KNOWN TO EXIST OR HEREAFTER DISCOVERED (IT BEING INTENDED THAT THE WORD "MINERALS" AS USED IN THIS MINERAL GRANT DEED SHALL BE DEFINED IN THE BROADEST SENSE OF THE WORD AND SHALL INCLUDE, BUT NOT BE LIMITED TO ALL HYDROCARBONS AND ALL OTHER MINERALS SUBSTANCES AND PRODUCTS, BOTH METALLIC AND NON-METALLIC, SOLID, LIQUID, OR GASEOUS), WHICH ARE UPON, IN, UNDER OR MAY BE PRODUCED FROM THE SURFACE THEREOF DOWN TO A DEPTH OF 12,000 FEET BELOW THE SURFACE OF SAID LAND, INCLUDING ALL RIGHTS OF REVERTER; ALL SALT WATER WHICH IS IN, UNDER OR MAY BE PRODUCED FROM SAID LANDS, THE EXCLUSIVE RIGHT, BY WHATSOEVER METHODS NOW OR HEREAFTER KNOWN, AS GRANTEE DEEMS ADVISABLE, TO PROSPECT FOR, INVESTIGATE, EXPLORE FOR, DRILL FOR, PRODUCE, MINE, EXTRACT, REMOVE AND REDUCE TO GRANTEE'S EXCLUSIVE POSSESSION AND OWNERSHIP, ALL OIL, GAS, SALT WATER AND ALL OTHER MINERALS WHICH ARE UPON, IN, UNDER OR MAY PRODUCED FROM SAID LANDS, AS GRANTED TO TENNECO LT CORPORATION, A DELAWARE CORPORATION, BY DEED RECORDED DECEMBER 10, 1974 IN BOOK 4872 PAGE 170 OF OFFICIAL RECORDS.

ALSO EXCEPT ALL OIL, GAS AND OTHER HYDROCARBONS AND ALL OTHER MINERALS OF WHATEVER KIND OR CHARACTER (ALL HEREIN COLLECTIVELY CALLED "MINERALS") NOW KNOWN TO EXIST OR HEREAFTER DISCOVERED (IT BEING INTENDED THAT THE WORD "MINERALS" AS USED HEREIN SHALL BE DEFINED IN THE BROADEST SENSE OF THE WORD AND SHALL INCLUDE, BUT NOT BE LIMITED TO OIL, GAS, OTHER HYDROCARBONS AND ALL OTHER MINERAL SUBSTANCES AND PRODUCTS, BOTH METALLIC AND NON-METALLIC, SOLID, LIQUID, OR GASEOUS), WHICH ARE UPON, IN, UNDER OR MAY BE PRODUCED FROM SAID REAL PROPERTY ALL SALT WATER (WATER CONTAINING OVER 10,000 P.P.M. T.D.S.) WHICH IS IN, UNDER OR MAY BE PRODUCED FROM SAID REAL PROPERTY; TOGETHER WITH THE SPECIFIC RIGHTS ENUMERATED AND MADE A PART OF THEREIN, ALL AS RESERVED BY TENNECO WEST, INC., A DELAWARE CORPORATION, IN DEED RECORDED AUGUST 31, 1988 IN BOOK 6158 PAGE 1098, OF OFFICIAL RECORDS.

PARCEL 23: (KRGW-3 UNIT A UNIT A1 AND UNIT B UNIT B1)

THE SOUTH HALF OF SECTION 3, TOWNSHIP 30 SOUTH, RANGE 25 EAST, MOUNT DIABLO MERIDIAN, IN THE UNINCORPORATED AREA OF THE COUNTY OF KERN, STATE OF CALIFORNIA, ACCORDING TO THE OFFICIAL PLAT THEREOF.

EXCEPT THAT PORTION CONVEYED TO THE KERN COUNTY WATER AGENCY, A POLITICAL SUBDIVISION OF THE STATE OF CALIFORNIA, FOR THE CROSS-VALLEY CANAL BY FINAL ORDER OR CONDEMNATION, SUPERIOR COURT, KERN COUNTY, CASE NUMBER 126302, A CERTIFIED COPY THEREOF WAS RECORDED DECEMBER 1, 1981 IN BOOK 5421 PAGE 1531, OF OFFICIAL RECORDS.

Page 13 Order No. 696028

# DESCRIPTION

ALSO EXCEPT ALL OIL, GAS AND OTHER HYDROCARBONS AND ALL OTHER MINERALS OF WHATEVER KIND OR CHARACTER (ALL HEREIN COLLECTIVELY CALLED "MINERALS") NOW KNOWN TO EXIST OR HEREAFTER DISCOVERED (IT BEING INTENDED THAT THE WORD "MINERALS" AS USED HEREIN SHALL BE DEFINED IN THE BROADEST SENSE OF THE WORD AND SHALL INCLUDE, BUT NOT BE LIMITED TO OIL, GAS, OTHER HYDROCARBONS AND ALL OTHER MINERAL SUBSTANCES AND PRODUCTS, BOTH METALLIC AND NON-METALLIC, SOLID, LIQUID, OR GASEOUS), WHICH ARE UPON, IN, UNDER OR MAY BE PRODUCED FROM SAID REAL PROPERTY ALL SALT WATER (WATER CONTAINING OVER 10,000 P.P.M. T.D.S.) WHICH IS IN, UNDER OR MAY BE PRODUCED FROM SAID REAL PROPERTY; TOGETHER WITH THE SPECIFIC RIGHTS ENUMERATED AND MADE A PART OF THEREIN, ALL AS RESERVED BY TENNECO WEST, INC., A DELAWARE CORPORATION, IN DEED RECORDED AUGUST 31, 1988 IN BOOK 6158 PAGE 1098, OF OFFICIAL RECORDS.

PARCEL 24: (KRGW-3 UNIT A UNIT A2 AND UNIT B UNIT B2)

THE SOUTHWEST QUARTER OF SECTION 4, TOWNSHIP 30 SOUTH, RANGE 25 EAST, MOUNT DIABLO MERIDIAN, IN THE UNINCORPORATED AREA OF THE COUNTY OF KERN, STATE OF CALIFORNIA, ACCORDING TO THE OFFICIAL PLAT THEREOF.

EXCEPT THAT PORTION CONVEYED TO THE KERN COUNTY WATER AGENCY, A POLITICAL SUBDIVISION OF THE STATE OF CALIFORNIA, FOR THE CROSS-VALLEY CANAL BY FINAL ORDER OF CONDEMNATION, SUPERIOR COURT, KERN COUNTY, CASE NUMBER 126302, A CERTIFIED COPY THEREOF WAS RECORDED DECEMBER 1, 1981 IN BOOK 5421 PAGE 1531, OF OFFICIAL RECORDS.

ALSO EXCEPT ALL OIL, GAS AND OTHER HYDROCARBONS AND ALL OTHER MINERALS OF WHATEVER KIND OR CHARACTER (ALL HEREIN COLLECTIVELY CALLED "MINERALS") NOW KNOWN TO EXIST OR HEREAFTER DISCOVERED (IT BEING INTENDED THAT THE WORD "MINERALS" AS USED HEREIN SHALL BE DEFINED IN THE BROADEST SENSE OF THE WORD AND SHALL INCLUDE, BUT NOT BE LIMITED TO OIL, GAS, OTHER HYDROCARBONS AND ALL OTHER MINERAL SUBSTANCES AND PRODUCTS, BOTH METALLIC AND NON-METALLIC, SOLID, LIQUID, OR GASEOUS), WHICH ARE UPON, IN, UNDER OR MAY BE PRODUCED FROM SAID REAL PROPERTY ALL SALT WATER (WATER CONTAINING OVER 10,000 P.P.M. T.D.S.) WHICH IS IN, UNDER OR MAY BE PRODUCED FROM SAID REAL PROPERTY; TOGETHER WITH THE SPECIFIC RIGHTS ENUMERATED AND MADE A PART OF THEREIN, ALL AS RESERVED BY TENNECO WEST, INC., A DELAWARE CORPORATION, IN DEED RECORDED AUGUST 31, 1988 IN BOOK 6158 PAGE 1098, OF OFFICIAL RECORDS.

PARCEL 25: (KRGW-3 UNIT A UNIT A2 AND UNIT B UNIT B2)

PARCEL 2, IN THE UNINCORPORATED AREA OF THE COUNTY OF KERN, STATE OF CALIFORNIA, AS SHOWN ON AMENDED PARCEL MAP NNO. 1450 FILED FEBRUARY 6, 1974 IN THE OFFICE OF THE COUNTY RECORDER OF KERN COUNTY.

EXCEPT THAT PORTION CONVEYED TO THE KERN COUNTY WATER AGENCY, A POLITICAL SUBDIVISION OF THE STATE OF CALIFORNIA, FOR THE CROSS-VALLEY CANAL BY FINAL ORDER OF CONDEMNATION, SUPERIOR COURT, KERN COUNTY, CASE NUMBER 126302, A CERTIFIED COPY THEREOF WAS RECORDED DECEMBER 1, 1981 IN BOOK 5421 PAGE 1531, OF OFFICIAL RECORDS.

SAID LAND IS A DIVISION OF A PORTION OF THE EAST HALF OF SECTION 4, TOWNSHIP 30 SOUTH, RANGE 25 EAST, MOUNT DIABLO MERIDIAN.

EXCEPT ALL OIL, GAS AND OTHER HYDROCARBONS AND ALL OTHER MINERALS OF WHATEVER KIND OR CHARACTER (ALL HEREIN COLLECTIVELY CALLED "MINERALS") NOW KNOWN TO EXIST Page 14 Order No. 696028

# DESCRIPTION

OR HEREAFTER DISCOVERED (IT BEING INTENDED THAT THE WORD "MINERALS" AS USED HEREIN SHALL BE DEFINED IN THE BROADEST SENSE OF THE WORD AND SHALL INCLUDE, BUT NOT BE LIMITED TO OIL, GAS, OTHER HYDROCARBONS AND ALL OTHER MINERAL SUBSTANCES AND PRODUCTS, BOTH METALLIC AND NON-METALLIC, SOLID, LIQUID, OR GASEOUS), WHICH ARE UPON, IN, UNDER OR MAY BE PRODUCED FROM SAID REAL PROPERTY ALL SALT WATER (WATER CONTAINING OVER 10,000 P.P.M. T.D.S.) WHICH IS IN, UNDER OR MAY BE PRODUCED FROM SAID REAL PROPERTY; TOGETHER WITH THE SPECIFIC RIGHTS ENUMERATED AND MADE A PART OF THEREIN, ALL AS RESERVED BY TENNECO WEST, INC., A DELAWARE CORPORATION, IN DEED RECORDED AUGUST 31, 1988 IN BOOK 6158 PAGE 1098, OF OFFICIAL RECORDS.

PARCEL 26: (KRGW-3 UNIT A UNIT A3)

THAT PORTION OF THE SOUTH HALF OF SECTION 5, TOWNSHIP 30 SOUTH, RANGE 25 EAST, MOUNT DIABLO MERIDIAN, IN THE UNINCORPORATED AREA OF THE COUNTY OF KERN, STATE OF CALIFORNIA, ACCORDING TO THE OFFICIAL PLAT THEREOF, LYING NORTHEASTERLY OF THE NORTHEASTERLY LINE OF THE STATE HIGHWAY AS GRANTED TO THE STATE OF CALIFORNIA, BY DEED RECORDED MARCH 24, 1967 IN BOOK 4037 PAGE 193, OFFICIAL RECORDS.

EXCEPT THE SOUTHEAST QUARTER OF THE SOUTHEAST QUARTER OF SAID SECTION 5.

ALSO EXCEPT ALL OIL, GAS AND OTHER HYDROCARBONS AND ALL OTHER MINERALS OF WHATEVER KIND OR CHARACTER (ALL HEREIN COLLECTIVELY CALLED "MINERALS") NOW KNOWN TO EXIST OR HEREAFTER DISCOVERED (IT BEING INTENDED THAT THE WORD "MINERALS" AS USED HEREIN SHALL BE DEFINED IN THE BROADEST SENSE OF THE WORD AND SHALL INCLUDE, BUT NOT BE LIMITED TO OIL, GAS, OTHER HYDROCARBONS AND ALL OTHER MINERAL SUBSTANCES AND PRODUCTS, BOTH METALLIC AND NON-METALLIC, SOLID, LIQUID, OR GASEOUS), WHICH ARE UPON, IN, UNDER OR MAY BE PRODUCED FROM SAID REAL PROPERTY ALL SALT WATER (WATER CONTAINING OVER 10,000 P.P.M. T.D.S.) WHICH IS IN, UNDER OR MAY BE PRODUCED FROM SAID REAL PROPERTY; TOGETHER WITH THE SPECIFIC RIGHTS ENUMERATED AND MADE A PART OF THEREIN, ALL AS RESERVED BY TENNECO WEST, INC., A DELAWARE CORPORATION, IN DEED RECORDED AUGUST 31, 1988 IN BOOK 6158 PAGE 1098, OF OFFICIAL RECORDS.

PARCEL 27: (KRGW-3 UNIT A UNIT A4)

THE SOUTHEAST QUARTER OF THE SOUTHEAST QUARTER OF SECTION 5, TOWNSHIP 30 SOUTH, RANGE 25 EAST, MOUNT DIABLO MERIDIAN, IN THE UNINCORPORATED AREA OF THE COUNTY OF KERN, STATE OF CALIFORNIA, ACCORDING TO THE OFFICIAL PLAT THEREOF.

EXCEPT ALL OIL, GAS AND OTHER HYDROCARBONS AND ALL OTHER MINERALS OF WHATEVER KIND OR CHARACTER (ALL HEREIN COLLECTIVELY CALLED "MINERALS") NOW KNOWN TO EXIST OR HEREAFTER DISCOVERED (IT BEING INTENDED THAT THE WORD "MINERALS" AS USED HEREIN SHALL BE DEFINED IN THE BROADEST SENSE OF THE WORD AND SHALL INCLUDE, BUT NOT BE LIMITED TO OIL, GAS, OTHER HYDROCARBONS AND ALL OTHER MINERAL SUBSTANCES AND PRODUCTS, BOTH METALLIC AND NON-METALLIC, SOLID, LIQUID, OR GASEOUS), WHICH ARE UPON, IN, UNDER OR MAY BE PRODUCED FROM SAID REAL PROPERTY ALL SALT WATER (WATER CONTAINING OVER 10,000 P.P.M. T.D.S.) WHICH IS IN, UNDER OR MAY BE PRODUCED FROM SAID REAL PROPERTY; TOGETHER WITH THE SPECIFIC RIGHTS ENUMERATED AND MADE A PART OF THEREIN, ALL AS RESERVED BY TENNECO WEST, INC., A DELAWARE CORPORATION, IN DEED RECORDED AUGUST 31, 1988 IN BOOK 6158 PAGE 1098, OF OFFICIAL RECORDS.

PARCEL 28: (KRGW-3 UNIT A UNIT A5)

Page 15 Order No. 696028

#### DESCRIPTION

THAT PORTION OF THE SOUTHEAST QUARTER OF SECTION 6, TOWNSHIP 30 SOUTH, RANGE 25 EAST, MOUNT DIABLO MERIDIAN, IN THE UNINCORPORATED AREA OF THE COUNTY OF KERN, STATE OF CALIFORNIA, ACCORDING TO THE OFFICIAL PLAT THEREOF, LYING NORTHEASTERLY OF THE NORTHEASTERLY LINE OF THE STATE HIGHWAY AS GRANTED TO THE STATE OF CALIFORNIA, BY DEED RECORDED MARCH 24, 1967 IN BOOK 4037 PAGE 193 OF OFFICIAL RECORDS.

EXCEPT ALL OIL, GAS AND OTHER HYDROCARBONS AND ALL OTHER MINERALS OF WHATEVER KIND OR CHARACTER (ALL HEREIN COLLECTIVELY CALLED "MINERALS") NOW KNOWN TO EXIST OR HEREAFTER DISCOVERED (IT BEING INTENDED THAT THE WORD "MINERALS" AS USED HEREIN SHALL BE DEFINED IN THE BROADEST SENSE OF THE WORD AND SHALL INCLUDE, BUT NOT BE LIMITED TO OIL, GAS, OTHER HYDROCARBONS AND ALL OTHER MINERAL SUBSTANCES AND PRODUCTS, BOTH METALLIC AND NON-METALLIC, SOLID, LIQUID, OR GASEOUS), WHICH ARE UPON, IN, UNDER OR MAY BE PRODUCED FROM SAID REAL PROPERTY ALL SALT WATER (WATER CONTAINING OVER 10,000 P.P.M. T.D.S.) WHICH IS IN, UNDER OR MAY BE PRODUCED FROM SAID REAL PROPERTY; TOGETHER WITH THE SPECIFIC RIGHTS ENUMERATED AND MADE A PART OF THEREIN, ALL AS RESERVED BY TENNECO WEST, INC., A DELAWARE CORPORATION, IN DEED RECORDED AUGUST 31, 1988 IN BOOK 6158 PAGE 1098, OF OFFICIAL RECORDS.

PARCEL 29: (KRGW-3 UNIT A UNIT A6)

THAT PORTION OF SECTION 8, TOWNSHIP 30 SOUTH, RANGE 25 EAST, MOUNT DIABLO MERIDIAN, IN THE UNINCORPORATED AREA OF THE COUNTY OF KERN, STATE OF CALIFORNIA, ACCORDING TO THE OFFICIAL PLAT THEREOF, LYING NORTHEASTERLY OF THE NORTHEREASTERLY LINE OF THE STATE HIGHWAY AS GRANTED TO THE STATE OF CALIFORNIA, BY DEED RECORDED MARCH 24, 1967 IN BOOK 4037 PAGE 193, OF OFFICIAL RECORDS.

EXCEPT ALL OIL, GAS AND OTHER HYDROCARBONS AND ALL OTHER MINERALS OF WHATEVER KIND OR CHARACTER (ALL HEREIN COLLECTIVELY CALLED "MINERALS") NOW KNOWN TO EXIST OR HEREAFTER DISCOVERED (IT BEING INTENDED THAT THE WORD "MINERALS" AS USED HEREIN SHALL BE DEFINED IN THE BROADEST SENSE OF THE WORD AND SHALL INCLUDE, BUT NOT BE LIMITED TO OIL, GAS, OTHER HYDROCARBONS AND ALL OTHER MINERAL SUBSTANCES AND PRODUCTS, BOTH METALLIC AND NON-METALLIC, SOLID, LIQUID, OR GASEOUS), WHICH ARE UPON, IN, UNDER OR MAY BE PRODUCED FROM SAID REAL PROPERTY ALL SALT WATER (WATER CONTAINING OVER 10,000 P.P.M. T.D.S.) WHICH IS IN, UNDER OR MAY BE PRODUCED FROM SAID REAL PROPERTY; TOGETHER WITH THE SPECIFIC RIGHTS ENUMERATED AND MADE A PART OF THEREIN, ALL AS RESERVED BY TENNECO WEST, INC., A DELAWARE CORPORATION, IN DEED RECORDED AUGUST 31, 1988 IN BOOK 6158 PAGE 1098, OF OFFICIAL RECORDS.

PARCEL 30: (KRGW-3 UNIT A UNIT A7 AND UNIT B AND UNIT B3)

THAT PORTION OF SECTION 9, TOWNSHIP 30 SOUTH, RANGE 25 EAST, MOUNT DIABLO MERIDIAN, IN THE UNINCORPORATED AREA OF THE COUNTY OF KERN, STATE OF CALIFORNIA, ACCORDING TO THE OFFICIAL PLAT THEREOF, LYING NORTHEASTERLY OF THE NORTHEREASTERLY LINE OF THE STATE HIGHWAY AS GRANTED TO THE STATE OF CALIFORNIA, BY DEED RECORDED MARCH 24, 1967 IN BOOK 4037 PAGE 193, OF OFFICIAL RECORDS.

EXCEPT THAT PORTION CONVEYED TO THE KERN COUNTY WATER AGENCY, A POLITICAL SUBDIVISION OF THE STATE OF CALIFORNIA, FOR THE CROSS-VALLEY CANAL BY FINAL ORDER OF CONDEMNATION, SUPERIOR COURT, KERN COUNTY, CASE NUMBER 126302, A CERTIFIED COPY THEREOF WAS RECORDED DECEMBER 1, 1981 IN BOOK 5421 PAGE 1531, OF OFFICIAL RECORDS.

Page 16 Order No. 696028

#### DESCRIPTION

ALSO EXCEPT ALL OIL, GAS AND OTHER HYDROCARBONS AND ALL OTHER MINERALS OF WHATEVER KIND OR CHARACTER (ALL HEREIN COLLECTIVELY CALLED "MINERALS") NOW KNOWN TO EXIST OR HEREAFTER DISCOVERED (IT BEING INTENDED THAT THE WORD "MINERALS" AS USED HEREIN SHALL BE DEFINED IN THE BROADEST SENSE OF THE WORD AND SHALL INCLUDE, BUT NOT BE LIMITED TO OIL, GAS, OTHER HYDROCARBONS AND ALL OTHER MINERAL SUBSTANCES AND PRODUCTS, BOTH METALLIC AND NON-METALLIC, SOLID, LIQUID, OR GASEOUS), WHICH ARE UPON, IN, UNDER OR MAY BE PRODUCED FROM SAID REAL PROPERTY ALL SALT WATER (WATER CONTAINING OVER 10,000 P.P.M. T.D.S.) WHICH IS IN, UNDER OR MAY BE PRODUCED FROM SAID REAL PROPERTY; TOGETHER WITH THE SPECIFIC RIGHTS ENUMERATED AND MADE A PART OF THEREIN, ALL AS RESERVED BY TENNECO WEST, INC., A DELAWARE CORPORATION, IN DEED RECORDED AUGUST 31, 1988 IN BOOK 6158 PAGE 1098, OF OFFICIAL RECORDS.

PARCEL 31: (KRGW-3 UNIT B UNIT B4)

ALL OF SECTION 10, TOWNSHIP 30 SOUTH, RANGE 25 EAST, MOUNT DIABLO MERIDIAN, IN THE UNINCORPORATED AREA OF THE COUNTY OF KERN, STATE OF CALIFORNIA, ACCORDING TO THE OFFICIAL PLAT THEREOF.

EXCEPT ALL OIL, GAS AND OTHER HYDROCARBONS AND ALL OTHER MINERALS OF WHATEVER KIND OR CHARACTER (ALL HEREIN COLLECTIVELY CALLED "MINERALS") NOW KNOWN TO EXIST OR HEREAFTER DISCOVERED (IT BEING INTENDED THAT THE WORD "MINERALS" AS USED HEREIN SHALL BE DEFINED IN THE BROADEST SENSE OF THE WORD AND SHALL INCLUDE, BUT NOT BE LIMITED TO OIL, GAS, OTHER HYDROCARBONS AND ALL OTHER MINERAL SUBSTANCES AND PRODUCTS, BOTH METALLIC AND NON-METALLIC, SOLID, LIQUID, OR GASEOUS), WHICH ARE UPON, IN, UNDER OR MAY BE PRODUCED FROM SAID REAL PROPERTY ALL SALT WATER (WATER CONTAINING OVER 10,000 P.P.M. T.D.S.) WHICH IS IN, UNDER OR MAY BE PRODUCED FROM SAID REAL PROPERTY; TOGETHER WITH THE SPECIFIC RIGHTS ENUMERATED AND MADE A PART OF THEREIN, ALL AS RESERVED BY TENNECO WEST, INC., A DELAWARE CORPORATION, IN DEED RECORDED AUGUST 31, 1988 IN BOOK 6158 PAGE 1098, OF OFFICIAL RECORDS.

PARCEL 32: (KRGW-3 UNIT B UNIT B5)

ALL OF SECTION 11, TOWNSHIP 30 SOUTH, RANGE 25 EAST, MOUNT DIABLO MERIDIAN, IN THE UNINCORPORATED AREA OF THE COUNTY OF KERN, STATE OF CALIFORNIA, ACCORDING TO THE OFFICIAL PLAT THEREOF.

EXCEPT ALL OIL, GAS AND OTHER HYDROCARBONS AND ALL OTHER MINERALS OF WHATEVER KIND OR CHARACTER (ALL HEREIN COLLECTIVELY CALLED "MINERALS") NOW KNOWN TO EXIST OR HEREAFTER DISCOVERED (IT BEING INTENDED THAT THE WORD "MINERALS" AS USED HEREIN SHALL BE DEFINED IN THE BROADEST SENSE OF THE WORD AND SHALL INCLUDE, BUT NOT BE LIMITED TO OIL, GAS, OTHER HYDROCARBONS AND ALL OTHER MINERAL SUBSTANCES AND PRODUCTS, BOTH METALLIC AND NON-METALLIC, SOLID, LIQUID, OR GASEOUS), WHICH ARE UPON, IN, UNDER OR MAY BE PRODUCED FROM SAID REAL PROPERTY ALL SALT WATER (WATER CONTAINING OVER 10,000 P.P.M. T.D.S.) WHICH IS IN, UNDER OR MAY BE PRODUCED FROM SAID REAL PROPERTY; TOGETHER WITH THE SPECIFIC RIGHTS ENUMERATED AND MADE A PART OF THEREIN, ALL AS RESERVED BY TENNECO WEST, INC., A DELAWARE CORPORATION, IN DEED RECORDED AUGUST 31, 1988 IN BOOK 6158 PAGE 1098, OF OFFICIAL RECORDS.

PARCEL 33: (KRGW-3 UNIT B UNIT B6)

ALL OF SECTION 14, TOWNSHIP 30 SOUTH, RANGE 25 EAST, MOUNT DIABLO MERIDIAN, IN

Page 17 Order No. 696028

# DESCRIPTION

THE UNINCORPORATED AREA OF THE COUNTY OF KERN, STATE OF CALIFORNIA, ACCORDING TO THE OFFICIAL PLAT THEREOF.

EXCEPT THAT PORTION DESCRIBED AS:

BEGINNING AT THE IRON PIPE WITH A 4 INCH BRASS CAP (STAMPED R. E. 2312, 1937) MARKING THE NORTHWEST CORNER OF SECTION 14, TOWNSHIP 30 SOUTH, RANGE 25 EAST, MOUNT DIABLO MERIDIAN, AND RUNNING THENCE SOUTH 89° 39' EAST, ALONG THE NORTHERLY BOUNDARY LINE OF SAID SECTION 14, A DISTANCE OF 415.00 FEET; THENCE ALONG A LINE PARALLEL WITH THE WESTERLY BOUNDARY LINE OF SAID SECTION 14, THE FOLLOWING TWO COURSES AND DISTANCES, NAMELY: SOUTH 0° 17 1/2 WEST, 55.00 FEET TO A CONCRETE MONUMENT WITH A 3 INCH BRONZE CAP (MARKED PAC. GAS & ELECT. CO. PROP.); AND THENCE CONTINUING SOUTH 0° 17 1/2 WEST, 330.00 FEET TO A CONCRETE MONUMENT WITH A 3 INCH PIPE BRONZE CAP (MARKED PAC. GAS & ELECT. CO. PROP. COR.); THENCE ALONG A LINE PARALLEL WITH THE NORTHERLY BOUNDARY LINE OF SAID SECTION 14 THE FOLLOWING TWO COURSES AND DISTANCES, NAMELY; NORTH 89° 39' WEST, 360.00 FEET TO A CONCRETE MONUMENT WITH A 3 INCH BRONZE CAP (MARKED PAC. GAS & ELECT. CO. PROP. COR.); THENCE ALONG A LINE PARALLEL WITH THE NORTHERLY BOUNDARY LINE OF SAID SECTION 14 THE FOLLOWING TWO COURSES AND DISTANCES, NAMELY; NORTH 89° 39' WEST, 360.00 FEET TO A CONCRETE MONUMENT WITH A 3 INCH BRONZE CAP (MARKED PAC. GAS & ELECT. CO. PROP.); AND THENCE CONTINUING NORTH 89° 39' WEST, 55.00 FEET TO A POINT IN THE WESTERLY BOUNDARY LINE OF SAID SECTION 14; THENCE NORTH 0° 17 1/2 EAST, ALONG THE WESTERLY BOUNDARY LINE OF SAID SECTION 14, A DISTANCE OF 385.00 FEET TO THE POINT OF BEGINNING.

ALSO EXCEPT ALL OIL, GAS AND OTHER HYDROCARBONS AND ALL OTHER MINERALS OF WHATEVER KIND OR CHARACTER (ALL HEREIN COLLECTIVELY CALLED "MINERALS") NOW KNOWN TO EXIST OR HEREAFTER DISCOVERED (IT BEING INTENDED THAT THE WORD "MINERALS" AS USED HEREIN SHALL BE DEFINED IN THE BROADEST SENSE OF THE WORD AND SHALL INCLUDE, BUT NOT BE LIMITED TO OIL, GAS, OTHER HYDROCARBONS AND ALL OTHER MINERAL SUBSTANCES AND PRODUCTS, BOTH METALLIC AND NON-METALLIC, SOLID, LIQUID, OR GASEOUS), WHICH ARE UPON, IN, UNDER OR MAY BE PRODUCED FROM SAID REAL PROPERTY ALL SALT WATER (WATER CONTAINING OVER 10,000 P.P.M. T.D.S.) WHICH IS IN, UNDER OR MAY BE PRODUCED FROM SAID REAL PROPERTY; TOGETHER WITH THE SPECIFIC RIGHTS ENUMERATED AND MADE A PART OF THEREIN, ALL AS RESERVED BY TENNECO WEST, INC., A DELAWARE CORPORATION, IN DEED RECORDED AUGUST 31, 1988 IN BOOK 6158 PAGE 1098, OF OFFICIAL RECORDS.

PARCEL 34: (KRGW-3 UNIT B UNIT B7)

THAT PORTION OF SECTION 15, TOWNSHIP 30 SOUTH, RANGE 25 EAST, MOUNT DIABLO MERIDIAN, IN THE UNINCORPORATED AREA OF THE COUNTY OF KERN, STATE OF CALIFORNIA, ACCORDING TO THE OFFICIAL PLAT THEREOF, LYING NORTHEASTERLY OF THE NORTHEASTERLY LINE OF THE STATE HIGHWAY AS GRANTED TO THE STATE OF CALIFORNIA BY DEED RECORDED MARCH 24, 1967 IN BOOK 4037 PAGE 193, OF OFFICIAL RECORDS.

EXCEPT ALL OIL, GAS AND OTHER HYDROCARBONS AND ALL OTHER MINERALS OF WHATEVER KIND OR CHARACTER (ALL HEREIN COLLECTIVELY CALLED "MINERALS") NOW KNOWN TO EXIST OR HEREAFTER DISCOVERED (IT BEING INTENDED THAT THE WORD "MINERALS" AS USED HEREIN SHALL BE DEFINED IN THE BROADEST SENSE OF THE WORD AND SHALL INCLUDE, BUT NOT BE LIMITED TO OIL, GAS, OTHER HYDROCARBONS AND ALL OTHER MINERAL SUBSTANCES AND PRODUCTS, BOTH METALLIC AND NON-METALLIC, SOLID, LIQUID, OR GASEOUS), WHICH ARE UPON, IN, UNDER OR MAY BE PRODUCED FROM SAID REAL PROPERTY ALL SALT WATER (WATER CONTAINING OVER 10,000 P.P.M. T.D.S.) WHICH IS IN, UNDER OR MAY BE PRODUCED FROM SAID REAL PROPERTY; TOGETHER WITH THE SPECIFIC RIGHTS ENUMERATED AND MADE A PART OF THEREIN, ALL AS RESERVED BY TENNECO WEST, INC., A DELAWARE CORPORATION, IN DEED RECORDED AUGUST 31, 1988 IN BOOK 6158 PAGE 1098, OF OFFICIAL RECORDS. Page 18 Order No. 696028

# DESCRIPTION

PARCEL 35: ((KRGW-3 UNIT B UNIT B8)

THAT PORTION OF SECTION 16, TOWNSHIP 30 SOUTH, RANGE 25 EAST, MOUNT DIABLO MERIDIAN, IN THE UNINCORPORATED AREA OF THE COUNTY OF KERN, STATE OF CALIFORNIA, ACCORDING TO THE OFFICIAL PLAT THEREOF, LYING NORTHEASTERLY OF THE NORTHEASTERLY LINE OF THE STATE HIGHWAY AS GRANTED TO THE STATE OF CALIFORNIA BY DEED RECORDED MARCH 24, 1967 IN BOOK 4037 PAGE 193, OF OFFICIAL RECORDS.

EXCEPT ALL OIL, GAS AND OTHER HYDROCARBONS AND ALL OTHER MINERALS OF WHATEVER KIND OR CHARACTER (ALL HEREIN COLLECTIVELY CALLED "MINERALS") NOW KNOWN TO EXIST OR HEREAFTER DISCOVERED (IT BEING INTENDED THAT THE WORD "MINERALS" AS USED HEREIN SHALL BE DEFINED IN THE BROADEST SENSE OF THE WORD AND SHALL INCLUDE, BUT NOT BE LIMITED TO OIL, GAS, OTHER HYDROCARBONS AND ALL OTHER MINERAL SUBSTANCES AND PRODUCTS, BOTH METALLIC AND NON-METALLIC, SOLID, LIQUID, OR GASEOUS), WHICH ARE UPON, IN, UNDER OR MAY BE PRODUCED FROM SAID REAL PROPERTY ALL SALT WATER (WATER CONTAINING OVER 10,000 P.P.M. T.D.S.) WHICH IS IN, UNDER OR MAY BE PRODUCED FROM SAID REAL PROPERTY; TOGETHER WITH THE SPECIFIC RIGHTS ENUMERATED AND MADE A PART OF THEREIN, ALL AS RESERVED BY TENNECO WEST, INC., A DELAWARE CORPORATION, IN DEED RECORDED AUGUST 31, 1988 IN BOOK 6158 PAGE 1098, OF OFFICIAL RECORDS.

PARCEL 36: (KRGW-3 UNIT B UNIT B9)

THAT PORTION OF THE NORTHEAST QUARTER OF SECTION 22, TOWNSHIP 30 SOUTH, RANGE 25 EAST, MOUNT DIABLO MERIDIAN, IN THE UNINCORPORATED AREA OF THE COUNTY OF KERN, STATE OF CALIFORNIA, ACCORDING TO THE OFFICIAL PLAT THEREOF, LYING NORTHEASTERLY OF THE NORTHEASTERLY LINE OF THE STATE HIGHWAY AS GRANTED TO THE STATE OF CALIFORNIA BY DEED RECORDED MARCH 24, 1967 IN BOOK 4037 PAGE 193, OF OFFICIAL RECORDS.

EXCEPT ALL OIL, GAS AND OTHER HYDROCARBONS AND ALL OTHER MINERALS OF WHATEVER KIND OR CHARACTER (ALL HEREIN COLLECTIVELY CALLED "MINERALS") NOW KNOWN TO EXIST OR HEREAFTER DISCOVERED (IT BEING INTENDED THAT THE WORD "MINERALS" AS USED HEREIN SHALL BE DEFINED IN THE BROADEST SENSE OF THE WORD AND SHALL INCLUDE, BUT NOT BE LIMITED TO OIL, GAS, OTHER HYDROCARBONS AND ALL OTHER MINERAL SUBSTANCES AND PRODUCTS, BOTH METALLIC AND NON-METALLIC, SOLID, LIQUID, OR GASEOUS), WHICH ARE UPON, IN, UNDER OR MAY BE PRODUCED FROM SAID REAL PROPERTY ALL SALT WATER (WATER CONTAINING OVER 10,000 P.P.M. T.D.S.) WHICH IS IN, UNDER OR MAY BE PRODUCED FROM SAID REAL PROPERTY; TOGETHER WITH THE SPECIFIC RIGHTS ENUMERATED AND MADE A PART OF THEREIN, ALL AS RESERVED BY TENNECO WEST, INC., A DELAWARE CORPORATION, IN DEED RECORDED AUGUST 31, 1988 IN BOOK 6158 PAGE 1098, OF OFFICIAL RECORDS.

PARCEL 37: (KRGW-3 UNIT B UNIT B10)

THAT PORTION OF SECTION 23, TOWNSHIP 30 SOUTH, RANGE 25 EAST, MOUNT DIABLO MERIDIAN, IN THE UNINCORPORATED AREA OF THE COUNTY OF KERN, STATE OF CALIFORNIA, ACCORDING TO THE OFFICIAL PLAT THEREOF, LYING NORTHEASTERLY OF THE NORTHEASTERLY LINE OF THE STATE HIGHWAY AS GRANTED TO THE STATE OF CALIFORNIA BY DEED RECORDED MARCH 24, 1967 IN BOOK 4037 PAGE 193, OF OFFICIAL RECORDS.

EXCEPT ALL THAT PORTION THEREOF LYING SOUTHERLY OF THE NORTHERLY LINE OF PARCEL 2 AS DESCRIBED IN THE DEED TO THE CITY OF BAKERSFIELD, RECORDED DECEMBER 30, 1976 IN BOOK 4999 PAGE 436, OFFICIAL RECORDS, SAID LINE BEING DESCRIBED AS Page 19 Order No. 696028

## DESCRIPTION

BEGINNING AT A POINT ON THE NORTHEASTERLY BOUNDARY LINE OF THE STATE HIGHWAY REFERRED TO ABOVE, AT "THE EAST-WEST CENTERLINE OF SAID SECTION 23; THENCE ALONG SAID CENTERLINE SOUTH 88° 41' 55" EAST, 2790.38 FEET; THENCE NORTH 55° 19' 28" EAST, 330.00 FEET; THENCE NORTH 74° 21' 35" EAST, 450.00 FEET, MORE OR LESS, TO THE EAST LINE OF SAID SECTION 23."

ALSO EXCEPT ALL OIL, GAS AND OTHER HYDROCARBONS AND ALL OTHER MINERALS OF WHATEVER KIND OR CHARACTER (ALL HEREIN COLLECTIVELY CALLED "MINERALS") NOW KNOWN TO EXIST OR HEREAFTER DISCOVERED (IT BEING INTENDED THAT THE WORD "MINERALS" AS USED HEREIN SHALL BE DEFINED IN THE BROADEST SENSE OF THE WORD AND SHALL INCLUDE, BUT NOT BE LIMITED TO OIL, GAS, OTHER HYDROCARBONS AND ALL OTHER MINERAL SUBSTANCES AND PRODUCTS, BOTH METALLIC AND NON-METALLIC, SOLID, LIQUID, OR GASEOUS), WHICH ARE UPON, IN, UNDER OR MAY BE PRODUCED FROM SAID REAL PROPERTY ALL SALT WATER (WATER CONTAINING OVER 10,000 P.P.M. T.D.S.) WHICH IS IN, UNDER OR MAY BE PRODUCED FROM SAID REAL PROPERTY; TOGETHER WITH THE SPECIFIC RIGHTS ENUMERATED AND MADE A PART OF THEREIN, ALL AS RESERVED BY TENNECO WEST, INC., A DELAWARE CORPORATION, IN DEED RECORDED AUGUST 31, 1988 IN BOOK 6158 PAGE 1098, OF OFFICIAL RECORDS.

PARCEL 38: (KRGW-5 UNIT A)

THAT PORTION OF THE SOUTH HALF OF SECTION 23, TOWNSHIP 30 SOUTH, RANGE 25 EAST, MOUNT DIABLO MERIDIAN, IN THE UNINCORPORATED AREA OF THE COUNTY OF KERN, STATE OF CALIFORNIA, ACCORDING TO THE OFFICIAL PLAT THEREOF, LYING NORTHEASTERLY OF THE NORTHEASTERLY LINE OF THE STATE HIGHWAY DESCRIBED THEREIN AS PARCEL 2 CONVEYED TO THE STATE OF CALIFORNIA BY DEED RECORDED MARCH 24, 1967 IN BOOK 4037 PAGE 193, OF OFFICIAL RECORDS.

EXCEPT THAT PORTION CONVEYED TO THE STATE OF CALIFORNIA BY DEED RECORDED MARCH 24, 1964 IN BOOK 4037 PAGE 193, OF OFFICIAL RECORDS, DESCRIBED THEREIN AS PARCEL 1.

ALSO EXCEPT THAT PORTION CONVEYED TO THE CITY OF BAKERSFIELD, A MUNICIPAL CORPORATION, BY DEED RECORDED DECEMBER 30, 1976 IN BOOK 4999 PAGE 436, OF OFFICIAL RECORDS.

ALSO EXCEPT ALL OIL, GAS AND OTHER HYDROCARBONS AND ALL OTHER MINERALS OF WHATEVER KIND OR CHARACTER (ALL HEREIN COLLECTIVELY CALLED "MINERALS") WHETHER NOW KNOWN TO EXIST OR HEREAFTER DISCOVERED (IT BEING INTENDED THAT THE WORD "MINERALS" AS USED HEREIN SHALL BE DEFINED IN THE BROADEST SENSE OF THE WORD AND SHALL INCLUDE, BUT NOT BE LIMITED TO, OIL, GAS, OTHER HYDROCARBONS AND ALL OTHER MINERAL SUBSTANCES AND PRODUCTS, BOTH METALLIC AND NON-METALLIC, SOLID, LIQUID, OR GASEOUS), WHICH ARE UPON, IN, UNDER OR MAY BE PRODUCED FROM SAID REAL PROPERTY; ALL SALT WATER (WATER CONTAINING OVER 10,000 P.P.M. T.D.S.) WHICH IS IN, UNDER OR MAY BE PRODUCED FROM SAID REAL PROPERTY, TOGETHER WITH THE SPECIFIC RIGHTS ENUMERATED AND MADE A PART OF THEREIN, ALL AS RESERVED BY TENNECO WEST, INC., A DELAWARE CORPORATION, IN DEED RECORDED AUGUST 31, 1988, IN BOOK 6158 PAGE 1098, OF OFFICIAL RECORDS.

PARCEL 39: (KRGW-7 UNIT A)

THAT PORTION OF THE WEST HALF AND THE SOUTHEAST QUARTER OF SECTION 25, TOWNSHIP 30 SOUTH, RANGE 25 EAST, MOUNT DIABLO MERIDIAN, IN THE UNINCORPORATED AREA OF THE COUNTY OF KERN, STATE OF CALIFORNIA, ACCORDING TO THE OFFICIAL PLAT THEREOF, LYING SOUTHERLY AND SOUTHWESTERLY OF THE SOUTHWESTERLY BOUNDARY OF THAT CERTAIN Page 20 Order No. 696028

# DESCRIPTION

PARCEL CONVEYED TO THE STATE OF CALIFORNIA FOR THE PURPOSES OF A FREEWAY RECORDED MARCH 24, 1967 IN BOOK 4037 PAGE 193, OF OFFICIAL RECORDS.

EXCEPT ALL OIL, GAS AND OTHER HYDROCARBONS AND ALL OTHER MINERALS OF WHATEVER KIND OR CHARACTER (ALL HEREIN COLLECTIVELY CALLED "MINERALS") WHETHER NOW KNOWN TO EXIST OR HEREAFTER DISCOVERED (IT BEING INTENDED THAT THE WORD "MINERALS" AS USED HEREIN SHALL BE DEFINED IN THE BROADEST SENSE OF THE WORD AND SHALL INCLUDE, BUT NOT BE LIMITED TO, OIL, GAS, OTHER HYDROCARBONS AND ALL OTHER MINERAL SUBSTANCES AND PRODUCTS, BOTH METALLIC AND NON-METALLIC, SOLID, LIQUID, OR GASEOUS), WHICH ARE UPON, IN, UNDER OR MAY BE PRODUCED FROM SAID REAL PROPERTY; ALL SALT WATER (WATER CONTAINING OVER 10,000 P.P.M. T.D.S.) WHICH IS IN, UNDER OR MAY BE PRODUCED FROM SAID REAL PROPERTY, TOGETHER WITH THE SPECIFIC RIGHTS ENUMERATED AND MADE A PART OF THEREIN, ALL AS RESERVED BY TENNECO WEST, INC., A DELAWARE CORPORATION, IN DEED RECORDED AUGUST 31, 1988, IN BOOK 6158 PAGE 1098, OF OFFICIAL RECORDS.

PARCEL 40: (KRGW-7 UNIT B)

THAT PORTION OF SECTION 36, TOWNSHIP 30 SOUTH, RANGE 25 EAST, MOUNT DIABLO MERIDIAN, IN THE UNINCORPORATED AREA OF THE COUNTY OF KERN, STATE OF CALIFORNIA, ACCORDING TO THE OFFICIAL PLAT THEREOF, LYING SOUTHWESTERLY OF THE SOUTHWESTERLY BOUNDARY OF THAT CERTAIN PARCEL CONVEYED TO THE STATE OF CALIFORNIA FOR THE PURPOSES OF A FREEWAY RECORDED MARCH 24, 1967 IN BOOK 4037 PAGE 193, OF OFFICIAL RECORDS.

EXCEPT THE WEST HALF OF THE SOUTHWEST QUARTER OF THE SOUTHWEST QUARTER OF SAID SECTION 36.

EXCEPT ALL OIL, GAS AND OTHER HYDROCARBONS AND ALL OTHER MINERALS OF WHATEVER KIND OR CHARACTER (ALL HEREIN COLLECTIVELY CALLED "MINERALS") WHETHER NOW KNOWN TO EXIST OR HEREAFTER DISCOVERED (IT BEING INTENDED THAT THE WORD "MINERALS" AS USED HEREIN SHALL BE DEFINED IN THE BROADEST SENSE OF THE WORD AND SHALL INCLUDE, BUT NOT BE LIMITED TO, OIL, GAS, OTHER HYDROCARBONS AND ALL OTHER MINERAL SUBSTANCES AND PRODUCTS, BOTH METALLIC AND NON-METALLIC, SOLID, LIQUID, OR GASEOUS), WHICH ARE UPON, IN, UNDER OR MAY BE PRODUCED FROM SAID REAL PROPERTY; ALL SALT WATER (WATER CONTAINING OVER 10,000 P.P.M. T.D.S.) WHICH IS IN, UNDER OR MAY BE PRODUCED FROM SAID REAL PROPERTY, TOGETHER WITH THE SPECIFIC RIGHTS ENUMERATED AND MADE A PART OF THEREIN, ALL AS RESERVED BY TENNECO WEST, INC., A DELAWARE CORPORATION, IN DEED RECORDED AUGUST 31, 1988, IN BOOK 6158 PAGE 1098, OF OFFICIAL RECORDS.

PARCEL 41: (KRGW-9 UNIT A)

THAT PORTION OF THE NORTHWEST QUARTER OF SECTION 31, TOWNSHIP 30 SOUTH, RANGE 26 EAST, MOUNT DIABLO MERIDIAN, IN THE UNINCORPORATED AREA, OF THE COUNTY OF KERN, STATE OF CALIFORNIA, ACCORDING TO THE OFFICIAL PLAT THEREOF, LYING SOUTH WESTERLY OF THE SOUTH-WESTERLY LINE OF THE STATE HIGHWAY AS GRANTED TO THE STATE OF CALIFORNIA, BY DEED RECORDED MARCH 24, 1967 IN BOOK 4037 PAGE 193, OF OFFICIAL RECORDS.

EXCEPT ALL OIL, GAS, AND OTHER HYDROCARBONS, AND ALL OTHER MINERALS OF WHATEVER KIND OR CHARACTER (ALL HEREIN COLLECTIVELY CALLED "MINERALS") NOW KNOWN TO EXIST OR HEREAFTER DISCOVERED (IT BEING INTENDED THAT THE WORD "MINERALS" AS USED HEREIN SHALL BE DEFINED IN THE BROADEST SENSE OF THE WORD AND SHALL INCLUDE, BUT NOT BE LIMITED TO OIL, GAS, OTHER HYDROCARBONS, AND ALL OTHER MINERAL SUBSTANCES Page 21 Order No. 696028

# DESCRIPTION

AND PRODUCTS, BOTH METALLIC AND NON METALLIC, SOLID, LIQUID, OR GASEOUS) WHICH ARE UPON, IN, UNDER, OR MAY BE PRODUCED FROM SAID REAL PROPERTY; ALL SALT WATER (WATER CONTAINING OVER 10,000 P.P.M., T.D.S.) WHICH IS IN, UNDER, OR MAY BE PRODUCED FROM SAID REAL PROPERTY, TOGETHER WITH THE SPECIFIC RIGHTS ENUMERATED AND MADE A PART OF THEREIN, ALL AS RESERVED BY TENNECO WEST, INC., A DELAWARE CORPORATION, IN DEED RECORDED AUGUST 31, 1988 IN BOOK 6158 PAGE 1098, OF OFFICIAL RECORDS.

PARCEL 42: (KRGW-11 UNIT A UNIT A1)

ALL OF SECTION 28, TOWNSHIP 30 SOUTH, RANGE 26 EAST, MOUNT DIABLO MERIDIAN, IN THE UNINCORPORATED AREA OF THE COUNTY OF KERN, STATE OF CALIFORNIA, ACCORDING TO THE OFFICIAL PLAT THEREOF.

EXCEPT THE NORTHWEST QUARTER, THE NORTHWEST QUARTER OF THE SOUTHWEST QUARTER, THE NORTHWEST QUARTER OF THE NORTHWEST QUARTER OF THE SOUTHWEST QUARTER AND THE NORTHWEST QUARTER OF THE SOUTHWEST QUARTER OF SAID SECTION.

ALSO EXCEPT ALL OIL, GAS AND OTHER HYDROCARBONS AND ALL OTHER MINERALS OF WHATEVER KIND OR CHARACTER (ALL HEREIN COLLECTIVELY CALLED "MINERALS") NOW KNOWN TO EXIST OR HEREAFTER DISCOVERED (IT BEING INTENDED THAT THE WORD "MINERALS" AS USED HEREIN SHALL BE DEFINED IN THE BROADEST SENSE OF THE WORD AND SHALL INCLUDE, BUT NOT BE LIMITED TO OIL, GAS, OTHER HYDROCARBONS AND ALL OTHER MINERAL SUBSTANCES AND PRODUCTS, BOTH METALLIC AND NON-METALLIC, SOLID, LIQUID, OR GASEOUS), WHICH ARE UPON, IN, UNDER OR MAY BE PRODUCED FROM SAID REAL PROPERTY ALL SALT WATER (WATER CONTAINING OVER 10,000 P.P.M. T.D.S.) WHICH IS IN, UNDER OR MAY BE PRODUCED FROM SAID REAL PROPERTY; TOGETHER WITH THE SPECIFIC RIGHTS ENUMERATED AND MADE A PART OF THEREIN, ALL AS RESERVED BY TENNECO WEST, INC., A DELAWARE CORPORATION, IN DEED RECORDED AUGUST 31, 1988 IN BOOK 6158 PAGE 1098, OF OFFICIAL RECORDS.

PARCEL 43: (KRGW-11 UNIT A UNIT A2)

THAT PORTION OF THE NORTH HALF OF SECTION 31, TOWNSHIP 30 SOUTH, RANGE 26 EAST, MOUNT DIABLO MERIDIAN, IN THE UNINCORPORATED AREA OF THE COUNTY OF KERN, STATE OF CALIFORNIA, ACCORDING TO THE OFFICIAL PLAT THEREOF LYING NORTHEASTERLY OF THE NORTHEASTERLY LINE OF THE STATE HIGHWAY CONVEYED TO THE STATE OF CALIFORNIA BY DEED RECORDED MARCH 24, 1967 IN BOOK 4037 PAGE 193, OF OFFICIAL RECORDS.

EXCEPT THE NORTHEAST QUARTER OF THE NORTHWEST QUARTER OF THE NORTHWEST QUARTER, THE NORTHEAST QUARTER OF THE NORTHWEST QUARTER, THE NORTHEAST QUARTER OF THE SOUTHEAST QUARTER OF THE NORTHWEST QUARTER, THE NORTHWEST QUARTER OF THE NORTHEAST QUARTER, THE NORTHEAST QUARTER OF THE NORTHEAST QUARTER AND THE NORTH HALF OF THE SOUTH HALF OF THE NORTHEAST QUARTER OF SAID SECTION.

ALSO EXCEPT ALL OIL, GAS AND OTHER HYDROCARBONS AND ALL OTHER MINERALS OF WHATEVER KIND OR CHARACTER (ALL HEREIN COLLECTIVELY CALLED "MINERALS") NOW KNOWN TO EXIST OR HEREAFTER DISCOVERED (IT BEING INTENDED THAT THE WORD "MINERALS" AS USED HEREIN SHALL BE DEFINED IN THE BROADEST SENSE OF THE WORD AND SHALL INCLUDE, BUT NOT BE LIMITED TO OIL, GAS, OTHER HYDROCARBONS AND ALL OTHER MINERAL SUBSTANCES AND PRODUCTS, BOTH METALLIC AND NON-METALLIC, SOLID, LIQUID, OR GASEOUS), WHICH ARE UPON, IN, UNDER OR MAY BE PRODUCED FROM SAID REAL PROPERTY ALL SALT WATER (WATER CONTAINING OVER 10,000 P.P.M. T.D.S.) WHICH IS IN, UNDER OR MAY BE PRODUCED FROM SAID REAL PROPERTY; TOGETHER WITH THE SPECIFIC Page 22 Order No. 696028

#### DESCRIPTION

RIGHTS ENUMERATED AND MADE A PART OF THEREIN, ALL AS RESERVED BY TENNECO WEST, INC., A DELAWARE CORPORATION, IN DEED RECORDED AUGUST 31, 1988 IN BOOK 6158 PAGE 1098, OF OFFICIAL RECORDS.

PARCEL 44: (KRGW-11 UNIT AUNIT A3)

ALL OF SECTION 32, TOWNSHIP 30 SOUTH, RANGE 26 EAST, MOUNT DIABLO MERIDIAN, IN THE UNINCORPORATED AREA OF THE COUNTY OF KERN, STATE OF CALIFORNIA, ACCORDING TO THE OFFICIAL PLAT THEREOF.

EXCEPT THE NORTH HALF OF THE NORTHWEST QUARTER, THE NORTH HALF OF THE SOUTH HALF OF THE NORTHWEST QUARTER, THE SOUTHWEST QUARTER OF THE NORTHWEST QUARTER OF THE NORTHEAST QUARTER, THE NORTH HALF OF THE NORTHWEST QUARTER OF THE NORTHEAST QUARTER AND THE NORTHWEST QUARTER OF THE NORTHEAST QUARTER OF THE NORTHEAST QUARTER OF SAID SECTION.

ALSO EXCEPT ALL OIL, GAS AND OTHER HYDROCARBONS AND ALL OTHER MINERALS OF WHATEVER KIND OR CHARACTER (ALL HEREIN COLLECTIVELY CALLED "MINERALS") NOW KNOWN TO EXIST OR HEREAFTER DISCOVERED (IT BEING INTENDED THAT THE WORD "MINERALS" AS USED HEREIN SHALL BE DEFINED IN THE BROADEST SENSE OF THE WORD AND SHALL INCLUDE, BUT NOT BE LIMITED TO OIL, GAS, OTHER HYDROCARBONS AND ALL OTHER MINERAL SUBSTANCES AND PRODUCTS, BOTH METALLIC AND NON-METALLIC, SOLID, LIQUID, OR GASEOUS), WHICH ARE UPON, IN, UNDER OR MAY BE PRODUCED FROM SAID REAL PROPERTY ALL SALT WATER (WATER CONTAINING OVER 10,000 P.P.M. T.D.S.) WHICH IS IN, UNDER OR MAY BE PRODUCED FROM SAID REAL PROPERTY; TOGETHER WITH THE SPECIFIC RIGHTS ENUMERATED AND MADE A PART OF THEREIN, ALL AS RESERVED BY TENNECO WEST, INC., A DELAWARE CORPORATION, IN DEED RECORDED AUGUST 31, 1988 IN BOOK 6158 PAGE 1098, OF OFFICIAL RECORDS.

PARCEL 45: (KRGW-11 UNIT A UNIT A4)

ALL OF SECTION 33, TOWNSHIP 30 SOUTH, RANGE 26 EAST, MOUNT DIABLO MERIDIAN, IN THE UNINCORPORATED AREA OF THE COUNTY OF KERN, STATE OF CALIFORNIA, ACCORDING TO THE OFFICIAL PLAT THEREOF.

EXCEPT ALL OIL, GAS AND OTHER HYDROCARBONS AND ALL OTHER MINERALS OF WHATEVER KIND OR CHARACTER (ALL HEREIN COLLECTIVELY CALLED "MINERALS") NOW KNOWN TO EXIST OR HEREAFTER DISCOVERED (IT BEING INTENDED THAT THE WORD "MINERALS" AS USED HEREIN SHALL BE DEFINED IN THE BROADEST SENSE OF THE WORD AND SHALL INCLUDE, BUT NOT BE LIMITED TO OIL, GAS, OTHER HYDROCARBONS AND ALL OTHER MINERAL SUBSTANCES AND PRODUCTS, BOTH METALLIC AND NON-METALLIC, SOLID, LIQUID, OR GASEOUS), WHICH ARE UPON, IN, UNDER OR MAY BE PRODUCED FROM SAID REAL PROPERTY ALL SALT WATER (WATER CONTAINING OVER 10,000 P.P.M. T.D.S.) WHICH IS IN, UNDER OR MAY BE PRODUCED FROM SAID REAL PROPERTY; TOGETHER WITH THE SPECIFIC RIGHTS ENUMERATED AND MADE A PART OF THEREIN, ALL AS RESERVED BY TENNECO WEST, INC., A DELAWARE CORPORATION, IN DEED RECORDED AUGUST 31, 1988 IN BOOK 6158 PAGE 1098, OF OFFICIAL RECORDS.

PARCEL 46: (KRGW-13 UNIT A)

THAT PORTION OF SECTION 25, TOWNSHIP 30 SOUTH, RANGE 25 EAST, MOUNT DIABLO MERIDIAN, IN THE UNINCORPORATED AREA OF THE COUNTY OF KERN, STATE OF CALIFORNIA, ACCORDING TO THE OFFICIAL PLAT THEREOF, LYING NORTHEASTERLY OF THE NORTHEASTERLY LINE OF THE STATE HIGHWAY CONVEYED TO THE STATE OF CALIFORNIA BY DEED RECORDED Page 23 DESCRIPTION Order No. 696028 MARCH 24, 1967 IN BOOK 4037 PAGE 193, OF OFFICIAL RECORDS.

EXCEPT THE NORTHEAST QUARTER; THE NORTHEAST QUARTER OF THE SOUTHEAST QUARTER; THE NORTHEAST QUARTER OF THE NORTHWEST QUARTER OF THE SOUTHEAST QUARTER; AND THE NORTHEAST QUARTER OF THE SOUTHEAST QUARTER OF THE SOUTHEAST QUARTER OF SAID SECTION.

ALSO EXCEPT ALL OIL, GAS AND OTHER HYDROCARBONS AND ALL OTHER MINERALS OF WHATEVER KIND OR CHARACTER (ALL HEREIN COLLECTIVELY CALLED "MINERALS") NOW KNOWN TO EXIST OR HEREAFTER DISCOVERED (IT BEING INTENDED THAT THE WORD "MINERALS" AS USED HEREIN SHALL BE DEFINED IN THE BROADEST SENSE OF THE WORD AND SHALL INCLUDE, BUT NOT BE LIMITED TO OIL, GAS, OTHER HYDROCARBONS AND ALL OTHER MINERAL SUBSTANCES AND PRODUCTS, BOTH METALLIC AND NON-METALLIC, SOLID, LIQUID, OR GASEOUS), WHICH ARE UPON, IN, UNDER OR MAY BE PRODUCED FROM SAID REAL PROPERTY ALL SALT WATER (WATER CONTAINING OVER 10,000 P.P.M. T.D.S.) WHICH IS IN, UNDER OR MAY BE PRODUCED FROM SAID REAL PROPERTY; TOGETHER WITH THE SPECIFIC RIGHTS ENUMERATED AND MADE A PART OF THEREIN, ALL AS RESERVED BY TENNECO WEST, INC., A DELAWARE CORPORATION, IN DEED RECORDED AUGUST 31, 1988 IN BOOK 6158 PAGE 1098, OF OFFICIAL RECORDS.

PARCEL 47: (KRGW-13 UNIT B)

THAT PORTION OF SECTION 36, TOWNSHIP 30 SOUTH, RANGE 25 EAST, MOUNT DIABLO MERIDIAN, IN THE UNINCORPORATED AREA OF THE COUNTY OF KERN, STATE OF CALIFORNIA, ACCORDING TO THE OFFICIAL PLAT THEREOF, LYING NORTHEASTERLY OF THE NORTHEASTERLY LINE OF THE STATE HIGHWAY CONVEYED TO THE STATE OF CALIFORNIA BY DEED RECORDED MARCH 24, 1967 IN BOOK 4037 PAGE 193, OF OFFICIAL RECORDS.

EXCEPT ALL OIL, GAS AND OTHER HYDROCARBONS AND ALL OTHER MINERALS OF WHATEVER KIND OR CHARACTER (ALL HEREIN COLLECTIVELY CALLED "MINERALS") NOW KNOWN TO EXIST OR HEREAFTER DISCOVERED (IT BEING INTENDED THAT THE WORD "MINERALS" AS USED HEREIN SHALL BE DEFINED IN THE BROADEST SENSE OF THE WORD AND SHALL INCLUDE, BUT NOT BE LIMITED TO OIL, GAS, OTHER HYDROCARBONS AND ALL OTHER MINERAL SUBSTANCES AND PRODUCTS, BOTH METALLIC AND NON-METALLIC, SOLID, LIQUID, OR GASEOUS), WHICH ARE UPON, IN, UNDER OR MAY BE PRODUCED FROM SAID REAL PROPERTY ALL SALT WATER (WATER CONTAINING OVER 10,000 P.P.M. T.D.S.) WHICH IS IN, UNDER OR MAY BE PRODUCED FROM SAID REAL PROPERTY; TOGETHER WITH THE SPECIFIC RIGHTS ENUMERATED AND MADE A PART OF THEREIN, ALL AS RESERVED BY TENNECO WEST, INC., A DELAWARE CORPORATION, IN DEED RECORDED AUGUST 31, 1988 IN BOOK 6158 PAGE 1098, OF OFFICIAL RECORDS.

PARCEL 48: (KRGW-15 UNIT A UNIT A1)

THAT PORTION OF SECTION 24, TOWNSHIP 30 SOUTH, RANGE 25 EAST, MOUNT DIABLO MERIDIAN, IN THE UNINCORPORATED AREA OF THE COUNTY OF KERN, STATE OF CALIFORNIA, ACCORDING TO THE OFFICIAL PLAT THEREOF, LYING SOUTHERLY ON A LINE DESCRIBED AS FOLLOWS:

BEGINNING AT A POINT ON THE EAST LINE OF SAID SECTION 24, DISTANT THEREON SOUTH O0° 22' 38" EAST, 1526.351 FEET FROM THE NORTHEAST CORNER THEREOF, WHICH POINT LIES ON THE NORTHERLY BOUNDARY LINE OF THE KERN RIVER CANAL RIGHT OF WAY, AS HEREINAFTER DESCRIBED; THENCE ALONG SAID NORTHERLY BOUNDARY LINE, SOUTH 82° 29' 42" WEST, 1202.846 FEET TO THE WESTERLY TERMINUS OF THE CONCRETE LINED SECTION OF SAID CANAL; THENCE SOUTH 07° 30' 18" EAST, 100.00 FEET; THENCE ALONG THE SOUTHERLY BOUNDARY OF THE EARTHEN SECTION OF SAID CANAL, SOUTH 82° 29' 42" WEST, Page 24 Order No. 696028

## DESCRIPTION

2181.995 FEET; THENCE, LEAVING SAID BOUNDARY SOUTH 39° 25' 12" WEST, 876.787 FEET; THENCE SOUTH 77° 55' 12" WEST, 1400.00 FEET, MORE OR LESS, TO A POINT ON THE WEST LINE OF SAID SECTION 24, DISTANT THEREON 340.00 FEET SOUTHERLY OF THE WEST ONE-QUARTER CORNER THEREOF.

EXCEPT THAT PORTION OF SAID SECTION GRANTED TO THE STATE OF CALIFORNIA, FOR FREEWAY PURPOSES, BY DEED RECORDED MARCH 24, 1967 IN BOOK 4037 PAGE 193 OF OFFICIAL RECORDS, MORE PARTICULARLY DESCRIBED THEREIN.

ALSO EXCEPT ANY PORTION THEREOF LYING NORTHERLY OF THE SOUTHERLY LINE OF THE KERN RIVER CANAL.

ALSO EXCEPT THE SOUTHEAST QUARTER OF THE SOUTHEAST QUARTER AND THE SOUTHEAST QUARTER OF THE SOUTHWEST QUARTER OF THE SOUTHEAST QUARTER OF SAID SECTION 24.

ALSO EXCEPT ALL OIL, GAS AND OTHER HYDROCARBONS AND ALL OTHER MINERALS OF WHATEVER KIND OR CHARACTER (ALL HEREIN COLLECTIVELY CALLED "MINERALS") NOW KNOWN TO EXIST OR HEREAFTER DISCOVERED (IT BEING INTENDED THAT THE WORD "MINERALS" AS USED HEREIN SHALL BE DEFINED IN THE BROADEST SENSE OF THE WORD AND SHALL INCLUDE, BUT NOT BE LIMITED TO OIL, GAS, OTHER HYDROCARBONS AND ALL OTHER MINERAL SUBSTANCES AND PRODUCTS, BOTH METALLIC AND NON-METALLIC, SOLID, LIQUID, OR GASEOUS), WHICH ARE UPON, IN, UNDER OR MAY BE PRODUCED FROM SAID REAL PROPERTY ALL SALT WATER (WATER CONTAINING OVER 10,000 P.P.M. T.D.S.) WHICH IS IN, UNDER OR MAY BE PRODUCED FROM SAID REAL PROPERTY; TOGETHER WITH THE SPECIFIC RIGHTS ENUMERATED AND MADE A PART OF THEREIN, ALL AS RESERVED BY TENNECO WEST, INC., A DELAWARE CORPORATION, IN DEED RECORDED AUGUST 31, 1988 IN BOOK 6158 PAGE 1098, OF OFFICIAL RECORDS.

PARCEL 49: (KRGW-15 UNIT A UNIT A3)

ALL THAT PORTION OF SECTION 19, TOWNSHIP 30 SOUTH, RANGE 26 EAST, MOUNT DIABLO MERIDIAN, IN THE UNINCORPORATED AREA OF THE COUNTY OF KERN, STATE OF CALIFORNIA, ACCORDING TO THE OFFICIAL PLAT THEREOF, LYING SOUTHERLY OF THE SOUTHERLY LINE OF THE KERN RIVER CANAL AS SAID CANAL IS DESCRIBED IN DEED RECORDED DECEMBER 30, 1976 IN BOOK 4999 PAGE 431 OF OFFICIAL RECORDS.

EXCEPT THE SOUTH HALF OF THE SOUTH HALF OF THE SOUTH HALF AND THE NORTHWEST QUARTER OF THE SOUTHWEST QUARTER OF SAID SECTION 19.

ALSO EXCEPT ALL OIL, GAS AND OTHER HYDROCARBONS AND ALL OTHER MINERALS OF WHATEVER KIND OR CHARACTER (ALL HEREIN COLLECTIVELY CALLED "MINERALS") NOW KNOWN TO EXIST OR HEREAFTER DISCOVERED (IT BEING INTENDED THAT THE WORD "MINERALS" AS USED HEREIN SHALL BE DEFINED IN THE BROADEST SENSE OF THE WORD AND SHALL INCLUDE, BUT NOT BE LIMITED TO OIL, GAS, OTHER HYDROCARBONS AND ALL OTHER MINERAL SUBSTANCES AND PRODUCTS, BOTH METALLIC AND NON-METALLIC, SOLID, LIQUID, OR GASEOUS), WHICH ARE UPON, IN, UNDER OR MAY BE PRODUCED FROM SAID REAL PROPERTY ALL SALT WATER (WATER CONTAINING OVER 10,000 P.P.M. T.D.S.) WHICH IS IN, UNDER OR MAY BE PRODUCED FROM SAID REAL PROPERTY; TOGETHER WITH THE SPECIFIC RIGHTS ENUMERATED AND MADE A PART OF THEREIN, ALL AS RESERVED BY TENNECO WEST, INC., A DELAWARE CORPORATION, IN DEED RECORDED AUGUST 31, 1988 IN BOOK 6158 PAGE 1098, OF OFFICIAL RECORDS.

PARCEL 50: (KRGW-15 UNIT A UNIT A4)

ALL THAT PORTION OF SECTION 20, TOWNSHIP 30 SOUTH, RANGE 26 EAST, MOUNT DIABLO

Page 25 Order No. 696028

#### DESCRIPTION

MERIDIAN, IN THE UNINCORPORATED AREA OF THE COUNTY OF KERN, STATE OF CALIFORNIA, ACCORDING TO THE OFFICIAL PLAT THEREOF, LYING SOUTHERLY OF THE SOUTHERLY LINE OF THE KERN RIVER CANAL AS SAID CANAL IS DESCRIBED IN DEED RECORDED DECEMBER 30, 1976 IN BOOK 4999 PAGE 431 OF OFFICIAL RECORDS.

EXCEPT THE SOUTH HALF OF THE SOUTHEAST QUARTER, THE SOUTHEAST QUARTER OF THE NORTHWEST QUARTER OF THE SOUTHEAST QUARTER, THE SOUTH HALF OF THE NORTHEAST QUARTER OF THE SOUTHEAST QUARTER, THE SOUTH HALF OF THE SOUTH HALF OF THE SOUTHWEST QUARTER, THE NORTH HALF OF THE SOUTHEAST QUARTER OF THE SOUTHWEST QUARTER AND THE NORTHEAST QUARTER OF THE SOUTHWEST QUARTER OF THE SOUTHWEST OF SAID SECTION 20.

ALSO EXCEPT ALL OIL, GAS AND OTHER HYDROCARBONS AND ALL OTHER MINERALS OF WHATEVER KIND OR CHARACTER (ALL HEREIN COLLECTIVELY CALLED "MINERALS") NOW KNOWN TO EXIST OR HEREAFTER DISCOVERED (IT BEING INTENDED THAT THE WORD "MINERALS" AS USED HEREIN SHALL BE DEFINED IN THE BROADEST SENSE OF THE WORD AND SHALL INCLUDE, BUT NOT BE LIMITED TO OIL, GAS, OTHER HYDROCARBONS AND ALL OTHER MINERAL SUBSTANCES AND PRODUCTS, BOTH METALLIC AND NON-METALLIC, SOLID, LIQUID, OR GASEOUS), WHICH ARE UPON, IN, UNDER OR MAY BE PRODUCED FROM SAID REAL PROPERTY ALL SALT WATER (WATER CONTAINING OVER 10,000 P.P.M. T.D.S.) WHICH IS IN, UNDER OR MAY BE PRODUCED FROM SAID REAL PROPERTY; TOGETHER WITH THE SPECIFIC RIGHTS ENUMERATED AND MADE A PART OF THEREIN, ALL AS RESERVED BY TENNECO WEST, INC., A DELAWARE CORPORATION, IN DEED RECORDED AUGUST 31, 1988 IN BOOK 6158 PAGE 1098, OF OFFICIAL RECORDS.

PARCEL 51: (KRGW 15 UNIT A UNIT A2

ALL THAT PORTION OF SECTION 17, TOWNSHIP 30 SOUTH, RANGE 26 EAST, MOUNT DIABLO MERIDIAN, IN THE UNINCORPORATED AREA OF THE COUNTY OF KERN, STATE OF CALIFORNIA, ACCORDING TO THE OFFICIAL PLAT THEREOF, LYING SOUTHERLY OF THE SOUTHERLY LINE OF THE KERN RIVER CANAL AS SAID CANAL IS DESCRIBED IN GRANT DEED RECORDED DECEMBER 30, 1976 IN BOOK 4999 PAGE 431 OF OFFICIAL RECORDS.

EXCEPT ALL OIL, GAS AND OTHER HYDROCARBONS AND ALL OTHER MINERALS OF WHATEVER KIND OR CHARACTER (ALL HEREIN COLLECTIVELY CALLED "MINERALS") NOW KNOWN TO EXIST OR HEREAFTER DISCOVERED (IT BEING INTENDED THAT THE WORD "MINERALS" AS USED HEREIN SHALL BE DEFINED IN THE BROADEST SENSE OF THE WORD AND SHALL INCLUDE, BUT NOT BE LIMITED TO OIL, GAS, OTHER HYDROCARBONS AND ALL OTHER MINERAL SUBSTANCES AND PRODUCTS, BOTH METALLIC AND NON-METALLIC, SOLID, LIQUID, OR GASEOUS), WHICH ARE UPON, IN, UNDER OR MAY BE PRODUCED FROM SAID REAL PROPERTY ALL SALT WATER (WATER CONTAINING OVER 10,000 P.P.M. T.D.S.) WHICH IS IN, UNDER OR MAY BE PRODUCED FROM SAID REAL PROPERTY; TOGETHER WITH THE SPECIFIC RIGHTS ENUMERATED AND MADE A PART OF THEREIN, ALL AS RESERVED BY TENNECO WEST, INC., A DELAWARE CORPORATION, IN DEED RECORDED AUGUST 31, 1988 IN BOOK 6158 PAGE 1098, OF OFFICIAL RECORDS.

PARCEL 52: (KRGW-17 UNIT A UNIT A1)

SECTION 13, TOWNSHIP 30 SOUTH, RANGE 25 EAST, MOUNT DIABLO MERIDIAN, IN THE UNINCORPORATED AREA OF THE COUNTY OF KERN, STATE OF CALIFORNIA, ACCORDING TO THE OFFICIAL PLAT THEREOF.

EXCEPT THE SOUTH HALF OF THE SOUTHEAST QUARTER OF SAID SECTION 13.

ALSO EXCEPT THE SOUTH 1000 FEET OF THE WEST 1000 FEET OF THE SOUTHWEST QUARTER

Page 26 Order No. 696028

## DESCRIPTION

OF THE NORTHWEST QUARTER OF SAID SECTION 13, CONTAINING AN AREA, AFTER SAID EXCEPTION, OF 540 ACRES, MORE OR LESS.

ALSO EXCEPT ALL OIL, GAS AND OTHER HYDROCARBONS AND ALL OTHER MINERALS OF WHATEVER KIND OR CHARACTER (ALL HEREIN COLLECTIVELY CALLED "MINERALS") NOW KNOWN TO EXIST OR HEREAFTER DISCOVERED (IT BEING INTENDED THAT THE WORD "MINERALS" AS USED HEREIN SHALL BE DEFINED IN THE BROADEST SENSE OF THE WORD AND SHALL INCLUDE, BUT NOT BE LIMITED TO OIL, GAS, OTHER HYDROCARBONS AND ALL OTHER MINERAL SUBSTANCES AND PRODUCTS, BOTH METALLIC AND NON-METALLIC, SOLID, LIQUID, OR GASEOUS), WHICH ARE UPON, IN, UNDER OR MAY BE PRODUCED FROM SAID REAL PROPERTY ALL SALT WATER (WATER CONTAINING OVER 10,000 P.P.M. T.D.S.) WHICH IS IN, UNDER OR MAY BE PRODUCED FROM SAID REAL PROPERTY; TOGETHER WITH THE SPECIFIC RIGHTS ENUMERATED AND MADE A PART OF THEREIN, ALL AS RESERVED BY TENNECO WEST, INC., A DELAWARE CORPORATION, IN DEED RECORDED AUGUST 31, 1988 IN BOOK 6158 PAGE 1098, OF OFFICIAL RECORDS.

PARCEL 53: (KRGW 17 UNIT A UNIT A2)

THE NORTHWEST QUARTER OF THE NORTHWEST QUARTER, AND THE WEST HALF OF THE WEST HALF OF THE NORTHEAST QUARTER OF THE NORTHWEST QUARTER OF SECTION 24, TOWNSHIP 30 SOUTH, RANGE 25 EAST, MOUNT DIABLO MERIDIAN, IN THE UNINCORPORATED AREA OF THE COUNTY OF KERN, STATE OF CALIFORNIA, ACCORDING TO THE OFFICIAL PLAT THEREOF, CONTAINING AN AREA OF 50 ACRES, MORE OR LESS.

EXCEPT ALL OIL, GAS AND OTHER HYDROCARBONS AND ALL OTHER MINERALS OF WHATEVER KIND OR CHARACTER (ALL HEREIN COLLECTIVELY CALLED "MINERALS") NOW KNOWN TO EXIST OR HEREAFTER DISCOVERED (IT BEING INTENDED THAT THE WORD "MINERALS" AS USED HEREIN SHALL BE DEFINED IN THE BROADEST SENSE OF THE WORD AND SHALL INCLUDE, BUT NOT BE LIMITED TO OIL, GAS, OTHER HYDROCARBONS AND ALL OTHER MINERAL SUBSTANCES AND PRODUCTS, BOTH METALLIC AND NON-METALLIC, SOLID, LIQUID, OR GASEOUS), WHICH ARE UPON, IN, UNDER OR MAY BE PRODUCED FROM SAID REAL PROPERTY ALL SALT WATER (WATER CONTAINING OVER 10,000 P.P.M. T.D.S.) WHICH IS IN, UNDER OR MAY BE PRODUCED FROM SAID REAL PROPERTY; TOGETHER WITH THE SPECIFIC RIGHTS ENUMERATED AND MADE A PART OF THEREIN, ALL AS RESERVED BY TENNECO WEST, INC., A DELAWARE CORPORATION, IN DEED RECORDED AUGUST 31, 1988 IN BOOK 6158 PAGE 1098, OF OFFICIAL RECORDS.

PARCEL 54: (KRGW-17 UNIT A UNIT A3)

THE NORTH HALF OF SECTION 18, TOWNSHIP 30 SOUTH, RANGE 26 EAST, MOUNT DIABLO MERIDIAN, IN THE UNINCORPORATED AREA OF THE COUNTY OF KERN, STATE OF CALIFORNIA, ACCORDING TO THE OFFICIAL PLAT THEREOF.

EXCEPT THEREFROM THE EASTERLY 1700 FEET OF THE SOUTH HALF OF THE SOUTH HALF OF THE NORTHWEST QUARTER; THE SOUTH HALF OF THE SOUTH HALF OF THE NORTHEAST QUARTER; THE EASTERLY 900 FEET OF THE NORTHEAST QUARTER OF THE NORTHEAST QUARTER; AND THE EASTERLY 900 FEET OF THE NORTH HALF OF THE SOUTHEAST QUARTER; AND THE EASTERLY 900 FEET OF THE NORTH HALF OF THE SOUTHEAST THE NORTHEAST QUARTER OF SAID SECTION 18, CONTAINING AN AREA, AFTER SAID EXCEPTION, OF 222 ACRES, MORE OR LESS.

ALSO EXCEPT ALL OIL, GAS AND OTHER HYDROCARBONS AND ALL OTHER MINERALS OF WHATEVER KIND OR CHARACTER (ALL HEREIN COLLECTIVELY CALLED "MINERALS") NOW KNOWN TO EXIST OR HEREAFTER DISCOVERED (IT BEING INTENDED THAT THE WORD "MINERALS" AS USED HEREIN SHALL BE DEFINED IN THE BROADEST SENSE OF THE WORD AND SHALL INCLUDE, BUT NOT BE LIMITED TO OIL, GAS, OTHER HYDROCARBONS AND ALL OTHER Page 27 Order No. 696028

# DESCRIPTION

MINERAL SUBSTANCES AND PRODUCTS, BOTH METALLIC AND NON-METALLIC, SOLID, LIQUID, OR GASEOUS), WHICH ARE UPON, IN, UNDER OR MAY BE PRODUCED FROM SAID REAL PROPERTY ALL SALT WATER (WATER CONTAINING OVER 10,000 P.P.M. T.D.S.) WHICH IS IN, UNDER OR MAY BE PRODUCED FROM SAID REAL PROPERTY; TOGETHER WITH THE SPECIFIC RIGHTS ENUMERATED AND MADE A PART OF THEREIN, ALL AS RESERVED BY TENNECO WEST, INC., A DELAWARE CORPORATION, IN DEED RECORDED AUGUST 31, 1988 IN BOOK 6158 PAGE 1098, OF OFFICIAL RECORDS.

PARCEL 55: (KRGW-19 UNIT A UNIT A1 AND UNIT B)

THE SOUTH HALF OF SECTION 1, TOWNSHIP 30 SOUTH, RANGE 25 EAST, MOUNT DIABLO MERIDIAN, IN THE UNINCORPORATED AREA OF THE COUNTY OF KERN, STATE OF CALIFORNIA, ACCORDING TO THE OFFICIAL PLAT THEREOF.

EXCEPT THAT PORTION CONVEYED TO THE KERN COUNTY WATER AGENCY, A POLITICAL SUBDIVISION OF THE STATE OF CALIFORNIA, FOR THE CROSS-VALLEY CANAL BY FINAL ORDER OF CONDEMNATION, SUPERIOR COURT, KERN COUNTY, CASE NUMBER 126302, A CERTIFIED COPY THEREOF WAS RECORDED DECEMBER 1, 1981 IN BOOK 5421 PAGE 1531 OF OFFICIAL RECORDS.

ALSO EXCEPT ALL OIL, GAS AND OTHER HYDROCARBONS AND ALL OTHER MINERALS OF WHATEVER KIND OR CHARACTER (ALL HEREIN COLLECTIVELY CALLED "MINERALS") NOW KNOWN TO EXIST OR HEREAFTER DISCOVERED (IT BEING INTENDED THAT THE WORD "MINERALS" AS USED HEREIN SHALL BE DEFINED IN THE BROADEST SENSE OF THE WORD AND SHALL INCLUDE, BUT NOT BE LIMITED TO OIL, GAS, OTHER HYDROCARBONS AND ALL OTHER MINERAL SUBSTANCES AND PRODUCTS, BOTH METALLIC AND NON-METALLIC, SOLID, LIQUID, OR GASEOUS), WHICH ARE UPON, IN, UNDER OR MAY BE PRODUCED FROM SAID REAL PROPERTY ALL SALT WATER (WATER CONTAINING OVER 10,000 P.P.M. T.D.S.) WHICH IS IN, UNDER OR MAY BE PRODUCED FROM SAID REAL PROPERTY; TOGETHER WITH THE SPECIFIC RIGHTS ENUMERATED AND MADE A PART OF THEREIN, ALL AS RESERVED BY TENNECO WEST, INC., A DELAWARE CORPORATION, IN DEED RECORDED AUGUST 31, 1988 IN BOOK 6158 PAGE 1098, OF OFFICIAL RECORDS.

PARCEL 56: (KRGW-19 UNIT A UNIT A2)

SECTION 12, TOWNSHIP 30 SOUTH, RANGE 25 EAST, MOUNT DIABLO MERIDIAN, IN THE UNINCORPORATED AREA OF THE COUNTY OF KERN, STATE OF CALIFORNIA, ACCORDING TO THE OFFICIAL PLAT THEREOF.

EXCEPT THE SOUTH HALF OF THE SOUTHWEST QUARTER OF SAID SECTION, CONTAINING AN AREA, AFTER SAID EXCEPTION, OF 561 ACRES, MORE OR LESS.

ALSO EXCEPT ALL OIL, GAS AND OTHER HYDROCARBONS AND ALL OTHER MINERALS OF WHATEVER KIND OR CHARACTER (ALL HEREIN COLLECTIVELY CALLED "MINERALS") NOW KNOWN TO EXIST OR HEREAFTER DISCOVERED (IT BEING INTENDED THAT THE WORD "MINERALS" AS USED HEREIN SHALL BE DEFINED IN THE BROADEST SENSE OF THE WORD AND SHALL INCLUDE, BUT NOT BE LIMITED TO OIL, GAS, OTHER HYDROCARBONS AND ALL OTHER MINERAL SUBSTANCES AND PRODUCTS, BOTH METALLIC AND NON-METALLIC, SOLID, LIQUID, OR GASEOUS), WHICH ARE UPON, IN, UNDER OR MAY BE PRODUCED FROM SAID REAL PROPERTY ALL SALT WATER (WATER CONTAINING OVER 10,000 P.P.M. T.D.S.) WHICH IS IN, UNDER OR MAY BE PRODUCED FROM SAID REAL PROPERTY; TOGETHER WITH THE SPECIFIC RIGHTS ENUMERATED AND MADE A PART OF THEREIN, ALL AS RESERVED BY TENNECO WEST, INC., A DELAWARE CORPORATION, IN DEED RECORDED AUGUST 31, 1988 IN BOOK 6158 PAGE 1098, OF OFFICIAL RECORDS. Page 28 DESCRIPTION Order No. 696028 PARCEL 57: (KRGW-19 UNIT A UNIT A3)

THAT PORTION OF SECTION 7, TOWNSHIP 30 SOUTH, RANGE 26 EAST, MOUNT DIABLO MERIDIAN, IN THE UNINCORPORATED AREA OF THE COUNTY OF KERN, STATE OF CALIFORNIA, ACCORDING TO THE OFFICIAL PLAT THEREOF, LYING SOUTHWESTERLY OF THE SOUTHWESTERLY LINE OF THE SOUTHERN PACIFIC RAILROAD ASPHALTO BRANCH, AS GRANTED TO SOUTHERN PACIFIC RAILROAD COMPANY, A CORPORATION, BY DEED RECORDED OCTOBER 21, 1893 IN BOOK 47 PAGE 356 OF DEEDS, RECORDS OF SAID COUNTY.

EXCEPT ALL OIL, GAS AND OTHER HYDROCARBONS AND ALL OTHER MINERALS OF WHATEVER KIND OR CHARACTER (ALL HEREIN COLLECTIVELY CALLED "MINERALS") NOW KNOWN TO EXIST OR HEREAFTER DISCOVERED (IT BEING INTENDED THAT THE WORD "MINERALS" AS USED HEREIN SHALL BE DEFINED IN THE BROADEST SENSE OF THE WORD AND SHALL INCLUDE, BUT NOT BE LIMITED TO OIL, GAS, OTHER HYDROCARBONS AND ALL OTHER MINERAL SUBSTANCES AND PRODUCTS, BOTH METALLIC AND NON-METALLIC, SOLID, LIQUID, OR GASEOUS), WHICH ARE UPON, IN, UNDER OR MAY BE PRODUCED FROM SAID REAL PROPERTY ALL SALT WATER (WATER CONTAINING OVER 10,000 P.P.M. T.D.S.) WHICH IS IN, UNDER OR MAY BE PRODUCED FROM SAID REAL PROPERTY; TOGETHER WITH THE SPECIFIC RIGHTS ENUMERATED AND MADE A PART OF THEREIN, ALL AS RESERVED BY TENNECO WEST, INC., A DELAWARE CORPORATION, IN DEED RECORDED AUGUST 31, 1988 IN BOOK 6158 PAGE 1098, OF OFFICIAL RECORDS.

PARCEL 58: (KRGW-30 UNIT A AND UNIT B)

THAT PORTION OF THE SOUTH HALF OF SECTION 6, TOWNSHIP 30 SOUTH, RANGE 26 EAST, MOUNT DIABLO MERIDIAN, IN THE UNINCORPORATED AREA OF THE COUNTY OF KERN, STATE OF CALIFORNIA, ACCORDING TO THE OFFICIAL PLAT THEREOF, LYING SOUTHWESTERLY OF THE SOUTHWESTERLY LINE OF THE SOUTHERN PACIFIC ASPHALTO BRANCH AS GRANTED TO THE SOUTHERN PACIFIC RAILROAD COMPANY, A CORPORATION, BY DEED RECORDED OCTOBER 21, 1893 IN BOOK 47 PAGE 356 OF DEEDS.

EXCEPT THAT PORTION CONVEYED TO THE KERN COUNTY WATER AGENCY, A POLITICAL SUBDIVISION OF THE STATE OF CALIFORNIA, FOR THE CROSS-VALLEY CANAL BY FINAL ORDER OF CONDEMNATION, SUPERIOR COURT, KERN COUNTY, CASE NUMBER 126302, A CERTIFIED COPY THEREOF WAS RECORDED DECEMBER 1, 1981 IN BOOK 5421 PAGE 1531 OF OFFICIAL RECORDS.

ALSO EXCEPT ALL OIL, GAS AND OTHER HYDROCARBONS AND ALL OTHER MINERALS OF WHATEVER KIND OR CHARACTER (ALL HEREIN COLLECTIVELY CALLED "MINERALS") NOW KNOWN TO EXIST OR HEREAFTER DISCOVERED (IT BEING INTENDED THAT THE WORD "MINERALS" AS USED HEREIN SHALL BE DEFINED IN THE BROADEST SENSE OF THE WORD AND SHALL INCLUDE, BUT NOT BE LIMITED TO OIL, GAS, OTHER HYDROCARBONS AND ALL OTHER MINERAL SUBSTANCES AND PRODUCTS, BOTH METALLIC AND NON-METALLIC, SOLID, LIQUID, OR GASEOUS), WHICH ARE UPON, IN, UNDER OR MAY BE PRODUCED FROM SAID REAL PROPERTY ALL SALT WATER (WATER CONTAINING OVER 10,000 P.P.M. T.D.S.) WHICH IS IN, UNDER OR MAY BE PRODUCED FROM SAID REAL PROPERTY; TOGETHER WITH THE SPECIFIC RIGHTS ENUMERATED AND MADE A PART OF THEREIN, ALL AS RESERVED BY TENNECO WEST, INC., A DELAWARE CORPORATION, IN DEED RECORDED AUGUST 31, 1988 IN BOOK 6158 PAGE 1098, OF OFFICIAL RECORDS.

PARCEL 59: (KWB-4-B)

THE SOUTH 1000 FEET OF THE WEST 1000 FEET OF THE SOUTHWEST QUARTER OF THE NORTHWEST QUARTER OF SECTION 13, TOWNSHIP 30 SOUTH, RANGE 25 EAST, MOUNT DIABLO MERIDIAN, ACCORDING TO THE OFFICIAL PLAT THEREOF.

Page 29 Order No. 696028 DESCRIPTION

PARCEL 60: (KWB-5-A)

UNIT A

THE NORTH 385 FEET OF THE WEST 415 FEET OF SECTION 14, TOWNSHIP 30 SOUTH, RANGE 25 EAST, MOUNT DIABLO MERIDIAN, ACCORDING TO THE OFFICIAL PLAT THEREOF, CONTAINING AN AREA OF 3.67 ACRES, MORE OR LESS.

UNIT B

THAT PORTION OF THE EAST 5000 FEET OF THE NORTH HALF OF SECTION 1, TOWNSHIP 30 SOUTH, RANGE 25 EAST, MOUNT DIABLO MERIDIAN, ACCORDING TO THE OFFICIAL PLAT THEREOF, LYING SOUTHERLY OF THE NORTHERLY LINE OF THE PIONEER CANAL EASEMENT AS DESCRIBED IN PARCEL C, P-O CANAL EASEMENT DEED, RECORDED DECEMBER 6, 1978 IN BOOK 5159 PAGE 2217, OFFICIAL RECORDS OF SAID COUNTY.

#### UNIT C

THAT PORTION OF THE NORTHWEST QUARTER OF SECTION 6, TOWNSHIP 30 SOUTH, RANGE 26 EAST, MOUNT DIABLO MERIDIAN, ACCORDING TO THE OFFICIAL PLAT THEREOF, LYING SOUTHERLY OF THE NORTHERLY LINE OF THE PIONEER CANAL EASEMENT AS DESCRIBED IN PARCEL C, P-O CANAL EASEMENT DEED, RECORDED DECEMBER 6, 1978 IN BOOK 5159 PAGE 2217, OFFICIAL RECORDS OF SAID COUNTY.

EXCEPTING THEREFROM THAT PORTION OF SAID NORTHWEST QUARTER LYING NORTHEASTERLY OF THE SOUTHWESTERLY PROPERTY LINE OF THE SOUTHERN PACIFIC RAILROAD ASPHALTO BRANCH, AS GRANTED TO THE SOUTHERN PACIFIC RAILROAD COMPANY, A CORPORATION, BY DEED RECORDED OCTOBER 21, 1893, IN BOOK 47 PAGE 356 OF DEEDS, RECORDS OF SAID COUNTY.

UNIT D

THE SOUTH 1176.00 FEET OF THE WEST 165.00 FEET OF THE NORTHWEST QUARTER OF SECTION 1, TOWNSHIP 30 SOUTH, RANGE 25 EAST, MOUNT DIABLO MERIDIAN, ACCORDING TO THE OFFICIAL PLAT THEREOF.

PARCEL 61: (KRGW-29)

#### UNIT A

THAT PORTION OF THE WEST HALF OF THE WEST HALF OF SECTION 8, TOWNSHIP 30 SOUTH, RANGE 26 EAST, MOUNT DIABLO MERIDIAN, ACCORDING TO THE OFFICIAL PLAT THEREOF, LYING SOUTHERLY OF THE SOUTHWESTERLY PROPERTY LINE OF THE SOUTHERN PACIFIC RAILROAD ASPHALTO BRANCH, AS SAID RAILROAD IS DESCRIBED IN DEED RECORDED OCTOBER 21, 1893 IN BOOK 47 PAGE 356 OF DEEDS, RECORDS OF KERN COUNTY.

EXCEPTING THEREFROM THE SOUTHERLY 820 FEET OF THE SOUTHWEST QUARTER OF THE SOUTHWEST QUARTER OF SAID SECTION 8, AS GRANTED TO THE CITY OF BAKERSFIELD, A MUNICIPAL CORPORATION, BY DEED RECORDED DECEMBER 30, 1976 IN BOOK 4999 PAGE 436, OF OFFICIAL RECORDS.

SUBJECT TO ALL EXCEPTIONS, RESERVATIONS, TERMS, CONDITIONS, COVENANTS, AND RESTRICTIONS CONTAINED AND RECITED IN THAT CERTAIN OIL, GAS, AND/OR MINERAL INTEREST ASSIGNMENT AND CONVEYANCE FROM TENNECO WEST, INC., TO TENNECO OIL Page 30 Order No. 696028

# DESCRIPTION

COMPANY, RECORDED NOVEMBER 18, 1988 IN BOOK 6183 PAGE 1167 OF OFFICIAL RECORDS OF SAID COUNTY.

EXCEPTING AND RESERVING THEREFROM A PERPETUAL EASEMENT AND RIGHT OF WAY TO CONSTRUCT, OPERATE AND MAINTAIN A STATE HIGHWAY OVER, THROUGH AND ACROSS THOSE PORTIONS OF THE HEREINABOVE DESCRIBED SECTIONS 1, 11, 12, 13, 14, 23, 24, 25, 35 AND 36, TOWNSHIP 30 SOUTH, RANGE 25 EAST, MOUNT DIABLO MERIDIAN, ACCORDING TO THE OFFICIAL PLAT THEREOF, INCLUDED WITHIN THE LINES OF THE PARCELS OF LAND DESCRIBED IN DEED TO THE STATE OF CALIFORNIA, RECORDED DECEMBER 15, 1934 IN BOOK 547, PAGE 56; RECORDED AUGUST 22, 1935 IN BOOK 596, PAGE 34; RECORDED MAY 20, 1977 IN BOOK 5028, PAGE 2074 AND RECORDED MAY 20, 1977 IN BOOK 5028 PAGE 2077 ALL OF OFFICIAL RECORDS OF KERN COUNTY. (AFFECTS PARCELS 22, 32, 33, 37, 38, 40, 46, 48, 52, 55, 56, AND 59).

ALSO EXCEPTING AND RESERVING THEREFROM A PERPETUAL EASEMENT AND RIGHT OF WAY TO CONSTRUCT, OPERATE AND MAINTAIN A STATE HIGHWAY OVER, THROUGH AND ACROSS THOSE PORTIONS OF THE HEREINABOVE DESCRIBED SECTIONS 34, 35 AND 36, TOWNSHIP 30 SOUTH, RANGE 25 EAST, MOUNT DIABLO MERIDIAN, ACCORDING TO THE OFFICIAL PLAT THEREOF, INCLUDED WITHIN THE LINES OF PARCELS OF LAND DESCRIBED IN DEED TO THE STATE OF CALIFORNIA, RECORDED JANUARY 15, 1937, IN BOOK 683, PAGE 74, AND RECORDED JANUARY 2, 1964 IN BOOK 3677, PAGE 293 BOTH OF OFFICIAL RECORDS OF KERN COUNTY. (AFFECTS PARCELS 21, 22 AND 40).

ALSO EXCEPTING AND RESERVING THEREFROM A PERPETUAL EASEMENT AND RIGHT OF WAY TO CONSTRUCT, OPERATE AND MAINTAIN A STATE HIGHWAY OVER, THROUGH AND ACROSS THE SOUTH 30 FEET OF THE HEREINABOVE DESCRIBED SECTIONS 32 AND 33, TOWNSHIP 30 SOUTH, RANGE 26 EAST, MOUNT DIABLO MERIDIAN, ACCORDING TO THE OFFICIAL PLAT THEREOF. (AFFECTS PARCELS 44 AND 45).

BEARINGS AND DISTANCES USED IN THE ABOVE DESCRIPTION ARE BASED ON THE CALIFORNIA COORDINATE SYSTEM, ZONE V, 1927.

THE DEPARTMENT OF WATER RESOURCES, STATE OF CALIFORNIA, HEREBY 1) RESERVES TO ITSELF TITLE TO ONE-HALF OF THE LA HACIENDA PROGRAM WATER AND ONE-HALF OF THE BERRENDA MESA DEMONSTRATION PROGRAM WATER; AND 2) GRANTS TO KERN COUNTY WATER AGENCY ONE-HALF OF THE LA HACIENDA PROGRAM WATER, ONE-HALF OF THE BERRENDA MESA DEMONSTRATION PROGRAM WATER, ALL OF THE 1995 WATER, AND ALL OTHER WATER ON, IN OR UNDER THE REAL PROPERTY WHICH HAS NOT BEEN RESERVED TO THE STATE HEREIN. "BERRENDA MESA DEMONSTRATION PROGRAM WATER" SHALL MEAN 2,532 ACRE FEET OF GROUNDWATER THAT MAY BE EXTRACTED BY THE STATE WITHIN THE PROPERTY AS PART OF THE 1990 BERRENDA MESA DEMONSTRATION PROGRAM. "LA HACIENDA PROGRAM WATER" SHALL MEAN THE 83,127 ACRE FEET OF WATER THAT HAS NOT BEEN EXTRACTED BEFORE THE CLOSE OF ESCROW OF THE 98,005 ACRE-FEET OF THE GROUNDWATER PURCHASED BY THE STATE FROM THE KERN COUNTY WATER AGENCY, AND THE KERN COUNTY WATER AGENCY FROM LA HACIENDA, INC., IN 1991. "1995 WATER" SHALL MEAN ALL WATER ON, IN OR UNDER THE REAL PROPERTY UPON CLOSING THAT WAS DELIVERED TO AND SPREAD UPON THE REAL PROPERTY AT ANY TIME DURING 1995 OR THEREAFTER BY OR FOR THE KERN COUNTY WATER AGENCY OR ITS MEMBER UNITS OR THE MEMBERS OF THE KERN WATER BANK AUTHORITY.

# **First American Title**

# 18. Exception\_19\_0204070851

	James W. Fitch, Assessor – Recorder Kern County Official Records Recorded at the request of Public		RAWSONM 3/31/2004 10:57 AM	
BY AIL TO:	DOC#: 0204070851	Stat Types: 1 Fees Taxes Others PAID	 	50 0.00 0.00 0.00 0.00

RECORDING REQUESTED BY AND WHEN RECORDED MAIL TO:

Kern Water Bank Authority

33141 E. Lerdo Highway Bakersfield, CA 93380 Fee Exempt (Govt Code Section 6103)

Space above this line for Recorder's Use

# ASSIGNMENT AND PLEDGE OF WATER AND WATER RIGHTS

This Assignment and Pledge of Water and Water Rights ("Assignment") is made as of January 1, 2004, by Dudley Ridge Water District ("Dudley Ridge"), Kern County Water Agency ("KWCA"), Semitropic Water Storage District ("Semitropic"), Tejon-Castac Water District ("Tejon-Castac"), Westside Mutual Water Company, LLC ("Westside") and Wheeler Ridge-Maricopa Water Storage District ("WheelerRidge-Maricopa") (each an "Assignor") in favor of Kern Water Bank Authority (the "Authority"), with reference to the following facts:

### RECITALS

A. The Authority was formed on October 16, 1995 pursuant to a Joint Powers Agreement between Dudley Ridge, "KWCA, Semitropic, Tejon-Castac, Westside, and Wheeler Ridge-Maricopa, as amended and restated by a First Amended and Restated Joint Powers Agreement dated July 19, 1999 and further amended by the Second Amendment to Joint Powers Agreement dated March 15, 2001 and the Third Amendment to Joint Powers Agreement dated as of the date hereof (as amended, the "Joint Powers Agreement"). Dudley Ridge, KCWA, Semitropic, Tejon-Castac, Westside and Wheeler Ridge-Maricopa are collectively referred to herein as the "Member Entities."

B. Pursuant to the Joint Powers Agreement, the Authority manages the Kern Water Bank and owns and maintains the real property described in Exhibit A, attached hereto and incorporated herein by reference (the "Property"), for its benefit and the benefit of the Member Entities. Pursuant to Section 4.5(b) of the Joint Powers Agreement, each of the Member Entities has granted a security interest in all water which such Member Entity may have in storage in the Project (as defined in the Joint Powers Agreement) at any time and from time to time, to the Authority for the benefit of the Authority and all other Member Entities, to secure the obligations under (1) the Joint Powers Agreement, (2) the "Participation Agreement for Pastoria Energy Project" dated March 15, 2001, and (3) the Operating Rules and Regulations (as defined in the Joint Powers Agreement), including payment to the Authority of assessments, including assessments for debt service obligations for Bonds (as defined in the Joint Powers Agreement) as provided in the Joint Powers Agreement (collectively, the "Obligations"). Section 4.5(b) also requires each Member Entity to execute all documents which the Authority and its counsel may deem advisable from time to time to perfect and maintain such lien.

C. The Authority has caused to be issued its Variable Rate Demand Revenue Bonds, Series 2003A and Series 2003B, and in connection therewith has entered into a Reimbursement Agreement dated November 1, 2003 with Wells Fargo Bank, National Association (the "Bank"). The Reimbursement Agreement requires that this Assignment be entered into on or before February 24, 2004. The Authority and its counsel therefore deem it advisable for each Member Entity to execute this Assignment.

NOW, THEREFORE, for good and valuable consideration, the receipt and sufficiency of which are hereby acknowledged, Assignor and the Authority agree as follows:

1. ASSIGNMENT.

Each Assignor hereby pledges, assigns and grants to the Authority a security interest in all water which such Assignor may have in storage in the Project at any time and from time to time, and in all proceeds thereof, additions and accretions thereto, and substitutions and replacements therefor (the "Assignor's Collateral), to secure the payment and performance of such Assignor's Obligations.

2. DEFAULT.

Should an Assignor default in the performance or payment of any of its Obligations, then, in addition to other remedies which are otherwise available, the Authority may exercise the remedies set forth in Sections 4.5(c) and 4.5(d) of the Joint Powers Agreement with respect to such Assignor.

3. RIGHTS AND DUTIES OF THE PARTIES.

3.1 <u>Representations and Warranties</u>. Each Assignor represents and warrants that such Assignor is the owner of all right, title, and interest in such Assignor's Collateral free and clear of all liens, encumbrances, and security interests, except the security interest created by the Joint Powers Agreement and this Assignment.

3.2 <u>Releases, Extensions, Modifications and Additional Security</u>. Without affecting the liability of any Assignor or any other Member Entity for the payment and performance of such Assignor's Obligations or the lien of this Assignment, the Authority may from time to time without notice:

(a) release any Member Entity for payment of any Obligation;

(b) extend the time for payment, or otherwise alter the terms of payment, of any Obligation;

(c) accept additional real or personal property of any kind as security for any Obligation, whether evidenced by deeds of trust, mortgages, security agreements or any other instruments of security; or

(d) alter, substitute or release any property securing the Obligations.

3.3 <u>Compensation and Reimbursement of Costs and Expenses</u>. Each Assignor agrees to pay or reimburse the Authority for all costs, expenses and other advances which may be incurred or made by the Authority to protect or preserve such Assignor's Collateral or to enforce any obligations of such Assignor under the terms of this Assignment, including the exercise of any rights or remedies with respect to such Assignor afforded hereunder or under applicable law, whether any lawsuit is filed or not, or in defending any action or proceeding with respect to such Assignor arising under or relating to this Assignment, including attorneys' fees and other legal costs, costs of any sale of the Assignor's Collateral and any cost of evidence of title.

3.4 <u>Exculpation</u>. The Authority shall not be directly or indirectly liable to any Assignor or any other person as a consequence of the Authority's exercise of or failure to exercise any rights, remedies or powers granted to it in this Assignment, or of the Authority's failure or refusal to perform or discharge any obligation or liability of any Assignor under any agreement related to any Assignor's Collateral or under this Assignment. Each Assignor hereby expressly waives and releases all such liability, and agrees that no such liability shall be asserted against or imposed upon the Authority.

3.5 <u>Perfection of Security Interest</u>. The parties intend that the security interests granted under this Assignment and under the Joint Powers Agreement be perfected by the Authority's possession of the Collateral. Each Assignor authorizes the Authority to cause a Financing Statement to be filed in the Office of the California Secretary of State and/or recorded in the Office of the Kern County Recorder, and further authorizes the Authority to cause this Assignment to be recorded in the Office of the Kern County Recorder, if any such filing or recordation is requested by the Bank.

# 4. MISCELLANEOUS PROVISIONS

4.1 <u>No Waiver or Cure</u>. No waiver shall be implied from any delay or failure by the Authority to take action on account of any default of any Assignor. Consent by the Authority to any act or omission by any Assignor shall not be construed as a consent to any other or subsequent act or omission or to waive the requirement for Authority's consent to be obtained in any future or other instance.

4.2 <u>Severability</u>. If any provision of this Assignment should be held unenforceable or void, that provision shall be deemed severable from the remaining provisions and in no way affect the validity of this Assignment.

4.3 <u>Entire Agreement</u>. This Assignment, together with the Joint Powers Agreement, constitutes the final, complete, and exclusive statement of the terms of the agreement between the parties pertaining to the Authority's security interest in each Assignor's Collateral and supersedes all prior and contemporaneous understandings or agreements of the parties with respect thereto.

4.4 <u>Ambiguities</u>. Any rule of construction to the effect that ambiguities are to be resolved against the drafting party shall not apply in interpreting this Assignment.

4.5 <u>No Third Party Beneficiary</u>. This Assignment is made solely for the benefit of the parties to this Assignment and their permitted successors and assigns, and no other person or entity shall have or acquire any right by virtue of this Assignment.

4.6 <u>Notices</u>. Any notice under this Assignment shall be in writing and shall be shall be delivered or addressed to the parties at the addresses set forth below or at the most recent address specified by the addressee through written notice under this provision:

Addresses for Notices to the Authority:

Kern Water Bank Authority 33141 E. Lerdo Highway Bakersfield, CA 93380 Attention: Ms. Cheryl Harding Administrator Address for Notices to Assignors:

Dudley Ridge Water District 286 W. Cromwell Ave. Fresno, CA 93711-6162

Kern County Water Agency P.O. Box 58 Bakersfield, CA 93302-0058

Semitropic Water Storage District 1101 Central Avenue Wasco, CA 93280-0877

Tejon-Castac Water District P.O. Box 1000 Lebec, CA 93243

Westside Mutual Water Company, LLC 33141 East Lerdo Bakersfield, CA 93308

Wheeler Ridge-Maricopa Water Storage District Post Office Box 9429 Bakersfield, CA 93389-9429

4.7 <u>Counterparts</u>. This Agreement may be executed in any number of counterparts, each of which shall be an original, but all of which together shall constitute one instrument.

"AUTHORITY"

KERN WATER BANK AUTHORITY By:

"ASSIGNORS"

DUDLEY RIDGE WATER DISTRICT

By: \_\_\_\_\_

KERN COUNTY WATER AGENCY

By: \_\_\_\_\_

# First American Title

.\_\_ ...

SEMITROPIC WATER STORAGE DISTRICT

Ву: \_\_\_\_\_

TEJON-CASTAC WATER DISTRICT

By: \_\_\_\_\_

WESTSIDE MUTUAL WATER	
COMPANY, LLC	
By: R	

WHEELER RIDGE-MARICOPA WATER STORAGE DISTRICT

Ву: \_\_\_\_\_

State of California

County of KERN

On FEBRUARY 23, 2004, before me, TERESA MOSLEY, NOTARY PUBLIC personally appeared <u>usilkiam D. PHILLIMORE</u>, personally known to me (or proved to me on the basis of satisfactory evidence) to be the person(s) whose name(s) is/are subscribed to the within instrument and acknowledged to me that he/she/theyexecuted the same in his/her/their authorized capacity(ies), and that by his/her/their signature(s) on the instrument the person(s), or the entity upon behalf of which the person(s) acted, executed the instrument.

WITNESS my hand and official seal.

Signature Jour Malo



State of California

County of KERN

On <u>FERRIARY 23</u>, 2004, before me, <u>TERESA MOSKEY</u> <u>NOTARY PUBLIC</u> personally appeared <u>MILLIAM D. PHILLIMORE</u>, personally known to me (or proved to me on the basis of satisfactory evidence) to be the person(<del>s)</del> whose name(s) is/are subscribed to the within instrument and acknowledged to me that he/she/they executed the same in his/her/their authorized capacity(ies), and that by his/her/their signature(s) on the instrument the person(s), or the entity upon behalf of which the person(s) acted, executed the instrument.

WITNESS my hand and official seal.

Signature

TERESA MOSLEY Commission # 1454937 Notary Public - California Kein County Comm. Expires Dec 14, 200

\_\_\_\_, personally

State of California

County of \_\_\_\_\_

, 2004, before me, \_\_\_\_\_ On

personally appeared

known to me (or proved to me on the basis of satisfactory evidence) to be the person(s) whose name(s) is/are subscribed to the within instrument and acknowledged to me that he/she/they executed the same in his/her/their authorized capacity(ies), and that by his/her/their signature(s) on the instrument the person(s), or the entity upon behalf of which the person(s) acted, executed the instrument.

WITNESS my hand and official seal.

Signature State of California (Seal)

**First American Title** 

6

}

# **First American Title**

Address for Notices to Assignors:

Dudley Ridge Water District 286 W. Cromwell Ave. Fresno, CA 93711-6162

Kern County Water Agency P.O. Box 58 Bakersfield, CA 93302-0058

Semitropic Water Storage District 1101 Central Avenue Wasco, CA 93280-0877

Tejon-Castac Water District P.O. Box 1000 Lebec, CA 93243

Westside Mutual Water Company, LLC 33141 East Lerdo Bakersfield, CA 93308

Wheeler Ridge-Maricopa Water Storage District Post Office Box 9429 Bakersfield, CA 93389-9429

4.7 <u>Counterparts</u>. This Agreement may be executed in any number of counterparts, each of which shall be an original, but all of which together shall constitute one instrument.

# "AUTHORITY"

# KERN WATER BANK AUTHORITY

By: \_\_\_\_\_

"ASSIGNORS"

DUDLEY RIDGE WATER DISTRICT By:

KERN COUNTY WATER AGENCY

By: \_\_\_\_\_

State of California }	
County of TOLARE	
On MARCH 1, 2004, before me, TEPHEN personally appeared <u>STEPHEN</u> TACKSON known to me (or proved to me on the basis of satisfactory name(s) is/are subscribed to the within instrument and ack executed the same in his/her/their authorized capacity(ies) on the instrument the person(s), or the entity upon behalf of the instrument.	nowledged to me that he/she/they and that by his/her/their signature(
WITNESS my hand and official seal.	
Signature	(Seal)
On <u>MARLY</u> 1, 2004, before me, $\frac{\int An}{\int An}$ personally appeared $\frac{\int \nabla E \sqrt{En}}{\int ACKSON}$ known to me (or proved to me on the basis of satisfactory)	REE 153 , personally
name(s) is/are subscribed to the within instrument and ack executed the same in his/her/their authorized capacity(ies) on the instrument the person(s), or the entity upon behalf of	nowledged to me that he/she/they, and that by his/her/their signature(
known to me (or proved to me on the basis of satisfactory name(s) is/are subscribed to the within instrument and ack executed the same in his/her/their authorized capacity(ies) on the instrument the person(s), or the entity upon behalf of the instrument.         WITNESS my hand and official seal.         Signature         State of California         }         County of	JAN REEVES NOTARY PUBLIC - CALIFORNIA My Comm. Expires Jan. 8, 2008
Known to me (or proved to me on the basis of satisfactory name(s) is/are subscribed to the within instrument and ack executed the same in his/her/their authorized capacity(ies) on the instrument the person(s), or the entity upon behalf of the instrument.         WITNESS my hand and official seal.         Signature         State of California	JAN REEVES Comm. # 1461362 NOTARY PUBLIC-CALIFORNIA Wy Comm. Expires Jan. 8, 2008 , personally evidence) to be the person(s) whose nowledged to me that he/she/they , and that by his/her/their signature(
Known to me (or proved to me on the basis of satisfactory name(s) is/are subscribed to the within instrument and ack executed the same in his/her/their authorized capacity(ies) on the instrument.         WITNESS my hand and official seal.         Signature         State of California         Personally appeared         known to me (or proved to me on the basis of satisfactory name(s) is/are subscribed to the within instrument and ack executed the same in his/her/their authorized capacity(ies)	JAN REEVES Comm. # 1461362 NOTARY PUBLIC-CALIFORNIA Wy Comm. Expires Jan. 8, 2008 , personally evidence) to be the person(s) whose nowledged to me that he/she/they , and that by his/her/their signature(

6

# **First American Title**

Address for Notices to Assignors:

Dudley Ridge Water District 286 W. Cromwell Ave. Fresno, CA 93711-6162

Kern County Water Agency P.O. Box 58 Bakersfield, CA 93302-0058

Semitropic Water Storage District 1101 Central Avenue Wasco, CA 93280-0877

Tejon-Castac Water District P.O. Box 1000 Lebec, CA 93243

Westside Mutual Water Company, LLC 33141 East Lerdo Bakersfield, CA 93308

Wheeler Ridge-Maricopa Water Storage District Post Office Box 9429 Bakersfield, CA 93389-9429

4.7 <u>Counterparts</u>. This Agreement may be executed in any number of counterparts, each of which shall be an original, but all of which together shall constitute one instrument.

"AUTHORITY"

KERN WATER BANK AUTHORITY

By: \_\_\_\_\_

"ASSIGNORS"

DUDLEY RIDGE WATER DISTRICT

By: \_\_\_\_\_

KERN COUNTY WATER AGENCY

By:

# **First American Title**

. ...

	J	
State of California	}	
County of Kern	}	
personally appeared <u>The</u> known to me (or proved to r name(s) is/are subscribed to executed the same in his/her	the within instrument and ackind their authorized capacity (ies),	<u>Notary Public</u> , personally evidence) to be the person(s) whose nowledged to me that he/she/they and that by his/her/their signature(s) f which the person(s) acted, executed
WITNESS my hand and off Signature	ionadseal.	(Se <sup>PAM</sup> BOSWOF
		(Seff BOSWOF Commission # 13 Notary Public - Ca Kern County My Comm. Expires No
State of California	}	
County of	}	
name(s) is/are subscribed to	the within instrument and ackr	, personally evidence) to be the person(s) whose nowledged to me that he/she/they
name(s) is/are subscribed to executed the same in his/her on the instrument the person	the within instrument and ackr /their authorized capacity(ies), n(s), or the entity upon behalf o	and that by his/her/their signature(s) f which the person(s) acted, executed
name(s) is/are subscribed to executed the same in his/her on the instrument the person the instrument.	the within instrument and ackr /their authorized capacity(ies), n(s), or the entity upon behalf o	nowledged to me that he/she/they and that by his/her/their signature(s)
name(s) is/are subscribed to executed the same in his/her on the instrument the person the instrument. WITNESS my hand and off	the within instrument and ackr /their authorized capacity(ies), i(s), or the entity upon behalf o icial seal.	nowledged to me that he/she/they and that by his/her/their signature(s) f which the person(s) acted, executed
name(s) is/are subscribed to executed the same in his/her on the instrument the person the instrument. WITNESS my hand and off Signature State of California County of	the within instrument and ackr /their authorized capacity(ies), i(s), or the entity upon behalf o icial seal.	nowledged to me that he/she/they and that by his/her/their signature(s) f which the person(s) acted, executed (Seal)
name(s) is/are subscribed to executed the same in his/her on the instrument the person the instrument. WITNESS my hand and off Signature State of California County of On, 2004, be personally appeared known to me (or proved to r name(s) is/are subscribed to executed the same in his/her	the within instrument and ackr /their authorized capacity(ies), i(s), or the entity upon behalf o icial seal. 	nowledged to me that he/she/they and that by his/her/their signature(s) f which the person(s) acted, executed
name(s) is/are subscribed to executed the same in his/her on the instrument the person the instrument. WITNESS my hand and off Signature State of California County of On, 2004, be personally appeared known to me (or proved to r name(s) is/are subscribed to executed the same in his/her on the instrument the person	the within instrument and ackr /their authorized capacity(ies), a(s), or the entity upon behalf o icial seal. } } efore me, me on the basis of satisfactory of the within instrument and ackr /their authorized capacity(ies), a(s), or the entity upon behalf o	nowledged to me that he/she/they and that by his/her/their signature(s) f which the person(s) acted, executed (Seal)

Ť.

SEMITROPIC WATER STORAGE DISTRICT By. ~

**LPEJON-CASTAC WATER DISTRICT** 

By: \_\_\_\_\_

WESTSIDE MUTUAL WATER COMPANY, LLC

By: \_\_\_\_\_

WHEELER RIDGE-MARICOPA WATER STORAGE DISTRICT

By: \_\_\_\_\_

State of California }	
County of Kern	
On $\frac{4}{27}$ , 2004, before me, <u>Marsha J.</u> personally appeared <u>Wilmar L. Boschwan</u> known to me (or proved to me on the basis of satisfactory name(s) is/are subscribed to the within instrument and ack executed the same in his/her/their authorized capacity(ies) on the instrument the person(s), or the entity upon behalf the instrument.	cnowledged to me that he/she/they ), and that by his/her/their signature(s)
WITNESS my hand and official seal.	
Signature Marsha J. Payne	Seally a a
State of California }	MARSHA J. PAYNE Commission # 1318750 Netary Public - California Kern County My Comm. Expires Sep 22, 200
County of }	
On, 2004, before me, personally appeared known to me (or proved to me on the basis of satisfactory name(s) is/are subscribed to the within instrument and ack executed the same in his/her/their authorized capacity(ies) on the instrument the person(s), or the entity upon behalf the instrument. WITNESS my hand and official seal.	knowledged to me that he/she/they ), and that by his/her/their signature(s)
Signature	(Seal)
State of California } County of } On, 2004, before me, personally appeared known to me (or proved to me on the basis of satisfactory name(s) is/are subscribed to the within instrument and acl executed the same in his/her/their authorized capacity(ies)	knowledged to me that he/she/they ), and that by his/her/their signature(s)
on the instrument the person(s), or the entity upon behalf the instrument. WITNESS my hand and official seal.	of which the person(s) acted, executed
Signature	(Seal)
6	

SEMITROPIC WATER STORAGE DISTRICT

By: \_\_\_\_\_

TEJON-CASTAC WATER DISTRICT

Mull By:

WESTSIDE MUTUAL WATER COMPANY, LLC

By: \_\_\_\_\_

WHEELER RIDGE-MARICOPA WATER STORAGE DISTRICT

By: \_\_\_\_\_

State of California }	
	· hohannak
known to me (o <del>r proved to me on the basis o</del> name(s) is/are subscribed to the within instru executed the same in his/her/their authorized	f satisfactory evidence) to be the person(s) whose ment and acknowledged to me that he/she/they capacity(ies); and that by his/her/their signature(s) upon behalf of which the person(s)-acted, executed
WITNESS my hand and official seal.	·
Signature Millere Marker	(Seal)
State of California }	SHIRLENE M. BARRINGTON Commission # 1465168 Notary Public - California Kern County My Comm. Expires Feb 1, 20
}	
County of }	
known to me (or proved to me on the basis o name(s) is/are subscribed to the within instru- executed the same in his/her/their authorized on the instrument the person(s), or the entity	f satisfactory evidence) to be the person(s) whose iment and acknowledged to me that he/she/they capacity(ies), and that by his/her/their signature(s)
name(s) is/are subscribed to the within instru executed the same in his/her/their authorized	f satisfactory evidence) to be the person(s) whose iment and acknowledged to me that he/she/they capacity(ies), and that by his/her/their signature(s)
known to me (or proved to me on the basis of name(s) is/are subscribed to the within instru- executed the same in his/her/their authorized on the instrument the person(s), or the entity the instrument. WITNESS my hand and official seal.	f satisfactory evidence) to be the person(s) whose iment and acknowledged to me that he/she/they capacity(ies), and that by his/her/their signature(s)
known to me (or proved to me on the basis of name(s) is/are subscribed to the within instru- executed the same in his/her/their authorized on the instrument the person(s), or the entity the instrument. WITNESS my hand and official seal.	if satisfactory evidence) to be the person(s) whose ment and acknowledged to me that he/she/they capacity(ies), and that by his/her/their signature(s) upon behalf of which the person(s) acted, executed
known to me (or proved to me on the basis of name(s) is/are subscribed to the within instru- executed the same in his/her/their authorized on the instrument the person(s), or the entity the instrument. WITNESS my hand and official seal.	if satisfactory evidence) to be the person(s) whose ment and acknowledged to me that he/she/they capacity(ies), and that by his/her/their signature(s) upon behalf of which the person(s) acted, executed
known to me (or proved to me on the basis o name(s) is/are subscribed to the within instru- executed the same in his/her/their authorized on the instrument the person(s), or the entity the instrument. WITNESS my hand and official seal. Signature	if satisfactory evidence) to be the person(s) whose ment and acknowledged to me that he/she/they capacity(ies), and that by his/her/their signature(s) upon behalf of which the person(s) acted, executed
known to me (or proved to me on the basis of name(s) is/are subscribed to the within instru- executed the same in his/her/their authorized on the instrument the person(s), or the entity the instrument.	if satisfactory evidence) to be the person(s) whose ment and acknowledged to me that he/she/they capacity(ies), and that by his/her/their signature(s) upon behalf of which the person(s) acted, executed
known to me (or proved to me on the basis o name(s) is/are subscribed to the within instru- executed the same in his/her/their authorized on the instrument the person(s), or the entity the instrument. WITNESS my hand and official seal. Signature	f satisfactory evidence) to be the person(s) whose ment and acknowledged to me that he/she/they capacity(ies), and that by his/her/their signature(s) upon behalf of which the person(s) acted, executed (Seal)
known to me (or proved to me on the basis o name(s) is/are subscribed to the within instru- executed the same in his/her/their authorized on the instrument the person(s), or the entity the instrument. WITNESS my hand and official seal. Signature	f satisfactory evidence) to be the person(s) whose ument and acknowledged to me that he/she/they capacity(ies), and that by his/her/their signature(s) upon behalf of which the person(s) acted, executed (Seal) (Seal) f satisfactory evidence) to be the person(s) whose ument and acknowledged to me that he/she/they capacity(ies), and that by his/her/their signature(s)
known to me (or proved to me on the basis o name(s) is/are subscribed to the within instru- executed the same in his/her/their authorized on the instrument the person(s), or the entity the instrument. WITNESS my hand and official seal. Signature	f satisfactory evidence) to be the person(s) whose ument and acknowledged to me that he/she/they capacity(ies), and that by his/her/their signature(s) upon behalf of which the person(s) acted, executed (Seal) (Seal) f satisfactory evidence) to be the person(s) whose ument and acknowledged to me that he/she/they capacity(ies), and that by his/her/their signature(s)
known to me (or proved to me on the basis o name(s) is/are subscribed to the within instru- executed the same in his/her/their authorized on the instrument the person(s), or the entity the instrument. WITNESS my hand and official seal. Signature	f satisfactory evidence) to be the person(s) whose ment and acknowledged to me that he/she/they capacity(ies), and that by his/her/their signature(s) upon behalf of which the person(s) acted, executed (Seal) (Seal)

,

SEMITROPIC WATER STORAGE DISTRICT

Ву: \_\_\_\_\_

TEJON-CASTAC WATER DISTRICT

By: \_\_\_\_\_

WESTSIDE MUTUAL WATER COMPANY, LLC

By: \_\_\_\_\_

WHEELER RIDGE-MARICOPA WATER STORAGE DISTRICT

By: Willi Daule

. ....

State of California	
County of KERN	> SS.
	J
March 5, 2004	Laurence K. Davis, Notary Public
On, before me,	Name and Title of Officer (e.g., "Jane Doe, Notary Public") n A. Taube
personally appeared	Name(s) of Signer(s)
	··· • ···
	☑ personally known to me □ proved to me on the basis of satisfactory evidence
	to be the person( <b>s</b> ) whose name( <b>s</b> ) is/are subscribed to the within instrument and acknowledged to me that he/ <del>she/th</del> ey executed the same in his/ <del>her/the</del> ir authorized capacity(i <del>os</del> ), and that by his/ <del>her/the</del> ir
	signature( <del>s)</del> on the instrument the person( <del>s</del> ), or
COMM. #1310214 NOTARY PUBLIC • CALIFORNIA	the entity upon behalf of which the person <del>(s</del> )
KERN COUNTY	acted, executed the instrument.
My Comm. Exp. June 23, 2005	
	WITNESS my hand and official soal.
	Maureny Kilava
Place Notary Seal Above	Signature of Notary Public
	OPTIONAL
Though the information below is not required by and could prevent fraudulent remova	law, it may prove valuable to persons relying on the document I and reattachment of this form to another document.
Description of Attached Document	
Title or Type of Document: <u>Assignment</u>	and Pledge of Water and Water Rights
	Number of Pages:
Document Date:	
Signer(s) Other Than Named Above:	
Capacity(ies) Claimed by Signer	
Signer's Name:	
	OF SIGNER Top of thumb here
Corporate Officer — Title(s):	
Partner — 🗌 Limited 🗍 General	
Attorney in Fact	
Trustee	
Guardian or Conservator  Other:	
Other:	
Signer Is Representing:	
· · · · · · · · · · · · · · · · · · ·	

# CALIFORNIA ALL-PURPOSE ACKNOWLEDGMENT

## EXHIBIT "A"

Page 1 Order No. 696028

#### DESCRIPTION

ALL THAT CERTAIN REAL PROPERTY SITUATE IN THE UNINCORPORATED AREA OF THE COUNTY OF KERN, STATE OF CALIFORNIA, DESCRIBED IN DEEDS TO THE STATE OF CALIFORNIA, RECORDED AUGUST 31, 1988, BOOK 6158, PAGE 1098 THROUGH 1119; RECORDED MARCH 22, 1990 IN BOOK 6360, PAGES 1923 THROUGH 1925; MARCH 7, 1990 IN BOOK 6354, PAGE 998 THROUGH 1000; AND MARCH 7, 1990 IN BOOK 6354, PAGES 989 THROUGH 991, ALL OF OFFICIAL RECORDS IN THE OFFICE OF THE COUNTY RECORDER OF SAID KERN COUNTY, BEING MORE OR LESS DESCRIBED HEREIN AS FOLLOWS, AS TO PARCELS 1 THROUGH 61 INCLUSIVE:

PARCEL 1: (KRGW-1 UNIT A UNIT A1)

SECTION 12, TOWNSHIP 30 SOUTH, RANGE 24 EAST, MOUNT DIABLO MERIDIAN, IN THE UNINCORPORATED AREA OF THE COUNTY OF KERN, STATE OF CALIFORNIA, ACCORDING TO THE OFFICIAL PLAT THEREOF.

EXCEPT ALL OIL, GAS AND OTHER HYDROCARBONS AND ALL OTHER MINERALS OF WHATEVER KIND OR CHARACTER (ALL HEREIN COLLECTIVELY CALLED "MINERALS") NOW KNOWN TO EXIST OR HEREAFTER DISCOVERED (IT BEING INTENDED THAT THE WORD "MINERALS" AS USED HEREIN SHALL BE DEFINED IN THE BROADEST SENSE OF THE WORD AND SHALL INCLUDE, BUT NOT BE LIMITED TO OIL, GAS, OTHER HYDROCARBONS AND ALL OTHER MINERAL SUBSTANCES AND PRODUCTS, BOTH METALLIC AND NON-METALLIC, SOLID, LIQUID, OR GASEOUS), WHICH ARE UPON, IN, UNDER OR MAY BE PRODUCED FROM SAID REAL PROPERTY ALL SALT WATER (WATER CONTAINING OVER 10,000 P.P.M. T.D.S.) WHICH IS IN, UNDER OR MAY BE PRODUCED FROM SAID REAL PROPERTY; TOGETHER WITH THE SPECIFIC RIGHTS ENUMERATED AND MADE A PART OF THEREIN, ALL AS RESERVED BY TENNECO WEST, INC., A DELAWARE CORPORATION, IN DEED RECORDED AUGUST 31, 1988 IN BOOK 6158 PAGE 1098, OF OFFICIAL RECORDS.

PARCEL 2: (KRWG-1 UNIT A UNIT A2)

SECTION 13, TOWNSHIP 30 SOUTH, RANGE 24 EAST, MOUNT DIABLO MERIDIAN, IN THE UNINCORPORATED AREA OF THE COUNTY OF KERN, STATE OF CALIFORNIA, ACCORDING TO THE OFFICIAL PLAT THEREOF.

EXCEPT THE SOUTHWEST QUARTER OF THE SOUTHWEST QUARTER OF SAID SECTION.

ALSO EXCEPT ALL OIL, GAS AND OTHER HYDROCARBONS AND ALL OTHER MINERALS OF WHATEVER KIND OR CHARACTER (ALL HEREIN COLLECTIVELY CALLED "MINERALS") NOW KNOWN TO EXIST OR HEREAFTER DISCOVERED (IT BEING INTENDED THAT THE WORD "MINERALS" AS USED HEREIN SHALL BE DEFINED IN THE BROADEST SENSE OF THE WORD AND SHALL INCLUDE, BUT NOT BE LIMITED TO OIL, GAS, OTHER HYDROCARBONS AND ALL OTHER MINERAL SUBSTANCES AND PRODUCTS, BOTH METALLIC AND NON-METALLIC, SOLID, LIQUID, OR GASEOUS), WHICH ARE UPON, IN, UNDER OR MAY BE PRODUCED FROM SAID REAL PROPERTY ALL SALT WATER (WATER CONTAINING OVER 10,000 P.P.M. T.D.S.) WHICH IS IN, UNDER OR MAY BE PRODUCED FROM SAID REAL PROPERTY; TOGETHER WITH THE SPECIFIC RIGHTS ENUMERATED AND MADE A PART OF THEREIN, ALL AS RESERVED BY TENNECO WEST, INC., A DELAWARE CORPORATION, IN DEED RECORDED AUGUST 31, 1988 IN BOOK 6158 PAGE 1098, OF OFFICIAL RECORDS.

PARCEL 3: (KRGW-1 UNIT A UNIT A3)

THE NORTHEAST QUARTER; THE NORTHEAST QUARTER OF THE SOUTHEAST QUARTER; AND THE EAST HALF OF THE NORTHWEST QUARTER OF SECTION 24, TOWNSHIP 30 SOUTH, RANGE 24 EAST, MOUNT DIABLO MERIDIAN, IN THE UNINCORPORATED AREA OF THE COUNTY OF KERN, STATE OF CALIFORNIA, ACCORDING TO THE OFFICIAL PLAT THEREOF.

Page 2 Order No. 696028

### DESCRIPTION

EXCEPTING THEREFROM THAT PORTION OF SAID SECTION 24 DESCRIBED IN DEED TO THE STATE OF CALIFORNIA, RECORDED JANUARY 23, 1933, IN BOOK 458, PAGE 481, OFFICIAL RECORDS OF SAID COUNTY, DESCRIBED AS FOLLOWS:

BEGINNING AT THE NORTHWEST CORNER OF THE SOUTHEAST QUARTER OF THE NORTHWEST QUARTER OF SAID SECTION 24, AND THENCE SOUTH 51° 52' EAST A DISTANCE OF 2130 FEET; MORE OR LESS, TO A POINT ON THE SOUTH LINE OF THE NORTH HALF OF SAID SECTION 24; THENCE WEST ALONG SAID SOUTH LINE OF A DISTANCE OF 1672.8 FEET TO THE SOUTHWEST CORNER OF SAID SOUTHEAST QUARTER OF THE NORTHWEST QUARTER OF SAID SECTION 24; AND THENCE NORTH ALONG THE WEST LINE OF SAID SOUTHEAST QUARTER OF THE NORTHWEST QUARTER OF SAID SECTION 24 TO THE POINT OF BEGINNING.

ALSO EXCEPT ALL OIL, GAS AND OTHER HYDROCARBONS AND ALL OTHER MINERALS OF WHATEVER KIND OR CHARACTER (ALL HEREIN COLLECTIVELY CALLED "MINERALS") NOW KNOWN TO EXIST OR HEREAFTER DISCOVERED (IT BEING INTENDED THAT THE WORD "MINERALS" AS USED HEREIN SHALL BE DEFINED IN THE BROADEST SENSE OF THE WORD AND SHALL INCLUDE, BUT NOT BE LIMITED TO OIL, GAS, OTHER HYDROCARBONS AND ALL OTHER MINERAL SUBSTANCES AND PRODUCTS, BOTH METALLIC AND NON-METALLIC, SOLID, LIQUID, OR GASEOUS), WHICH ARE UPON, IN, UNDER OR MAY BE PRODUCED FROM SAID REAL PROPERTY ALL SALT WATER (WATER CONTAINING OVER 10,000 P.P.M. T.D.S.) WHICH IS IN, UNDER OR MAY BE PRODUCED FROM SAID REAL PROPERTY; TOGETHER WITH THE SPECIFIC RIGHTS ENUMERATED AND MADE A PART OF THEREIN, ALL AS RESERVED BY TENNECO WEST, INC., A DELAWARE CORPORATION, IN DEED RECORDED AUGUST 31, 1988 IN BOOK 6158 PAGE 1098, OF OFFICIAL RECORDS.

PARCEL 4: (KRGW-A UNIT A UNIT A8)

SECTION 18, TOWNSHIP 30 SOUTH, RANGE 25 EAST, MOUNT DIABLO MERIDIAN, IN THE UNINCORPORATED AREA OF THE COUNTY OF KERN, STATE OF CALIFORNIA, ACCORDING TO THE OFFICIAL PLAT THEREOF, CONTAINING AND AREA OF 650 ACRES, MORE OR LESS.

EXCEPT ALL OIL, GAS AND OTHER HYDROCARBONS AND ALL OTHER MINERALS OF WHATEVER KIND OR CHARACTER (ALL HEREIN COLLECTIVELY CALLED "MINERALS") NOW KNOWN TO EXIST OR HEREAFTER DISCOVERED (IT BEING INTENDED THAT THE WORD "MINERALS" AS USED HEREIN SHALL BE DEFINED IN THE BROADEST SENSE OF THE WORD AND SHALL INCLUDE, BUT NOT BE LIMITED TO OIL, GAS, OTHER HYDROCARBONS AND ALL OTHER MINERAL SUBSTANCES AND PRODUCTS, BOTH METALLIC AND NON-METALLIC, SOLID, LIQUID, OR GASEOUS), WHICH ARE UPON, IN, UNDER OR MAY BE PRODUCED FROM SAID REAL PROPERTY ALL SALT WATER (WATER CONTAINING OVER 10,000 P.P.M. T.D.S.) WHICH IS IN, UNDER OR MAY BE PRODUCED FROM SAID REAL PROPERTY; TOGETHER WITH THE SPECIFIC RIGHTS ENUMERATED AND MADE A PART OF THEREIN, ALL AS RESERVED BY TENNECO WEST, INC., A DELAWARE CORPORATION, IN DEED RECORDED AUGUST 31, 1988 IN BOOK 6158 PAGE 1098, OF OFFICIAL RECORDS.

PARCEL 5: (KRGW 1 UNIT A UNIT A9 AND UNIT B UNIT B5)

SECTION 19, TOWNSHIP 30 SOUTH, RANGE 25 EAST, MOUNT DIABLO MERIDIAN, IN THE UNINCORPORATED AREA OF THE COUNTY OF KERN, STATE OF CALIFORNIA, ACCORDING TO THE OFFICIAL PLAT THEREOF.

Page 3 Order No. 696028

# DESCRIPTION

EXCEPT THAT PORTION CONVEYED TO THE KERN COUNTY WATER AGENCY, A POLITICAL SUBDIVISION OF THE STATE OF CALIFORNIA, FOR THE CROSS-VALLEY CANAL BY FINAL ORDER OF CONDEMNATION, SUPERIOR COURT, KERN COUNTY, CASE NUMBER 126302, A CERTIFIED COPY THEREOF WAS RECORDED DECEMBER 1, 1981 IN BOOK 5421 PAGE 1531 OF OFFICIAL RECORDS OF SAID COUNTY.

ALSO EXCEPT FROM THE EAST HALF OF THE SOUTHEAST QUARTER OF THE SOUTHWEST QUARTER OF THE SOUTHWEST QUARTER, THE SOUTHWEST QUARTER OF THE SOUTHEAST QUARTER OF THE SOUTHWEST QUARTER OF THE SOUTHWEST QUARTER, AND THE WEST HALF OF THE SOUTHEAST QUARTER OF THE SOUTHWEST QUARTER OF SAID SECTION, ALL OF THE OIL, GAS AND OTHER MINERALS OF WHATSOEVER KIND OR CHARACTER WHETHER NOW KNOWN TO EXIST OR HEREAFTER DISCOVERED (IT BEING INTENDED THAT THE WORD "MINERALS" AS USED IN THIS MINERAL GRANT DEED SHALL BE DEFINED IN THE BROADEST SENSE OF THE WORD AND SHALL INCLUDE, BUT NOT BE LIMITED TO ALL HYDROCARBONS AND ALL OTHER MINERALS SUBSTANCES AND PRODUCTS, BOTH METALLIC AND NON-METALLIC, SOLID, LIQUID, OR GASEOUS), WHICH ARE UPON, IN, UNDER OR MAY BE PRODUCED FROM THE SURFACE THEREOF DOWN TO A DEPTH OF 12,000 FEET BELOW THE SURFACE OF SAID LAND, INCLUDING ALL RIGHTS OF REVERTER; ALL SALT WATER WHICH IS IN, UNDER OR MAY BE PRODUCED FROM SAID LANDS, THE EXCLUSIVE RIGHT, BY WHATSOEVER METHODS NOW OR HEREAFTER KNOWN, AS GRANTEE DEEMS ADVISABLE, TO PROSPECT FOR, INVESTIGATE, EXPLORE FOR, DRILL FOR, PRODUCE, MINE, EXTRACT, REMOVE AND REDUCE TO GRANTEE'S EXCLUSIVE POSSESSION AND OWNERSHIP, ALL OIL, GAS, SALT WATER AND ALL OTHER MINERALS WHICH ARE UPON, IN, UNDER OR MAY PRODUCED FROM SAID LANDS, AS GRANTED TO TENNECO LT CORPORATION, A DELAWARE CORPORATION, BY DEED RECORDED DECEMBER 10, 1974 IN BOOK 4872 PAGE 170 OF OFFICIAL RECORDS.

ALSO EXCEPT ALL OIL, GAS AND OTHER HYDROCARBONS AND ALL OTHER MINERALS OF WHATEVER KIND OR CHARACTER (ALL HEREIN COLLECTIVELY CALLED "MINERALS") NOW KNOWN TO EXIST OR HEREAFTER DISCOVERED (IT BEING INTENDED THAT THE WORD "MINERALS" AS USED HEREIN SHALL BE DEFINED IN THE BROADEST SENSE OF THE WORD AND SHALL INCLUDE, BUT NOT BE LIMITED TO OIL, GAS, OTHER HYDROCARBONS AND ALL OTHER MINERAL SUBSTANCES AND PRODUCTS, BOTH METALLIC AND NON-METALLIC, SOLID, LIQUID, OR GASEOUS), WHICH ARE UPON, IN, UNDER OR MAY BE PRODUCED FROM SAID REAL PROPERTY ALL SALT WATER (WATER CONTAINING OVER 10,000 P.P.M. T.D.S.) WHICH IS IN, UNDER OR MAY BE PRODUCED FROM SAID REAL PROPERTY; TOGETHER WITH THE SPECIFIC RIGHTS ENUMERATED AND MADE A PART OF THEREIN, ALL AS RESERVED BY TENNECO WEST, INC., A DELAWARE CORPORATION, IN DEED RECORDED AUGUST 31, 1988 IN BOOK 6158 PAGE 1098, OF OFFICIAL RECORDS.

PARCEL 6: (KRGW-1 UNIT A UNIT A4)

THAT PORTION OF THE SOUTH HALF OF SECTION 6, TOWNSHIP 30 SOUTH, RANGE 25 EAST, MOUNT DIABLO MERIDIAN, IN THE UNINCORPORATED AREA OF THE COUNTY OF KERN, STATE OF CALIFORNIA, ACCORDING TO THE OFFICIAL PLAT THEREOF, LYING SOUTHWESTERLY OF THE SOUTHWESTERLY LINE OF THE STATE HIGHWAY AS GRANTED TO THE STATE OF CALIFORNIA, BY DEED RECORDED MARCH 24, 1967 IN BOOK 4037 PAGE 193 OF OFFICIAL RECORDS OF SAID KERN COUNTY, AND CONTAINING AN AREA OF 319 ACRES, MORE OR LESS.

EXCEPT ALL OIL, GAS AND OTHER HYDROCARBONS AND ALL OTHER MINERALS OF WHATEVER KIND OR CHARACTER (ALL HEREIN COLLECTIVELY CALLED "MINERALS") NOW KNOWN TO EXIST OR HEREAFTER DISCOVERED (IT BEING INTENDED THAT THE WORD "MINERALS" AS USED HEREIN SHALL BE DEFINED IN THE BROADEST SENSE OF THE WORD AND SHALL INCLUDE, BUT NOT BE LIMITED TO OIL, GAS, OTHER HYDROCARBONS AND ALL OTHER MINERAL SUBSTANCES AND PRODUCTS, BOTH METALLIC AND NON-METALLIC, SOLID, LIQUID, OR GASEOUS), WHICH Page 4 Order No. 696028

#### DESCRIPTION

ARE UPON, IN, UNDER OR MAY BE PRODUCED FROM SAID REAL PROPERTY ALL SALT WATER (WATER CONTAINING OVER 10,000 P.P.M. T.D.S.) WHICH IS IN, UNDER OR MAY BE PRODUCED FROM SAID REAL PROPERTY; TOGETHER WITH THE SPECIFIC RIGHTS ENUMERATED AND MADE A PART OF THEREIN, ALL AS RESERVED BY TENNECO WEST, INC., A DELAWARE CORPORATION, IN DEED RECORDED AUGUST 31, 1988 IN BOOK 6158 PAGE 1098, OF OFFICIAL RECORDS.

PARCEL 7: (KRGW-1 UNIT A UNIT A4)

THAT PORTION OF THE SOUTHWEST QUARTER OF SECTION 5, TOWNSHIP 30 SOUTH, RANGE 25 EAST, MOUNT DIABLO MERIDIAN, IN THE UNINCORPORATED AREA OF THE COUNTY OF KERN, STATE OF CALIFORNIA, ACCORDING TO THE OFFICIAL PLAT THEREOF, LYING SOUTHWESTERLY OF THE SOUTHWESTERLY LINE OF THE STATE HIGHWAY AS GRANTED TO THE STATE OF CALIFORNIA, BY DEED RECORDED MARCH 24, 1967 IN BOOK 4037 PAGE 193, OF OFFICIAL RECORDS OF SAID KERN COUNTY.

EXCEPT ALL OIL, GAS AND OTHER HYDROCARBONS AND ALL OTHER MINERALS OF WHATEVER KIND OR CHARACTER (ALL HEREIN COLLECTIVELY CALLED "MINERALS") NOW KNOWN TO EXIST OR HEREAFTER DISCOVERED (IT BEING INTENDED THAT THE WORD "MINERALS" AS USED HEREIN SHALL BE DEFINED IN THE BROADEST SENSE OF THE WORD AND SHALL INCLUDE, BUT NOT BE LIMITED TO OIL, GAS, OTHER HYDROCARBONS AND ALL OTHER MINERAL SUBSTANCES AND PRODUCTS, BOTH METALLIC AND NON-METALLIC, SOLID, LIQUID, OR GASEOUS), WHICH ARE UPON, IN, UNDER OR MAY BE PRODUCED FROM SAID REAL PROPERTY ALL SALT WATER (WATER CONTAINING OVER 10,000 P.P.M. T.D.S.) WHICH IS IN, UNDER OR MAY BE PRODUCED FROM SAID REAL PROPERTY; TOGETHER WITH THE SPECIFIC RIGHTS ENUMERATED AND MADE A PART OF THEREIN, ALL AS RESERVED BY TENNECO WEST, INC., A DELAWARE CORPORATION, IN DEED RECORDED AUGUST 31, 1988 IN BOOK 6158 PAGE 1098, OF OFFICIAL RECORDS.

PARCEL 8: (KRGW-1 UNIT A UNIT A5)

SECTION 7, TOWNSHIP 30 SOUTH, RANGE 25 EAST, MOUNT DIABLO MERIDIAN, IN THE UNINCORPORATED AREA OF THE COUNTY OF KERN, STATE OF CALIFORNIA, ACCORDING TO THE OFFICIAL PLAT THEREOF.

EXCEPT ALL OIL, GAS AND OTHER HYDROCARBONS AND ALL OTHER MINERALS OF WHATEVER KIND OR CHARACTER (ALL HEREIN COLLECTIVELY CALLED "MINERALS") NOW KNOWN TO EXIST OR HEREAFTER DISCOVERED (IT BEING INTENDED THAT THE WORD "MINERALS" AS USED HEREIN SHALL BE DEFINED IN THE BROADEST SENSE OF THE WORD AND SHALL INCLUDE, BUT NOT BE LIMITED TO OIL, GAS, OTHER HYDROCARBONS AND ALL OTHER MINERAL SUBSTANCES AND PRODUCTS, BOTH METALLIC AND NON-METALLIC, SOLID, LIQUID, OR GASEOUS), WHICH ARE UPON, IN, UNDER OR MAY BE PRODUCED FROM SAID REAL PROPERTY ALL SALT WATER (WATER CONTAINING OVER 10,000 P.P.M. T.D.S.) WHICH IS IN, UNDER OR MAY BE PRODUCED FROM SAID REAL PROPERTY; TOGETHER WITH THE SPECIFIC RIGHTS ENUMERATED AND MADE A PART OF THEREIN, ALL AS RESERVED BY TENNECO WEST, INC., A DELAWARE CORPORATION, IN DEED RECORDED AUGUST 31, 1988 IN BOOK 6158 PAGE 1098, OF OFFICIAL RECORDS.

PARCEL 9: (KRGW-A UNIT A UNIT A6)

THAT PORTION OF SECTION 8, TOWNSHIP 30 SOUTH, RANGE 25 EAST, MOUNT DIABLO MERIDIAN, IN THE UNINCORPORATED AREA OF THE COUNTY OF KERN, STATE OF CALIFORNIA, ACCORDING TO THE OFFICIAL PLAT THEREOF, LYING SOUTHWESTERLY OF THE SOUTHWESTERLY LINE OF THE STATE HIGHWAY AS GRANTED TO THE STATE OF CALIFORNIA BY DEED RECORDED MARCH 24, 1967 IN BOOK 4037 PAGE 193, OF OFFICIAL RECORDS OF SAID KERN COUNTY. Page 5 Order No. 696028

### DESCRIPTION

EXCEPT THOSE PORTIONS CONVEYED TO THE KERN COUNTY WATER AGENCY, A POLITICAL SUBDIVISION OF THE STATE OF CALIFORNIA, FOR THE CROSS-VALLEY CANAL AND CROSS-VALLEY CANAL PUMPING PLAT NUMBER 1, BY FINAL ORDER OF CONDEMNATION, SUPERIOR COURT, KERN COUNTY, CASE NUMBER 126302, A CERTIFIED COPY THEREOF WAS RECORDED DECEMBER 1, 1981 IN BOOK 5421 PAGE 1531, OF OFFICIAL RECORDS.

ALSO EXCEPT ALL OIL, GAS AND OTHER HYDROCARBONS AND ALL OTHER MINERALS OF WHATEVER KIND OR CHARACTER (ALL HEREIN COLLECTIVELY CALLED "MINERALS") NOW KNOWN TO EXIST OR HEREAFTER DISCOVERED (IT BEING INTENDED THAT THE WORD "MINERALS" AS USED HEREIN SHALL BE DEFINED IN THE BROADEST SENSE OF THE WORD AND SHALL INCLUDE, BUT NOT BE LIMITED TO OIL, GAS, OTHER HYDROCARBONS AND ALL OTHER MINERAL SUBSTANCES AND PRODUCTS, BOTH METALLIC AND NON-METALLIC, SOLID, LIQUID, OR GASEOUS), WHICH ARE UPON, IN, UNDER OR MAY BE PRODUCED FROM SAID REAL PROPERTY ALL SALT WATER (WATER CONTAINING OVER 10,000 P.P.M. T.D.S.) WHICH IS IN, UNDER OR MAY BE PRODUCED FROM SAID REAL PROPERTY; TOGETHER WITH THE SPECIFIC RIGHTS ENUMERATED AND MADE A PART OF THEREIN, ALL AS RESERVED BY TENNECO WEST, INC., A DELAWARE CORPORATION, IN DEED RECORDED AUGUST 31, 1988 IN BOOK 6158 PAGE 1098, OF OFFICIAL RECORDS.

PARCEL 10: (KRGW-1 UNIT B UNIT B1)

THAT PORTION OF SECTION 9, TOWNSHIP 30 SOUTH, RANGE 25 EAST, MOUNT DIABLO MERIDIAN, IN THE UNINCORPORATED AREA OF THE COUNTY OF KERN, STATE OF CALIFORNIA, ACCORDING TO THE OFFICIAL PLAT THEREOF, LYING SOUTHWESTERLY OF THE SOUTHWESTERLY LINE OF THE STATE HIGHWAY AS GRANTED TO THE STATE OF CALIFORNIA BY DEED RECORDED MARCH 24, 1967 IN BOOK 4037 PAGE 193, OF OFFICIAL RECORDS OF SAID COUNTY.

EXCEPT THOSE PORTIONS CONVEYED TO THE KERN COUNTY WATER AGENCY, A POLITICAL SUBDIVISION OF THE STATE OF CALIFORNIA, FOR THE CROSS-VALLEY CANAL AND CROSS-VALLEY CANAL PUMPING PLAT NUMBER 1, BY FINAL ORDER OF CONDEMNATION, SUPERIOR COURT, KERN COUNTY, CASE NUMBER 126302, A CERTIFIED COPY THEREOF WAS RECORDED DECEMBER 1, 1981 IN BOOK 5421 PAGE 1531, OF OFFICIAL RECORDS.

ALSO EXCEPT ALL OIL, GAS AND OTHER HYDROCARBONS AND ALL OTHER MINERALS OF WHATEVER KIND OR CHARACTER (ALL HEREIN COLLECTIVELY CALLED "MINERALS") NOW KNOWN TO EXIST OR HEREAFTER DISCOVERED (IT BEING INTENDED THAT THE WORD "MINERALS" AS USED HEREIN SHALL BE DEFINED IN THE BROADEST SENSE OF THE WORD AND SHALL INCLUDE, BUT NOT BE LIMITED TO OIL, GAS, OTHER HYDROCARBONS AND ALL OTHER MINERAL SUBSTANCES AND PRODUCTS, BOTH METALLIC AND NON-METALLIC, SOLID, LIQUID, OR GASEOUS), WHICH ARE UPON, IN, UNDER OR MAY BE PRODUCED FROM SAID REAL PROPERTY ALL SALT WATER (WATER CONTAINING OVER 10,000 P.P.M. T.D.S.) WHICH IS IN, UNDER OR MAY BE PRODUCED FROM SAID REAL PROPERTY; TOGETHER WITH THE SPECIFIC RIGHTS ENUMERATED AND MADE A PART OF THEREIN, ALL AS RESERVED BY TENNECO WEST, INC., A DELAWARE CORPORATION, IN DEED RECORDED AUGUST 31, 1988 IN BOOK 6158 PAGE 1098, OF OFFICIAL RECORDS.

PARCEL 11: (KRGW-A UNIT A UNIT A7 AND UNIT B UNIT B4)

SECTION 17, TOWNSHIP 30 SOUTH, RANGE 25 EAST, MOUNT DIABLO MERIDIAN, IN THE UNINCORPORATED AREA OF THE COUNTY OF KERN, STATE OF CALIFORNIA, ACCORDING TO THE OFFICIAL PLAT THEREOF.

EXCEPT THAT PORTION CONVEYED TO THE KERN COUNTY WATER AGENCY, A POLITICAL SUBDIVISION OF THE STATE OF CALIFORNIA, FOR THE CROSS-VALLEY CANAL BY FINAL

Page 6 Order No. 696028

### DESCRIPTION

ORDER OF CONDEMNATION, SUPERIOR COURT, KERN COUNTY, CASE NUMBER 126302, A CERTIFIED COPY THEREOF WAS RECORDED DECEMBER 1, 1981 IN BOOK 5421 PAGE 1531, OF OFFICIAL RECORDS.

ALSO EXCEPT ALL OIL, GAS AND OTHER HYDROCARBONS AND ALL OTHER MINERALS OF WHATEVER KIND OR CHARACTER (ALL HEREIN COLLECTIVELY CALLED "MINERALS") NOW KNOWN TO EXIST OR HEREAFTER DISCOVERED (IT BEING INTENDED THAT THE WORD "MINERALS" AS USED HEREIN SHALL BE DEFINED IN THE BROADEST SENSE OF THE WORD AND SHALL INCLUDE, BUT NOT BE LIMITED TO OIL, GAS, OTHER HYDROCARBONS AND ALL OTHER MINERAL SUBSTANCES AND PRODUCTS, BOTH METALLIC AND NON-METALLIC, SOLID, LIQUID, OR GASEOUS), WHICH ARE UPON, IN, UNDER OR MAY BE PRODUCED FROM SAID REAL PROPERTY ALL SALT WATER (WATER CONTAINING OVER 10,000 P.P.M. T.D.S.) WHICH IS IN, UNDER OR MAY BE PRODUCED FROM SAID REAL PROPERTY; TOGETHER WITH THE SPECIFIC RIGHTS ENUMERATED AND MADE A PART OF THEREIN, ALL AS RESERVED BY TENNECO WEST, INC., A DELAWARE CORPORATION, IN DEED RECORDED AUGUST 31, 1988 IN BOOK 6158 PAGE 1098, OF OFFICIAL RECORDS.

PARCEL 12: (KRGW-1 UNIT B UNIT B3)

THAT PORTION OF SECTION 16, TOWNSHIP 30 SOUTH, RANGE 25 EAST, MOUNT DIABLO MERIDIAN, IN THE UNINCORPORATED AREA OF THE COUNTY OF KERN, STATE OF CALIFORNIA, ACCORDING TO THE OFFICIAL PLAT THEREOF, LYING SOUTHWESTERLY OF THE SOUTHWESTERLY LINE OF THE STATE HIGHWAY AS GRANTED TO THE STATE OF CALIFORNIA BY DEED RECORDED MARCH 24, 1967 IN BOOK 4037 PAGE 193, OF OFFICIAL RECORDS.

EXCEPT THAT PORTION CONVEYED TO THE KERN COUNTY WATER AGENCY, A POLITICAL SUBDIVISION OF THE STATE OF CALIFORNIA, FOR THE CROSS-VALLEY CANAL BY FINAL ORDER OF CONDEMNATION, SUPERIOR COURT, KERN COUNTY, CASE NUMBER 126302, A CERTIFIED COPY THEREOF WAS RECORDED DECEMBER 1, 1981 IN BOOK 5421 PAGE 1531, OF OFFICIAL RECORDS.

ALSO EXCEPT ALL OIL, GAS AND OTHER HYDROCARBONS AND ALL OTHER MINERALS OF WHATEVER KIND OR CHARACTER (ALL HEREIN COLLECTIVELY CALLED "MINERALS") NOW KNOWN TO EXIST OR HEREAFTER DISCOVERED (IT BEING INTENDED THAT THE WORD "MINERALS" AS USED HEREIN SHALL BE DEFINED IN THE BROADEST SENSE OF THE WORD AND SHALL INCLUDE, BUT NOT BE LIMITED TO OIL, GAS, OTHER HYDROCARBONS AND ALL OTHER MINERAL SUBSTANCES AND PRODUCTS, BOTH METALLIC AND NON-METALLIC, SOLID, LIQUID, OR GASEOUS), WHICH ARE UPON, IN, UNDER OR MAY BE PRODUCED FROM SAID REAL PROPERTY ALL SALT WATER (WATER CONTAINING OVER 10,000 P.P.M. T.D.S.) WHICH IS IN, UNDER OR MAY BE PRODUCED FROM SAID REAL PROPERTY; TOGETHER WITH THE SPECIFIC RIGHTS ENUMERATED AND MADE A PART OF THEREIN, ALL AS RESERVED BY TENNECO WEST, INC., A DELAWARE CORPORATION, IN DEED RECORDED AUGUST 31, 1988 IN BOOK 6158 PAGE 1098, OF OFFICIAL RECORDS.

PARCEL 13: (KRGW-1 UNIT B UNIT B2)

THAT PORTION OF SECTION 15, TOWNSHIP 30 SOUTH, RANGE 25 EAST, MOUNT DIABLO MERIDIAN, IN THE UNINCORPORATED AREA OF THE COUNTY OF KERN, STATE OF CALIFORNIA, ACCORDING TO THE OFFICIAL PLAT THEREOF, LYING SOUTHWESTERLY OF THE SOUTHWESTERLY LINE OF THE STATE HIGHWAY AS GRANTED TO THE STATE OF CALIFORNIA BY DEED RECORDED MARCH 24, 1967 IN BOOK 4037 PAGE 193, OF OFFICIAL RECORDS, CONTAINING AN AREA OF 154 ACRES, MORE OR LESS.

EXCEPT ALL OIL, GAS AND OTHER HYDROCARBONS AND ALL OTHER MINERALS OF WHATEVER KIND OR CHARACTER (ALL HEREIN COLLECTIVELY CALLED "MINERALS") NOW KNOWN TO EXIST Page 7 Order No. 696028

## DESCRIPTION

OR HEREAFTER DISCOVERED (IT BEING INTENDED THAT THE WORD "MINERALS" AS USED HEREIN SHALL BE DEFINED IN THE BROADEST SENSE OF THE WORD AND SHALL INCLUDE, BUT NOT BE LIMITED TO OIL, GAS, OTHER HYDROCARBONS AND ALL OTHER MINERAL SUBSTANCES AND PRODUCTS, BOTH METALLIC AND NON-METALLIC, SOLID, LIQUID, OR GASEOUS), WHICH ARE UPON, IN, UNDER OR MAY BE PRODUCED FROM SAID REAL PROPERTY ALL SALT WATER (WATER CONTAINING OVER 10,000 P.P.M. T.D.S.) WHICH IS IN, UNDER OR MAY BE PRODUCED FROM SAID REAL PROPERTY; TOGETHER WITH THE SPECIFIC RIGHTS ENUMERATED AND MADE A PART OF THEREIN, ALL AS RESERVED BY TENNECO WEST, INC., A DELAWARE CORPORATION, IN DEED RECORDED AUGUST 31, 1988 IN BOOK 6158 PAGE 1098, OF OFFICIAL RECORDS.

PARCEL 14: (KRGW-1 UNIT B UNIT B6)

SECTION 20, TOWNSHIP 30 SOUTH, RANGE 25 EAST, MOUNT DIABLO MERIDIAN, IN THE UNINCORPORATED AREA OF THE COUNTY OF KERN, STATE OF CALIFORNIA, ACCORDING TO THE OFFICIAL PLAT THEREOF.

EXCEPT THAT PORTION CONVEYED TO THE KERN COUNTY WATER AGENCY, A POLITICAL SUBDIVISION OF THE STATE OF CALIFORNIA, FOR THE CROSS-VALLEY CANAL BY FINAL ORDER OF CONDEMNATION, SUPERIOR COURT, KERN COUNTY, CASE NUMBER 126302, A CERTIFIED COPY THEREOF WAS RECORDED DECEMBER 1, 1981 IN BOOK 5421 PAGE 1531, OF OFFICIAL RECORDS.

ALSO EXCEPT FROM THE SOUTHWEST QUARTER OF THE SOUTHEAST QUARTER OF THE SOUTHWEST QUARTER AND THE SOUTH HALF OF THE SOUTHWEST QUARTER OF THE SOUTHWEST QUARTER OF SAID SECTION, ALL OF THE OIL, GAS AND OTHER MINERALS OF WHATSOEVER KIND OR CHARACTER WHETHER NOW KNOWN TO EXIST OR HEREAFTER DISCOVERED (IT BEING INTENDED THAT THE WORD "MINERALS" AS USED IN THIS MINERAL GRANT DEED SHALL BE DEFINED IN THE BROADEST SENSE OF THE WORD AND SHALL INCLUDE, BUT NOT BE LIMITED TO ALL HYDROCARBONS AND ALL OTHER MINERALS SUBSTANCES AND PRODUCTS, BOTH METALLIC AND NON-METALLIC, SOLID, LIQUID, OR GASEOUS), WHICH ARE UPON, IN, UNDER OR MAY BE PRODUCED FROM THE SURFACE THEREOF DOWN TO A DEPTH OF 12,000 FEET BELOW THE SURFACE OF SAID LAND, INCLUDING ALL RIGHTS OF REVERTER; ALL SALT WATER WHICH IS IN, UNDER OR MAY BE PRODUCED FROM SAID LANDS, THE EXCLUSIVE RIGHT, BY WHATSOEVER METHODS NOW OR HEREAFTER KNOWN, AS GRANTEE DEEMS ADVISABLE, TO PROSPECT FOR, INVESTIGATE, EXPLORE FOR, DRILL FOR, PRODUCE, MINE, EXTRACT, REMOVE AND REDUCE TO GRANTEE'S EXCLUSIVE POSSESSION AND OWNERSHIP, ALL OIL, GAS, SALT WATER AND ALL OTHER MINERALS WHICH ARE UPON, IN, UNDER OR MAY PRODUCED FROM SAID LANDS, AS GRANTED TO TENNECO LT CORPORATION, A DELAWARE CORPORATION, BY DEED RECORDED DECEMBER 10, 1974 IN BOOK 4872 PAGE 170 OF OFFICIAL RECORDS.

ALSO EXCEPT ALL OIL, GAS AND OTHER HYDROCARBONS AND ALL OTHER MINERALS OF WHATEVER KIND OR CHARACTER (ALL HEREIN COLLECTIVELY CALLED "MINERALS") NOW KNOWN TO EXIST OR HEREAFTER DISCOVERED (IT BEING INTENDED THAT THE WORD "MINERALS" AS USED HEREIN SHALL BE DEFINED IN THE BROADEST SENSE OF THE WORD AND SHALL INCLUDE, BUT NOT BE LIMITED TO OIL, GAS, OTHER HYDROCARBONS AND ALL OTHER MINERAL SUBSTANCES AND PRODUCTS, BOTH METALLIC AND NON-METALLIC, SOLID, LIQUID, OR GASEOUS), WHICH ARE UPON, IN, UNDER OR MAY BE PRODUCED FROM SAID REAL PROPERTY ALL SALT WATER (WATER CONTAINING OVER 10,000 P.P.M. T.D.S.) WHICH IS IN, UNDER OR MAY BE PRODUCED FROM SAID REAL PROPERTY; TOGETHER WITH THE SPECIFIC RIGHTS ENUMERATED AND MADE A PART OF THEREIN, ALL AS RESERVED BY TENNECO WEST, INC., A DELAWARE CORPORATION, IN DEED RECORDED AUGUST 31, 1988 IN BOOK 6158 PAGE 1098, OF OFFICIAL RECORDS.

PARCEL 15: (KRGW-1 UNIT B UNIT B7)

Page 8 Order No. 696028

#### DESCRIPTION

THE NORTH HALF OF SECTION 21, TOWNSHIP 30 SOUTH, RANGE 25 EAST, MOUNT DIABLO MERIDIAN, IN THE UNINCORPORATED AREA OF THE COUNTY OF KERN, STATE OF CALIFORNIA, ACCORDING TO THE OFFICIAL PLAT THEREOF, CONTAINING AN AREA OF 320 ACRES, MORE OR LESS.

EXCEPT ALL OIL, GAS AND OTHER HYDROCARBONS AND ALL OTHER MINERALS OF WHATEVER KIND OR CHARACTER (ALL HEREIN COLLECTIVELY CALLED "MINERALS") NOW KNOWN TO EXIST OR HEREAFTER DISCOVERED (IT BEING INTENDED THAT THE WORD "MINERALS" AS USED HEREIN SHALL BE DEFINED IN THE BROADEST SENSE OF THE WORD AND SHALL INCLUDE, BUT NOT BE LIMITED TO OIL, GAS, OTHER HYDROCARBONS AND ALL OTHER MINERAL SUBSTANCES AND PRODUCTS, BOTH METALLIC AND NON-METALLIC, SOLID, LIQUID, OR GASEOUS), WHICH ARE UPON, IN, UNDER OR MAY BE PRODUCED FROM SAID REAL PROPERTY ALL SALT WATER (WATER CONTAINING OVER 10,000 P.P.M. T.D.S.) WHICH IS IN, UNDER OR MAY BE PRODUCED FROM SAID REAL PROPERTY; TOGETHER WITH THE SPECIFIC RIGHTS ENUMERATED AND MADE A PART OF THEREIN, ALL AS RESERVED BY TENNECO WEST, INC., A DELAWARE CORPORATION, IN DEED RECORDED AUGUST 31, 1988 IN BOOK 6158 PAGE 1098, OF OFFICIAL RECORDS.

PARCEL 16: (KRGW-1 UNIT B UNIT B8)

THAT PORTION OF THE NORTHEAST QUARTER OF SECTION 22, TOWNSHIP 30 SOUTH, RANGE 25 EAST, MOUNT DIABLO MERIDIAN, IN THE UNINCORPORATED AREA OF THE COUNTY OF KERN, STATE OF CALIFORNIA, ACCORDING TO THE OFFICIAL PLAT THEREOF, LYING SOUTHWESTERLY OF THE SOUTHWESTERLY LINE OF THE STATE HIGHWAY AS GRANTED TO STATE OF CALIFORNIA BY DEED RECORDED MARCH 24, 1967 IN BOOK 4037 PAGE 193, OF OFFICIAL RECORDS.

EXCEPT ALL OIL, GAS AND OTHER HYDROCARBONS AND ALL OTHER MINERALS OF WHATEVER KIND OR CHARACTER (ALL HEREIN COLLECTIVELY CALLED "MINERALS") NOW KNOWN TO EXIST OR HEREAFTER DISCOVERED (IT BEING INTENDED THAT THE WORD "MINERALS" AS USED HEREIN SHALL BE DEFINED IN THE BROADEST SENSE OF THE WORD AND SHALL INCLUDE, BUT NOT BE LIMITED TO OIL, GAS, OTHER HYDROCARBONS AND ALL OTHER MINERAL SUBSTANCES AND PRODUCTS, BOTH METALLIC AND NON-METALLIC, SOLID, LIQUID, OR GASEOUS), WHICH ARE UPON, IN, UNDER OR MAY BE PRODUCED FROM SAID REAL PROPERTY ALL SALT WATER (WATER CONTAINING OVER 10,000 P.P.M. T.D.S.) WHICH IS IN, UNDER OR MAY BE PRODUCED FROM SAID REAL PROPERTY; TOGETHER WITH THE SPECIFIC RIGHTS ENUMERATED AND MADE A PART OF THEREIN, ALL AS RESERVED BY TENNECO WEST, INC., A DELAWARE CORPORATION, IN DEED RECORDED AUGUST 31, 1988 IN BOOK 6158 PAGE 1098, OF OFFICIAL RECORDS.

PARCEL 17: (KRGW-1 UNIT B UNIT B9 AND UNIT C UNIT C6)

THAT PORTION OF THE WEST HALF, AND THAT PORTION OF THE SOUTHEAST QUARTER OF SECTION 23, TOWNSHIP 30 SOUTH, RANGE 25 EAST, MOUNT DIABLO MERIDIAN, IN THE UNINCORPORATED AREA OF THE COUNTY OF KERN, STATE OF CALIFORNIA, ACCORDING TO THE OFFICIAL PLAT THEREOF, LYING SOUTHWESTERLY OF THE SOUTHWESTERLY LINE OF THE STATE HIGHWAY AS GRANTED TO STATE OF CALIFORNIA BY DEED RECORDED MARCH 24, 1967 IN BOOK 4037 PAGE 193, OF OFFICIAL RECORDS.

EXCEPT THAT PORTION CONVEYED TO WEST KERN WATER DISTRICT, BY DEED RECORDED AUGUST 22, 1988, BOOK 6155, PAGE 1405, OFFICIAL RECORDS.

ALSO EXCEPT ALL OIL, GAS AND OTHER HYDROCARBONS AND ALL OTHER MINERALS OF WHATEVER KIND OR CHARACTER (ALL HEREIN COLLECTIVELY CALLED "MINERALS") NOW KNOWN TO EXIST OR HEREAFTER DISCOVERED (IT BEING INTENDED THAT THE WORD "MINERALS" AS Page 9 Order No. 696028

## DESCRIPTION

USED HEREIN SHALL BE DEFINED IN THE BROADEST SENSE OF THE WORD AND SHALL INCLUDE, BUT NOT BE LIMITED TO OIL, GAS, OTHER HYDROCARBONS AND ALL OTHER MINERAL SUBSTANCES AND PRODUCTS, BOTH METALLIC AND NON-METALLIC, SOLID, LIQUID, OR GASEOUS), WHICH ARE UPON, IN, UNDER OR MAY BE PRODUCED FROM SAID REAL PROPERTY ALL SALT WATER (WATER CONTAINING OVER 10,000 P.P.M. T.D.S.) WHICH IS IN, UNDER OR MAY BE PRODUCED FROM SAID REAL PROPERTY; TOGETHER WITH THE SPECIFIC RIGHTS ENUMERATED AND MADE A PART OF THEREIN, ALL AS RESERVED BY TENNECO WEST, INC., A DELAWARE CORPORATION, IN DEED RECORDED AUGUST 31, 1988 IN BOOK 6158 PAGE 1098, OF OFFICIAL RECORDS.

PARCEL 18: (KRGW-1 UNIT C UNIT C3)

THE NORTHEAST QUARTER OF SECTION 28, TOWNSHIP 30 SOUTH, RANGE 25 EAST, MOUNT DIABLO MERIDIAN, IN THE UNINCORPORATED AREA OF THE COUNTY OF KERN, STATE OF CALIFORNIA, ACCORDING TO THE OFFICIAL PLAT THEREOF, CONTAINING AN AREA OF 160 ACRES, MORE OR LESS.

EXCEPT FROM THE SOUTHWEST QUARTER OF THE NORTHEAST QUARTER OF THE NORTHEAST QUARTER; THE SOUTH HALF OF THE NORTHWEST QUARTER OF THE NORTHEAST QUARTER; ALL OF THE OIL, GAS AND OTHER MINERALS OF WHATSOEVER KIND OR CHARACTER WHETHER NOW KNOWN TO EXIST OR HEREAFTER DISCOVERED (IT BEING INTENDED THAT THE WORD "MINERALS" AS USED IN THIS MINERAL GRANT DEED SHALL BE DEFINED IN THE BROADEST SENSE OF THE WORD AND SHALL INCLUDE, BUT NOT BE LIMITED TO ALL HYDROCARBONS AND ALL OTHER MINERALS SUBSTANCES AND PRODUCTS, BOTH METALLIC AND NON-METALLIC, SOLID, LIQUID, OR GASEOUS), WHICH ARE UPON, IN, UNDER OR MAY BE PRODUCED FROM THE SURFACE THEREOF DOWN TO A DEPTH OF 12,000 FEET BELOW THE SURFACE OF SAID LAND, INCLUDING ALL RIGHTS OF REVERTER; ALL SALT WATER WHICH IS IN, UNDER OR MAY BE PRODUCED FROM SAID LANDS, THE EXCLUSIVE RIGHT, BY WHATSOEVER METHODS NOW OR HEREAFTER KNOWN, AS GRANTEE DEEMS ADVISABLE, TO PROSPECT FOR, INVESTIGATE, EXPLORE FOR, DRILL FOR, PRODUCE, MINE, EXTRACT, REMOVE AND REDUCE TO GRANTEE'S EXCLUSIVE POSSESSION AND OWNERSHIP, ALL OIL, GAS, SALT WATER AND ALL OTHER MINERALS WHICH ARE UPON, IN, UNDER OR MAY PRODUCED FROM SAID LANDS, AS GRANTED TO TENNECO LT CORPORATION, A DELAWARE CORPORATION, BY DEED RECORDED DECEMBER 10, 1974 IN BOOK 4872 PAGE 170 OF OFFICIAL RECORDS.

ALSO EXCEPT ALL OIL, GAS AND OTHER HYDROCARBONS AND ALL OTHER MINERALS OF WHATEVER KIND OR CHARACTER (ALL HEREIN COLLECTIVELY CALLED "MINERALS") NOW KNOWN TO EXIST OR HEREAFTER DISCOVERED (IT BEING INTENDED THAT THE WORD "MINERALS" AS USED HEREIN SHALL BE DEFINED IN THE BROADEST SENSE OF THE WORD AND SHALL INCLUDE, BUT NOT BE LIMITED TO OIL, GAS, OTHER HYDROCARBONS AND ALL OTHER MINERAL SUBSTANCES AND PRODUCTS, BOTH METALLIC AND NON-METALLIC, SOLID, LIQUID, OR GASEOUS), WHICH ARE UPON, IN, UNDER OR MAY BE PRODUCED FROM SAID REAL PROPERTY ALL SALT WATER (WATER CONTAINING OVER 10,000 P.P.M. T.D.S.) WHICH IS IN, UNDER OR MAY BE PRODUCED FROM SAID REAL PROPERTY; TOGETHER WITH THE SPECIFIC RIGHTS ENUMERATED AND MADE A PART OF THEREIN, ALL AS RESERVED BY TENNECO WEST, INC., A DELAWARE CORPORATION, IN DEED RECORDED AUGUST 31, 1988 IN BOOK 6158 PAGE 1098, OF OFFICIAL RECORDS.

PARCEL 19: (KRGW-1 UNIT C UNIT C2)

SECTION 27, TOWNSHIP 30 SOUTH, RANGE 25 EAST, MOUNT DIABLO MERIDIAN, IN THE UNINCORPORATED AREA OF THE COUNTY OF KERN, STATE OF CALIFORNIA, ACCORDING TO THE OFFICIAL PLAT THEREOF, CONTAINING AN AREA OF 638 ACRES, MORE OR LESS.

EXCEPT FROM THE SOUTHWEST QUARTER OF THE SOUTHWEST QUARTER OF THE NORTHEAST

Page 10 Order No. 696028

#### DESCRIPTION

QUARTER; THE NORTHWEST QUARTER OF THE SOUTHEAST QUARTER OF THE NORTHWEST QUARTER; THE SOUTH HALF OF THE SOUTHEAST QUARTER OF THE NORTHWEST QUARTER; THE SOUTHWEST QUARTER OF THE NORTHWEST QUARTER; THE WEST HALF OF THE NORTHEAST QUARTER OF THE SOUTHEAST QUARTER; THE NORTHWEST QUARTER OF THE SOUTHEAST QUARTER; THE SOUTH HALF OF THE SOUTHEAST QUARTER; AND THE SOUTHWEST QUARTER OF SAID SECTION; ALL OF THE OIL, GAS AND OTHER MINERALS OF WHATSOEVER KIND OR CHARACTER WHETHER NOW KNOWN TO EXIST OR HEREAFTER DISCOVERED (IT BEING INTENDED THAT THE WORD "MINERALS" AS USED IN THIS MINERAL GRANT DEED SHALL BE DEFINED IN THE BROADEST SENSE OF THE WORD AND SHALL INCLUDE, BUT NOT BE LIMITED TO ALL HYDROCARBONS AND ALL OTHER MINERALS SUBSTANCES AND PRODUCTS, BOTH METALLIC AND NON-METALLIC, SOLID, LIQUID, OR GASEOUS), WHICH ARE UPON, IN, UNDER OR MAY BE PRODUCED FROM THE SURFACE THEREOF DOWN TO A DEPTH OF 12,000 FEET BELOW THE SURFACE OF SAID LAND, INCLUDING ALL RIGHTS OF REVERTER; ALL SALT WATER WHICH IS IN, UNDER OR MAY BE PRODUCED FROM SAID LANDS, THE EXCLUSIVE RIGHT, BY WHATSOEVER METHODS NOW OR HEREAFTER KNOWN, AS GRANTEE DEEMS ADVISABLE, TO PROSPECT FOR, INVESTIGATE, EXPLORE FOR, DRILL FOR, PRODUCE, MINE, EXTRACT, REMOVE AND REDUCE TO GRANTEE'S EXCLUSIVE POSSESSION AND OWNERSHIP, ALL OIL, GAS, SALT WATER AND ALL OTHER MINERALS WHICH ARE UPON, IN, UNDER OR MAY PRODUCED FROM SAID LANDS, AS GRANTED TO TENNECO LT CORPORATION, A DELAWARE CORPORATION, BY DEED RECORDED DECEMBER 10, 1974 IN BOOK 4872 PAGE 170 OF OFFICIAL RECORDS.

ALSO EXCEPT ALL OIL, GAS AND OTHER HYDROCARBONS AND ALL OTHER MINERALS OF WHATEVER KIND OR CHARACTER (ALL HEREIN COLLECTIVELY CALLED "MINERALS") NOW KNOWN TO EXIST OR HEREAFTER DISCOVERED (IT BEING INTENDED THAT THE WORD "MINERALS" AS USED HEREIN SHALL BE DEFINED IN THE BROADEST SENSE OF THE WORD AND SHALL INCLUDE, BUT NOT BE LIMITED TO OIL, GAS, OTHER HYDROCARBONS AND ALL OTHER MINERAL SUBSTANCES AND PRODUCTS, BOTH METALLIC AND NON-METALLIC, SOLID, LIQUID, OR GASEOUS), WHICH ARE UPON, IN, UNDER OR MAY BE PRODUCED FROM SAID REAL PROPERTY ALL SALT WATER (WATER CONTAINING OVER 10,000 P.P.M. T.D.S.) WHICH IS IN, UNDER OR MAY BE PRODUCED FROM SAID REAL PROPERTY; TOGETHER WITH THE SPECIFIC RIGHTS ENUMERATED AND MADE A PART OF THEREIN, ALL AS RESERVED BY TENNECO WEST, INC., A DELAWARE CORPORATION, IN DEED RECORDED AUGUST 31, 1988 IN BOOK 6158 PAGE 1098, OF OFFICIAL RECORDS.

PARCEL 20: (KRGW-1 UNIT C UNIT C1)

THE NORTHWEST QUARTER OF SECTION 26, TOWNSHIP 30 SOUTH, RANGE 25 EAST, MOUNT DIABLO MERIDIAN, IN THE COUNTY OF KERN, STATE OF CALIFRNIA, ACCORDING TO THE OFFICIAL PLAT THEREOF.

EXCEPT THE EAST HALF OF THE EAST HALF OF THE NORTHWEST QUARTER.

ALSO EXCEPT ALL OIL, GAS AND OTHER HYDROCARBONS AND ALL OTHER MINERALS OF WHATEVER KIND OR CHARACTER (ALL HEREIN COLLECTIVELY CALLED "MINERALS") NOW KNOWN TO EXIST OR HEREAFTER DISCOVERED (IT BEING INTENDED THAT THE WORD "MINERALS" AS USED HEREIN SHALL BE DEFINED IN THE BROADEST SENSE OF THE WORD AND SHALL INCLUDE, BUT NOT BE LIMITED TO OIL, GAS, OTHER HYDROCARBONS AND ALL OTHER MINERAL SUBSTANCES AND PRODUCTS, BOTH METALLIC AND NON-METALLIC, SOLID, LIQUID, OR GASEOUS), WHICH ARE UPON, IN, UNDER OR MAY BE PRODUCED FROM SAID REAL PROPERTY ALL SALT WATER (WATER CONTAINING OVER 10,000 P.P.M. T.D.S.) WHICH IS IN, UNDER OR MAY BE PRODUCED FROM SAID REAL PROPERTY; TOGETHER WITH THE SPECIFIC RIGHTS ENUMERATED AND MADE A PART OF THEREIN, ALL AS RESERVED BY TENNECO WEST, INC., A DELAWARE CORPORATION, IN DEED RECORDED AUGUST 31, 1988 IN BOOK 6158 PAGE 1098, OF OFFICIAL RECORDS. Page 11 DE Order No. 696028 PARCEL 21: (KRGW-1 UNIT C UNIT C4)

# DESCRIPTION

SECTION 34, TOWNSHIP 30 SOUTH, RANGE 25 EAST, MOUNT DIABLO MERIDIAN, IN THE UNINCORPORATED AREA OF THE COUNTY OF KERN, STATE OF CALIFORNIA, ACCORDING TO THE OFFICIAL PLAT THEREOF, CONTAINING AN AREA OF 639 ACRES, MORE OR LESS.

EXCEPT FROM THE NORTH HALF; THE NORTH HALF OF THE SOUTH HALF, THE NORTHEAST QUARTER OF THE SOUTHEAST QUARTER OF THE SOUTHWEST QUARTER; THE NORTH HALF OF THE SOUTHWEST QUARTER OF THE SOUTHEAST QUARTER; THE SOUTHEAST QUARTER OF THE SOUTHWEST QUARTER OF THE SOUTHEAST QUARTER; AND THE SOUTHEAST QUARTER OF THE SOUTHEAST QUARTER OF SAID SECTION, ALL OF THE OIL, GAS AND OTHER MINERALS OF WHATSOEVER KIND OR CHARACTER WHETHER NOW KNOWN TO EXIST OR HEREAFTER DISCOVERED (IT BEING INTENDED THAT THE WORD "MINERALS" AS USED IN THIS MINERAL GRANT DEED SHALL BE DEFINED IN THE BROADEST SENSE OF THE WORD AND SHALL INCLUDE, BUT NOT BE LIMITED TO ALL HYDROCARBONS AND ALL OTHER MINERALS SUBSTANCES AND PRODUCTS, BOTH METALLIC AND NON-METALLIC, SOLID, LIQUID, OR GASEOUS), WHICH ARE UPON, IN, UNDER OR MAY BE PRODUCED FROM THE SURFACE THEREOF DOWN TO A DEPTH OF 12,000 FEET BELOW THE SURFACE OF SAID LAND, INCLUDING ALL RIGHTS OF REVERTER; ALL SALT WATER WHICH IS IN, UNDER OR MAY BE PRODUCED FROM SAID LANDS, THE EXCLUSIVE RIGHT, BY WHATSOEVER METHODS NOW OR HEREAFTER KNOWN, AS GRANTEE DEEMS ADVISABLE, TO PROSPECT FOR, INVESTIGATE, EXPLORE FOR, DRILL FOR, PRODUCE, MINE, EXTRACT, REMOVE AND REDUCE TO GRANTEE'S EXCLUSIVE POSSESSION AND OWNERSHIP, ALL OIL, GAS, SALT WATER AND ALL OTHER MINERALS WHICH ARE UPON, IN, UNDER OR MAY PRODUCED FROM SAID LANDS, AS GRANTED TO TENNECO LT CORPORATION, A DELAWARE CORPORATION, BY DEED RECORDED DECEMBER 10, 1974 IN BOOK 4872 PAGE 170 OF OFFICIAL RECORDS.

ALSO EXCEPT ALL OIL, GAS AND OTHER HYDROCARBONS AND ALL OTHER MINERALS OF WHATEVER KIND OR CHARACTER (ALL HEREIN COLLECTIVELY CALLED "MINERALS") NOW KNOWN TO EXIST OR HEREAFTER DISCOVERED (IT BEING INTENDED THAT THE WORD "MINERALS" AS USED HEREIN SHALL BE DEFINED IN THE BROADEST SENSE OF THE WORD AND SHALL INCLUDE, BUT NOT BE LIMITED TO OIL, GAS, OTHER HYDROCARBONS AND ALL OTHER MINERAL SUBSTANCES AND PRODUCTS, BOTH METALLIC AND NON-METALLIC, SOLID, LIQUID, OR GASEOUS), WHICH ARE UPON, IN, UNDER OR MAY BE PRODUCED FROM SAID REAL PROPERTY ALL SALT WATER (WATER CONTAINING OVER 10,000 P.P.M. T.D.S.) WHICH IS IN, UNDER OR MAY BE PRODUCED FROM SAID REAL PROPERTY; TOGETHER WITH THE SPECIFIC RIGHTS ENUMERATED AND MADE A PART OF THEREIN, ALL AS RESERVED BY TENNECO WEST, INC., A DELAWARE CORPORATION, IN DEED RECORDED AUGUST 31, 1988 IN BOOK 6158 PAGE 1098, OF OFFICIAL RECORDS.

PARCEL 22: (KRGW-1 UNIT C UNIT C5)

SECTION 35, TOWNSHIP 30 SOUTH, RANGE 25 EAST, MOUNT DIABLO MERIDIAN, IN THE UNINCORPORATED AREA OF THE COUNTY OF KERN, STATE OF CALIFORNIA, ACCORDING TO THE OFFICIAL PLAT THEREOF.

EXCEPTING THEREFROM THAT PORTION DESCRIBED IN DIRECTOR'S DEED, KRGW-1-A, RECORDED MARCH 22, 1990, IN BOOK 6360, PAGE 1927 OF OFFICIAL RECORDS BEING MORE OR LESS RECITED HEREIN AS FOLLOWS:

THAT PORTION OF SECTION 35, TOWNSHIP 30 SOUTH, RANGE 25 EAST, MOUNT DIABLO MERIDIAN, COUNTY OF KERN, STATE OF CALIFORNIA, ACCORDING TO THE OFFICIAL PLAT THEREOF, LYING SOUTH OF THE SOUTH RIGHT OF WAY LINE OF STATE HIGHWAY 119, SAID RIGHT OF WAY BEING MORE PARTICULARLY DESCRIBED IN STATE HIGHWAY DEED TO THE STATE OF CALIFORNIA, RECORDED JANUARY 15, 1937, BOOK 683 PAGE 74, OFFICIAL RECORDS OF SAID KERN COUNTY. Page 12 Order No. 696028

# DESCRIPTION

EXCEPTING THEREFROM THE EAST 758.43 FEET OF SAID SECTION 35, AS DESCRIBED IN EASEMENT DEED TO THE STATE OF CALIFORNIA, RECORDED JANUARY 2, 1964 IN BOOK 3677 PAGE 293, OF OFFICIAL RECORDS OF SAID COUNTY.

EXCEPT FROM THE WEST HALF; THE NORTHWEST QUARTER OF THE NORTHWEST QUARTER OF THE NORTHEAST QUARTER; THE SOUTH HALF OF THE NORTHWEST QUARTER OF THE NORTHEAST QUARTER; THE SOUTHWEST QUARTER OF THE NORTHEAST QUARTER OF THE NORTHEAST QUARTER; THE SOUTHWEST QUARTER OF THE NORTHEAST QUARTER; THE WEST HALF OF THE SOUTHEAST QUARTER OF THE NORTHEAST QUARTER; THE NORTHWEST QUARTER OF THE SOUTHEAST QUARTER; THE WEST HALF OF THE NORTHEAST QUARTER OF THE SOUTHEAST QUARTER; THE NORTH HALF OF THE SOUTHWEST QUARTER OF THE SOUTHEAST QUARTER; THE SOUTHWEST QUARTER OF THE SOUTHWEST QUARTER OF THE SOUTHEAST QUARTER; AND THE NORTHWEST QUARTER OF THE SOUTHEAST QUARTER OF THE SOUTHEAST QUARTER OF SAID SECTION, ALL OF THE OIL, GAS AND OTHER MINERALS OF WHATSOEVER KIND OR CHARACTER WHETHER NOW KNOWN TO EXIST OR HEREAFTER DISCOVERED (IT BEING INTENDED THAT THE WORD "MINERALS" AS USED IN THIS MINERAL GRANT DEED SHALL BE DEFINED IN THE BROADEST SENSE OF THE WORD AND SHALL INCLUDE, BUT NOT BE LIMITED TO ALL HYDROCARBONS AND ALL OTHER MINERALS SUBSTANCES AND PRODUCTS, BOTH METALLIC AND NON-METALLIC, SOLID, LIQUID, OR GASEOUS), WHICH ARE UPON, IN, UNDER OR MAY BE PRODUCED FROM THE SURFACE THEREOF DOWN TO A DEPTH OF 12,000 FEET BELOW THE SURFACE OF SAID LAND, INCLUDING ALL RIGHTS OF REVERTER; ALL SALT WATER WHICH IS IN, UNDER OR MAY BE PRODUCED FROM SAID LANDS, THE EXCLUSIVE RIGHT, BY WHATSOEVER METHODS NOW OR HEREAFTER KNOWN, AS GRANTEE DEEMS ADVISABLE, TO PROSPECT FOR, INVESTIGATE, EXPLORE FOR, DRILL FOR, PRODUCE, MINE, EXTRACT, REMOVE AND REDUCE TO GRANTEE'S EXCLUSIVE POSSESSION AND OWNERSHIP, ALL OIL, GAS, SALT WATER AND ALL OTHER MINERALS WHICH ARE UPON, IN, UNDER OR MAY PRODUCED FROM SAID LANDS, AS GRANTED TO TENNECO LT CORPORATION, A DELAWARE CORPORATION, BY DEED RECORDED DECEMBER 10, 1974 IN BOOK 4872 PAGE 170 OF OFFICIAL RECORDS.

ALSO EXCEPT ALL OIL, GAS AND OTHER HYDROCARBONS AND ALL OTHER MINERALS OF WHATEVER KIND OR CHARACTER (ALL HEREIN COLLECTIVELY CALLED "MINERALS") NOW KNOWN TO EXIST OR HEREAFTER DISCOVERED (IT BEING INTENDED THAT THE WORD "MINERALS" AS USED HEREIN SHALL BE DEFINED IN THE BROADEST SENSE OF THE WORD AND SHALL INCLUDE, BUT NOT BE LIMITED TO OIL, GAS, OTHER HYDROCARBONS AND ALL OTHER MINERAL SUBSTANCES AND PRODUCTS, BOTH METALLIC AND NON-METALLIC, SOLID, LIQUID, OR GASEOUS), WHICH ARE UPON, IN, UNDER OR MAY BE PRODUCED FROM SAID REAL PROPERTY ALL SALT WATER (WATER CONTAINING OVER 10,000 P.P.M. T.D.S.) WHICH IS IN, UNDER OR MAY BE PRODUCED FROM SAID REAL PROPERTY; TOGETHER WITH THE SPECIFIC RIGHTS ENUMERATED AND MADE A PART OF THEREIN, ALL AS RESERVED BY TENNECO WEST, INC., A DELAWARE CORPORATION, IN DEED RECORDED AUGUST 31, 1988 IN BOOK 6158 PAGE 1098, OF OFFICIAL RECORDS.

PARCEL 23: (KRGW-3 UNIT A UNIT A1 AND UNIT B UNIT B1)

THE SOUTH HALF OF SECTION 3, TOWNSHIP 30 SOUTH, RANGE 25 EAST, MOUNT DIABLO MERIDIAN, IN THE UNINCORPORATED AREA OF THE COUNTY OF KERN, STATE OF CALIFORNIA, ACCORDING TO THE OFFICIAL PLAT THEREOF.

EXCEPT THAT PORTION CONVEYED TO THE KERN COUNTY WATER AGENCY, A POLITICAL SUBDIVISION OF THE STATE OF CALIFORNIA, FOR THE CROSS-VALLEY CANAL BY FINAL ORDER OR CONDEMNATION, SUPERIOR COURT, KERN COUNTY, CASE NUMBER 126302, A CERTIFIED COPY THEREOF WAS RECORDED DECEMBER 1, 1981 IN BOOK 5421 PAGE 1531, OF OFFICIAL RECORDS.

Page 13 Order No. 696028

#### DESCRIPTION

ALSO EXCEPT ALL OIL, GAS AND OTHER HYDROCARBONS AND ALL OTHER MINERALS OF WHATEVER KIND OR CHARACTER (ALL HEREIN COLLECTIVELY CALLED "MINERALS") NOW KNOWN TO EXIST OR HEREAFTER DISCOVERED (IT BEING INTENDED THAT THE WORD "MINERALS" AS USED HEREIN SHALL BE DEFINED IN THE BROADEST SENSE OF THE WORD AND SHALL INCLUDE, BUT NOT BE LIMITED TO OIL, GAS, OTHER HYDROCARBONS AND ALL OTHER MINERAL SUBSTANCES AND PRODUCTS, BOTH METALLIC AND NON-METALLIC, SOLID, LIQUID, OR GASEOUS), WHICH ARE UPON, IN, UNDER OR MAY BE PRODUCED FROM SAID REAL PROPERTY ALL SALT WATER (WATER CONTAINING OVER 10,000 P.P.M. T.D.S.) WHICH IS IN, UNDER OR MAY BE PRODUCED FROM SAID REAL PROPERTY; TOGETHER WITH THE SPECIFIC RIGHTS ENUMERATED AND MADE A PART OF THEREIN, ALL AS RESERVED BY TENNECO WEST, INC., A DELAWARE CORPORATION, IN DEED RECORDED AUGUST 31, 1988 IN BOOK 6158 PAGE 1098, OF OFFICIAL RECORDS.

PARCEL 24: (KRGW-3 UNIT A UNIT A2 AND UNIT B UNIT B2)

THE SOUTHWEST QUARTER OF SECTION 4, TOWNSHIP 30 SOUTH, RANGE 25 EAST, MOUNT DIABLO MERIDIAN, IN THE UNINCORPORATED AREA OF THE COUNTY OF KERN, STATE OF CALIFORNIA, ACCORDING TO THE OFFICIAL PLAT THEREOF.

EXCEPT THAT PORTION CONVEYED TO THE KERN COUNTY WATER AGENCY, A POLITICAL SUBDIVISION OF THE STATE OF CALIFORNIA, FOR THE CROSS-VALLEY CANAL BY FINAL ORDER OF CONDEMNATION, SUPERIOR COURT, KERN COUNTY, CASE NUMBER 126302, A CERTIFIED COPY THEREOF WAS RECORDED DECEMBER 1, 1981 IN BOOK 5421 PAGE 1531, OF OFFICIAL RECORDS.

ALSO EXCEPT ALL OIL, GAS AND OTHER HYDROCARBONS AND ALL OTHER MINERALS OF WHATEVER KIND OR CHARACTER (ALL HEREIN COLLECTIVELY CALLED "MINERALS") NOW KNOWN TO EXIST OR HEREAFTER DISCOVERED (IT BEING INTENDED THAT THE WORD "MINERALS" AS USED HEREIN SHALL BE DEFINED IN THE BROADEST SENSE OF THE WORD AND SHALL INCLUDE, BUT NOT BE LIMITED TO OIL, GAS, OTHER HYDROCARBONS AND ALL OTHER MINERAL SUBSTANCES AND PRODUCTS, BOTH METALLIC AND NON-METALLIC, SOLID, LIQUID, OR GASEOUS), WHICH ARE UPON, IN, UNDER OR MAY BE PRODUCED FROM SAID REAL PROPERTY ALL SALT WATER (WATER CONTAINING OVER 10,000 P.P.M. T.D.S.) WHICH IS IN, UNDER OR MAY BE PRODUCED FROM SAID REAL PROPERTY; TOGETHER WITH THE SPECIFIC RIGHTS ENUMERATED AND MADE A PART OF THEREIN, ALL AS RESERVED BY TENNECO WEST, INC., A DELAWARE CORPORATION, IN DEED RECORDED AUGUST 31, 1988 IN BOOK 6158 PAGE 1098, OF OFFICIAL RECORDS.

PARCEL 25: (KRGW-3 UNIT A UNIT A2 AND UNIT B UNIT B2)

PARCEL 2, IN THE UNINCORPORATED AREA OF THE COUNTY OF KERN, STATE OF CALIFORNIA, AS SHOWN ON AMENDED PARCEL MAP NNO. 1450 FILED FEBRUARY 6, 1974 IN THE OFFICE OF THE COUNTY RECORDER OF KERN COUNTY.

EXCEPT THAT PORTION CONVEYED TO THE KERN COUNTY WATER AGENCY, A POLITICAL SUBDIVISION OF THE STATE OF CALIFORNIA, FOR THE CROSS-VALLEY CANAL BY FINAL ORDER OF CONDEMNATION, SUPERIOR COURT, KERN COUNTY, CASE NUMBER 126302, A CERTIFIED COPY THEREOF WAS RECORDED DECEMBER 1, 1981 IN BOOK 5421 PAGE 1531, OF OFFICIAL RECORDS.

SAID LAND IS A DIVISION OF A PORTION OF THE EAST HALF OF SECTION 4, TOWNSHIP 30 SOUTH, RANGE 25 EAST, MOUNT DIABLO MERIDIAN.

EXCEPT ALL OIL, GAS AND OTHER HYDROCARBONS AND ALL OTHER MINERALS OF WHATEVER KIND OR CHARACTER (ALL HEREIN COLLECTIVELY CALLED "MINERALS") NOW KNOWN TO EXIST Page 14 Order No. 696028

#### DESCRIPTION

OR HEREAFTER DISCOVERED (IT BEING INTENDED THAT THE WORD "MINERALS" AS USED HEREIN SHALL BE DEFINED IN THE BROADEST SENSE OF THE WORD AND SHALL INCLUDE, BUT NOT BE LIMITED TO OIL, GAS, OTHER HYDROCARBONS AND ALL OTHER MINERAL SUBSTANCES AND PRODUCTS, BOTH METALLIC AND NON-METALLIC, SOLID, LIQUID, OR GASEOUS), WHICH ARE UPON, IN, UNDER OR MAY BE PRODUCED FROM SAID REAL PROPERTY ALL SALT WATER (WATER CONTAINING OVER 10,000 P.P.M. T.D.S.) WHICH IS IN, UNDER OR MAY BE PRODUCED FROM SAID REAL PROPERTY; TOGETHER WITH THE SPECIFIC RIGHTS ENUMERATED AND MADE A PART OF THEREIN, ALL AS RESERVED BY TENNECO WEST, INC., A DELAWARE CORPORATION, IN DEED RECORDED AUGUST 31, 1988 IN BOOK 6158 PAGE 1098, OF OFFICIAL RECORDS.

PARCEL 26: (KRGW-3 UNIT A UNIT A3)

THAT PORTION OF THE SOUTH HALF OF SECTION 5, TOWNSHIP 30 SOUTH, RANGE 25 EAST, MOUNT DIABLO MERIDIAN, IN THE UNINCORPORATED AREA OF THE COUNTY OF KERN, STATE OF CALIFORNIA, ACCORDING TO THE OFFICIAL PLAT THEREOF, LYING NORTHEASTERLY OF THE NORTHEASTERLY LINE OF THE STATE HIGHWAY AS GRANTED TO THE STATE OF CALIFORNIA, BY DEED RECORDED MARCH 24, 1967 IN BOOK 4037 PAGE 193, OFFICIAL RECORDS.

EXCEPT THE SOUTHEAST QUARTER OF THE SOUTHEAST QUARTER OF SAID SECTION 5.

ALSO EXCEPT ALL OIL, GAS AND OTHER HYDROCARBONS AND ALL OTHER MINERALS OF WHATEVER KIND OR CHARACTER (ALL HEREIN COLLECTIVELY CALLED "MINERALS") NOW KNOWN TO EXIST OR HEREAFTER DISCOVERED (IT BEING INTENDED THAT THE WORD "MINERALS" AS USED HEREIN SHALL BE DEFINED IN THE BROADEST SENSE OF THE WORD AND SHALL INCLUDE, BUT NOT BE LIMITED TO OIL, GAS, OTHER HYDROCARBONS AND ALL OTHER MINERAL SUBSTANCES AND PRODUCTS, BOTH METALLIC AND NON-METALLIC, SOLID, LIQUID, OR GASEOUS), WHICH ARE UPON, IN, UNDER OR MAY BE PRODUCED FROM SAID REAL PROPERTY ALL SALT WATER (WATER CONTAINING OVER 10,000 P.P.M. T.D.S.) WHICH IS IN, UNDER OR MAY BE PRODUCED FROM SAID REAL PROPERTY; TOGETHER WITH THE SPECIFIC RIGHTS ENUMERATED AND MADE A PART OF THEREIN, ALL AS RESERVED BY TENNECO WEST, INC., A DELAWARE CORPORATION, IN DEED RECORDED AUGUST 31, 1988 IN BOOK 6158 PAGE 1098, OF OFFICIAL RECORDS.

PARCEL 27: (KRGW-3 UNIT A UNIT A4)

THE SOUTHEAST QUARTER OF THE SOUTHEAST QUARTER OF SECTION 5, TOWNSHIP 30 SOUTH, RANGE 25 EAST, MOUNT DIABLO MERIDIAN, IN THE UNINCORPORATED AREA OF THE COUNTY OF KERN, STATE OF CALIFORNIA, ACCORDING TO THE OFFICIAL PLAT THEREOF.

EXCEPT ALL OIL, GAS AND OTHER HYDROCARBONS AND ALL OTHER MINERALS OF WHATEVER KIND OR CHARACTER (ALL HEREIN COLLECTIVELY CALLED "MINERALS") NOW KNOWN TO EXIST OR HEREAFTER DISCOVERED (IT BEING INTENDED THAT THE WORD "MINERALS" AS USED HEREIN SHALL BE DEFINED IN THE BROADEST SENSE OF THE WORD AND SHALL INCLUDE, BUT NOT BE LIMITED TO OIL, GAS, OTHER HYDROCARBONS AND ALL OTHER MINERAL SUBSTANCES AND PRODUCTS, BOTH METALLIC AND NON-METALLIC, SOLID, LIQUID, OR GASEOUS), WHICH ARE UPON, IN, UNDER OR MAY BE PRODUCED FROM SAID REAL PROPERTY ALL SALT WATER (WATER CONTAINING OVER 10,000 P.P.M. T.D.S.) WHICH IS IN, UNDER OR MAY BE PRODUCED FROM SAID REAL PROPERTY; TOGETHER WITH THE SPECIFIC RIGHTS ENUMERATED AND MADE A PART OF THEREIN, ALL AS RESERVED BY TENNECO WEST, INC., A DELAWARE CORPORATION, IN DEED RECORDED AUGUST 31, 1988 IN BOOK 6158 PAGE 1098, OF OFFICIAL RECORDS.

PARCEL 28: (KRGW-3 UNIT A UNIT A5)

Page 15 Order No. 696028

#### DESCRIPTION

THAT PORTION OF THE SOUTHEAST QUARTER OF SECTION 6, TOWNSHIP 30 SOUTH, RANGE 25 EAST, MOUNT DIABLO MERIDIAN, IN THE UNINCORPORATED AREA OF THE COUNTY OF KERN, STATE OF CALIFORNIA, ACCORDING TO THE OFFICIAL PLAT THEREOF, LYING NORTHEASTERLY OF THE NORTHEASTERLY LINE OF THE STATE HIGHWAY AS GRANTED TO THE STATE OF CALIFORNIA, BY DEED RECORDED MARCH 24, 1967 IN BOOK 4037 PAGE 193 OF OFFICIAL RECORDS.

EXCEPT ALL OIL, GAS AND OTHER HYDROCARBONS AND ALL OTHER MINERALS OF WHATEVER KIND OR CHARACTER (ALL HEREIN COLLECTIVELY CALLED "MINERALS") NOW KNOWN TO EXIST OR HEREAFTER DISCOVERED (IT BEING INTENDED THAT THE WORD "MINERALS" AS USED HEREIN SHALL BE DEFINED IN THE BROADEST SENSE OF THE WORD AND SHALL INCLUDE, BUT NOT BE LIMITED TO OIL, GAS, OTHER HYDROCARBONS AND ALL OTHER MINERAL SUBSTANCES AND PRODUCTS, BOTH METALLIC AND NON-METALLIC, SOLID, LIQUID, OR GASEOUS), WHICH ARE UPON, IN, UNDER OR MAY BE PRODUCED FROM SAID REAL PROPERTY ALL SALT WATER (WATER CONTAINING OVER 10,000 P.P.M. T.D.S.) WHICH IS IN, UNDER OR MAY BE PRODUCED FROM SAID REAL PROPERTY; TOGETHER WITH THE SPECIFIC RIGHTS ENUMERATED AND MADE A PART OF THEREIN, ALL AS RESERVED BY TENNECO WEST, INC., A DELAWARE CORPORATION, IN DEED RECORDED AUGUST 31, 1988 IN BOOK 6158 PAGE 1098, OF OFFICIAL RECORDS.

PARCEL 29: (KRGW-3 UNIT A UNIT A6)

THAT PORTION OF SECTION 8, TOWNSHIP 30 SOUTH, RANGE 25 EAST, MOUNT DIABLO MERIDIAN, IN THE UNINCORPORATED AREA OF THE COUNTY OF KERN, STATE OF CALIFORNIA, ACCORDING TO THE OFFICIAL PLAT THEREOF, LYING NORTHEASTERLY OF THE NORTHEREASTERLY LINE OF THE STATE HIGHWAY AS GRANTED TO THE STATE OF CALIFORNIA, BY DEED RECORDED MARCH 24, 1967 IN BOOK 4037 PAGE 193, OF OFFICIAL RECORDS.

EXCEPT ALL OIL, GAS AND OTHER HYDROCARBONS AND ALL OTHER MINERALS OF WHATEVER KIND OR CHARACTER (ALL HEREIN COLLECTIVELY CALLED "MINERALS") NOW KNOWN TO EXIST OR HEREAFTER DISCOVERED (IT BEING INTENDED THAT THE WORD "MINERALS" AS USED HEREIN SHALL BE DEFINED IN THE BROADEST SENSE OF THE WORD AND SHALL INCLUDE, BUT NOT BE LIMITED TO OIL, GAS, OTHER HYDROCARBONS AND ALL OTHER MINERAL SUBSTANCES AND PRODUCTS, BOTH METALLIC AND NON-METALLIC, SOLID, LIQUID, OR GASEOUS), WHICH ARE UPON, IN, UNDER OR MAY BE PRODUCED FROM SAID REAL PROPERTY ALL SALT WATER (WATER CONTAINING OVER 10,000 P.P.M. T.D.S.) WHICH IS IN, UNDER OR MAY BE PRODUCED FROM SAID REAL PROPERTY; TOGETHER WITH THE SPECIFIC RIGHTS ENUMERATED AND MADE A PART OF THEREIN, ALL AS RESERVED BY TENNECO WEST, INC., A DELAWARE CORPORATION, IN DEED RECORDED AUGUST 31, 1988 IN BOOK 6158 PAGE 1098, OF OFFICIAL RECORDS.

PARCEL 30: (KRGW-3 UNIT A UNIT A7 AND UNIT B AND UNIT B3)

THAT PORTION OF SECTION 9, TOWNSHIP 30 SOUTH, RANGE 25 EAST, MOUNT DIABLO MERIDIAN, IN THE UNINCORPORATED AREA OF THE COUNTY OF KERN, STATE OF CALIFORNIA, ACCORDING TO THE OFFICIAL PLAT THEREOF, LYING NORTHEASTERLY OF THE NORTHEREASTERLY LINE OF THE STATE HIGHWAY AS GRANTED TO THE STATE OF CALIFORNIA, BY DEED RECORDED MARCH 24, 1967 IN BOOK 4037 PAGE 193, OF OFFICIAL RECORDS.

EXCEPT THAT PORTION CONVEYED TO THE KERN COUNTY WATER AGENCY, A POLITICAL SUBDIVISION OF THE STATE OF CALIFORNIA, FOR THE CROSS-VALLEY CANAL BY FINAL ORDER OF CONDEMNATION, SUPERIOR COURT, KERN COUNTY, CASE NUMBER 126302, A CERTIFIED COPY THEREOF WAS RECORDED DECEMBER 1, 1981 IN BOOK 5421 PAGE 1531, OF OFFICIAL RECORDS.

Page 16 Order No. 696028

# DESCRIPTION

ALSO EXCEPT ALL OIL, GAS AND OTHER HYDROCARBONS AND ALL OTHER MINERALS OF WHATEVER KIND OR CHARACTER (ALL HEREIN COLLECTIVELY CALLED "MINERALS") NOW KNOWN TO EXIST OR HEREAFTER DISCOVERED (IT BEING INTENDED THAT THE WORD "MINERALS" AS USED HEREIN SHALL BE DEFINED IN THE BROADEST SENSE OF THE WORD AND SHALL INCLUDE, BUT NOT BE LIMITED TO OIL, GAS, OTHER HYDROCARBONS AND ALL OTHER MINERAL SUBSTANCES AND PRODUCTS, BOTH METALLIC AND NON-METALLIC, SOLID, LIQUID, OR GASEOUS), WHICH ARE UPON, IN, UNDER OR MAY BE PRODUCED FROM SAID REAL PROPERTY ALL SALT WATER (WATER CONTAINING OVER 10,000 P.P.M. T.D.S.) WHICH IS IN, UNDER OR MAY BE PRODUCED FROM SAID REAL PROPERTY; TOGETHER WITH THE SPECIFIC RIGHTS ENUMERATED AND MADE A PART OF THEREIN, ALL AS RESERVED BY TENNECO WEST, INC., A DELAWARE CORPORATION, IN DEED RECORDED AUGUST 31, 1988 IN BOOK 6158 PAGE 1098, OF OFFICIAL RECORDS.

PARCEL 31: (KRGW-3 UNIT B UNIT B4)

ALL OF SECTION 10, TOWNSHIP 30 SOUTH, RANGE 25 EAST, MOUNT DIABLO MERIDIAN, IN THE UNINCORPORATED AREA OF THE COUNTY OF KERN, STATE OF CALIFORNIA, ACCORDING TO THE OFFICIAL PLAT THEREOF.

EXCEPT ALL OIL, GAS AND OTHER HYDROCARBONS AND ALL OTHER MINERALS OF WHATEVER KIND OR CHARACTER (ALL HEREIN COLLECTIVELY CALLED "MINERALS") NOW KNOWN TO EXIST OR HEREAFTER DISCOVERED (IT BEING INTENDED THAT THE WORD "MINERALS" AS USED HEREIN SHALL BE DEFINED IN THE BROADEST SENSE OF THE WORD AND SHALL INCLUDE, BUT NOT BE LIMITED TO OIL, GAS, OTHER HYDROCARBONS AND ALL OTHER MINERAL SUBSTANCES AND PRODUCTS, BOTH METALLIC AND NON-METALLIC, SOLID, LIQUID, OR GASEOUS), WHICH ARE UPON, IN, UNDER OR MAY BE PRODUCED FROM SAID REAL PROPERTY ALL SALT WATER (WATER CONTAINING OVER 10,000 P.P.M. T.D.S.) WHICH IS IN, UNDER OR MAY BE PRODUCED FROM SAID REAL PROPERTY; TOGETHER WITH THE SPECIFIC RIGHTS ENUMERATED AND MADE A PART OF THEREIN, ALL AS RESERVED BY TENNECO WEST, INC., A DELAWARE CORPORATION, IN DEED RECORDED AUGUST 31, 1988 IN BOOK 6158 PAGE 1098, OF OFFICIAL RECORDS.

PARCEL 32: (KRGW-3 UNIT B UNIT B5)

ALL OF SECTION 11, TOWNSHIP 30 SOUTH, RANGE 25 EAST, MOUNT DIABLO MERIDIAN, IN THE UNINCORPORATED AREA OF THE COUNTY OF KERN, STATE OF CALIFORNIA, ACCORDING TO THE OFFICIAL PLAT THEREOF.

EXCEPT ALL OIL, GAS AND OTHER HYDROCARBONS AND ALL OTHER MINERALS OF WHATEVER KIND OR CHARACTER (ALL HEREIN COLLECTIVELY CALLED "MINERALS") NOW KNOWN TO EXIST OR HEREAFTER DISCOVERED (IT BEING INTENDED THAT THE WORD "MINERALS" AS USED HEREIN SHALL BE DEFINED IN THE BROADEST SENSE OF THE WORD AND SHALL INCLUDE, BUT NOT BE LIMITED TO OIL, GAS, OTHER HYDROCARBONS AND ALL OTHER MINERAL SUBSTANCES AND PRODUCTS, BOTH METALLIC AND NON-METALLIC, SOLID, LIQUID, OR GASEOUS), WHICH ARE UPON, IN, UNDER OR MAY BE PRODUCED FROM SAID REAL PROPERTY ALL SALT WATER (WATER CONTAINING OVER 10,000 P.P.M. T.D.S.) WHICH IS IN, UNDER OR MAY BE PRODUCED FROM SAID REAL PROPERTY; TOGETHER WITH THE SPECIFIC RIGHTS ENUMERATED AND MADE A PART OF THEREIN, ALL AS RESERVED BY TENNECO WEST, INC., A DELAWARE CORPORATION, IN DEED RECORDED AUGUST 31, 1988 IN BOOK 6158 PAGE 1098, OF OFFICIAL RECORDS.

PARCEL 33: (KRGW-3 UNIT B UNIT B6)

ALL OF SECTION 14, TOWNSHIP 30 SOUTH, RANGE 25 EAST, MOUNT DIABLO MERIDIAN, IN

Page 17 Order No. 696028

# DESCRIPTION

THE UNINCORPORATED AREA OF THE COUNTY OF KERN, STATE OF CALIFORNIA, ACCORDING TO THE OFFICIAL PLAT THEREOF.

EXCEPT THAT PORTION DESCRIBED AS:

BEGINNING AT THE IRON PIPE WITH A 4 INCH BRASS CAP (STAMPED R. E. 2312, 1937) MARKING THE NORTHWEST CORNER OF SECTION 14, TOWNSHIP 30 SOUTH, RANGE 25 EAST, MOUNT DIABLO MERIDIAN, AND RUNNING THENCE SOUTH 89° 39' EAST, ALONG THE NORTHERLY BOUNDARY LINE OF SAID SECTION 14, A DISTANCE OF 415.00 FEET; THENCE ALONG A LINE PARALLEL WITH THE WESTERLY BOUNDARY LINE OF SAID SECTION 14, THE FOLLOWING TWO COURSES AND DISTANCES, NAMELY: SOUTH 0° 17 1/2 WEST, 55.00 FEET TO A CONCRETE MONUMENT WITH A 3 INCH BRONZE CAP (MARKED PAC. GAS & ELECT. CO. PROP.); AND THENCE CONTINUING SOUTH 0° 17 1/2 WEST, 330.00 FEET TO A CONCRETE MONUMENT WITH A 3 INCH PIPE BRONZE CAP (MARKED PAC. GAS & ELECT. CO. PROP. COR.); THENCE ALONG A LINE PARALLEL WITH THE NORTHERLY BOUNDARY LINE OF SAID SECTION 14 THE FOLLOWING TWO COURSES AND DISTANCES, NAMELY; NORTH 89° 39' WEST, 360.00 FEET TO A CONCRETE MONUMENT WITH A 3 INCH BRONZE CAP (MARKED PAC. GAS & ELECT. CO. PROP. COR.); THENCE ALONG A LINE PARALLEL WITH THE NORTHERLY BOUNDARY LINE OF SAID SECTION 14 THE FOLLOWING TWO COURSES AND DISTANCES, NAMELY; NORTH 89° 39' WEST, 360.00 FEET TO A CONCRETE MONUMENT WITH A 3 INCH BRONZE CAP (MARKED PAC. GAS & ELECT. CO. PROP.); AND THENCE CONTINUING NORTH 89° 39' WEST, 55.00 FEET TO A POINT IN THE WESTERLY BOUNDARY LINE OF SAID SECTION 14; THENCE NORTH 0° 17 1/2 EAST, ALONG THE WESTERLY BOUNDARY LINE OF SAID SECTION 14, A DISTANCE OF 385.00 FEET TO THE POINT OF BEGINNING.

ALSO EXCEPT ALL OIL, GAS AND OTHER HYDROCARBONS AND ALL OTHER MINERALS OF WHATEVER KIND OR CHARACTER (ALL HEREIN COLLECTIVELY CALLED "MINERALS") NOW KNOWN TO EXIST OR HEREAFTER DISCOVERED (IT BEING INTENDED THAT THE WORD "MINERALS" AS USED HEREIN SHALL BE DEFINED IN THE BROADEST SENSE OF THE WORD AND SHALL INCLUDE, BUT NOT BE LIMITED TO OIL, GAS, OTHER HYDROCARBONS AND ALL OTHER MINERAL SUBSTANCES AND PRODUCTS, BOTH METALLIC AND NON-METALLIC, SOLID, LIQUID, OR GASEOUS), WHICH ARE UPON, IN, UNDER OR MAY BE PRODUCED FROM SAID REAL PROPERTY ALL SALT WATER (WATER CONTAINING OVER 10,000 P.P.M. T.D.S.) WHICH IS IN, UNDER OR MAY BE PRODUCED FROM SAID REAL PROPERTY; TOGETHER WITH THE SPECIFIC RIGHTS ENUMERATED AND MADE A PART OF THEREIN, ALL AS RESERVED BY TENNECO WEST, INC., A DELAWARE CORPORATION, IN DEED RECORDED AUGUST 31, 1988 IN BOOK 6158 PAGE 1098, OF OFFICIAL RECORDS.

PARCEL 34: (KRGW-3 UNIT B UNIT B7)

THAT PORTION OF SECTION 15, TOWNSHIP 30 SOUTH, RANGE 25 EAST, MOUNT DIABLO MERIDIAN, IN THE UNINCORPORATED AREA OF THE COUNTY OF KERN, STATE OF CALIFORNIA, ACCORDING TO THE OFFICIAL PLAT THEREOF, LYING NORTHEASTERLY OF THE NORTHEASTERLY LINE OF THE STATE HIGHWAY AS GRANTED TO THE STATE OF CALIFORNIA BY DEED RECORDED MARCH 24, 1967 IN BOOK 4037 PAGE 193, OF OFFICIAL RECORDS.

EXCEPT ALL OIL, GAS AND OTHER HYDROCARBONS AND ALL OTHER MINERALS OF WHATEVER KIND OR CHARACTER (ALL HEREIN COLLECTIVELY CALLED "MINERALS") NOW KNOWN TO EXIST OR HEREAFTER DISCOVERED (IT BEING INTENDED THAT THE WORD "MINERALS" AS USED HEREIN SHALL BE DEFINED IN THE BROADEST SENSE OF THE WORD AND SHALL INCLUDE, BUT NOT BE LIMITED TO OIL, GAS, OTHER HYDROCARBONS AND ALL OTHER MINERAL SUBSTANCES AND PRODUCTS, BOTH METALLIC AND NON-METALLIC, SOLID, LIQUID, OR GASEOUS), WHICH ARE UPON, IN, UNDER OR MAY BE PRODUCED FROM SAID REAL PROPERTY ALL SALT WATER (WATER CONTAINING OVER 10,000 P.P.M. T.D.S.) WHICH IS IN, UNDER OR MAY BE PRODUCED FROM SAID REAL PROPERTY; TOGETHER WITH THE SPECIFIC RIGHTS ENUMERATED AND MADE A PART OF THEREIN, ALL AS RESERVED BY TENNECO WEST, INC., A DELAWARE CORPORATION, IN DEED RECORDED AUGUST 31, 1988 IN BOOK 6158 PAGE 1098, OF OFFICIAL RECORDS. Page 18 Order No. 696028

#### DESCRIPTION

PARCEL 35: ((KRGW-3 UNIT B UNIT B8)

THAT PORTION OF SECTION 16, TOWNSHIP 30 SOUTH, RANGE 25 EAST, MOUNT DIABLO MERIDIAN, IN THE UNINCORPORATED AREA OF THE COUNTY OF KERN, STATE OF CALIFORNIA, ACCORDING TO THE OFFICIAL PLAT THEREOF, LYING NORTHEASTERLY OF THE NORTHEASTERLY LINE OF THE STATE HIGHWAY AS GRANTED TO THE STATE OF CALIFORNIA BY DEED RECORDED MARCH 24, 1967 IN BOOK 4037 PAGE 193, OF OFFICIAL RECORDS.

EXCEPT ALL OIL, GAS AND OTHER HYDROCARBONS AND ALL OTHER MINERALS OF WHATEVER KIND OR CHARACTER (ALL HEREIN COLLECTIVELY CALLED "MINERALS") NOW KNOWN TO EXIST OR HEREAFTER DISCOVERED (IT BEING INTENDED THAT THE WORD "MINERALS" AS USED HEREIN SHALL BE DEFINED IN THE BROADEST SENSE OF THE WORD AND SHALL INCLUDE, BUT NOT BE LIMITED TO OIL, GAS, OTHER HYDROCARBONS AND ALL OTHER MINERAL SUBSTANCES AND PRODUCTS, BOTH METALLIC AND NON-METALLIC, SOLID, LIQUID, OR GASEOUS), WHICH ARE UPON, IN, UNDER OR MAY BE PRODUCED FROM SAID REAL PROPERTY ALL SALT WATER (WATER CONTAINING OVER 10,000 P.P.M. T.D.S.) WHICH IS IN, UNDER OR MAY BE PRODUCED FROM SAID REAL PROPERTY; TOGETHER WITH THE SPECIFIC RIGHTS ENUMERATED AND MADE A PART OF THEREIN, ALL AS RESERVED BY TENNECO WEST, INC., A DELAWARE CORPORATION, IN DEED RECORDED AUGUST 31, 1988 IN BOOK 6158 PAGE 1098, OF OFFICIAL RECORDS.

PARCEL 36: (KRGW-3 UNIT B UNIT B9)

THAT PORTION OF THE NORTHEAST QUARTER OF SECTION 22, TOWNSHIP 30 SOUTH, RANGE 25 EAST, MOUNT DIABLO MERIDIAN, IN THE UNINCORPORATED AREA OF THE COUNTY OF KERN, STATE OF CALIFORNIA, ACCORDING TO THE OFFICIAL PLAT THEREOF, LYING NORTHEASTERLY OF THE NORTHEASTERLY LINE OF THE STATE HIGHWAY AS GRANTED TO THE STATE OF CALIFORNIA BY DEED RECORDED MARCH 24, 1967 IN BOOK 4037 PAGE 193, OF OFFICIAL RECORDS.

EXCEPT ALL OIL, GAS AND OTHER HYDROCARBONS AND ALL OTHER MINERALS OF WHATEVER KIND OR CHARACTER (ALL HEREIN COLLECTIVELY CALLED "MINERALS") NOW KNOWN TO EXIST OR HEREAFTER DISCOVERED (IT BEING INTENDED THAT THE WORD "MINERALS" AS USED HEREIN SHALL BE DEFINED IN THE BROADEST SENSE OF THE WORD AND SHALL INCLUDE, BUT NOT BE LIMITED TO OIL, GAS, OTHER HYDROCARBONS AND ALL OTHER MINERAL SUBSTANCES AND PRODUCTS, BOTH METALLIC AND NON-METALLIC, SOLID, LIQUID, OR GASEOUS), WHICH ARE UPON, IN, UNDER OR MAY BE PRODUCED FROM SAID REAL PROPERTY ALL SALT WATER (WATER CONTAINING OVER 10,000 P.P.M. T.D.S.) WHICH IS IN, UNDER OR MAY BE PRODUCED FROM SAID REAL PROPERTY; TOGETHER WITH THE SPECIFIC RIGHTS ENUMERATED AND MADE A PART OF THEREIN, ALL AS RESERVED BY TENNECO WEST, INC., A DELAWARE CORPORATION, IN DEED RECORDED AUGUST 31, 1988 IN BOOK 6158 PAGE 1098, OF OFFICIAL RECORDS.

PARCEL 37: (KRGW-3 UNIT B UNIT B10)

THAT PORTION OF SECTION 23, TOWNSHIP 30 SOUTH, RANGE 25 EAST, MOUNT DIABLO MERIDIAN, IN THE UNINCORPORATED AREA OF THE COUNTY OF KERN, STATE OF CALIFORNIA, ACCORDING TO THE OFFICIAL PLAT THEREOF, LYING NORTHEASTERLY OF THE NORTHEASTERLY LINE OF THE STATE HIGHWAY AS GRANTED TO THE STATE OF CALIFORNIA BY DEED RECORDED MARCH 24, 1967 IN BOOK 4037 PAGE 193, OF OFFICIAL RECORDS.

EXCEPT ALL THAT PORTION THEREOF LYING SOUTHERLY OF THE NORTHERLY LINE OF PARCEL 2 AS DESCRIBED IN THE DEED TO THE CITY OF BAKERSFIELD, RECORDED DECEMBER 30, 1976 IN BOOK 4999 PAGE 436, OFFICIAL RECORDS, SAID LINE BEING DESCRIBED AS Page 19 Order No. 696028

## DESCRIPTION

BEGINNING AT A POINT ON THE NORTHEASTERLY BOUNDARY LINE OF THE STATE HIGHWAY REFERRED TO ABOVE, AT "THE EAST-WEST CENTERLINE OF SAID SECTION 23; THENCE ALONG SAID CENTERLINE SOUTH 88° 41' 55" EAST, 2790.38 FEET; THENCE NORTH 55° 19' 28" EAST, 330.00 FEET; THENCE NORTH 74° 21' 35" EAST, 450.00 FEET, MORE OR LESS, TO THE EAST LINE OF SAID SECTION 23."

ALSO EXCEPT ALL OIL, GAS AND OTHER HYDROCARBONS AND ALL OTHER MINERALS OF WHATEVER KIND OR CHARACTER (ALL HEREIN COLLECTIVELY CALLED "MINERALS") NOW KNOWN TO EXIST OR HEREAFTER DISCOVERED (IT BEING INTENDED THAT THE WORD "MINERALS" AS USED HEREIN SHALL BE DEFINED IN THE BROADEST SENSE OF THE WORD AND SHALL INCLUDE, BUT NOT BE LIMITED TO OIL, GAS, OTHER HYDROCARBONS AND ALL OTHER MINERAL SUBSTANCES AND PRODUCTS, BOTH METALLIC AND NON-METALLIC, SOLID, LIQUID, OR GASEOUS), WHICH ARE UPON, IN, UNDER OR MAY BE PRODUCED FROM SAID REAL PROPERTY ALL SALT WATER (WATER CONTAINING OVER 10,000 P.P.M. T.D.S.) WHICH IS IN, UNDER OR MAY BE PRODUCED FROM SAID REAL PROPERTY; TOGETHER WITH THE SPECIFIC RIGHTS ENUMERATED AND MADE A PART OF THEREIN, ALL AS RESERVED BY TENNECO WEST, INC., A DELAWARE CORPORATION, IN DEED RECORDED AUGUST 31, 1988 IN BOOK 6158 PAGE 1098, OF OFFICIAL RECORDS.

PARCEL 38: (KRGW-5 UNIT A)

THAT PORTION OF THE SOUTH HALF OF SECTION 23, TOWNSHIP 30 SOUTH, RANGE 25 EAST, MOUNT DIABLO MERIDIAN, IN THE UNINCORPORATED AREA OF THE COUNTY OF KERN, STATE OF CALIFORNIA, ACCORDING TO THE OFFICIAL PLAT THEREOF, LYING NORTHEASTERLY OF THE NORTHEASTERLY LINE OF THE STATE HIGHWAY DESCRIBED THEREIN AS PARCEL 2 CONVEYED TO THE STATE OF CALIFORNIA BY DEED RECORDED MARCH 24, 1967 IN BOOK 4037 PAGE 193, OF OFFICIAL RECORDS.

EXCEPT THAT PORTION CONVEYED TO THE STATE OF CALIFORNIA BY DEED RECORDED MARCH 24, 1964 IN BOOK 4037 PAGE 193, OF OFFICIAL RECORDS, DESCRIBED THEREIN AS PARCEL 1.

ALSO EXCEPT THAT PORTION CONVEYED TO THE CITY OF BAKERSFIELD, A MUNICIPAL CORPORATION, BY DEED RECORDED DECEMBER 30, 1976 IN BOOK 4999 PAGE 436, OF OFFICIAL RECORDS.

ALSO EXCEPT ALL OIL, GAS AND OTHER HYDROCARBONS AND ALL OTHER MINERALS OF WHATEVER KIND OR CHARACTER (ALL HEREIN COLLECTIVELY CALLED "MINERALS") WHETHER NOW KNOWN TO EXIST OR HEREAFTER DISCOVERED (IT BEING INTENDED THAT THE WORD "MINERALS" AS USED HEREIN SHALL BE DEFINED IN THE BROADEST SENSE OF THE WORD AND SHALL INCLUDE, BUT NOT BE LIMITED TO, OIL, GAS, OTHER HYDROCARBONS AND ALL OTHER MINERAL SUBSTANCES AND PRODUCTS, BOTH METALLIC AND NON-METALLIC, SOLID, LIQUID, OR GASEOUS), WHICH ARE UPON, IN, UNDER OR MAY BE PRODUCED FROM SAID REAL PROPERTY; ALL SALT WATER (WATER CONTAINING OVER 10,000 P.P.M. T.D.S.) WHICH IS IN, UNDER OR MAY BE PRODUCED FROM SAID REAL PROPERTY, TOGETHER WITH THE SPECIFIC RIGHTS ENUMERATED AND MADE A PART OF THEREIN, ALL AS RESERVED BY TENNECO WEST, INC., A DELAWARE CORPORATION, IN DEED RECORDED AUGUST 31, 1988, IN BOOK 6158 PAGE 1098, OF OFFICIAL RECORDS.

PARCEL 39: (KRGW-7 UNIT A)

THAT PORTION OF THE WEST HALF AND THE SOUTHEAST QUARTER OF SECTION 25, TOWNSHIP 30 SOUTH, RANGE 25 EAST, MOUNT DIABLO MERIDIAN, IN THE UNINCORPORATED AREA OF THE COUNTY OF KERN, STATE OF CALIFORNIA, ACCORDING TO THE OFFICIAL PLAT THEREOF, LYING SOUTHERLY AND SOUTHWESTERLY OF THE SOUTHWESTERLY BOUNDARY OF THAT CERTAIN Page 20 Order No. 696028

# DESCRIPTION

PARCEL CONVEYED TO THE STATE OF CALIFORNIA FOR THE PURPOSES OF A FREEWAY RECORDED MARCH 24, 1967 IN BOOK 4037 PAGE 193, OF OFFICIAL RECORDS.

EXCEPT ALL OIL, GAS AND OTHER HYDROCARBONS AND ALL OTHER MINERALS OF WHATEVER KIND OR CHARACTER (ALL HEREIN COLLECTIVELY CALLED "MINERALS") WHETHER NOW KNOWN TO EXIST OR HEREAFTER DISCOVERED (IT BEING INTENDED THAT THE WORD "MINERALS" AS USED HEREIN SHALL BE DEFINED IN THE BROADEST SENSE OF THE WORD AND SHALL INCLUDE, BUT NOT BE LIMITED TO, OIL, GAS, OTHER HYDROCARBONS AND ALL OTHER MINERAL SUBSTANCES AND PRODUCTS, BOTH METALLIC AND NON-METALLIC, SOLID, LIQUID, OR GASEOUS), WHICH ARE UPON, IN, UNDER OR MAY BE PRODUCED FROM SAID REAL PROPERTY; ALL SALT WATER (WATER CONTAINING OVER 10,000 P.P.M. T.D.S.) WHICH IS IN, UNDER OR MAY BE PRODUCED FROM SAID REAL PROPERTY, TOGETHER WITH THE SPECIFIC RIGHTS ENUMERATED AND MADE A PART OF THEREIN, ALL AS RESERVED BY TENNECO WEST, INC., A DELAWARE CORPORATION, IN DEED RECORDED AUGUST 31, 1988, IN BOOK 6158 PAGE 1098, OF OFFICIAL RECORDS.

PARCEL 40: (KRGW-7 UNIT B)

THAT PORTION OF SECTION 36, TOWNSHIP 30 SOUTH, RANGE 25 EAST, MOUNT DIABLO MERIDIAN, IN THE UNINCORPORATED AREA OF THE COUNTY OF KERN, STATE OF CALIFORNIA, ACCORDING TO THE OFFICIAL PLAT THEREOF, LYING SOUTHWESTERLY OF THE SOUTHWESTERLY BOUNDARY OF THAT CERTAIN PARCEL CONVEYED TO THE STATE OF CALIFORNIA FOR THE PURPOSES OF A FREEWAY RECORDED MARCH 24, 1967 IN BOOK 4037 PAGE 193, OF OFFICIAL RECORDS.

EXCEPT THE WEST HALF OF THE SOUTHWEST QUARTER OF THE SOUTHWEST QUARTER OF SAID SECTION 36.

EXCEPT ALL OIL, GAS AND OTHER HYDROCARBONS AND ALL OTHER MINERALS OF WHATEVER KIND OR CHARACTER (ALL HEREIN COLLECTIVELY CALLED "MINERALS") WHETHER NOW KNOWN TO EXIST OR HEREAFTER DISCOVERED (IT BEING INTENDED THAT THE WORD "MINERALS" AS USED HEREIN SHALL BE DEFINED IN THE BROADEST SENSE OF THE WORD AND SHALL INCLUDE, BUT NOT BE LIMITED TO, OIL, GAS, OTHER HYDROCARBONS AND ALL OTHER MINERAL SUBSTANCES AND PRODUCTS, BOTH METALLIC AND NON-METALLIC, SOLID, LIQUID, OR GASEOUS), WHICH ARE UPON, IN, UNDER OR MAY BE PRODUCED FROM SAID REAL PROPERTY; ALL SALT WATER (WATER CONTAINING OVER 10,000 P.P.M. T.D.S.) WHICH IS IN, UNDER OR MAY BE PRODUCED FROM SAID REAL PROPERTY, TOGETHER WITH THE SPECIFIC RIGHTS ENUMERATED AND MADE A PART OF THEREIN, ALL AS RESERVED BY TENNECO WEST, INC., A DELAWARE CORPORATION, IN DEED RECORDED AUGUST 31, 1988, IN BOOK 6158 PAGE 1098, OF OFFICIAL RECORDS.

PARCEL 41: (KRGW-9 UNIT A)

THAT PORTION OF THE NORTHWEST QUARTER OF SECTION 31, TOWNSHIP 30 SOUTH, RANGE 26 EAST, MOUNT DIABLO MERIDIAN, IN THE UNINCORPORATED AREA, OF THE COUNTY OF KERN, STATE OF CALIFORNIA, ACCORDING TO THE OFFICIAL PLAT THEREOF, LYING SOUTH WESTERLY OF THE SOUTH-WESTERLY LINE OF THE STATE HIGHWAY AS GRANTED TO THE STATE OF CALIFORNIA, BY DEED RECORDED MARCH 24, 1967 IN BOOK 4037 PAGE 193, OF OFFICIAL RECORDS.

EXCEPT ALL OIL, GAS, AND OTHER HYDROCARBONS, AND ALL OTHER MINERALS OF WHATEVER KIND OR CHARACTER (ALL HEREIN COLLECTIVELY CALLED "MINERALS") NOW KNOWN TO EXIST OR HEREAFTER DISCOVERED (IT BEING INTENDED THAT THE WORD "MINERALS" AS USED HEREIN SHALL BE DEFINED IN THE BROADEST SENSE OF THE WORD AND SHALL INCLUDE, BUT NOT BE LIMITED TO OIL, GAS, OTHER HYDROCARBONS, AND ALL OTHER MINERAL SUBSTANCES Page 21 Order No. 696028

### DESCRIPTION

AND PRODUCTS, BOTH METALLIC AND NON METALLIC, SOLID, LIQUID, OR GASEOUS) WHICH ARE UPON, IN, UNDER, OR MAY BE PRODUCED FROM SAID REAL PROPERTY; ALL SALT WATER (WATER CONTAINING OVER 10,000 P.P.M., T.D.S.) WHICH IS IN, UNDER, OR MAY BE PRODUCED FROM SAID REAL PROPERTY, TOGETHER WITH THE SPECIFIC RIGHTS ENUMERATED AND MADE A PART OF THEREIN, ALL AS RESERVED BY TENNECO WEST, INC., A DELAWARE CORPORATION, IN DEED RECORDED AUGUST 31, 1988 IN BOOK 6158 PAGE 1098, OF OFFICIAL RECORDS.

PARCEL 42: (KRGW-11 UNIT A UNIT A1)

ALL OF SECTION 28, TOWNSHIP 30 SOUTH, RANGE 26 EAST, MOUNT DIABLO MERIDIAN, IN THE UNINCORPORATED AREA OF THE COUNTY OF KERN, STATE OF CALIFORNIA, ACCORDING TO THE OFFICIAL PLAT THEREOF.

EXCEPT THE NORTHWEST QUARTER, THE NORTHWEST QUARTER OF THE SOUTHWEST QUARTER, THE NORTHWEST QUARTER OF THE NORTHEAST QUARTER OF THE SOUTHWEST QUARTER AND THE NORTHWEST QUARTER OF THE SOUTHWEST QUARTER OF THE SOUTHWEST QUARTER OF SAID SECTION.

ALSO EXCEPT ALL OIL, GAS AND OTHER HYDROCARBONS AND ALL OTHER MINERALS OF WHATEVER KIND OR CHARACTER (ALL HEREIN COLLECTIVELY CALLED "MINERALS") NOW KNOWN TO EXIST OR HEREAFTER DISCOVERED (IT BEING INTENDED THAT THE WORD "MINERALS" AS USED HEREIN SHALL BE DEFINED IN THE BROADEST SENSE OF THE WORD AND SHALL INCLUDE, BUT NOT BE LIMITED TO OIL, GAS, OTHER HYDROCARBONS AND ALL OTHER MINERAL SUBSTANCES AND PRODUCTS, BOTH METALLIC AND NON-METALLIC, SOLID, LIQUID, OR GASEOUS), WHICH ARE UPON, IN, UNDER OR MAY BE PRODUCED FROM SAID REAL PROPERTY ALL SALT WATER (WATER CONTAINING OVER 10,000 P.P.M. T.D.S.) WHICH IS IN, UNDER OR MAY BE PRODUCED FROM SAID REAL PROPERTY; TOGETHER WITH THE SPECIFIC RIGHTS ENUMERATED AND MADE A PART OF THEREIN, ALL AS RESERVED BY TENNECO WEST, INC., A DELAWARE CORPORATION, IN DEED RECORDED AUGUST 31, 1988 IN BOOK 6158 PAGE 1098, OF OFFICIAL RECORDS.

PARCEL 43: (KRGW-11 UNIT A UNIT A2)

THAT PORTION OF THE NORTH HALF OF SECTION 31, TOWNSHIP 30 SOUTH, RANGE 26 EAST, MOUNT DIABLO MERIDIAN, IN THE UNINCORPORATED AREA OF THE COUNTY OF KERN, STATE OF CALIFORNIA, ACCORDING TO THE OFFICIAL PLAT THEREOF LYING NORTHEASTERLY OF THE NORTHEASTERLY LINE OF THE STATE HIGHWAY CONVEYED TO THE STATE OF CALIFORNIA BY DEED RECORDED MARCH 24, 1967 IN BOOK 4037 PAGE 193, OF OFFICIAL RECORDS.

EXCEPT THE NORTHEAST QUARTER OF THE NORTHWEST QUARTER OF THE NORTHWEST QUARTER, THE NORTHEAST QUARTER OF THE NORTHWEST QUARTER, THE NORTHEAST QUARTER OF THE SOUTHEAST QUARTER OF THE NORTHWEST QUARTER, THE NORTHEAST QUARTER, THE NORTHEAST QUARTER, THE NORTHEAST QUARTER, THE NORTHEAST QUARTER AND THE NORTH HALF OF THE SOUTH HALF OF THE NORTHEAST QUARTER OF SAID SECTION.

ALSO EXCEPT ALL OIL, GAS AND OTHER HYDROCARBONS AND ALL OTHER MINERALS OF WHATEVER KIND OR CHARACTER (ALL HEREIN COLLECTIVELY CALLED "MINERALS") NOW KNOWN TO EXIST OR HEREAFTER DISCOVERED (IT BEING INTENDED THAT THE WORD "MINERALS" AS USED HEREIN SHALL BE DEFINED IN THE BROADEST SENSE OF THE WORD AND SHALL INCLUDE, BUT NOT BE LIMITED TO OIL, GAS, OTHER HYDROCARBONS AND ALL OTHER MINERAL SUBSTANCES AND PRODUCTS, BOTH METALLIC AND NON-METALLIC, SOLID, LIQUID, OR GASEOUS), WHICH ARE UPON, IN, UNDER OR MAY BE PRODUCED FROM SAID REAL PROPERTY ALL SALT WATER (WATER CONTAINING OVER 10,000 P.P.M. T.D.S.) WHICH IS IN, UNDER OR MAY BE PRODUCED FROM SAID REAL PROPERTY; TOGETHER WITH THE SPECIFIC Page 22 Order No. 696028

#### DESCRIPTION

RIGHTS ENUMERATED AND MADE A PART OF THEREIN, ALL AS RESERVED BY TENNECO WEST, INC., A DELAWARE CORPORATION, IN DEED RECORDED AUGUST 31, 1988 IN BOOK 6158 PAGE 1098, OF OFFICIAL RECORDS.

PARCEL 44: (KRGW-11 UNIT AUNIT A3)

ALL OF SECTION 32, TOWNSHIP 30 SOUTH, RANGE 26 EAST, MOUNT DIABLO MERIDIAN, IN THE UNINCORPORATED AREA OF THE COUNTY OF KERN, STATE OF CALIFORNIA, ACCORDING TO THE OFFICIAL PLAT THEREOF.

EXCEPT THE NORTH HALF OF THE NORTHWEST QUARTER, THE NORTH HALF OF THE SOUTH HALF OF THE NORTHWEST QUARTER, THE SOUTHWEST QUARTER OF THE NORTHWEST QUARTER OF THE NORTHEAST QUARTER, THE NORTH HALF OF THE NORTHWEST QUARTER OF THE NORTHEAST QUARTER AND THE NORTHWEST QUARTER OF THE NORTHEAST QUARTER OF THE NORTHEAST QUARTER OF SAID SECTION.

ALSO EXCEPT ALL OIL, GAS AND OTHER HYDROCARBONS AND ALL OTHER MINERALS OF WHATEVER KIND OR CHARACTER (ALL HEREIN COLLECTIVELY CALLED "MINERALS") NOW KNOWN TO EXIST OR HEREAFTER DISCOVERED (IT BEING INTENDED THAT THE WORD "MINERALS" AS USED HEREIN SHALL BE DEFINED IN THE BROADEST SENSE OF THE WORD AND SHALL INCLUDE, BUT NOT BE LIMITED TO OIL, GAS, OTHER HYDROCARBONS AND ALL OTHER MINERAL SUBSTANCES AND PRODUCTS, BOTH METALLIC AND NON-METALLIC, SOLID, LIQUID, OR GASEOUS), WHICH ARE UPON, IN, UNDER OR MAY BE PRODUCED FROM SAID REAL PROPERTY ALL SALT WATER (WATER CONTAINING OVER 10,000 P.P.M. T.D.S.) WHICH IS IN, UNDER OR MAY BE PRODUCED FROM SAID REAL PROPERTY; TOGETHER WITH THE SPECIFIC RIGHTS ENUMERATED AND MADE A PART OF THEREIN, ALL AS RESERVED BY TENNECO WEST, INC., A DELAWARE CORPORATION, IN DEED RECORDED AUGUST 31, 1988 IN BOOK 6158 PAGE 1098, OF OFFICIAL RECORDS.

PARCEL 45: (KRGW-11 UNIT A UNIT A4)

ALL OF SECTION 33, TOWNSHIP 30 SOUTH, RANGE 26 EAST, MOUNT DIABLO MERIDIAN, IN THE UNINCORPORATED AREA OF THE COUNTY OF KERN, STATE OF CALIFORNIA, ACCORDING TO THE OFFICIAL PLAT THEREOF.

EXCEPT ALL OIL, GAS AND OTHER HYDROCARBONS AND ALL OTHER MINERALS OF WHATEVER KIND OR CHARACTER (ALL HEREIN COLLECTIVELY CALLED "MINERALS") NOW KNOWN TO EXIST OR HEREAFTER DISCOVERED (IT BEING INTENDED THAT THE WORD "MINERALS" AS USED HEREIN SHALL BE DEFINED IN THE BROADEST SENSE OF THE WORD AND SHALL INCLUDE, BUT NOT BE LIMITED TO OIL, GAS, OTHER HYDROCARBONS AND ALL OTHER MINERAL SUBSTANCES AND PRODUCTS, BOTH METALLIC AND NON-METALLIC, SOLID, LIQUID, OR GASEOUS), WHICH ARE UPON, IN, UNDER OR MAY BE PRODUCED FROM SAID REAL PROPERTY ALL SALT WATER (WATER CONTAINING OVER 10,000 P.P.M. T.D.S.) WHICH IS IN, UNDER OR MAY BE PRODUCED FROM SAID REAL PROPERTY; TOGETHER WITH THE SPECIFIC RIGHTS ENUMERATED AND MADE A PART OF THEREIN, ALL AS RESERVED BY TENNECO WEST, INC., A DELAWARE CORPORATION, IN DEED RECORDED AUGUST 31, 1988 IN BOOK 6158 PAGE 1098, OF OFFICIAL RECORDS.

PARCEL 46: (KRGW-13 UNIT A)

THAT PORTION OF SECTION 25, TOWNSHIP 30 SOUTH, RANGE 25 EAST, MOUNT DIABLO MERIDIAN, IN THE UNINCORPORATED AREA OF THE COUNTY OF KERN, STATE OF CALIFORNIA, ACCORDING TO THE OFFICIAL PLAT THEREOF, LYING NORTHEASTERLY OF THE NORTHEASTERLY LINE OF THE STATE HIGHWAY CONVEYED TO THE STATE OF CALIFORNIA BY DEED RECORDED Page 23 DESCRIPTION Order No. 696028 MARCH 24, 1967 IN BOOK 4037 PAGE 193, OF OFFICIAL RECORDS.

EXCEPT THE NORTHEAST QUARTER; THE NORTHEAST QUARTER OF THE SOUTHEAST QUARTER; THE NORTHEAST QUARTER OF THE NORTHWEST QUARTER OF THE SOUTHEAST QUARTER; AND THE NORTHEAST QUARTER OF THE SOUTHEAST QUARTER OF THE SOUTHEAST QUARTER OF SAID SECTION.

ALSO EXCEPT ALL OIL, GAS AND OTHER HYDROCARBONS AND ALL OTHER MINERALS OF WHATEVER KIND OR CHARACTER (ALL HEREIN COLLECTIVELY CALLED "MINERALS") NOW KNOWN TO EXIST OR HEREAFTER DISCOVERED (IT BEING INTENDED THAT THE WORD "MINERALS" AS USED HEREIN SHALL BE DEFINED IN THE BROADEST SENSE OF THE WORD AND SHALL INCLUDE, BUT NOT BE LIMITED TO OIL, GAS, OTHER HYDROCARBONS AND ALL OTHER MINERAL SUBSTANCES AND PRODUCTS, BOTH METALLIC AND NON-METALLIC, SOLID, LIQUID, OR GASEOUS), WHICH ARE UPON, IN, UNDER OR MAY BE PRODUCED FROM SAID REAL PROPERTY ALL SALT WATER (WATER CONTAINING OVER 10,000 P.P.M. T.D.S.) WHICH IS IN, UNDER OR MAY BE PRODUCED FROM SAID REAL PROPERTY; TOGETHER WITH THE SPECIFIC RIGHTS ENUMERATED AND MADE A PART OF THEREIN, ALL AS RESERVED BY TENNECO WEST, INC., A DELAWARE CORPORATION, IN DEED RECORDED AUGUST 31, 1988 IN BOOK 6158 PAGE 1098, OF OFFICIAL RECORDS.

PARCEL 47: (KRGW-13 UNIT B)

THAT PORTION OF SECTION 36, TOWNSHIP 30 SOUTH, RANGE 25 EAST, MOUNT DIABLO MERIDIAN, IN THE UNINCORPORATED AREA OF THE COUNTY OF KERN, STATE OF CALIFORNIA, ACCORDING TO THE OFFICIAL PLAT THEREOF, LYING NORTHEASTERLY OF THE NORTHEASTERLY LINE OF THE STATE HIGHWAY CONVEYED TO THE STATE OF CALIFORNIA BY DEED RECORDED MARCH 24, 1967 IN BOOK 4037 PAGE 193, OF OFFICIAL RECORDS.

EXCEPT ALL OIL, GAS AND OTHER HYDROCARBONS AND ALL OTHER MINERALS OF WHATEVER KIND OR CHARACTER (ALL HEREIN COLLECTIVELY CALLED "MINERALS") NOW KNOWN TO EXIST OR HEREAFTER DISCOVERED (IT BEING INTENDED THAT THE WORD "MINERALS" AS USED HEREIN SHALL BE DEFINED IN THE BROADEST SENSE OF THE WORD AND SHALL INCLUDE, BUT NOT BE LIMITED TO OIL, GAS, OTHER HYDROCARBONS AND ALL OTHER MINERAL SUBSTANCES AND PRODUCTS, BOTH METALLIC AND NON-METALLIC, SOLID, LIQUID, OR GASEOUS), WHICH ARE UPON, IN, UNDER OR MAY BE PRODUCED FROM SAID REAL PROPERTY ALL SALT WATER (WATER CONTAINING OVER 10,000 P.P.M. T.D.S.) WHICH IS IN, UNDER OR MAY BE PRODUCED FROM SAID REAL PROPERTY; TOGETHER WITH THE SPECIFIC RIGHTS ENUMERATED AND MADE A PART OF THEREIN, ALL AS RESERVED BY TENNECO WEST, INC., A DELAWARE CORPORATION, IN DEED RECORDED AUGUST 31, 1988 IN BOOK 6158 PAGE 1098, OF OFFICIAL RECORDS.

PARCEL 48: (KRGW-15 UNIT A UNIT A1)

THAT PORTION OF SECTION 24, TOWNSHIP 30 SOUTH, RANGE 25 EAST, MOUNT DIABLO MERIDIAN, IN THE UNINCORPORATED AREA OF THE COUNTY OF KERN, STATE OF CALIFORNIA, ACCORDING TO THE OFFICIAL PLAT THEREOF, LYING SOUTHERLY ON A LINE DESCRIBED AS FOLLOWS:

BEGINNING AT A POINT ON THE EAST LINE OF SAID SECTION 24, DISTANT THEREON SOUTH OO° 22' 38" EAST, 1526.351 FEET FROM THE NORTHEAST CORNER THEREOF, WHICH POINT LIES ON THE NORTHERLY BOUNDARY LINE OF THE KERN RIVER CANAL RIGHT OF WAY, AS HEREINAFTER DESCRIBED; THENCE ALONG SAID NORTHERLY BOUNDARY LINE, SOUTH 82° 29' 42" WEST, 1202.846 FEET TO THE WESTERLY TERMINUS OF THE CONCRETE LINED SECTION OF SAID CANAL; THENCE SOUTH 07° 30' 18" EAST, 100.00 FEET; THENCE ALONG THE SOUTHERLY BOUNDARY OF THE EARTHEN SECTION OF SAID CANAL, SOUTH 82° 29' 42" WEST, Page 24 Order No. 696028

#### DESCRIPTION

2181.995 FEET; THENCE, LEAVING SAID BOUNDARY SOUTH 39° 25' 12" WEST, 876.787 FEET; THENCE SOUTH 77° 55' 12" WEST, 1400.00 FEET, MORE OR LESS, TO A POINT ON THE WEST LINE OF SAID SECTION 24, DISTANT THEREON 340.00 FEET SOUTHERLY OF THE WEST ONE-QUARTER CORNER THEREOF.

EXCEPT THAT PORTION OF SAID SECTION GRANTED TO THE STATE OF CALIFORNIA, FOR FREEWAY PURPOSES, BY DEED RECORDED MARCH 24, 1967 IN BOOK 4037 PAGE 193 OF OFFICIAL RECORDS, MORE PARTICULARLY DESCRIBED THEREIN.

ALSO EXCEPT ANY PORTION THEREOF LYING NORTHERLY OF THE SOUTHERLY LINE OF THE KERN RIVER CANAL.

ALSO EXCEPT THE SOUTHEAST QUARTER OF THE SOUTHEAST QUARTER AND THE SOUTHEAST QUARTER OF THE SOUTHEAST QUARTER OF THE SOUTHEAST QUARTER OF SAID SECTION 24.

ALSO EXCEPT ALL OIL, GAS AND OTHER HYDROCARBONS AND ALL OTHER MINERALS OF WHATEVER KIND OR CHARACTER (ALL HEREIN COLLECTIVELY CALLED "MINERALS") NOW KNOWN TO EXIST OR HEREAFTER DISCOVERED (IT BEING INTENDED THAT THE WORD "MINERALS" AS USED HEREIN SHALL BE DEFINED IN THE BROADEST SENSE OF THE WORD AND SHALL INCLUDE, BUT NOT BE LIMITED TO OIL, GAS, OTHER HYDROCARBONS AND ALL OTHER MINERAL SUBSTANCES AND PRODUCTS, BOTH METALLIC AND NON-METALLIC, SOLID, LIQUID, OR GASEOUS), WHICH ARE UPON, IN, UNDER OR MAY BE PRODUCED FROM SAID REAL PROPERTY ALL SALT WATER (WATER CONTAINING OVER 10,000 P.P.M. T.D.S.) WHICH IS IN, UNDER OR MAY BE PRODUCED FROM SAID REAL PROPERTY; TOGETHER WITH THE SPECIFIC RIGHTS ENUMERATED AND MADE A PART OF THEREIN, ALL AS RESERVED BY TENNECO WEST, INC., A DELAWARE CORPORATION, IN DEED RECORDED AUGUST 31, 1988 IN BOOK 6158 PAGE 1098, OF OFFICIAL RECORDS.

PARCEL 49: (KRGW-15 UNIT A UNIT A3)

ALL THAT PORTION OF SECTION 19, TOWNSHIP 30 SOUTH, RANGE 26 EAST, MOUNT DIABLO MERIDIAN, IN THE UNINCORPORATED AREA OF THE COUNTY OF KERN, STATE OF CALIFORNIA, ACCORDING TO THE OFFICIAL PLAT THEREOF, LYING SOUTHERLY OF THE SOUTHERLY LINE OF THE KERN RIVER CANAL AS SAID CANAL IS DESCRIBED IN DEED RECORDED DECEMBER 30, 1976 IN BOOK 4999 PAGE 431 OF OFFICIAL RECORDS.

EXCEPT THE SOUTH HALF OF THE SOUTH HALF OF THE SOUTH HALF AND THE NORTHWEST QUARTER OF THE SOUTHWEST QUARTER OF THE SOUTHWEST QUARTER OF SAID SECTION 19.

ALSO EXCEPT ALL OIL, GAS AND OTHER HYDROCARBONS AND ALL OTHER MINERALS OF WHATEVER KIND OR CHARACTER (ALL HEREIN COLLECTIVELY CALLED "MINERALS") NOW KNOWN TO EXIST OR HEREAFTER DISCOVERED (IT BEING INTENDED THAT THE WORD "MINERALS" AS USED HEREIN SHALL BE DEFINED IN THE BROADEST SENSE OF THE WORD AND SHALL INCLUDE, BUT NOT BE LIMITED TO OIL, GAS, OTHER HYDROCARBONS AND ALL OTHER MINERAL SUBSTANCES AND PRODUCTS, BOTH METALLIC AND NON-METALLIC, SOLID, LIQUID, OR GASEOUS), WHICH ARE UPON, IN, UNDER OR MAY BE PRODUCED FROM SAID REAL PROPERTY ALL SALT WATER (WATER CONTAINING OVER 10,000 P.P.M. T.D.S.) WHICH IS IN, UNDER OR MAY BE PRODUCED FROM SAID REAL PROPERTY; TOGETHER WITH THE SPECIFIC RIGHTS ENUMERATED AND MADE A PART OF THEREIN, ALL AS RESERVED BY TENNECO WEST, INC., A DELAWARE CORPORATION, IN DEED RECORDED AUGUST 31, 1988 IN BOOK 6158 PAGE 1098, OF OFFICIAL RECORDS.

PARCEL 50: (KRGW-15 UNIT A UNIT A4)

ALL THAT PORTION OF SECTION 20, TOWNSHIP 30 SOUTH, RANGE 26 EAST, MOUNT DIABLO

Page 25 Order No. 696028

#### DESCRIPTION

MERIDIAN, IN THE UNINCORPORATED AREA OF THE COUNTY OF KERN, STATE OF CALIFORNIA, ACCORDING TO THE OFFICIAL PLAT THEREOF, LYING SOUTHERLY OF THE SOUTHERLY LINE OF THE KERN RIVER CANAL AS SAID CANAL IS DESCRIBED IN DEED RECORDED DECEMBER 30, 1976 IN BOOK 4999 PAGE 431 OF OFFICIAL RECORDS.

EXCEPT THE SOUTH HALF OF THE SOUTHEAST QUARTER, THE SOUTHEAST QUARTER OF THE NORTHWEST QUARTER OF THE SOUTHEAST QUARTER, THE SOUTH HALF OF THE SOUTH HALF OF THE SOUTH HALF OF THE SOUTH HALF OF THE SOUTHWEST QUARTER, THE NORTH HALF OF THE SOUTHEAST QUARTER OF THE SOUTHWEST QUARTER OF THE SOUTHWEST QUARTER OF THE SOUTHWEST OF SAID SECTION 20.

ALSO EXCEPT ALL OIL, GAS AND OTHER HYDROCARBONS AND ALL OTHER MINERALS OF WHATEVER KIND OR CHARACTER (ALL HEREIN COLLECTIVELY CALLED "MINERALS") NOW KNOWN TO EXIST OR HEREAFTER DISCOVERED (IT BEING INTENDED THAT THE WORD "MINERALS" AS USED HEREIN SHALL BE DEFINED IN THE BROADEST SENSE OF THE WORD AND SHALL INCLUDE, BUT NOT BE LIMITED TO OIL, GAS, OTHER HYDROCARBONS AND ALL OTHER MINERAL SUBSTANCES AND PRODUCTS, BOTH METALLIC AND NON-METALLIC, SOLID, LIQUID, OR GASEOUS), WHICH ARE UPON, IN, UNDER OR MAY BE PRODUCED FROM SAID REAL PROPERTY ALL SALT WATER (WATER CONTAINING OVER 10,000 P.P.M. T.D.S.) WHICH IS IN, UNDER OR MAY BE PRODUCED FROM SAID REAL PROPERTY; TOGETHER WITH THE SPECIFIC RIGHTS ENUMERATED AND MADE A PART OF THEREIN, ALL AS RESERVED BY TENNECO WEST, INC., A DELAWARE CORPORATION, IN DEED RECORDED AUGUST 31, 1988 IN BOOK 6158 PAGE 1098, OF OFFICIAL RECORDS.

PARCEL 51: (KRGW 15 UNIT A UNIT A2

ALL THAT PORTION OF SECTION 17, TOWNSHIP 30 SOUTH, RANGE 26 EAST, MOUNT DIABLO MERIDIAN, IN THE UNINCORPORATED AREA OF THE COUNTY OF KERN, STATE OF CALIFORNIA, ACCORDING TO THE OFFICIAL PLAT THEREOF, LYING SOUTHERLY OF THE SOUTHERLY LINE OF THE KERN RIVER CANAL AS SAID CANAL IS DESCRIBED IN GRANT DEED RECORDED DECEMBER 30, 1976 IN BOOK 4999 PAGE 431 OF OFFICIAL RECORDS.

EXCEPT ALL OIL, GAS AND OTHER HYDROCARBONS AND ALL OTHER MINERALS OF WHATEVER KIND OR CHARACTER (ALL HEREIN COLLECTIVELY CALLED "MINERALS") NOW KNOWN TO EXIST OR HEREAFTER DISCOVERED (IT BEING INTENDED THAT THE WORD "MINERALS" AS USED HEREIN SHALL BE DEFINED IN THE BROADEST SENSE OF THE WORD AND SHALL INCLUDE, BUT NOT BE LIMITED TO OIL, GAS, OTHER HYDROCARBONS AND ALL OTHER MINERAL SUBSTANCES AND PRODUCTS, BOTH METALLIC AND NON-METALLIC, SOLID, LIQUID, OR GASEOUS), WHICH ARE UPON, IN, UNDER OR MAY BE PRODUCED FROM SAID REAL PROPERTY ALL SALT WATER (WATER CONTAINING OVER 10,000 P.P.M. T.D.S.) WHICH IS IN, UNDER OR MAY BE PRODUCED FROM SAID REAL PROPERTY; TOGETHER WITH THE SPECIFIC RIGHTS ENUMERATED AND MADE A PART OF THEREIN, ALL AS RESERVED BY TENNECO WEST, INC., A DELAWARE CORPORATION, IN DEED RECORDED AUGUST 31, 1988 IN BOOK 6158 PAGE 1098, OF OFFICIAL RECORDS.

PARCEL 52: (KRGW-17 UNIT A UNIT A1)

SECTION 13, TOWNSHIP 30 SOUTH, RANGE 25 EAST, MOUNT DIABLO MERIDIAN, IN THE UNINCORPORATED AREA OF THE COUNTY OF KERN, STATE OF CALIFORNIA, ACCORDING TO THE OFFICIAL PLAT THEREOF.

EXCEPT THE SOUTH HALF OF THE SOUTHEAST QUARTER OF SAID SECTION 13.

ALSO EXCEPT THE SOUTH 1000 FEET OF THE WEST 1000 FEET OF THE SOUTHWEST QUARTER

Page 26 Order No. 696028

#### DESCRIPTION

OF THE NORTHWEST QUARTER OF SAID SECTION 13, CONTAINING AN AREA, AFTER SAID EXCEPTION, OF 540 ACRES, MORE OR LESS.

ALSO EXCEPT ALL OIL, GAS AND OTHER HYDROCARBONS AND ALL OTHER MINERALS OF WHATEVER KIND OR CHARACTER (ALL HEREIN COLLECTIVELY CALLED "MINERALS") NOW KNOWN TO EXIST OR HEREAFTER DISCOVERED (IT BEING INTENDED THAT THE WORD "MINERALS" AS USED HEREIN SHALL BE DEFINED IN THE BROADEST SENSE OF THE WORD AND SHALL INCLUDE, BUT NOT BE LIMITED TO OIL, GAS, OTHER HYDROCARBONS AND ALL OTHER MINERAL SUBSTANCES AND PRODUCTS, BOTH METALLIC AND NON-METALLIC, SOLID, LIQUID, OR GASEOUS), WHICH ARE UPON, IN, UNDER OR MAY BE PRODUCED FROM SAID REAL PROPERTY ALL SALT WATER (WATER CONTAINING OVER 10,000 P.P.M. T.D.S.) WHICH IS IN, UNDER OR MAY BE PRODUCED FROM SAID REAL PROPERTY; TOGETHER WITH THE SPECIFIC RIGHTS ENUMERATED AND MADE A PART OF THEREIN, ALL AS RESERVED BY TENNECO WEST, INC., A DELAWARE CORPORATION, IN DEED RECORDED AUGUST 31, 1988 IN BOOK 6158 PAGE 1098, OF OFFICIAL RECORDS.

PARCEL 53: (KRGW 17 UNIT A UNIT A2)

THE NORTHWEST QUARTER OF THE NORTHWEST QUARTER, AND THE WEST HALF OF THE WEST HALF OF THE NORTHEAST QUARTER OF THE NORTHWEST QUARTER OF SECTION 24, TOWNSHIP 30 SOUTH, RANGE 25 EAST, MOUNT DIABLO MERIDIAN, IN THE UNINCORPORATED AREA OF THE COUNTY OF KERN, STATE OF CALIFORNIA, ACCORDING TO THE OFFICIAL PLAT THEREOF, CONTAINING AN AREA OF 50 ACRES, MORE OR LESS.

EXCEPT ALL OIL, GAS AND OTHER HYDROCARBONS AND ALL OTHER MINERALS OF WHATEVER KIND OR CHARACTER (ALL HEREIN COLLECTIVELY CALLED "MINERALS") NOW KNOWN TO EXIST OR HEREAFTER DISCOVERED (IT BEING INTENDED THAT THE WORD "MINERALS" AS USED HEREIN SHALL BE DEFINED IN THE BROADEST SENSE OF THE WORD AND SHALL INCLUDE, BUT NOT BE LIMITED TO OIL, GAS, OTHER HYDROCARBONS AND ALL OTHER MINERAL SUBSTANCES AND PRODUCTS, BOTH METALLIC AND NON-METALLIC, SOLID, LIQUID, OR GASEOUS), WHICH ARE UPON, IN, UNDER OR MAY BE PRODUCED FROM SAID REAL PROPERTY ALL SALT WATER (WATER CONTAINING OVER 10,000 P.P.M. T.D.S.) WHICH IS IN, UNDER OR MAY BE PRODUCED FROM SAID REAL PROPERTY; TOGETHER WITH THE SPECIFIC RIGHTS ENUMERATED AND MADE A PART OF THEREIN, ALL AS RESERVED BY TENNECO WEST, INC., A DELAWARE CORPORATION, IN DEED RECORDED AUGUST 31, 1988 IN BOOK 6158 PAGE 1098, OF OFFICIAL RECORDS.

PARCEL 54: (KRGW-17 UNIT A UNIT A3)

THE NORTH HALF OF SECTION 18, TOWNSHIP 30 SOUTH, RANGE 26 EAST, MOUNT DIABLO MERIDIAN, IN THE UNINCORPORATED AREA OF THE COUNTY OF KERN, STATE OF CALIFORNIA, ACCORDING TO THE OFFICIAL PLAT THEREOF.

EXCEPT THEREFROM THE EASTERLY 1700 FEET OF THE SOUTH HALF OF THE SOUTH HALF OF THE NORTHWEST QUARTER; THE SOUTH HALF OF THE SOUTH HALF OF THE NORTHEAST QUARTER; THE EASTERLY 900 FEET OF THE NORTHEAST QUARTER OF THE NORTHEAST QUARTER; AND THE EASTERLY 900 FEET OF THE NORTH HALF OF THE SOUTHEAST QUARTER OF THE NORTHEAST QUARTER OF SAID SECTION 18, CONTAINING AN AREA, AFTER SAID EXCEPTION, OF 222 ACRES, MORE OR LESS.

ALSO EXCEPT ALL OIL, GAS AND OTHER HYDROCARBONS AND ALL OTHER MINERALS OF WHATEVER KIND OR CHARACTER (ALL HEREIN COLLECTIVELY CALLED "MINERALS") NOW KNOWN TO EXIST OR HEREAFTER DISCOVERED (IT BEING INTENDED THAT THE WORD "MINERALS" AS USED HEREIN SHALL BE DEFINED IN THE BROADEST SENSE OF THE WORD AND SHALL INCLUDE, BUT NOT BE LIMITED TO OIL, GAS, OTHER HYDROCARBONS AND ALL OTHER Page 27 Order No. 696028

#### DESCRIPTION

MINERAL SUBSTANCES AND PRODUCTS, BOTH METALLIC AND NON-METALLIC, SOLID, LIQUID, OR GASEOUS), WHICH ARE UPON, IN, UNDER OR MAY BE PRODUCED FROM SAID REAL PROPERTY ALL SALT WATER (WATER CONTAINING OVER 10,000 P.P.M. T.D.S.) WHICH IS IN, UNDER OR MAY BE PRODUCED FROM SAID REAL PROPERTY; TOGETHER WITH THE SPECIFIC RIGHTS ENUMERATED AND MADE A PART OF THEREIN, ALL AS RESERVED BY TENNECO WEST, INC., A DELAWARE CORPORATION, IN DEED RECORDED AUGUST 31, 1988 IN BOOK 6158 PAGE 1098, OF OFFICIAL RECORDS.

PARCEL 55: (KRGW-19 UNIT A UNIT A1 AND UNIT B)

THE SOUTH HALF OF SECTION 1, TOWNSHIP 30 SOUTH, RANGE 25 EAST, MOUNT DIABLO MERIDIAN, IN THE UNINCORPORATED AREA OF THE COUNTY OF KERN, STATE OF CALIFORNIA, ACCORDING TO THE OFFICIAL PLAT THEREOF.

EXCEPT THAT PORTION CONVEYED TO THE KERN COUNTY WATER AGENCY, A POLITICAL SUBDIVISION OF THE STATE OF CALIFORNIA, FOR THE CROSS-VALLEY CANAL BY FINAL ORDER OF CONDEMNATION, SUPERIOR COURT, KERN COUNTY, CASE NUMBER 126302, A CERTIFIED COPY THEREOF WAS RECORDED DECEMBER 1, 1981 IN BOOK 5421 PAGE 1531 OF OFFICIAL RECORDS.

ALSO EXCEPT ALL OIL, GAS AND OTHER HYDROCARBONS AND ALL OTHER MINERALS OF WHATEVER KIND OR CHARACTER (ALL HEREIN COLLECTIVELY CALLED "MINERALS") NOW KNOWN TO EXIST OR HEREAFTER DISCOVERED (IT BEING INTENDED THAT THE WORD "MINERALS" AS USED HEREIN SHALL BE DEFINED IN THE BROADEST SENSE OF THE WORD AND SHALL INCLUDE, BUT NOT BE LIMITED TO OIL, GAS, OTHER HYDROCARBONS AND ALL OTHER MINERAL SUBSTANCES AND PRODUCTS, BOTH METALLIC AND NON-METALLIC, SOLID, LIQUID, OR GASEOUS), WHICH ARE UPON, IN, UNDER OR MAY BE PRODUCED FROM SAID REAL PROPERTY ALL SALT WATER (WATER CONTAINING OVER 10,000 P.P.M. T.D.S.) WHICH IS IN, UNDER OR MAY BE PRODUCED FROM SAID REAL PROPERTY; TOGETHER WITH THE SPECIFIC RIGHTS ENUMERATED AND MADE A PART OF THEREIN, ALL AS RESERVED BY TENNECO WEST, INC., A DELAWARE CORPORATION, IN DEED RECORDED AUGUST 31, 1988 IN BOOK 6158 PAGE 1098, OF OFFICIAL RECORDS.

PARCEL 56: (KRGW-19 UNIT A UNIT A2)

SECTION 12, TOWNSHIP 30 SOUTH, RANGE 25 EAST, MOUNT DIABLO MERIDIAN, IN THE UNINCORPORATED AREA OF THE COUNTY OF KERN, STATE OF CALIFORNIA, ACCORDING TO THE OFFICIAL PLAT THEREOF.

EXCEPT THE SOUTH HALF OF THE SOUTHWEST QUARTER OF SAID SECTION, CONTAINING AN AREA, AFTER SAID EXCEPTION, OF 561 ACRES, MORE OR LESS.

ALSO EXCEPT ALL OIL, GAS AND OTHER HYDROCARBONS AND ALL OTHER MINERALS OF WHATEVER KIND OR CHARACTER (ALL HEREIN COLLECTIVELY CALLED "MINERALS") NOW KNOWN TO EXIST OR HEREAFTER DISCOVERED (IT BEING INTENDED THAT THE WORD "MINERALS" AS USED HEREIN SHALL BE DEFINED IN THE BROADEST SENSE OF THE WORD AND SHALL INCLUDE, BUT NOT BE LIMITED TO OIL, GAS, OTHER HYDROCARBONS AND ALL OTHER MINERAL SUBSTANCES AND PRODUCTS, BOTH METALLIC AND NON-METALLIC, SOLID, LIQUID, OR GASEOUS), WHICH ARE UPON, IN, UNDER OR MAY BE PRODUCED FROM SAID REAL PROPERTY ALL SALT WATER (WATER CONTAINING OVER 10,000 P.P.M. T.D.S.) WHICH IS IN, UNDER OR MAY BE PRODUCED FROM SAID REAL PROPERTY; TOGETHER WITH THE SPECIFIC RIGHTS ENUMERATED AND MADE A PART OF THEREIN, ALL AS RESERVED BY TENNECO WEST, INC., A DELAWARE CORPORATION, IN DEED RECORDED AUGUST 31, 1988 IN BOOK 6158 PAGE 1098, OF OFFICIAL RECORDS. Page 28 DESCRIPTION Order No. 696028 PARCEL 57: (KRGW-19 UNIT A UNIT A3)

THAT PORTION OF SECTION 7, TOWNSHIP 30 SOUTH, RANGE 26 EAST, MOUNT DIABLO MERIDIAN, IN THE UNINCORPORATED AREA OF THE COUNTY OF KERN, STATE OF CALIFORNIA, ACCORDING TO THE OFFICIAL PLAT THEREOF, LYING SOUTHWESTERLY OF THE SOUTHWESTERLY LINE OF THE SOUTHERN PACIFIC RAILROAD ASPHALTO BRANCH, AS GRANTED TO SOUTHERN PACIFIC RAILROAD COMPANY, A CORPORATION, BY DEED RECORDED OCTOBER 21, 1893 IN BOOK 47 PAGE 356 OF DEEDS, RECORDS OF SAID COUNTY.

EXCEPT ALL OIL, GAS AND OTHER HYDROCARBONS AND ALL OTHER MINERALS OF WHATEVER KIND OR CHARACTER (ALL HEREIN COLLECTIVELY CALLED "MINERALS") NOW KNOWN TO EXIST OR HEREAFTER DISCOVERED (IT BEING INTENDED THAT THE WORD "MINERALS" AS USED HEREIN SHALL BE DEFINED IN THE BROADEST SENSE OF THE WORD AND SHALL INCLUDE, BUT NOT BE LIMITED TO OIL, GAS, OTHER HYDROCARBONS AND ALL OTHER MINERAL SUBSTANCES AND PRODUCTS, BOTH METALLIC AND NON-METALLIC, SOLID, LIQUID, OR GASEOUS), WHICH ARE UPON, IN, UNDER OR MAY BE PRODUCED FROM SAID REAL PROPERTY ALL SALT WATER (WATER CONTAINING OVER 10,000 P.P.M. T.D.S.) WHICH IS IN, UNDER OR MAY BE PRODUCED FROM SAID REAL PROPERTY; TOGETHER WITH THE SPECIFIC RIGHTS ENUMERATED AND MADE A PART OF THEREIN, ALL AS RESERVED BY TENNECO WEST, INC., A DELAWARE CORPORATION, IN DEED RECORDED AUGUST 31, 1988 IN BOOK 6158 PAGE 1098, OF OFFICIAL RECORDS.

PARCEL 58: (KRGW-30 UNIT A AND UNIT B)

THAT PORTION OF THE SOUTH HALF OF SECTION 6, TOWNSHIP 30 SOUTH, RANGE 26 EAST, MOUNT DIABLO MERIDIAN, IN THE UNINCORPORATED AREA OF THE COUNTY OF KERN, STATE OF CALIFORNIA, ACCORDING TO THE OFFICIAL PLAT THEREOF, LYING SOUTHWESTERLY OF THE SOUTHWESTERLY LINE OF THE SOUTHERN PACIFIC ASPHALTO BRANCH AS GRANTED TO THE SOUTHERN PACIFIC RAILROAD COMPANY, A CORPORATION, BY DEED RECORDED OCTOBER 21, 1893 IN BOOK 47 PAGE 356 OF DEEDS.

EXCEPT THAT PORTION CONVEYED TO THE KERN COUNTY WATER AGENCY, A POLITICAL SUBDIVISION OF THE STATE OF CALIFORNIA, FOR THE CROSS-VALLEY CANAL BY FINAL ORDER OF CONDEMNATION, SUPERIOR COURT, KERN COUNTY, CASE NUMBER 126302, A CERTIFIED COPY THEREOF WAS RECORDED DECEMBER 1, 1981 IN BOOK 5421 PAGE 1531 OF OFFICIAL RECORDS.

ALSO EXCEPT ALL OIL, GAS AND OTHER HYDROCARBONS AND ALL OTHER MINERALS OF WHATEVER KIND OR CHARACTER (ALL HEREIN COLLECTIVELY CALLED "MINERALS") NOW KNOWN TO EXIST OR HEREAFTER DISCOVERED (IT BEING INTENDED THAT THE WORD "MINERALS" AS USED HEREIN SHALL BE DEFINED IN THE BROADEST SENSE OF THE WORD AND SHALL INCLUDE, BUT NOT BE LIMITED TO OIL, GAS, OTHER HYDROCARBONS AND ALL OTHER MINERAL SUBSTANCES AND PRODUCTS, BOTH METALLIC AND NON-METALLIC, SOLID, LIQUID, OR GASEOUS), WHICH ARE UPON, IN, UNDER OR MAY BE PRODUCED FROM SAID REAL PROPERTY ALL SALT WATER (WATER CONTAINING OVER 10,000 P.P.M. T.D.S.) WHICH IS IN, UNDER OR MAY BE PRODUCED FROM SAID REAL PROPERTY; TOGETHER WITH THE SPECIFIC RIGHTS ENUMERATED AND MADE A PART OF THEREIN, ALL AS RESERVED BY TENNECO WEST, INC., A DELAWARE CORPORATION, IN DEED RECORDED AUGUST 31, 1988 IN BOOK 6158 PAGE 1098, OF OFFICIAL RECORDS.

PARCEL 59: (KWB-4-B)

THE SOUTH 1000 FEET OF THE WEST 1000 FEET OF THE SOUTHWEST QUARTER OF THE NORTHWEST QUARTER OF SECTION 13, TOWNSHIP 30 SOUTH, RANGE 25 EAST, MOUNT DIABLO MERIDIAN, ACCORDING TO THE OFFICIAL PLAT THEREOF.

Page 29 Order No. 696028 DESCRIPTION

PARCEL 60: (KWB-5-A)

UNIT A

THE NORTH 385 FEET OF THE WEST 415 FEET OF SECTION 14, TOWNSHIP 30 SOUTH, RANGE 25 EAST, MOUNT DIABLO MERIDIAN, ACCORDING TO THE OFFICIAL PLAT THEREOF, CONTAINING AN AREA OF 3.67 ACRES, MORE OR LESS.

UNIT B

THAT PORTION OF THE EAST 5000 FEET OF THE NORTH HALF OF SECTION 1, TOWNSHIP 30 SOUTH, RANGE 25 EAST, MOUNT DIABLO MERIDIAN, ACCORDING TO THE OFFICIAL PLAT THEREOF, LYING SOUTHERLY OF THE NORTHERLY LINE OF THE PIONEER CANAL EASEMENT AS DESCRIBED IN PARCEL C, P-0 CANAL EASEMENT DEED, RECORDED DECEMBER 6, 1978 IN BOOK 5159 PAGE 2217, OFFICIAL RECORDS OF SAID COUNTY.

#### UNIT C

THAT PORTION OF THE NORTHWEST QUARTER OF SECTION 6, TOWNSHIP 30 SOUTH, RANGE 26 EAST, MOUNT DIABLO MERIDIAN, ACCORDING TO THE OFFICIAL PLAT THEREOF, LYING SOUTHERLY OF THE NORTHERLY LINE OF THE PIONEER CANAL EASEMENT AS DESCRIBED IN PARCEL C, P-O CANAL EASEMENT DEED, RECORDED DECEMBER 6, 1978 IN BOOK 5159 PAGE 2217, OFFICIAL RECORDS OF SAID COUNTY.

EXCEPTING THEREFROM THAT PORTION OF SAID NORTHWEST QUARTER LYING NORTHEASTERLY OF THE SOUTHWESTERLY PROPERTY LINE OF THE SOUTHERN PACIFIC RAILROAD ASPHALTO BRANCH, AS GRANTED TO THE SOUTHERN PACIFIC RAILROAD COMPANY, A CORPORATION, BY DEED RECORDED OCTOBER 21, 1893, IN BOOK 47 PAGE 356 OF DEEDS, RECORDS OF SAID COUNTY.

UNIT D

THE SOUTH 1176.00 FEET OF THE WEST 165.00 FEET OF THE NORTHWEST QUARTER OF SECTION 1, TOWNSHIP 30 SOUTH, RANGE 25 EAST, MOUNT DIABLO MERIDIAN, ACCORDING TO THE OFFICIAL PLAT THEREOF.

PARCEL 61: (KRGW-29)

UNITA

THAT PORTION OF THE WEST HALF OF THE WEST HALF OF SECTION 8, TOWNSHIP 30 SOUTH, RANGE 26 EAST, MOUNT DIABLO MERIDIAN, ACCORDING TO THE OFFICIAL PLAT THEREOF, LYING SOUTHERLY OF THE SOUTHWESTERLY PROPERTY LINE OF THE SOUTHERN PACIFIC RAILROAD ASPHALTO BRANCH, AS SAID RAILROAD IS DESCRIBED IN DEED RECORDED OCTOBER 21, 1893 IN BOOK 47 PAGE 356 OF DEEDS, RECORDS OF KERN COUNTY.

EXCEPTING THEREFROM THE SOUTHERLY 820 FEET OF THE SOUTHWEST QUARTER OF THE SOUTHWEST QUARTER OF SAID SECTION 8, AS GRANTED TO THE CITY OF BAKERSFIELD, A MUNICIPAL CORPORATION, BY DEED RECORDED DECEMBER 30, 1976 IN BOOK 4999 PAGE 436, OF OFFICIAL RECORDS.

SUBJECT TO ALL EXCEPTIONS, RESERVATIONS, TERMS, CONDITIONS, COVENANTS, AND RESTRICTIONS CONTAINED AND RECITED IN THAT CERTAIN OIL, GAS, AND/OR MINERAL INTEREST ASSIGNMENT AND CONVEYANCE FROM TENNECO WEST, INC., TO TENNECO OIL Page 30 Order No. 696028

#### DESCRIPTION

COMPANY, RECORDED NOVEMBER 18, 1988 IN BOOK 6183 PAGE 1167 OF OFFICIAL RECORDS OF SAID COUNTY.

EXCEPTING AND RESERVING THEREFROM A PERPETUAL EASEMENT AND RIGHT OF WAY TO CONSTRUCT, OPERATE AND MAINTAIN A STATE HIGHWAY OVER, THROUGH AND ACROSS THOSE PORTIONS OF THE HEREINABOVE DESCRIBED SECTIONS 1, 11, 12, 13, 14, 23, 24, 25, 35 AND 36, TOWNSHIP 30 SOUTH, RANGE 25 EAST, MOUNT DIABLO MERIDIAN, ACCORDING TO THE OFFICIAL PLAT THEREOF, INCLUDED WITHIN THE LINES OF THE PARCELS OF LAND DESCRIBED IN DEED TO THE STATE OF CALIFORNIA, RECORDED DECEMBER 15, 1934 IN BOOK 547, PAGE 56; RECORDED AUGUST 22, 1935 IN BOOK 596, PAGE 34; RECORDED MAY 20, 1977 IN BOOK 5028, PAGE 2074 AND RECORDED MAY 20, 1977 IN BOOK 5028 PAGE 2077 ALL OF OFFICIAL RECORDS OF KERN COUNTY. (AFFECTS PARCELS 22, 32, 33, 37, 38, 40, 46, 48, 52, 55, 56, AND 59).

ALSO EXCEPTING AND RESERVING THEREFROM A PERPETUAL EASEMENT AND RIGHT OF WAY TO CONSTRUCT, OPERATE AND MAINTAIN A STATE HIGHWAY OVER, THROUGH AND ACROSS THOSE PORTIONS OF THE HEREINABOVE DESCRIBED SECTIONS 34, 35 AND 36, TOWNSHIP 30 SOUTH, RANGE 25 EAST, MOUNT DIABLO MERIDIAN, ACCORDING TO THE OFFICIAL PLAT THEREOF, INCLUDED WITHIN THE LINES OF PARCELS OF LAND DESCRIBED IN DEED TO THE STATE OF CALIFORNIA, RECORDED JANUARY 15, 1937, IN BOOK 683, PAGE 74, AND RECORDED JANUARY 2, 1964 IN BOOK 3677, PAGE 293 BOTH OF OFFICIAL RECORDS OF KERN COUNTY. (AFFECTS PARCELS 21, 22 AND 40).

ALSO EXCEPTING AND RESERVING THEREFROM A PERPETUAL EASEMENT AND RIGHT OF WAY TO CONSTRUCT, OPERATE AND MAINTAIN A STATE HIGHWAY OVER, THROUGH AND ACROSS THE SOUTH 30 FEET OF THE HEREINABOVE DESCRIBED SECTIONS 32 AND 33, TOWNSHIP 30 SOUTH, RANGE 26 EAST, MOUNT DIABLO MERIDIAN, ACCORDING TO THE OFFICIAL PLAT THEREOF. (AFFECTS PARCELS 44 AND 45).

BEARINGS AND DISTANCES USED IN THE ABOVE DESCRIPTION ARE BASED ON THE CALIFORNIA COORDINATE SYSTEM, ZONE V, 1927.

THE DEPARTMENT OF WATER RESOURCES, STATE OF CALIFORNIA, HEREBY 1) RESERVES TO ITSELF TITLE TO ONE-HALF OF THE LA HACIENDA PROGRAM WATER AND ONE-HALF OF THE BERRENDA MESA DEMONSTRATION PROGRAM WATER; AND 2) GRANTS TO KERN COUNTY WATER AGENCY ONE-HALF OF THE LA HACIENDA PROGRAM WATER, ONE-HALF OF THE BERRENDA MESA DEMONSTRATION PROGRAM WATER, ALL OF THE 1995 WATER, AND ALL OTHER WATER ON, IN OR UNDER THE REAL PROPERTY WHICH HAS NOT BEEN RESERVED TO THE STATE HEREIN. "BERRENDA MESA DEMONSTRATION PROGRAM WATER" SHALL MEAN 2,532 ACRE FEET OF GROUNDWATER THAT MAY BE EXTRACTED BY THE STATE WITHIN THE PROPERTY AS PART OF THE 1990 BERRENDA MESA DEMONSTRATION PROGRAM. "LA HACIENDA PROGRAM WATER" SHALL MEAN THE 83,127 ACRE FEET OF WATER THAT HAS NOT BEEN EXTRACTED BEFORE THE CLOSE OF ESCROW OF THE 98,005 ACRE-FEET OF THE GROUNDWATER PURCHASED BY THE STATE FROM THE KERN COUNTY WATER AGENCY, AND THE KERN COUNTY WATER AGENCY FROM LA HACIENDA, INC., IN 1991. "1995 WATER" SHALL MEAN ALL WATER ON, IN OR UNDER THE REAL PROPERTY UPON CLOSING THAT WAS DELIVERED TO AND SPREAD UPON THE REAL PROPERTY AT ANY TIME DURING 1995 OR THEREAFTER BY OR FOR THE KERN COUNTY WATER AGENCY OR ITS MEMBER UNITS OR THE MEMBERS OF THE KERN WATER BANK AUTHORITY.

#### PARCEL 62:

THE NORTHWEST QUARTER OF FRACTIONAL SECTION 4, TOWNSHIP 30 SOUTH, RANGE 25 EAST, MOUNT DIABLO BASE AND MERIDIAN, IN THE UNINCORPORATED AREA, COUNTY OF KERN, STATE OF CALIFORNIA, ACCORDING TO THE OFFICIAL PLAT THEREOF. Page 31 Order No. 696028

#### DESCRIPTION

EXCEPTING THEREFROM ALL INTERESTS CONVEYED TO TENNECO OIL COMPANY, A DELAWARE CORPORATION, IN ASSIGNMENT AND CONVEYANCE THEREOF RECORDED NOVEMBER 18, 1988 IN THE OFFICE OF THE KERN COUNTY RECORDER, IN BOOK 6183 PAGE 1167 OF OFFICIAL RECORDS, WHICH INTERESTS CAN BE BRIEFLY SUMMARIZED AS ALL OIL, GAS AND OTHER LIQUID AND GASEOUS HYDROCARBONS, AND IN ADDITION THERETO CARBON DIOXIDE, HYDROGEN, HELIUM, NITROGEN, METHANE, SULFUR (IN EACH CASE IN EITHER LIQUID OR GASEOUS FORM) AND ANY OTHER LIQUID OR GASEOUS SUBSTANCES, INERT OR OTHERWISE, OR ANY OF THEM, AND ANY MINERALS OR OTHER SUBSTANCES PRODUCED IN ASSOCIATION THEREWITH ("HYDROCARBONS") IN, ON OR UNDER THE PREMISES, TOGETHER WITH ALL RIGHTS, PRIVILEGES, DUTIES AND RESPONSIBILITIES IN ANY WAY RELATED THERETO. GRANTEE ACKNOWLEDGES THAT THIS RESERVATION IS FULLY SET FORTH IN THE CONVEYANCE REFERRED TO ABOVE AND THAT IT TAKES TITLE SUBJECT TO THAT CONVEYANCE AND NOT SUBJECT TO THIS SUMMARY WHICH IS FOR CONVENIENCE ONLY. SAID ASSIGNMENT AND CONVEYANCE WAS CLARIFIED BY FIRST AMENDMENT THEREOF RECORDED JANUARY 17, 1989 IN BOOK 6200 PAGE 1908 OF OFFICIAL RECORDS.

ALSO EXCEPTING THEREFROM ALL OTHER MINERALS OF WHATEVER KIND OR CHARACTER, ALL HEREIN COLLECTIVELY CALLED "MINERALS" NOT CONVEYED TO TENNECO OIL COMPANY WHETHER SUCH MINERALS ARE NOW KNOWN TO EXIST OR HEREAFTER DISCOVERED (IT BEING INTENDED THAT THE WORD "MINERALS" AS USED HEREIN SHALL BE DEFINED IN THE BROADEST SENSE OF THE WORD) WHICH ARE IN, UNDER OR MAY BE PRODUCED FROM THE PREMISES; ALL SALT WATER, BRINES AND GEOTHERMAL RESOURCES, IN, UNDER OR MAY BE PRODUCED FROM SAID REAL PROPERTY; THE EXCLUSIVE RIGHT, BY WHATEVER METHODS NOW OR HEREAFTER KNOWN, AS GRANTOR OR ITS SUCCESSORS OR ASSIGNS MAY DEEM ADVISABLE, TO PROSPECT FOR, INVESTIGATE FOR, EXPLORE FOR, DRILL FOR, PRODUCE, EXTRACT, REMOVE AND REDUCE TO POSSESSION AND OWNERSHIP, ALL SUCH MINERALS, SALT WATER, BRINES AND GEOTHERMAL RESOURCES, WHICH ARE IN, UNDER OR MAY BE PRODUCED FROM THE PREMISES; THE EXCLUSIVE RIGHT TO DRILL INTO AND THROUGH THE PREMISES TO EXPLORE FOR AND THEREAFTER PRODUCE AND EXTRACT MINERALS, SALT WATER, BRINES AND GEOTHERMAL RESOURCES WHICH MAY BE PRODUCED FROM ADJACENT PROPERTY; THE RIGHT TO LAY, CONSTRUCT, ERECT AND PLACE UPON AND IN THE PREMISES, AND USE, MAINTAIN AND OPERATE THEREON AND THEREAFTER REMOVE, ALL MACHINERY, FIXTURES, EQUIPMENT, PIPELINES, TELEPHONE LINES, ELECTRIC POWER LINES, ROADS, AND OTHER STRUCTURES AND FACILITIES AS GRANTOR OR ITS SUCCESSORS OR ASSIGNS MAY DEEM ADVISABLE, FOR THE EXERCISE AND ENJOYMENT OF THE RIGHTS HEREIN EXCEPTED AND RESERVED; THE EXCLUSIVE RIGHT TO TREAT, PROCESS, (BUT NOT REFINE), STORE UPON AND REMOVE FROM THE PREMISES SUCH MINERALS, SALT WATER, BRINES AND GEOTHERMAL RESOURCES; THE EXCLUSIVE RIGHT TO PRODUCE AND EXTRACT SUCH MINERALS BY SUCH METHOD OR METHODS AS GRANTOR OR ITS SUCCESSORS OR ASSIGNS MAY DEEM ADVISABLE; THE RIGHT TO ALL TIMES, WITHOUT CHARGE, TO INVESTIGATE FOR, EXPLORE FOR, DRILL FOR PRODUCE, REMOVE AND REDUCE TO POSSESSION AND OWNERSHIP, THOSE QUANTITIES OF FRESH WATER FROM AQUIFERS UNDERLYING SAID REAL PROPERTY DEEMED NECESSARY BY GRANTOR OR ITS SUCCESSORS OR ASSIGNS TO USE IN PROSPECTING, EXPLORING, DRILLING, PRODUCING, EXTRACTING AND REMOVING OR OTHER OPERATIONS IN CONNECTION WITH THE FULL ENJOYMENT AND EXERCISE OF THE RIGHTS HEREIN EXCEPTED AND RESERVED AND ANY AND ALL OTHER RIGHTS UPON SAID REAL PROPERTY AS GRANTOR OR ITS SUCCESSORS OR ASSIGNS DEEMS NECESSARY, INCIDENTAL TO, OR CONVENIENT, WHETHER ALONE OR CO-JOINTLY WITH NEIGHBORING LANDS, IN EXPLORING FOR, PRODUCING AND EXTRACTING THE MINERALS. SALT WATER, BRINES AND GEOTHERMAL RESOURCES HEREIN EXCEPTED AND RESERVED; AND THE UNLIMITED AND UNRESTRICTED RIGHTS OF ACCESS TO SAID MINERALS, SALT WATER, BRINES AND GEOTHERMAL RESOURCES AND OF INGRESS AND EGRESS TO AND FROM, OVER AND ACROSS SAID REAL PROPERTY FOR ALL PURPOSES DEEMED ADVISABLE BY GRANTOR OR ITS SUCCESSORS OR ASSIGNS IN THE EXERCISE OF THE RIGHTS EXCEPTED AND RESERVED HEREIN; PROVIDED, HOWEVER, THAT GRANTOR, OR ITS SUCCESSORS AND ASSIGNS, UPON

Page 32 Order No. 696028

#### DESCRIPTION

BEING PROVIDED PROOF THEREOF, SHALL COMPENSATE GRANTEE OR ITS SUCCESSORS AND (A) FOR ANY AND ALL ACTUAL DAMAGE TO IMPROVEMENTS AND GROWING CROPS UPON SAID REAL PROPERTY WHICH IS CAUSED BY THE EXERCISE OF THE RIGHTS EXCEPTED AND RESERVED HEREIN, AND (B) THE REASONABLE VALUE OF THE LANDS USED FOR ACTUAL DEVELOPMENT AND EXTRACTION OF SUCH MINERAL RIGHTS, AS RESERVED BY TENNECO WEST, INC., A DELAWARE CORPORATION IN DEED RECORDED APRIL 30, 1991 IN BOOK 6515 PAGE 1741 OF OFFICIAL RECORDS, DOCUMENT NO. 53096.

PARCEL 63:

THE NORTHWEST QUARTER OF SECTION 5, TOWNSHIP 30 SOUTH, RANGE 25 EAST, MOUNT DIABLO BASE AND MERIDIAN, IN THE UNINCORPORATED AREA OF THE COUNTY OF KERN, STATE OF CALIFORNIA, ACCORDING TO THE OFFICIAL PLAT THEREOF.

EXCEPTING THEREFROM ALL INTERESTS CONVEYED TO TENNECO OIL COMPANY, A DELAWARE CORPORATION, IN ASSIGNMENT AND CONVEYANCE THEREOF RECORDED NOVEMBER 18, 1988 IN THE OFFICE OF THE KERN COUNTY RECORDER, IN BOOK 6183 PAGE 1167 OF OFFICIAL RECORDS, WHICH INTERESTS CAN BE BRIEFLY SUMMARIZED AS ALL OIL, GAS AND OTHER LIQUID AND GASEOUS HYDROCARBONS, AND IN ADDITION THERETO CARBON DIOXIDE, HYDROGEN, HELIUM, NITROGEN, METHANE, SULFUR (IN EACH CASE IN EITHER LIQUID OR GASEOUS FORM) AND ANY OTHER LIQUID OR GASEOUS SUBSTANCES, INERT OR OTHERWISE, OR ANY OF THEM, AND ANY MINERALS OR OTHER SUBSTANCES PRODUCED IN ASSOCIATION THEREWITH ("HYDROCARBONS") IN, ON OR UNDER THE PREMISES, TOGETHER WITH ALL RIGHTS, PRIVILEGES, DUTIES AND RESPONSIBILITIES IN ANY WAY RELATED THERETO. GRANTEE ACKNOWLEDGES THAT THIS RESERVATION IS FULLY SET FORTH IN THE CONVEYANCE REFERRED TO ABOVE AND THAT IT TAKES TITLE SUBJECT TO THAT CONVEYANCE AND NOT SUBJECT TO THIS SUMMARY WHICH IS FOR CONVENIENCE ONLY. SAID ASSIGNMENT AND CONVEYANCE WAS CLARIFIED BY FIRST AMENDMENT THEREOF RECORDED JANUARY 17, 1989 IN BOOK 6200 PAGE 1908 OF OFFICIAL RECORDS.

ALSO EXCEPTING THEREFROM ALL OTHER MINERALS OF WHATEVER KIND OR CHARACTER, ALL HEREIN COLLECTIVELY CALLED "MINERALS" NOT CONVEYED TO TENNECO OIL COMPANY WHETHER SUCH MINERALS ARE NOW KNOWN TO EXIST OR HEREAFTER DISCOVERED (IT BEING INTENDED THAT THE WORD "MINERALS" AS USED HEREIN SHALL BE DEFINED IN THE BROADEST SENSE OF THE WORD) WHICH ARE IN, UNDER OR MAY BE PRODUCED FROM THE PREMISES; ALL SALT WATER, BRINES AND GEOTHERMAL RESOURCES, IN, UNDER OR MAY BE PRODUCED FROM SAID REAL PROPERTY; THE EXCLUSIVE RIGHT, BY WHATEVER METHODS NOW OR HEREAFTER KNOWN, AS GRANTOR OR ITS SUCCESSORS OR ASSIGNS MAY DEEM ADVISABLE, TO PROSPECT FOR, INVESTIGATE FOR, EXPLORE FOR, DRILL FOR, PRODUCE, EXTRACT, REMOVE AND REDUCE TO POSSESSION AND OWNERSHIP, ALL SUCH MINERALS, SALT WATER, BRINES AND GEOTHERMAL RESOURCES, WHICH ARE IN, UNDER OR MAY BE PRODUCED FROM THE PREMISES; THE EXCLUSIVE RIGHT TO DRILL INTO AND THROUGH THE PREMISES TO EXPLORE FOR AND THEREAFTER PRODUCE AND EXTRACT MINERALS, SALT WATER, BRINES AND GEOTHERMAL RESOURCES WHICH MAY BE PRODUCED FROM ADJACENT PROPERTY; THE RIGHT TO LAY, CONSTRUCT, ERECT AND PLACE UPON AND IN THE PREMISES, AND USE, MAINTAIN AND OPERATE THEREON AND THEREAFTER REMOVE, ALL MACHINERY, FIXTURES, EQUIPMENT, PIPELINES, TELEPHONE LINES, ELECTRIC POWER LINES, ROADS, AND OTHER STRUCTURES AND FACILITIES AS GRANTOR OR ITS SUCCESSORS OR ASSIGNS MAY DEEM ADVISABLE, FOR THE EXERCISE AND ENJOYMENT OF THE RIGHTS HEREIN EXCEPTED AND RESERVED; THE EXCLUSIVE RIGHT TO TREAT, PROCESS, (BUT NOT REFINE), STORE UPON AND REMOVE FROM THE PREMISES SUCH MINERALS, SALT WATER, BRINES AND GEOTHERMAL RESOURCES; THE EXCLUSIVE RIGHT TO PRODUCE AND EXTRACT SUCH MINERALS BY SUCH METHOD OR METHODS AS GRANTOR OR ITS SUCCESSORS OR ASSIGNS MAY DEEM ADVISABLE; THE RIGHT TO ALL TIMES, WITHOUT CHARGE, TO INVESTIGATE FOR, EXPLORE FOR, DRILL FOR PRODUCE, REMOVE AND REDUCE TO POSSESSION AND OWNERSHIP, THOSE QUANTITIES OF FRESH WATER

Page 33 Order No. 696028

#### DESCRIPTION

FROM AQUIFERS UNDERLYING SAID REAL PROPERTY DEEMED NECESSARY BY GRANTOR OR ITS SUCCESSORS OR ASSIGNS TO USE IN PROSPECTING, EXPLORING, DRILLING, PRODUCING, EXTRACTING AND REMOVING OR OTHER OPERATIONS IN CONNECTION WITH THE FULL ENJOYMENT AND EXERCISE OF THE RIGHTS HEREIN EXCEPTED AND RESERVED AND ANY AND ALL OTHER RIGHTS UPON SAID REAL PROPERTY AS GRANTOR OR ITS SUCCESSORS OR ASSIGNS DEEMS NECESSARY, INCIDENTAL TO, OR CONVENIENT, WHETHER ALONE OR CO-JOINTLY WITH NEIGHBORING LANDS, IN EXPLORING FOR, PRODUCING AND EXTRACTING THE MINERALS. SALT WATER, BRINES AND GEOTHERMAL RESOURCES HEREIN EXCEPTED AND RESERVED; AND THE UNLIMITED AND UNRESTRICTED RIGHTS OF ACCESS TO SAID MINERALS, SALT WATER, BRINES AND GEOTHERMAL RESOURCES AND OF INGRESS AND EGRESS TO AND FROM, OVER AND ACROSS SAID REAL PROPERTY FOR ALL PURPOSES DEEMED ADVISABLE BY GRANTOR OR ITS SUCCESSORS OR ASSIGNS IN THE EXERCISE OF THE RIGHTS EXCEPTED AND RESERVED HEREIN; PROVIDED, HOWEVER, THAT GRANTOR, OR ITS SUCCESSORS AND ASSIGNS, UPON BEING PROVIDED PROOF THEREOF, SHALL COMPENSATE GRANTEE OR ITS SUCCESSORS AND (A) FOR ANY AND ALL ACTUAL DAMAGE TO IMPROVEMENTS AND GROWING CROPS UPON SAID REAL PROPERTY WHICH IS CAUSED BY THE EXERCISE OF THE RIGHTS EXCEPTED AND RESERVED HEREIN, AND (B) THE REASONABLE VALUE OF THE LANDS USED FOR ACTUAL DEVELOPMENT AND EXTRACTION OF SUCH MINERAL RIGHTS, AS RESERVED BY TENNECO WEST, INC., A DELAWARE CORPORATION IN DEED RECORDED APRIL 30, 1991 IN BOOK 6515 PAGE 1741 OF OFFICIAL RECORDS, DOCUMENT NO. 53096.

#### PARCEL 64:

THE NORTHEAST QUARTER OF SECTION 5, TOWNSHIP 30 SOUTH, RANGE 25 EAST, MOUNT DIABLO BASE AND MERIDIAN, IN THE COUNTY OF KERN, STATE OF CALIFORNIA, ACCORDING TO THE OFFICIAL PLAT THEREOF.

EXCEPTING THEREFROM ALL INTERESTS CONVEYED TO TENNECO OIL COMPANY, A DELAWARE CORPORATION, IN ASSIGNMENT AND CONVEYANCE THEREOF RECORDED NOVEMBER 18, 1988 IN THE OFFICE OF THE KERN COUNTY RECORDER, IN BOOK 6183 PAGE 1167 OF OFFICIAL RECORDS, WHICH INTERESTS CAN BE BRIEFLY SUMMARIZED AS ALL OIL, GAS AND OTHER LIQUID AND GASEOUS HYDROCARBONS, AND IN ADDITION THERETO CARBON DIOXIDE, HYDROGEN, HELIUM, NITROGEN, METHANE, SULFUR (IN EACH CASE IN EITHER LIQUID OR GASEOUS FORM) AND ANY OTHER LIQUID OR GASEOUS SUBSTANCES, INERT OR OTHERWISE, OR ANY OF THEM, AND ANY MINERALS OR OTHER SUBSTANCES PRODUCED IN ASSOCIATION THEREWITH ("HYDROCARBONS") IN, ON OR UNDER THE PREMISES, TOGETHER WITH ALL RIGHTS, PRIVILEGES, DUTIES AND RESPONSIBILITIES IN ANY WAY RELATED THERETO. GRANTEE ACKNOWLEDGES THAT THIS RESERVATION IS FULLY SET FORTH IN THE CONVEYANCE REFERRED TO ABOVE AND THAT IT TAKES TITLE SUBJECT TO THAT CONVEYANCE AND NOT SUBJECT TO THIS SUMMARY WHICH IS FOR CONVENIENCE ONLY. SAID ASSIGNMENT AND CONVEYANCE WAS CLARIFIED BY FIRST AMENDMENT THEREOF RECORDED JANUARY 17, 1989 IN BOOK 6200 PAGE 1908 OF OFFICIAL RECORDS.

ALSO EXCEPTING THEREFROM ALL OTHER MINERALS OF WHATEVER KIND OR CHARACTER, ALL HEREIN COLLECTIVELY CALLED "MINERALS" NOT CONVEYED TO TENNECO OIL COMPANY WHETHER SUCH MINERALS ARE NOW KNOWN TO EXIST OR HEREAFTER DISCOVERED (IT BEING INTENDED THAT THE WORD "MINERALS" AS USED HEREIN SHALL BE DEFINED IN THE BROADEST SENSE OF THE WORD) WHICH ARE IN, UNDER OR MAY BE PRODUCED FROM THE PREMISES; ALL SALT WATER, BRINES AND GEOTHERMAL RESOURCES, IN, UNDER OR MAY BE PRODUCED FROM SAID REAL PROPERTY; THE EXCLUSIVE RIGHT, BY WHATEVER METHODS NOW OR HEREAFTER KNOWN, AS GRANTOR OR ITS SUCCESSORS OR ASSIGNS MAY DEEM ADVISABLE, TO PROSPECT FOR, INVESTIGATE FOR, EXPLORE FOR, DRILL FOR, PRODUCE, EXTRACT, REMOVE AND REDUCE TO POSSESSION AND OWNERSHIP, ALL SUCH MINERALS, SALT WATER, BRINES AND GEOTHERMAL RESOURCES, WHICH ARE IN, UNDER OR MAY BE PRODUCED FROM THE PREMISES; THE EXCLUSIVE RIGHT TO DRILL INTO AND THROUGH THE PREMISES TO EXPLORE Page 34 Order No. 696028

#### DESCRIPTION

FOR AND THEREAFTER PRODUCE AND EXTRACT MINERALS, SALT WATER, BRINES AND GEOTHERMAL RESOURCES WHICH MAY BE PRODUCED FROM ADJACENT PROPERTY; THE RIGHT TO LAY, CONSTRUCT, ERECT AND PLACE UPON AND IN THE PREMISES, AND USE, MAINTAIN AND OPERATE THEREON AND THEREAFTER REMOVE, ALL MACHINERY, FIXTURES, EQUIPMENT, PIPELINES, TELEPHONE LINES, ELECTRIC POWER LINES, ROADS, AND OTHER STRUCTURES AND FACILITIES AS GRANTOR OR ITS SUCCESSORS OR ASSIGNS MAY DEEM ADVISABLE, FOR THE EXERCISE AND ENJOYMENT OF THE RIGHTS HEREIN EXCEPTED AND RESERVED; THE EXCLUSIVE RIGHT TO TREAT, PROCESS, (BUT NOT REFINE), STORE UPON AND REMOVE FROM THE PREMISES SUCH MINERALS, SALT WATER, BRINES AND GEOTHERMAL RESOURCES; THE EXCLUSIVE RIGHT TO PRODUCE AND EXTRACT SUCH MINERALS BY SUCH METHOD OR METHODS AS GRANTOR OR ITS SUCCESSORS OR ASSIGNS MAY DEEM ADVISABLE; THE RIGHT TO ALL TIMES, WITHOUT CHARGE, TO INVESTIGATE FOR, EXPLORE FOR, DRILL FOR PRODUCE, REMOVE AND REDUCE TO POSSESSION AND OWNERSHIP, THOSE QUANTITIES OF FRESH WATER FROM AQUIFERS UNDERLYING SAID REAL PROPERTY DEEMED NECESSARY BY GRANTOR OR ITS SUCCESSORS OR ASSIGNS TO USE IN PROSPECTING, EXPLORING, DRILLING, PRODUCING, EXTRACTING AND REMOVING OR OTHER OPERATIONS IN CONNECTION WITH THE FULL ENJOYMENT AND EXERCISE OF THE RIGHTS HEREIN EXCEPTED AND RESERVED AND ANY AND ALL OTHER RIGHTS UPON SAID REAL PROPERTY AS GRANTOR OR ITS SUCCESSORS OR ASSIGNS DEEMS NECESSARY, INCIDENTAL TO, OR CONVENIENT, WHETHER ALONE OR CO-JOINTLY WITH NEIGHBORING LANDS, IN EXPLORING FOR, PRODUCING AND EXTRACTING THE MINERALS. SALT WATER, BRINES AND GEOTHERMAL RESOURCES HEREIN EXCEPTED AND RESERVED; AND THE UNLIMITED AND UNRESTRICTED RIGHTS OF ACCESS TO SAID MINERALS, SALT WATER, BRINES AND GEOTHERMAL RESOURCES AND OF INGRESS AND EGRESS TO AND FROM, OVER AND ACROSS SAID REAL PROPERTY FOR ALL PURPOSES DEEMED ADVISABLE BY GRANTOR OR ITS SUCCESSORS OR ASSIGNS IN THE EXERCISE OF THE RIGHTS EXCEPTED AND RESERVED HEREIN: PROVIDED, HOWEVER, THAT GRANTOR, OR ITS SUCCESSORS AND ASSIGNS, UPON BEING PROVIDED PROOF THEREOF, SHALL COMPENSATE GRANTEE OR ITS SUCCESSORS AND (A) FOR ANY AND ALL ACTUAL DAMAGE TO IMPROVEMENTS AND GROWING CROPS UPON SAID REAL PROPERTY WHICH IS CAUSED BY THE EXERCISE OF THE RIGHTS EXCEPTED AND RESERVED HEREIN, AND (B) THE REASONABLE VALUE OF THE LANDS USED FOR ACTUAL DEVELOPMENT AND EXTRACTION OF SUCH MINERAL RIGHTS, AS RESERVED BY TENNECO WEST, INC., A DELAWARE CORPORATION IN DEED RECORDED APRIL 30, 1991 IN BOOK 6515 PAGE 1741 OF OFFICIAL RECORDS, DOCUMENT NO. 53096.

19. Exception_20_0205103812			
<ul><li>€</li><li>62-3111 (REV, 2-93)</li></ul>			
RECORDING REQUESTED BY AND RETURN TO: PACIFIC GAS AND ELECTRIC COMPANY	James W. Fitch, Assessor – Recorder JASON Kern County Official Records 4/26/2005 Recorded at the request of 8:01 AM Ticor Title		
			Land Department
1918 "H" Street Bakersfield, CA 93301		Fees	115.00
$\sim$		Taxes	0.00
Location: Cit/Uninc Recording Fee 113_		Others	0.00
Document Transfer Tax \$		PAID	\$115.00
[ ] Computed on Full Value of Property Conveyed, or			
[] Computed on Full Value Less Liens & Encumbrances			
Remaining at Time of Sale.			
Signature of declarant or agent determining tax	(SPACE ABOVE FOR RECORDER'S USE ONLY)		E ONLY)
22.30-24-000		EASE	EMENT

# KERN WATER BANK AUTHORITY, a political subdivision of the State of California,

hereinafter called first party, hereby grants to PACIFIC GAS AND ELECTRIC COMPANY, , a California corporation, hereinafter called second party, the right from time to time to construct, reconstruct, install, inspect, maintain, replace, remove, and use facilities of the type hereinafter specified, together with a right of way therefore, within a strip or parcel of land or along a route as hereinafter set forth, and also ingress thereto and egress therefrom, over and across the lands situate in the County of <u>Kern</u>, State of <u>California</u>, described as follows:

(APN 159-010-02,03, & 04, 160-010-38,40,41 & 43, 160-020-04,06 & 08, 160-030-03,04,10,12 & 14, 160-040-01,02 & 03, 160-050-01 & 04, 160-060-01,02 & 03, 160-070-02,03,04,06,10,11,14,19,20,22 & 23 160-080-01,02,04,07,09,15,17,18,19,20, & 21, 160-090-01,02 & 03, 160-100-160-110-10 13, 160-120-02,04,05,06,07 08, & 2 05,12,13,14,17,18,20,22,24, 25 & 40, 160-130-03 & 07, 160-140-03,04,15 & 18, 160-170-03 & 04, 160-180-01,02 & 04, 524-040-02 & 04 524-070-01,02 & 07, 524-080-02 & 08 524-150-01,02,03 & 05, 524-020-05,06,07 & 11, 524-030-01,02,,04,05,0610 & 11)

The parcels of land described in EXHIBIT A attached hereto and made apart hereof.

Said facilities shall consist of:

Such poles, aerial wires, cables, electrical conductors with associated crossarms, braces, transformers, anchors, guy wires and cables; and such underground conduits, pipes, manholes, service boxes, wires, cables, and electrical conductors; aboveground marker posts, risers, and service pedestals; underground and aboveground switches, fuses, terminals, and transformers with associated concrete pads; and fixtures and appurtenances necessary to any and all thereof, as second party deems necessary; all to be located within the strips of land of the uniform width of 20 feet lying 10 feet on each side of the alignment of the facilities as initially installed hereunder and mutually agreed upon. The approximate location of said facilities are shown upon the map marked as Exhibit C attached hereto and made apart hereof. Â,

First party confirms in second party all necessary rights for second party's existing poles, wires, and other appurtenances on said lands.

Second party shall also have the right to trim and clear away or otherwise control any trees or brush along said pole line facilities, as hereinbefore set forth, whenever considered necessary for the complete enjoyment of the rights hereby granted.

First party further grants to second party the right to install, replace, maintain, and use anchors with appurtenant guy wires, which will extend outside of said strips of land at locations second party shall from time to time deem necessary.

First party acknowledges that they have read the attached Grant of Easement Disclosure Statement, which by this reference, is made a part of this Grant of Easement Deed, attached as EXHIBIT B.

First party shall not erect or construct any building or other structure or drill or operate any well within said strips, provided, however, the first party may construct and operate recharge ponds, canals, and pipelines within said strips.

First party further grants to second party the right of ingress to and egress from said strips over and across said lands by means of roads and lanes thereon, if such there be, otherwise by such route or routes as shall occasion the least practicable damage and inconvenience to first party.

The legal description herein, or the map attached hereto, defining the location of this utility distribution easement, was prepared by Pacific Gas and Electric Company pursuant to Section 8730 (c) of the Business and Professions Code.

The provisions hereof shall inure to the benefit of and bind the successors and assigns of the respective parties hereto.

Dated 3-7-05

KERN WATER BANK AUTHORITY,

JONATHAN PALKER

General manancel

By:

#### **First American Title**

° 3.

Area 4- Bakersfield LSO **Operating** – Distribution Sections 12,13 & 24 T.30S., R.24E., MDB&M Sections1,3,4,5,6,7,8,9,10,11,12,13,14,15, 16,17,18,19,20,21,22,23,24,25,26,28,30,34,35 & 36 T.30S., R.25E. Sections 6,7,8,17,18,19,20,28,31,32 & 33 T. 30S., R. 26E., MDB&M FERC License # N/A PG&E Drawing N/A AF/RE N/A Type of Interest-03 SBE Parcel # N/A % Quitclaimed N/A PM # 40324429 JCN # N/A County - Kern Utility Notice # N/A

62-4202 Notary (General) Rev. 6/94	T	
STATE OF CALIFORNIA	CAPACITY CLAIMED BY SIGN	
COUNTY OF Kern	[ ] Individual(s) Signing For Oneself/Themselves	
on <u>3-7-05</u> <u>before</u> me, the undersigned, a Notary Public for said State, personally appeared Jonathan Parkley, <i>GPMONAL</i>	[] Corporate Officer(s) of the Above Named Corporation(s	
Manager	[] Guardian of the Above Named Individual(s)	
personally known to me -OR- [] proved to me on the basis of satisfactory evidence to be the person(s) whose name(s) is/are subscribed to the within instrument and acknowledged to me that he/she/they executed the same in	[] Partner(s) of the Above Named Partnership(s)	
his/her/their authorized capacity(ies), and that by his/her/their signature(s) on the instrument the person(s), or the entity upon behalf of which the person(s) acted, executed the instrument	[ ] Attorney(s)-in-Fact of the Above Named Principal(	
CANDACE L. STONE	[] Trustee(s) of the Above Named Trust(s)	
WITNESS my hand and official seal.	Somer General	
Candace S. Store	Manaser	

· L.

 $\tau i$ 

# EXHIBIT A

#### DESCRIPTION

Page 1 Order No. 696028

ALL THAT CERTAIN REAL PROPERTY SITUATE IN THE UNINCORPORATED AREA OF THE COUNTY OF KERN, STATE OF CALIFORNIA, DESCRIBED IN DEEDS TO THE STATE OF CALIFORNIA, RECORDED AUGUST 31, 1988, BOOK 6158, PAGE 1098 THROUGH 1119; RECORDED MARCH 22, 1990 IN BOOK 6360, PAGES 1923 THROUGH 1925; MARCH 7, 1990 IN BOOK 6354, PAGE 998 THROUGH 1000; AND MARCH 7, 1990 IN BOOK 6354, PAGES 989 THROUGH 991, ALL OF OFFICIAL RECORDS IN THE OFFICE OF THE COUNTY RECORDER OF SAID KERN COUNTY, BEING MORE OR LESS DESCRIBED HEREIN AS FOLLOWS, AS TO PARCELS 1 THROUGH 61 INCLUSIVE:

PARCEL 1: (KRGW-1 UNIT A UNIT A1)

SECTION 12, TOWNSHIP 30 SOUTH, RANGE 24 EAST, MOUNT DIABLO MERIDIAN, IN THE UNINCORPORATED AREA OF THE COUNTY OF KERN, STATE OF CALIFORNIA, ACCORDING TO THE OFFICIAL PLAT THEREOF.

EXCEPT ALL OIL, GAS AND OTHER HYDROCARBONS AND ALL OTHER MINERALS OF WHATEVER KIND OR CHARACTER (ALL HEREIN COLLECTIVELY CALLED "MINERALS") NOW KNOWN TO EXIST OR HEREAFTER DISCOVERED (IT BEING INTENDED THAT THE WORD "MINERALS" AS USED HEREIN SHALL BE DEFINED IN THE BROADEST SENSE OF THE WORD AND SHALL INCLUDE, BUT NOT BE LIMITED TO OIL, GAS, OTHER HYDROCARBONS AND ALL OTHER MINERAL SUBSTANCES AND PRODUCTS, BOTH METALLIC AND NON-METALLIC, SOLID, LIQUID, OR GASEOUS), WHICH ARE UPON, IN, UNDER OR MAY BE PRODUCED FROM SAID REAL PROPERTY ALL SALT WATER (WATER CONTAINING OVER 10,000 P.P.M. T.D.S.) WHICH IS IN, UNDER OR MAY BE PRODUCED FROM SAID REAL PROPERTY; TOGETHER WITH THE SPECIFIC RIGHTS ENUMERATED AND MADE A PART OF THEREIN, ALL AS RESERVED BY TENNECO WEST, INC., A DELAWARE CORPORATION, IN DEED RECORDED AUGUST 31, 1988 IN BOOK 6158 PAGE 1098, OF OFFICIAL RECORDS.

PARCEL 2: (KRWG-1 UNIT A UNIT A2)

SECTION 13, TOWNSHIP 30 SOUTH, RANGE 24 EAST, MOUNT DIABLO MERIDIAN, IN THE UNINCORPORATED AREA OF THE COUNTY OF KERN, STATE OF CALIFORNIA, ACCORDING TO THE OFFICIAL PLAT THEREOF.

EXCEPT THE SOUTHWEST QUARTER OF THE SOUTHWEST QUARTER OF SAID SECTION.

ALSO EXCEPT ALL OIL, GAS AND OTHER HYDROCARBONS AND ALL OTHER MINERALS OF WHATEVER KIND OR CHARACTER (ALL HEREIN COLLECTIVELY CALLED "MINERALS") NOW KNOWN TO EXIST OR HEREAFTER DISCOVERED (IT BEING INTENDED THAT THE WORD "MINERALS" AS USED HEREIN SHALL BE DEFINED IN THE BROADEST SENSE OF THE WORD AND SHALL INCLUDE, BUT NOT BE LIMITED TO OIL, GAS, OTHER HYDROCARBONS AND ALL OTHER MINERAL SUBSTANCES AND PRODUCTS, BOTH METALLIC AND NON-METALLIC, SOLID, LIQUID, OR GASEOUS), WHICH ARE UPON, IN, UNDER OR MAY BE PRODUCED FROM SAID REAL PROPERTY ALL SALT WATER (WATER CONTAINING OVER 10,000 P.P.M. T.D.S.) WHICH IS IN, UNDER OR MAY BE PRODUCED FROM SAID REAL PROPERTY; TOGETHER WITH THE SPECIFIC RIGHTS ENUMERATED AND MADE A PART OF THEREIN, ALL AS RESERVED BY TENNECO WEST, INC., A DELAWARE CORPORATION, IN DEED RECORDED AUGUST 31, 1988 IN BOOK 6158 PAGE 1098, OF OFFICIAL RECORDS.

PARCEL 3: (KRGW-1 UNIT A UNIT A3)

THE NORTHEAST QUARTER; THE NORTHEAST QUARTER OF THE SOUTHEAST QUARTER; AND THE EAST HALF OF THE NORTHWEST QUARTER OF SECTION 24, TOWNSHIP 30 SOUTH, RANGE 24 EAST, MOUNT DIABLO MERIDIAN, IN THE UNINCORPORATED AREA OF THE COUNTY OF KERN, STATE OF CALIFORNIA, ACCORDING TO THE OFFICIAL PLAT THEREOF.

· į ·

# EXHIBIT A

#### DESCRIPTION

Page 2 Order No. 696028

÷į

EXCEPTING THEREFROM THAT PORTION OF SAID SECTION 24 DESCRIBED IN DEED TO THE STATE OF CALIFORNIA, RECORDED JANUARY 23, 1933, IN BOOK 458, PAGE 481, OFFICIAL RECORDS OF SAID COUNTY, DESCRIBED AS FOLLOWS:

BEGINNING AT THE NORTHWEST CORNER OF THE SOUTHEAST QUARTER OF THE NORTHWEST QUARTER OF SAID SECTION 24, AND THENCE SOUTH 51° 52' EAST A DISTANCE OF 2130 FEET; MORE OR LESS, TO A POINT ON THE SOUTH LINE OF THE NORTH HALF OF SAID SECTION 24; THENCE WEST ALONG SAID SOUTH LINE OF A DISTANCE OF 1672.8 FEET TO THE SOUTHWEST CORNER OF SAID SOUTHEAST QUARTER OF THE NORTHWEST QUARTER OF SAID SECTION 24; AND THENCE NORTH ALONG THE WEST LINE OF SAID SOUTHEAST QUARTER OF THE NORTHWEST QUARTER OF SAID SECTION 24 TO THE POINT OF BEGINNING.

ALSO EXCEPT ALL OIL, GAS AND OTHER HYDROCARBONS AND ALL OTHER MINERALS OF WHATEVER KIND OR CHARACTER (ALL HEREIN COLLECTIVELY CALLED "MINERALS") NOW KNOWN TO EXIST OR HEREAFTER DISCOVERED (IT BEING INTENDED THAT THE WORD "MINERALS" AS USED HEREIN SHALL BE DEFINED IN THE BROADEST SENSE OF THE WORD AND SHALL INCLUDE, BUT NOT BE LIMITED TO OIL, GAS, OTHER HYDROCARBONS AND ALL OTHER MINERAL SUBSTANCES AND PRODUCTS, BOTH METALLIC AND NON-METALLIC, SOLID, LIQUID, OR GASEOUS), WHICH ARE UPON, IN, UNDER OR MAY BE PRODUCED FROM SAID REAL PROPERTY ALL SALT WATER (WATER CONTAINING OVER 10,000 P.P.M. T.D.S.) WHICH IS IN, UNDER OR MAY BE PRODUCED FROM SAID REAL PROPERTY; TOGETHER WITH THE SPECIFIC RIGHTS ENUMERATED AND MADE A PART OF THEREIN, ALL AS RESERVED BY TENNECO WEST, INC., A DELAWARE CORPORATION, IN DEED RECORDED AUGUST 31, 1988 IN BOOK 6158 PAGE 1098, OF OFFICIAL RECORDS.

PARCEL 4: (KRGW-A UNIT A UNIT A8)

SECTION 18, TOWNSHIP 30 SOUTH, RANGE 25 EAST, MOUNT DIABLO MERIDIAN, IN THE UNINCORPORATED AREA OF THE COUNTY OF KERN, STATE OF CALIFORNIA, ACCORDING TO THE OFFICIAL PLAT THEREOF, CONTAINING AND AREA OF 650 ACRES, MORE OR LESS.

EXCEPT ALL OIL, GAS AND OTHER HYDROCARBONS AND ALL OTHER MINERALS OF WHATEVER KIND OR CHARACTER (ALL HEREIN COLLECTIVELY CALLED "MINERALS") NOW KNOWN TO EXIST OR HEREAFTER DISCOVERED (IT BEING INTENDED THAT THE WORD "MINERALS" AS USED HEREIN SHALL BE DEFINED IN THE BROADEST SENSE OF THE WORD AND SHALL INCLUDE, BUT NOT BE LIMITED TO OIL, GAS, OTHER HYDROCARBONS AND ALL OTHER MINERAL SUBSTANCES AND PRODUCTS, BOTH METALLIC AND NON-METALLIC, SOLID, LIQUID, OR GASEOUS), WHICH ARE UPON, IN, UNDER OR MAY BE PRODUCED FROM SAID REAL PROPERTY ALL SALT WATER (WATER CONTAINING OVER 10,000 P.P.M. T.D.S.) WHICH IS IN, UNDER OR MAY BE PRODUCED FROM SAID REAL PROPERTY; TOGETHER WITH THE SPECIFIC RIGHTS ENUMERATED AND MADE A PART OF THEREIN, ALL AS RESERVED BY TENNECO WEST, INC., A DELAWARE CORPORATION, IN DEED RECORDED AUGUST 31, 1988 IN BOOK 6158 PAGE 1098, OF OFFICIAL RECORDS.

PARCEL 5: (KRGW 1 UNIT A UNIT A9 AND UNIT B UNIT B5)

SECTION 19, TOWNSHIP 30 SOUTH, RANGE 25 EAST, MOUNT DIABLO MERIDIAN, IN THE UNINCORPORATED AREA OF THE COUNTY OF KERN, STATE OF CALIFORNIA, ACCORDING TO THE OFFICIAL PLAT THEREOF.

Ŧr

# EXHIBIT A

Page 3 Order No. 696028

#### DESCRIPTION

EXCEPT THAT PORTION CONVEYED TO THE KERN COUNTY WATER AGENCY, A POLITICAL SUBDIVISION OF THE STATE OF CALIFORNIA, FOR THE CROSS-VALLEY CANAL BY FINAL ORDER OF CONDEMNATION, SUPERIOR COURT, KERN COUNTY, CASE NUMBER 126302, A CERTIFIED COPY THEREOF WAS RECORDED DECEMBER 1, 1981 IN BOOK 5421 PAGE 1531 OF OFFICIAL RECORDS OF SAID COUNTY.

ALSO EXCEPT FROM THE EAST HALF OF THE SOUTHEAST QUARTER OF THE SOUTHWEST QUARTER OF THE SOUTHWEST QUARTER, THE SOUTHWEST QUARTER OF THE SOUTHEAST QUARTER OF THE SOUTHWEST QUARTER OF THE SOUTHWEST QUARTER, AND THE WEST HALF OF THE SOUTHEAST QUARTER OF THE SOUTHWEST QUARTER OF SAID SECTION, ALL OF THE OIL, GAS AND OTHER MINERALS OF WHATSOEVER KIND OR CHARACTER WHETHER NOW KNOWN TO EXIST OR HEREAFTER DISCOVERED (IT BEING INTENDED THAT THE WORD "MINERALS" AS USED IN THIS MINERAL GRANT DEED SHALL BE DEFINED IN THE BROADEST SENSE OF THE WORD AND SHALL INCLUDE, BUT NOT BE LIMITED TO ALL HYDROCARBONS AND ALL OTHER MINERALS SUBSTANCES AND PRODUCTS, BOTH METALLIC AND NON-METALLIC, SOLID, LIQUID, OR GASEOUS), WHICH ARE UPON, IN, UNDER OR MAY BE PRODUCED FROM THE SURFACE THEREOF DOWN TO A DEPTH OF 12,000 FEET BELOW THE SURFACE OF SAID LAND, INCLUDING ALL RIGHTS OF REVERTER; ALL SALT WATER WHICH IS IN, UNDER OR MAY BE PRODUCED FROM SAID LANDS, THE EXCLUSIVE RIGHT, BY WHATSOEVER METHODS NOW OR HEREAFTER KNOWN, AS GRANTEE DEEMS ADVISABLE, TO PROSPECT FOR, INVESTIGATE, EXPLORE FOR, DRILL FOR, PRODUCE, MINE, EXTRACT, REMOVE AND REDUCE TO GRANTEE'S EXCLUSIVE POSSESSION AND OWNERSHIP, ALL OIL, GAS, SALT WATER AND ALL OTHER MINERALS WHICH ARE UPON, IN, UNDER OR MAY PRODUCED FROM SAID LANDS, AS GRANTED TO TENNECO LT CORPORATION, A DELAWARE CORPORATION, BY DEED RECORDED DECEMBER 10, 1974 IN BOOK 4872 PAGE 170 OF OFFICIAL RECORDS.

ALSO EXCEPT ALL OIL, GAS AND OTHER HYDROCARBONS AND ALL OTHER MINERALS OF WHATEVER KIND OR CHARACTER (ALL HEREIN COLLECTIVELY CALLED "MINERALS") NOW KNOWN TO EXIST OR HEREAFTER DISCOVERED (IT BEING INTENDED THAT THE WORD "MINERALS" AS USED HEREIN SHALL BE DEFINED IN THE BROADEST SENSE OF THE WORD AND SHALL INCLUDE, BUT NOT BE LIMITED TO OIL, GAS, OTHER HYDROCARBONS AND ALL OTHER MINERAL SUBSTANCES AND PRODUCTS, BOTH METALLIC AND NON-METALLIC, SOLID, LIQUID, OR GASEOUS), WHICH ARE UPON, IN, UNDER OR MAY BE PRODUCED FROM SAID REAL PROPERTY ALL SALT WATER (WATER CONTAINING OVER 10,000 P.P.M. T.D.S.) WHICH IS IN, UNDER OR MAY BE PRODUCED FROM SAID REAL PROPERTY; TOGETHER WITH THE SPECIFIC RIGHTS ENUMERATED AND MADE A PART OF THEREIN, ALL AS RESERVED BY TENNECO WEST, INC., A DELAWARE CORPORATION, IN DEED RECORDED AUGUST 31, 1988 IN BOOK 6158 PAGE 1098, OF OFFICIAL RECORDS.

PARCEL 6: (KRGW-1 UNIT A UNIT A4)

THAT PORTION OF THE SOUTH HALF OF SECTION 6, TOWNSHIP 30 SOUTH, RANGE 25 EAST, MOUNT DIABLO MERIDIAN, IN THE UNINCORPORATED AREA OF THE COUNTY OF KERN, STATE OF CALIFORNIA, ACCORDING TO THE OFFICIAL PLAT THEREOF, LYING SOUTHWESTERLY OF THE SOUTHWESTERLY LINE OF THE STATE HIGHWAY AS GRANTED TO THE STATE OF CALIFORNIA, BY DEED RECORDED MARCH 24, 1967 IN BOOK 4037 PAGE 193 OF OFFICIAL RECORDS OF SAID KERN COUNTY, AND CONTAINING AN AREA OF 319 ACRES, MORE OR LESS.

EXCEPT ALL OIL, GAS AND OTHER HYDROCARBONS AND ALL OTHER MINERALS OF WHATEVER KIND OR CHARACTER (ALL HEREIN COLLECTIVELY CALLED "MINERALS") NOW KNOWN TO EXIST OR HEREAFTER DISCOVERED (IT BEING INTENDED THAT THE WORD "MINERALS" AS USED HEREIN SHALL BE DEFINED IN THE BROADEST SENSE OF THE WORD AND SHALL INCLUDE, BUT NOT BE LIMITED TO OIL, GAS, OTHER HYDROCARBONS AND ALL OTHER MINERAL SUBSTANCES AND PRODUCTS, BOTH METALLIC AND NON-METALLIC, SOLID, LIQUID, OR GASEOUS), WHICH , i

....

# EXHIBIT A

Page 4 Order No. 696028

#### DESCRIPTION

ARE UPON, IN, UNDER OR MAY BE PRODUCED FROM SAID REAL PROPERTY ALL SALT WATER (WATER CONTAINING OVER 10,000 P.P.M. T.D.S.) WHICH IS IN, UNDER OR MAY BE PRODUCED FROM SAID REAL PROPERTY; TOGETHER WITH THE SPECIFIC RIGHTS ENUMERATED AND MADE A PART OF THEREIN, ALL AS RESERVED BY TENNECO WEST, INC., A DELAWARE CORPORATION, IN DEED RECORDED AUGUST 31, 1988 IN BOOK 6158 PAGE 1098, OF OFFICIAL RECORDS.

PARCEL 7: (KRGW-1 UNIT A UNIT A4)

THAT PORTION OF THE SOUTHWEST QUARTER OF SECTION 5, TOWNSHIP 30 SOUTH, RANGE 25 EAST, MOUNT DIABLO MERIDIAN, IN THE UNINCORPORATED AREA OF THE COUNTY OF KERN, STATE OF CALIFORNIA, ACCORDING TO THE OFFICIAL PLAT THEREOF, LYING SOUTHWESTERLY OF THE SOUTHWESTERLY LINE OF THE STATE HIGHWAY AS GRANTED TO THE STATE OF CALIFORNIA, BY DEED RECORDED MARCH 24, 1967 IN BOOK 4037 PAGE 193, OF OFFICIAL RECORDS OF SAID KERN COUNTY.

EXCEPT ALL OIL, GAS AND OTHER HYDROCARBONS AND ALL OTHER MINERALS OF WHATEVER KIND OR CHARACTER (ALL HEREIN COLLECTIVELY CALLED "MINERALS") NOW KNOWN TO EXIST OR HEREAFTER DISCOVERED (IT BEING INTENDED THAT THE WORD "MINERALS" AS USED HEREIN SHALL BE DEFINED IN THE BROADEST SENSE OF THE WORD AND SHALL INCLUDE, BUT NOT BE LIMITED TO OIL, GAS, OTHER HYDROCARBONS AND ALL OTHER MINERAL SUBSTANCES AND PRODUCTS, BOTH METALLIC AND NON-METALLIC, SOLID, LIQUID, OR GASEOUS), WHICH ARE UPON, IN, UNDER OR MAY BE PRODUCED FROM SAID REAL PROPERTY ALL SALT WATER (WATER CONTAINING OVER 10,000 P.P.M. T.D.S.) WHICH IS IN, UNDER OR MAY BE PRODUCED FROM SAID REAL PROPERTY; TOGETHER WITH THE SPECIFIC RIGHTS ENUMERATED AND MADE A PART OF THEREIN, ALL AS RESERVED BY TENNECO WEST, INC., A DELAWARE CORPORATION, IN DEED RECORDED AUGUST 31, 1988 IN BOOK 6158 PAGE 1098, OF OFFICIAL RECORDS.

PARCEL 8: (KRGW-1 UNIT A UNIT A5)

SECTION 7, TOWNSHIP 30 SOUTH, RANGE 25 EAST, MOUNT DIABLO MERIDIAN, IN THE UNINCORPORATED AREA OF THE COUNTY OF KERN, STATE OF CALIFORNIA, ACCORDING TO THE OFFICIAL PLAT THEREOF.

EXCEPT ALL OIL, GAS AND OTHER HYDROCARBONS AND ALL OTHER MINERALS OF WHATEVER KIND OR CHARACTER (ALL HEREIN COLLECTIVELY CALLED "MINERALS") NOW KNOWN TO EXIST OR HEREAFTER DISCOVERED (IT BEING INTENDED THAT THE WORD "MINERALS" AS USED HEREIN SHALL BE DEFINED IN THE BROADEST SENSE OF THE WORD AND SHALL INCLUDE, BUT NOT BE LIMITED TO OIL, GAS, OTHER HYDROCARBONS AND ALL OTHER MINERAL SUBSTANCES AND PRODUCTS, BOTH METALLIC AND NON-METALLIC, SOLID, LIQUID, OR GASEOUS), WHICH ARE UPON, IN, UNDER OR MAY BE PRODUCED FROM SAID REAL PROPERTY ALL SALT WATER (WATER CONTAINING OVER 10,000 P.P.M. T.D.S.) WHICH IS IN, UNDER OR MAY BE PRODUCED FROM SAID REAL PROPERTY; TOGETHER WITH THE SPECIFIC RIGHTS ENUMERATED AND MADE A PART OF THEREIN, ALL AS RESERVED BY TENNECO WEST, INC., A DELAWARE CORPORATION, IN DEED RECORDED AUGUST 31, 1988 IN BOOK 6158 PAGE 1098, OF OFFICIAL RECORDS.

PARCEL 9: (KRGW-A UNIT A UNIT A6)

THAT PORTION OF SECTION 8, TOWNSHIP 30 SOUTH, RANGE 25 EAST, MOUNT DIABLO MERIDIAN, IN THE UNINCORPORATED AREA OF THE COUNTY OF KERN, STATE OF CALIFORNIA, ACCORDING TO THE OFFICIAL PLAT THEREOF, LYING SOUTHWESTERLY OF THE SOUTHWESTERLY LINE OF THE STATE HIGHWAY AS GRANTED TO THE STATE OF CALIFORNIA BY DEED RECORDED MARCH 24, 1967 IN BOOK 4037 PAGE 193, OF OFFICIAL RECORDS OF SAID KERN COUNTY. ·, · ·

î

• , '

# EXHIBIT A

Page 5 Order No. 696028

#### DESCRIPTION

EXCEPT THOSE PORTIONS CONVEYED TO THE KERN COUNTY WATER AGENCY, A POLITICAL SUBDIVISION OF THE STATE OF CALIFORNIA, FOR THE CROSS-VALLEY CANAL AND CROSS-VALLEY CANAL PUMPING PLAT NUMBER 1, BY FINAL ORDER OF CONDEMNATION, SUPERIOR COURT, KERN COUNTY, CASE NUMBER 126302, A CERTIFIED COPY THEREOF WAS RECORDED DECEMBER 1, 1981 IN BOOK 5421 PAGE 1531, OF OFFICIAL RECORDS.

ALSO EXCEPT ALL OIL, GAS AND OTHER HYDROCARBONS AND ALL OTHER MINERALS OF WHATEVER KIND OR CHARACTER (ALL HEREIN COLLECTIVELY CALLED "MINERALS") NOW KNOWN TO EXIST OR HEREAFTER DISCOVERED (IT BEING INTENDED THAT THE WORD "MINERALS" AS USED HEREIN SHALL BE DEFINED IN THE BROADEST SENSE OF THE WORD AND SHALL INCLUDE, BUT NOT BE LIMITED TO OIL, GAS, OTHER HYDROCARBONS AND ALL OTHER MINERAL SUBSTANCES AND PRODUCTS, BOTH METALLIC AND NON-METALLIC, SOLID, LIQUID, OR GASEOUS), WHICH ARE UPON, IN, UNDER OR MAY BE PRODUCED FROM SAID REAL PROPERTY ALL SALT WATER (WATER CONTAINING OVER 10,000 P.P.M. T.D.S.) WHICH IS IN, UNDER OR MAY BE PRODUCED FROM SAID REAL PROPERTY; TOGETHER WITH THE SPECIFIC RIGHTS ENUMERATED AND MADE A PART OF THEREIN, ALL AS RESERVED BY TENNECO WEST, INC., A DELAWARE CORPORATION, IN DEED RECORDED AUGUST 31, 1988 IN BOOK 6158 PAGE 1098, OF OFFICIAL RECORDS.

PARCEL 10: (KRGW-1 UNIT B UNIT B1)

THAT PORTION OF SECTION 9, TOWNSHIP 30 SOUTH, RANGE 25 EAST, MOUNT DIABLO MERIDIAN, IN THE UNINCORPORATED AREA OF THE COUNTY OF KERN, STATE OF CALIFORNIA, ACCORDING TO THE OFFICIAL PLAT THEREOF, LYING SOUTHWESTERLY OF THE SOUTHWESTERLY LINE OF THE STATE HIGHWAY AS GRANTED TO THE STATE OF CALIFORNIA BY DEED RECORDED MARCH 24, 1967 IN BOOK 4037 PAGE 193, OF OFFICIAL RECORDS OF SAID COUNTY.

EXCEPT THOSE PORTIONS CONVEYED TO THE KERN COUNTY WATER AGENCY, A POLITICAL SUBDIVISION OF THE STATE OF CALIFORNIA, FOR THE CROSS-VALLEY CANAL AND CROSS-VALLEY CANAL PUMPING PLAT NUMBER 1, BY FINAL ORDER OF CONDEMNATION, SUPERIOR COURT, KERN COUNTY, CASE NUMBER 126302, A CERTIFIED COPY THEREOF WAS RECORDED DECEMBER 1, 1981 IN BOOK 5421 PAGE 1531, OF OFFICIAL RECORDS.

ALSO EXCEPT ALL OIL, GAS AND OTHER HYDROCARBONS AND ALL OTHER MINERALS OF WHATEVER KIND OR CHARACTER (ALL HEREIN COLLECTIVELY CALLED "MINERALS") NOW KNOWN TO EXIST OR HEREAFTER DISCOVERED (IT BEING INTENDED THAT THE WORD "MINERALS" AS USED HEREIN SHALL BE DEFINED IN THE BROADEST SENSE OF THE WORD AND SHALL INCLUDE, BUT NOT BE LIMITED TO OIL, GAS, OTHER HYDROCARBONS AND ALL OTHER MINERAL SUBSTANCES AND PRODUCTS, BOTH METALLIC AND NON-METALLIC, SOLID, LIQUID, OR GASEOUS), WHICH ARE UPON, IN, UNDER OR MAY BE PRODUCED FROM SAID REAL PROPERTY ALL SALT WATER (WATER CONTAINING OVER 10,000 P.P.M. T.D.S.) WHICH IS IN, UNDER OR MAY BE PRODUCED FROM SAID REAL PROPERTY; TOGETHER WITH THE SPECIFIC RIGHTS ENUMERATED AND MADE A PART OF THEREIN, ALL AS RESERVED BY TENNECO WEST, INC., A DELAWARE CORPORATION, IN DEED RECORDED AUGUST 31, 1988 IN BOOK 6158 PAGE 1098, OF OFFICIAL RECORDS.

PARCEL 11: (KRGW-A UNIT A UNIT A7 AND UNIT B UNIT B4)

SECTION 17, TOWNSHIP 30 SOUTH, RANGE 25 EAST, MOUNT DIABLO MERIDIAN, IN THE UNINCORPORATED AREA OF THE COUNTY OF KERN, STATE OF CALIFORNIA, ACCORDING TO THE OFFICIAL PLAT THEREOF.

EXCEPT THAT PORTION CONVEYED TO THE KERN COUNTY WATER AGENCY, A POLITICAL SUBDIVISION OF THE STATE OF CALIFORNIA, FOR THE CROSS-VALLEY CANAL BY FINAL

· · · .

· . .

# EXHIBIT A

Page 6 Order No. 696028

#### DESCRIPTION

ORDER OF CONDEMNATION, SUPERIOR COURT, KERN COUNTY, CASE NUMBER 126302, A CERTIFIED COPY THEREOF WAS RECORDED DECEMBER 1, 1981 IN BOOK 5421 PAGE 1531, OF OFFICIAL RECORDS.

ALSO EXCEPT ALL OIL, GAS AND OTHER HYDROCARBONS AND ALL OTHER MINERALS OF WHATEVER KIND OR CHARACTER (ALL HEREIN COLLECTIVELY CALLED "MINERALS") NOW KNOWN TO EXIST OR HEREAFTER DISCOVERED (IT BEING INTENDED THAT THE WORD "MINERALS" AS USED HEREIN SHALL BE DEFINED IN THE BROADEST SENSE OF THE WORD AND SHALL INCLUDE, BUT NOT BE LIMITED TO OIL, GAS, OTHER HYDROCARBONS AND ALL OTHER MINERAL SUBSTANCES AND PRODUCTS, BOTH METALLIC AND NON-METALLIC, SOLID, LIQUID, OR GASEOUS), WHICH ARE UPON, IN, UNDER OR MAY BE PRODUCED FROM SAID REAL PROPERTY ALL SALT WATER (WATER CONTAINING OVER 10,000 P.P.M. T.D.S.) WHICH IS IN, UNDER OR MAY BE PRODUCED FROM SAID REAL PROPERTY; TOGETHER WITH THE SPECIFIC RIGHTS ENUMERATED AND MADE A PART OF THEREIN, ALL AS RESERVED BY TENNECO WEST, INC., A DELAWARE CORPORATION, IN DEED RECORDED AUGUST 31, 1988 IN BOOK 6158 PAGE 1098, OF OFFICIAL RECORDS.

PARCEL 12: (KRGW-1 UNIT B UNIT B3)

THAT PORTION OF SECTION 16, TOWNSHIP 30 SOUTH, RANGE 25 EAST, MOUNT DIABLO MERIDIAN, IN THE UNINCORPORATED AREA OF THE COUNTY OF KERN, STATE OF CALIFORNIA, ACCORDING TO THE OFFICIAL PLAT THEREOF, LYING SOUTHWESTERLY OF THE SOUTHWESTERLY LINE OF THE STATE HIGHWAY AS GRANTED TO THE STATE OF CALIFORNIA BY DEED RECORDED MARCH 24, 1967 IN BOOK 4037 PAGE 193, OF OFFICIAL RECORDS.

EXCEPT THAT PORTION CONVEYED TO THE KERN COUNTY WATER AGENCY, A POLITICAL SUBDIVISION OF THE STATE OF CALIFORNIA, FOR THE CROSS-VALLEY CANAL BY FINAL ORDER OF CONDEMNATION, SUPERIOR COURT, KERN COUNTY, CASE NUMBER 126302, A CERTIFIED COPY THEREOF WAS RECORDED DECEMBER 1, 1981 IN BOOK 5421 PAGE 1531, OF OFFICIAL RECORDS.

ALSO EXCEPT ALL OIL, GAS AND OTHER HYDROCARBONS AND ALL OTHER MINERALS OF WHATEVER KIND OR CHARACTER (ALL HEREIN COLLECTIVELY CALLED "MINERALS") NOW KNOWN TO EXIST OR HEREAFTER DISCOVERED (IT BEING INTENDED THAT THE WORD "MINERALS" AS USED HEREIN SHALL BE DEFINED IN THE BROADEST SENSE OF THE WORD AND SHALL INCLUDE, BUT NOT BE LIMITED TO OIL, GAS, OTHER HYDROCARBONS AND ALL OTHER MINERAL SUBSTANCES AND PRODUCTS, BOTH METALLIC AND NON-METALLIC, SOLID, LIQUID, OR GASEOUS), WHICH ARE UPON, IN, UNDER OR MAY BE PRODUCED FROM SAID REAL PROPERTY ALL SALT WATER (WATER CONTAINING OVER 10,000 P.P.M. T.D.S.) WHICH IS IN, UNDER OR MAY BE PRODUCED FROM SAID REAL PROPERTY; TOGETHER WITH THE SPECIFIC RIGHTS ENUMERATED AND MADE A PART OF THEREIN, ALL AS RESERVED BY TENNECO WEST, INC., A DELAWARE CORPORATION, IN DEED RECORDED AUGUST 31, 1988 IN BOOK 6158 PAGE 1098, OF OFFICIAL RECORDS.

PARCEL 13: (KRGW-1 UNIT B UNIT B2)

THAT PORTION OF SECTION 15, TOWNSHIP 30 SOUTH, RANGE 25 EAST, MOUNT DIABLO MERIDIAN, IN THE UNINCORPORATED AREA OF THE COUNTY OF KERN, STATE OF CALIFORNIA, ACCORDING TO THE OFFICIAL PLAT THEREOF, LYING SOUTHWESTERLY OF THE SOUTHWESTERLY LINE OF THE STATE HIGHWAY AS GRANTED TO THE STATE OF CALIFORNIA BY DEED RECORDED MARCH 24, 1967 IN BOOK 4037 PAGE 193, OF OFFICIAL RECORDS, CONTAINING AN AREA OF 154 ACRES, MORE OR LESS.

EXCEPT ALL OIL, GAS AND OTHER HYDROCARBONS AND ALL OTHER MINERALS OF WHATEVER KIND OR CHARACTER (ALL HEREIN COLLECTIVELY CALLED "MINERALS") NOW KNOWN TO EXIST · • •

. ť

### EXHIBIT A

Page 7 Order No. 696028 DESCRIPTION

OR HEREAFTER DISCOVERED (IT BEING INTENDED THAT THE WORD "MINERALS" AS USED HEREIN SHALL BE DEFINED IN THE BROADEST SENSE OF THE WORD AND SHALL INCLUDE, BUT NOT BE LIMITED TO OIL, GAS, OTHER HYDROCARBONS AND ALL OTHER MINERAL SUBSTANCES AND PRODUCTS, BOTH METALLIC AND NON-METALLIC, SOLID, LIQUID, OR GASEOUS), WHICH ARE UPON, IN, UNDER OR MAY BE PRODUCED FROM SAID REAL PROPERTY ALL SALT WATER (WATER CONTAINING OVER 10,000 P.P.M. T.D.S.) WHICH IS IN, UNDER OR MAY BE PRODUCED FROM SAID REAL PROPERTY; TOGETHER WITH THE SPECIFIC RIGHTS ENUMERATED AND MADE A PART OF THEREIN, ALL AS RESERVED BY TENNECO WEST, INC., A DELAWARE CORPORATION, IN DEED RECORDED AUGUST 31, 1988 IN BOOK 6158 PAGE 1098, OF OFFICIAL RECORDS.

PARCEL 14: (KRGW-1 UNIT B UNIT B6)

SECTION 20, TOWNSHIP 30 SOUTH, RANGE 25 EAST, MOUNT DIABLO MERIDIAN, IN THE UNINCORPORATED AREA OF THE COUNTY OF KERN, STATE OF CALIFORNIA, ACCORDING TO THE OFFICIAL PLAT THEREOF.

EXCEPT THAT PORTION CONVEYED TO THE KERN COUNTY WATER AGENCY, A POLITICAL SUBDIVISION OF THE STATE OF CALIFORNIA, FOR THE CROSS-VALLEY CANAL BY FINAL ORDER OF CONDEMNATION, SUPERIOR COURT, KERN COUNTY, CASE NUMBER 126302, A CERTIFIED COPY THEREOF WAS RECORDED DECEMBER 1, 1981 IN BOOK 5421 PAGE 1531, OF OFFICIAL RECORDS.

ALSO EXCEPT FROM THE SOUTHWEST QUARTER OF THE SOUTHEAST QUARTER OF THE SOUTHWEST QUARTER AND THE SOUTH HALF OF THE SOUTHWEST QUARTER OF THE SOUTHWEST QUARTER OF SAID SECTION, ALL OF THE OIL, GAS AND OTHER MINERALS OF WHATSOEVER KIND OR CHARACTER WHETHER NOW KNOWN TO EXIST OR HEREAFTER DISCOVERED (IT BEING INTENDED THAT THE WORD "MINERALS" AS USED IN THIS MINERAL GRANT DEED SHALL BE DEFINED IN THE BROADEST SENSE OF THE WORD AND SHALL INCLUDE, BUT NOT BE LIMITED TO ALL HYDROCARBONS AND ALL OTHER MINERALS SUBSTANCES AND PRODUCTS, BOTH METALLIC AND NON-METALLIC, SOLID, LIQUID, OR GASEOUS), WHICH ARE UPON, IN, UNDER OR MAY BE PRODUCED FROM THE SURFACE THEREOF DOWN TO A DEPTH OF 12,000 FEET BELOW THE SURFACE OF SAID LAND, INCLUDING ALL RIGHTS OF REVERTER; ALL SALT WATER WHICH IS IN, UNDER OR MAY BE PRODUCED FROM SAID LANDS, THE EXCLUSIVE RIGHT, BY WHATSOEVER METHODS NOW OR HEREAFTER KNOWN, AS GRANTEE DEEMS ADVISABLE, TO PROSPECT FOR, INVESTIGATE, EXPLORE FOR, DRILL FOR, PRODUCE, MINE, EXTRACT, REMOVE AND REDUCE TO GRANTEE'S EXCLUSIVE POSSESSION AND OWNERSHIP, ALL OIL, GAS, SALT WATER AND ALL OTHER MINERALS WHICH ARE UPON, IN, UNDER OR MAY PRODUCED FROM SAID LANDS, AS GRANTED TO TENNECO LT CORPORATION, A DELAWARE CORPORATION, BY DEED RECORDED DECEMBER 10, 1974 IN BOOK 4872 PAGE 170 OF OFFICIAL RECORDS.

ALSO EXCEPT ALL OIL, GAS AND OTHER HYDROCARBONS AND ALL OTHER MINERALS OF WHATEVER KIND OR CHARACTER (ALL HEREIN COLLECTIVELY CALLED "MINERALS") NOW KNOWN TO EXIST OR HEREAFTER DISCOVERED (IT BEING INTENDED THAT THE WORD "MINERALS" AS USED HEREIN SHALL BE DEFINED IN THE BROADEST SENSE OF THE WORD AND SHALL INCLUDE, BUT NOT BE LIMITED TO OIL, GAS, OTHER HYDROCARBONS AND ALL OTHER MINERAL SUBSTANCES AND PRODUCTS, BOTH METALLIC AND NON-METALLIC, SOLID, LIQUID, OR GASEOUS), WHICH ARE UPON, IN, UNDER OR MAY BE PRODUCED FROM SAID REAL PROPERTY ALL SALT WATER (WATER CONTAINING OVER 10,000 P.P.M. T.D.S.) WHICH IS IN, UNDER OR MAY BE PRODUCED FROM SAID REAL PROPERTY; TOGETHER WITH THE SPECIFIC RIGHTS ENUMERATED AND MADE A PART OF THEREIN, ALL AS RESERVED BY TENNECO WEST, INC., A DELAWARE CORPORATION, IN DEED RECORDED AUGUST 31, 1988 IN BOOK 6158 PAGE 1098, OF OFFICIAL RECORDS.

PARCEL 15: (KRGW-1 UNIT B UNIT B7)

• .

ځ .

# EXHIBIT A

Page 8 Order No. 696028

#### DESCRIPTION

THE NORTH HALF OF SECTION 21, TOWNSHIP 30 SOUTH, RANGE 25 EAST, MOUNT DIABLO MERIDIAN, IN THE UNINCORPORATED AREA OF THE COUNTY OF KERN, STATE OF CALIFORNIA, ACCORDING TO THE OFFICIAL PLAT THEREOF, CONTAINING AN AREA OF 320 ACRES, MORE OR LESS.

EXCEPT ALL OIL, GAS AND OTHER HYDROCARBONS AND ALL OTHER MINERALS OF WHATEVER KIND OR CHARACTER (ALL HEREIN COLLECTIVELY CALLED "MINERALS") NOW KNOWN TO EXIST OR HEREAFTER DISCOVERED (IT BEING INTENDED THAT THE WORD "MINERALS" AS USED HEREIN SHALL BE DEFINED IN THE BROADEST SENSE OF THE WORD AND SHALL INCLUDE, BUT NOT BE LIMITED TO OIL, GAS, OTHER HYDROCARBONS AND ALL OTHER MINERAL SUBSTANCES AND PRODUCTS, BOTH METALLIC AND NON-METALLIC, SOLID, LIQUID, OR GASEOUS), WHICH ARE UPON, IN, UNDER OR MAY BE PRODUCED FROM SAID REAL PROPERTY ALL SALT WATER (WATER CONTAINING OVER 10,000 P.P.M. T.D.S.) WHICH IS IN, UNDER OR MAY BE PRODUCED FROM SAID REAL PROPERTY; TOGETHER WITH THE SPECIFIC RIGHTS ENUMERATED AND MADE A PART OF THEREIN, ALL AS RESERVED BY TENNECO WEST, INC., A DELAWARE CORPORATION, IN DEED RECORDED AUGUST 31, 1988 IN BOOK 6158 PAGE 1098, OF OFFICIAL RECORDS.

PARCEL 16: (KRGW-1 UNIT B UNIT B8)

THAT PORTION OF THE NORTHEAST QUARTER OF SECTION 22, TOWNSHIP 30 SOUTH, RANGE 25 EAST, MOUNT DIABLO MERIDIAN, IN THE UNINCORPORATED AREA OF THE COUNTY OF KERN, STATE OF CALIFORNIA, ACCORDING TO THE OFFICIAL PLAT THEREOF, LYING SOUTHWESTERLY OF THE SOUTHWESTERLY LINE OF THE STATE HIGHWAY AS GRANTED TO STATE OF CALIFORNIA BY DEED RECORDED MARCH 24, 1967 IN BOOK 4037 PAGE 193, OF OFFICIAL RECORDS.

EXCEPT ALL OIL, GAS AND OTHER HYDROCARBONS AND ALL OTHER MINERALS OF WHATEVER KIND OR CHARACTER (ALL HEREIN COLLECTIVELY CALLED "MINERALS") NOW KNOWN TO EXIST OR HEREAFTER DISCOVERED (IT BEING INTENDED THAT THE WORD "MINERALS" AS USED HEREIN SHALL BE DEFINED IN THE BROADEST SENSE OF THE WORD AND SHALL INCLUDE, BUT NOT BE LIMITED TO OIL, GAS, OTHER HYDROCARBONS AND ALL OTHER MINERAL SUBSTANCES AND PRODUCTS, BOTH METALLIC AND NON-METALLIC, SOLID, LIQUID, OR GASEOUS), WHICH ARE UPON, IN, UNDER OR MAY BE PRODUCED FROM SAID REAL PROPERTY ALL SALT WATER (WATER CONTAINING OVER 10,000 P.P.M. T.D.S.) WHICH IS IN, UNDER OR MAY BE PRODUCED FROM SAID REAL PROPERTY; TOGETHER WITH THE SPECIFIC RIGHTS ENUMERATED AND MADE A PART OF THEREIN, ALL AS RESERVED BY TENNECO WEST, INC., A DELAWARE CORPORATION, IN DEED RECORDED AUGUST 31, 1988 IN BOOK 6158 PAGE 1098, OF OFFICIAL RECORDS.

PARCEL 17: (KRGW-1 UNIT B UNIT B9 AND UNIT C UNIT C6)

THAT PORTION OF THE WEST HALF, AND THAT PORTION OF THE SOUTHEAST QUARTER OF SECTION 23, TOWNSHIP 30 SOUTH, RANGE 25 EAST, MOUNT DIABLO MERIDIAN, IN THE UNINCORPORATED AREA OF THE COUNTY OF KERN, STATE OF CALIFORNIA, ACCORDING TO THE OFFICIAL PLAT THEREOF, LYING SOUTHWESTERLY OF THE SOUTHWESTERLY LINE OF THE STATE HIGHWAY AS GRANTED TO STATE OF CALIFORNIA BY DEED RECORDED MARCH 24, 1967 IN BOOK 4037 PAGE 193, OF OFFICIAL RECORDS.

EXCEPT THAT PORTION CONVEYED TO WEST KERN WATER DISTRICT, BY DEED RECORDED AUGUST 22, 1988, BOOK 6155, PAGE 1405, OFFICIAL RECORDS.

ALSO EXCEPT ALL OIL, GAS AND OTHER HYDROCARBONS AND ALL OTHER MINERALS OF WHATEVER KIND OR CHARACTER (ALL HEREIN COLLECTIVELY CALLED "MINERALS") NOW KNOWN TO EXIST OR HEREAFTER DISCOVERED (IT BEING INTENDED THAT THE WORD "MINERALS" AS • i, .

# EXHIBIT A

Page 9 Order No. 696028

٠ť

DESCRIPTION

USED HEREIN SHALL BE DEFINED IN THE BROADEST SENSE OF THE WORD AND SHALL INCLUDE, BUT NOT BE LIMITED TO OIL, GAS, OTHER HYDROCARBONS AND ALL OTHER MINERAL SUBSTANCES AND PRODUCTS, BOTH METALLIC AND NON-METALLIC, SOLID, LIQUID, OR GASEOUS), WHICH ARE UPON, IN, UNDER OR MAY BE PRODUCED FROM SAID REAL PROPERTY ALL SALT WATER (WATER CONTAINING OVER 10,000 P.P.M. T.D.S.) WHICH IS IN, UNDER OR MAY BE PRODUCED FROM SAID REAL PROPERTY; TOGETHER WITH THE SPECIFIC RIGHTS ENUMERATED AND MADE A PART OF THEREIN, ALL AS RESERVED BY TENNECO WEST, INC., A DELAWARE CORPORATION, IN DEED RECORDED AUGUST 31, 1988 IN BOOK 6158 PAGE 1098, OF OFFICIAL RECORDS.

PARCEL 18: (KRGW-1 UNIT C UNIT C3)

THE NORTHEAST QUARTER OF SECTION 28, TOWNSHIP 30 SOUTH, RANGE 25 EAST, MOUNT DIABLO MERIDIAN, IN THE UNINCORPORATED AREA OF THE COUNTY OF KERN, STATE OF CALIFORNIA, ACCORDING TO THE OFFICIAL PLAT THEREOF, CONTAINING AN AREA OF 160 ACRES, MORE OR LESS.

EXCEPT FROM THE SOUTHWEST QUARTER OF THE NORTHEAST QUARTER OF THE NORTHEAST QUARTER; THE SOUTH HALF OF THE NORTHWEST QUARTER OF THE NORTHEAST QUARTER: ALL OF THE OIL, GAS AND OTHER MINERALS OF WHATSOEVER KIND OR CHARACTER WHETHER NOW KNOWN TO EXIST OR HEREAFTER DISCOVERED (IT BEING INTENDED THAT THE WORD "MINERALS" AS USED IN THIS MINERAL GRANT DEED SHALL BE DEFINED IN THE BROADEST SENSE OF THE WORD AND SHALL INCLUDE, BUT NOT BE LIMITED TO ALL HYDROCARBONS AND ALL OTHER MINERALS SUBSTANCES AND PRODUCTS, BOTH METALLIC AND NON-METALLIC, SOLID, LIQUID, OR GASEOUS), WHICH ARE UPON, IN, UNDER OR MAY BE PRODUCED FROM THE SURFACE THEREOF DOWN TO A DEPTH OF 12,000 FEET BELOW THE SURFACE OF SAID LAND, INCLUDING ALL RIGHTS OF REVERTER; ALL SALT WATER WHICH IS IN, UNDER OR MAY BE PRODUCED FROM SAID LANDS, THE EXCLUSIVE RIGHT, BY WHATSOEVER METHODS NOW OR HEREAFTER KNOWN, AS GRANTEE DEEMS ADVISABLE, TO PROSPECT FOR, INVESTIGATE, EXPLORE FOR, DRILL FOR, PRODUCE, MINE, EXTRACT, REMOVE AND REDUCE TO GRANTEE'S EXCLUSIVE POSSESSION AND OWNERSHIP, ALL OIL, GAS, SALT WATER AND ALL OTHER MINERALS WHICH ARE UPON, IN, UNDER OR MAY PRODUCED FROM SAID LANDS, AS GRANTED TO TENNECO LT CORPORATION, A DELAWARE CORPORATION, BY DEED RECORDED DECEMBER 10. 1974 IN BOOK 4872 PAGE 170 OF OFFICIAL RECORDS.

ALSO EXCEPT ALL OIL, GAS AND OTHER HYDROCARBONS AND ALL OTHER MINERALS OF WHATEVER KIND OR CHARACTER (ALL HEREIN COLLECTIVELY CALLED "MINERALS") NOW KNOWN TO EXIST OR HEREAFTER DISCOVERED (IT BEING INTENDED THAT THE WORD "MINERALS" AS USED HEREIN SHALL BE DEFINED IN THE BROADEST SENSE OF THE WORD AND SHALL INCLUDE, BUT NOT BE LIMITED TO OIL, GAS, OTHER HYDROCARBONS AND ALL OTHER MINERAL SUBSTANCES AND PRODUCTS, BOTH METALLIC AND NON-METALLIC, SOLID, LIQUID, OR GASEOUS), WHICH ARE UPON, IN, UNDER OR MAY BE PRODUCED FROM SAID REAL PROPERTY ALL SALT WATER (WATER CONTAINING OVER 10,000 P.P.M. T.D.S.) WHICH IS IN, UNDER OR MAY BE PRODUCED FROM SAID REAL PROPERTY; TOGETHER WITH THE SPECIFIC RIGHTS ENUMERATED AND MADE A PART OF THEREIN, ALL AS RESERVED BY TENNECO WEST, INC., A DELAWARE CORPORATION, IN DEED RECORDED AUGUST 31, 1988 IN BOOK 6158 PAGE 1098, OF OFFICIAL RECORDS.

PARCEL 19: (KRGW-1 UNIT C UNIT C2)

SECTION 27, TOWNSHIP 30 SOUTH, RANGE 25 EAST, MOUNT DIABLO MERIDIAN, IN THE UNINCORPORATED AREA OF THE COUNTY OF KERN, STATE OF CALIFORNIA, ACCORDING TO THE OFFICIAL PLAT THEREOF, CONTAINING AN AREA OF 638 ACRES, MORE OR LESS.

EXCEPT FROM THE SOUTHWEST QUARTER OF THE SOUTHWEST QUARTER OF THE NORTHEAST

• (

### EXHIBIT A

Page 10 Order No. 696028 DESCRIPTION

QUARTER; THE NORTHWEST QUARTER OF THE SOUTHEAST QUARTER OF THE NORTHWEST QUARTER; THE SOUTH HALF OF THE SOUTHEAST QUARTER OF THE NORTHWEST QUARTER; THE SOUTHWEST QUARTER OF THE NORTHWEST QUARTER; THE WEST HALF OF THE NORTHEAST QUARTER OF THE SOUTHEAST QUARTER; THE NORTHWEST QUARTER OF THE SOUTHEAST QUARTER; THE SOUTH HALF OF THE SOUTHEAST QUARTER; AND THE SOUTHWEST QUARTER OF SAID SECTION; ALL OF THE OIL, GAS AND OTHER MINERALS OF WHATSOEVER KIND OR CHARACTER WHETHER NOW KNOWN TO EXIST OR HEREAFTER DISCOVERED (IT BEING INTENDED THAT THE WORD "MINERALS" AS USED IN THIS MINERAL GRANT DEED SHALL BE DEFINED IN THE BROADEST SENSE OF THE WORD AND SHALL INCLUDE, BUT NOT BE LIMITED TO ALL HYDROCARBONS AND ALL OTHER MINERALS SUBSTANCES AND PRODUCTS, BOTH METALLIC AND NON-METALLIC, SOLID, LIQUID, OR GASEOUS), WHICH ARE UPON, IN, UNDER OR MAY BE PRODUCED FROM THE SURFACE THEREOF DOWN TO A DEPTH OF 12,000 FEET BELOW THE SURFACE OF SAID LAND, INCLUDING ALL RIGHTS OF REVERTER; ALL SALT WATER WHICH IS IN, UNDER OR MAY BE PRODUCED FROM SAID LANDS, THE EXCLUSIVE RIGHT, BY WHATSOEVER METHODS NOW OR HEREAFTER KNOWN, AS GRANTEE DEEMS ADVISABLE, TO PROSPECT FOR, INVESTIGATE, EXPLORE FOR, DRILL FOR, PRODUCE, MINE, EXTRACT, REMOVE AND REDUCE TO GRANTEE'S EXCLUSIVE POSSESSION AND OWNERSHIP, ALL OIL, GAS, SALT WATER AND ALL OTHER MINERALS WHICH ARE UPON, IN, UNDER OR MAY PRODUCED FROM SAID LANDS, AS GRANTED TO TENNECO LT CORPORATION, A DELAWARE CORPORATION, BY DEED RECORDED DECEMBER 10, 1974 IN BOOK 4872 PAGE 170 OF OFFICIAL RECORDS.

ALSO EXCEPT ALL OIL, GAS AND OTHER HYDROCARBONS AND ALL OTHER MINERALS OF WHATEVER KIND OR CHARACTER (ALL HEREIN COLLECTIVELY CALLED "MINERALS") NOW KNOWN TO EXIST OR HEREAFTER DISCOVERED (IT BEING INTENDED THAT THE WORD "MINERALS" AS USED HEREIN SHALL BE DEFINED IN THE BROADEST SENSE OF THE WORD AND SHALL INCLUDE, BUT NOT BE LIMITED TO OIL, GAS, OTHER HYDROCARBONS AND ALL OTHER MINERAL SUBSTANCES AND PRODUCTS, BOTH METALLIC AND NON-METALLIC, SOLID, LIQUID, OR GASEOUS), WHICH ARE UPON, IN, UNDER OR MAY BE PRODUCED FROM SAID REAL PROPERTY ALL SALT WATER (WATER CONTAINING OVER 10,000 P.P.M. T.D.S.) WHICH IS IN, UNDER OR MAY BE PRODUCED FROM SAID REAL PROPERTY; TOGETHER WITH THE SPECIFIC RIGHTS ENUMERATED AND MADE A PART OF THEREIN, ALL AS RESERVED BY TENNECO WEST, INC., A DELAWARE CORPORATION, IN DEED RECORDED AUGUST 31, 1988 IN BOOK 6158 PAGE 1098, OF OFFICIAL RECORDS.

PARCEL 20: (KRGW-1 UNIT C UNIT C1)

THE NORTHWEST QUARTER OF SECTION 26, TOWNSHIP 30 SOUTH, RANGE 25 EAST, MOUNT DIABLO MERIDIAN, IN THE COUNTY OF KERN, STATE OF CALIFRNIA, ACCORDING TO THE OFFICIAL PLAT THEREOF.

EXCEPT THE EAST HALF OF THE EAST HALF OF THE NORTHWEST QUARTER.

ALSO EXCEPT ALL OIL, GAS AND OTHER HYDROCARBONS AND ALL OTHER MINERALS OF WHATEVER KIND OR CHARACTER (ALL HEREIN COLLECTIVELY CALLED "MINERALS") NOW KNOWN TO EXIST OR HEREAFTER DISCOVERED (IT BEING INTENDED THAT THE WORD "MINERALS" AS USED HEREIN SHALL BE DEFINED IN THE BROADEST SENSE OF THE WORD AND SHALL INCLUDE, BUT NOT BE LIMITED TO OIL, GAS, OTHER HYDROCARBONS AND ALL OTHER MINERAL SUBSTANCES AND PRODUCTS, BOTH METALLIC AND NON-METALLIC, SOLID, LIQUID, OR GASEOUS), WHICH ARE UPON, IN, UNDER OR MAY BE PRODUCED FROM SAID REAL PROPERTY ALL SALT WATER (WATER CONTAINING OVER 10,000 P.P.M. T.D.S.) WHICH IS IN, UNDER OR MAY BE PRODUCED FROM SAID REAL PROPERTY; TOGETHER WITH THE SPECIFIC RIGHTS ENUMERATED AND MADE A PART OF THEREIN, ALL AS RESERVED BY TENNECO WEST, INC., A DELAWARE CORPORATION, IN DEED RECORDED AUGUST 31, 1988 IN BOOK 6158 PAGE 1098, OF OFFICIAL RECORDS. •4.

. (

EXHIBIT A

#### DESCRIPTION

Page 11 DES Order No. 696028 PARCEL 21: (KRGW-1 UNIT C UNIT C4)

SECTION 34, TOWNSHIP 30 SOUTH, RANGE 25 EAST, MOUNT DIABLO MERIDIAN, IN THE UNINCORPORATED AREA OF THE COUNTY OF KERN, STATE OF CALIFORNIA, ACCORDING TO THE OFFICIAL PLAT THEREOF, CONTAINING AN AREA OF 639 ACRES, MORE OR LESS.

EXCEPT FROM THE NORTH HALF; THE NORTH HALF OF THE SOUTH HALF, THE NORTHEAST QUARTER OF THE SOUTHEAST QUARTER OF THE SOUTHWEST QUARTER; THE NORTH HALF OF THE SOUTHWEST QUARTER OF THE SOUTHEAST QUARTER; THE SOUTHEAST QUARTER OF THE SOUTHWEST QUARTER OF THE SOUTHEAST QUARTER; AND THE SOUTHEAST QUARTER OF THE SOUTHEAST QUARTER OF SAID SECTION, ALL OF THE OIL, GAS AND OTHER MINERALS OF WHATSOEVER KIND OR CHARACTER WHETHER NOW KNOWN TO EXIST OR HEREAFTER DISCOVERED (IT BEING INTENDED THAT THE WORD "MINERALS" AS USED IN THIS MINERAL GRANT DEED SHALL BE DEFINED IN THE BROADEST SENSE OF THE WORD AND SHALL INCLUDE, BUT NOT BE LIMITED TO ALL HYDROCARBONS AND ALL OTHER MINERALS SUBSTANCES AND PRODUCTS, BOTH METALLIC AND NON-METALLIC, SOLID, LIQUID, OR GASEOUS), WHICH ARE UPON, IN, UNDER OR MAY BE PRODUCED FROM THE SURFACE THEREOF DOWN TO A DEPTH OF 12,000 FEET BELOW THE SURFACE OF SAID LAND, INCLUDING ALL RIGHTS OF REVERTER; ALL SALT WATER WHICH IS IN, UNDER OR MAY BE PRODUCED FROM SAID LANDS, THE EXCLUSIVE RIGHT, BY WHATSOEVER METHODS NOW OR HEREAFTER KNOWN, AS GRANTEE DEEMS ADVISABLE, TO PROSPECT FOR, INVESTIGATE, EXPLORE FOR, DRILL FOR, PRODUCE, MINE, EXTRACT, REMOVE AND REDUCE TO GRANTEE'S EXCLUSIVE POSSESSION AND OWNERSHIP, ALL OIL, GAS, SALT WATER AND ALL OTHER MINERALS WHICH ARE UPON, IN, UNDER OR MAY PRODUCED FROM SAID LANDS, AS GRANTED TO TENNECO LT CORPORATION, A DELAWARE CORPORATION, BY DEED RECORDED DECEMBER 10, 1974 IN BOOK 4872 PAGE 170 OF OFFICIAL RECORDS.

ALSO EXCEPT ALL OIL, GAS AND OTHER HYDROCARBONS AND ALL OTHER MINERALS OF WHATEVER KIND OR CHARACTER (ALL HEREIN COLLECTIVELY CALLED "MINERALS") NOW KNOWN TO EXIST OR HEREAFTER DISCOVERED (IT BEING INTENDED THAT THE WORD "MINERALS" AS USED HEREIN SHALL BE DEFINED IN THE BROADEST SENSE OF THE WORD AND SHALL INCLUDE, BUT NOT BE LIMITED TO OIL, GAS, OTHER HYDROCARBONS AND ALL OTHER MINERAL SUBSTANCES AND PRODUCTS, BOTH METALLIC AND NON-METALLIC, SOLID, LIQUID, OR GASEOUS), WHICH ARE UPON, IN, UNDER OR MAY BE PRODUCED FROM SAID REAL PROPERTY ALL SALT WATER (WATER CONTAINING OVER 10,000 P.P.M. T.D.S.) WHICH IS IN, UNDER OR MAY BE PRODUCED FROM SAID REAL PROPERTY; TOGETHER WITH THE SPECIFIC RIGHTS ENUMERATED AND MADE A PART OF THEREIN, ALL AS RESERVED BY TENNECO WEST, INC., A DELAWARE CORPORATION, IN DEED RECORDED AUGUST 31, 1988 IN BOOK 6158 PAGE 1098, OF OFFICIAL RECORDS.

PARCEL 22: (KRGW-1 UNIT C UNIT C5)

SECTION 35, TOWNSHIP 30 SOUTH, RANGE 25 EAST, MOUNT DIABLO MERIDIAN, IN THE UNINCORPORATED AREA OF THE COUNTY OF KERN, STATE OF CALIFORNIA, ACCORDING TO THE OFFICIAL PLAT THEREOF.

EXCEPTING THEREFROM THAT PORTION DESCRIBED IN DIRECTOR'S DEED, KRGW-1-A, RECORDED MARCH 22, 1990, IN BOOK 6360, PAGE 1927 OF OFFICIAL RECORDS BEING MORE OR LESS RECITED HEREIN AS FOLLOWS:

THAT PORTION OF SECTION 35, TOWNSHIP 30 SOUTH, RANGE 25 EAST, MOUNT DIABLO MERIDIAN, COUNTY OF KERN, STATE OF CALIFORNIA, ACCORDING TO THE OFFICIAL PLAT THEREOF, LYING SOUTH OF THE SOUTH RIGHT OF WAY LINE OF STATE HIGHWAY 119, SAID RIGHT OF WAY BEING MORE PARTICULARLY DESCRIBED IN STATE HIGHWAY DEED TO THE STATE OF CALIFORNIA, RECORDED JANUARY 15, 1937, BOOK 683 PAGE 74, OFFICIAL RECORDS OF SAID KERN COUNTY. •1 .

### EXHIBIT A

Page 12 Order No. 696028

#### DESCRIPTION

EXCEPTING THEREFROM THE EAST 758.43 FEET OF SAID SECTION 35, AS DESCRIBED IN EASEMENT DEED TO THE STATE OF CALIFORNIA, RECORDED JANUARY 2, 1964 IN BOOK 3677 PAGE 293, OF OFFICIAL RECORDS OF SAID COUNTY.

EXCEPT FROM THE WEST HALF; THE NORTHWEST QUARTER OF THE NORTHWEST QUARTER OF THE NORTHEAST QUARTER; THE SOUTH HALF OF THE NORTHWEST QUARTER OF THE NORTHEAST QUARTER; THE SOUTHWEST QUARTER OF THE NORTHEAST QUARTER OF THE NORTHEAST QUARTER; THE SOUTHWEST QUARTER OF THE NORTHEAST QUARTER; THE WEST HALF OF THE SOUTHEAST QUARTER OF THE NORTHEAST QUARTER; THE NORTHWEST QUARTER OF THE SOUTHEAST QUARTER; THE WEST HALF OF THE NORTHEAST QUARTER OF THE SOUTHEAST QUARTER; THE NORTH HALF OF THE SOUTHWEST QUARTER OF THE SOUTHEAST QUARTER; THE SOUTHWEST QUARTER OF THE SOUTHWEST QUARTER OF THE SOUTHEAST QUARTER; AND THE NORTHWEST QUARTER OF THE SOUTHEAST QUARTER OF SAID SECTION, ALL OF THE OIL, GAS AND OTHER MINERALS OF WHATSOEVER KIND OR CHARACTER WHETHER NOW KNOWN TO EXIST OR HEREAFTER DISCOVERED (IT BEING INTENDED THAT THE WORD "MINERALS" AS USED IN THIS MINERAL GRANT DEED SHALL BE DEFINED IN THE BROADEST SENSE OF THE WORD AND SHALL INCLUDE, BUT NOT BE LIMITED TO ALL HYDROCARBONS AND ALL OTHER MINERALS SUBSTANCES AND PRODUCTS, BOTH METALLIC AND NON-METALLIC, SOLID, LIQUID, OR GASEOUS), WHICH ARE UPON, IN, UNDER OR MAY BE PRODUCED FROM THE SURFACE THEREOF DOWN TO A DEPTH OF 12,000 FEET BELOW THE SURFACE OF SAID LAND, INCLUDING ALL RIGHTS OF REVERTER; ALL SALT WATER WHICH IS IN, UNDER OR MAY BE PRODUCED FROM SAID LANDS, THE EXCLUSIVE RIGHT, BY WHATSOEVER METHODS NOW OR HEREAFTER KNOWN, AS GRANTEE DEEMS ADVISABLE, TO PROSPECT FOR, INVESTIGATE, EXPLORE FOR, DRILL FOR, PRODUCE, MINE, EXTRACT, REMOVE AND REDUCE TO GRANTEE'S EXCLUSIVE POSSESSION AND OWNERSHIP, ALL OIL, GAS, SALT WATER AND ALL OTHER MINERALS WHICH ARE UPON, IN, UNDER OR MAY PRODUCED FROM SAID LANDS, AS GRANTED TO TENNECO LT CORPORATION, A DELAWARE CORPORATION, BY DEED RECORDED DECEMBER 10, 1974 IN BOOK 4872 PAGE 170 OF OFFICIAL RECORDS.

ALSO EXCEPT ALL OIL, GAS AND OTHER HYDROCARBONS AND ALL OTHER MINERALS OF WHATEVER KIND OR CHARACTER (ALL HEREIN COLLECTIVELY CALLED "MINERALS") NOW KNOWN TO EXIST OR HEREAFTER DISCOVERED (IT BEING INTENDED THAT THE WORD "MINERALS" AS USED HEREIN SHALL BE DEFINED IN THE BROADEST SENSE OF THE WORD AND SHALL INCLUDE, BUT NOT BE LIMITED TO OIL, GAS, OTHER HYDROCARBONS AND ALL OTHER MINERAL SUBSTANCES AND PRODUCTS, BOTH METALLIC AND NON-METALLIC, SOLID, LIQUID, OR GASEOUS), WHICH ARE UPON, IN, UNDER OR MAY BE PRODUCED FROM SAID REAL PROPERTY ALL SALT WATER (WATER CONTAINING OVER 10,000 P.P.M. T.D.S.) WHICH IS IN, UNDER OR MAY BE PRODUCED FROM SAID REAL PROPERTY; TOGETHER WITH THE SPECIFIC RIGHTS ENUMERATED AND MADE A PART OF THEREIN, ALL AS RESERVED BY TENNECO WEST, INC., A DELAWARE CORPORATION, IN DEED RECORDED AUGUST 31, 1988 IN BOOK 6158 PAGE 1098, OF OFFICIAL RECORDS.

PARCEL 23: (KRGW-3 UNIT A UNIT A1 AND UNIT B UNIT B1)

THE SOUTH HALF OF SECTION 3, TOWNSHIP 30 SOUTH, RANGE 25 EAST, MOUNT DIABLO MERIDIAN, IN THE UNINCORPORATED AREA OF THE COUNTY OF KERN, STATE OF CALIFORNIA, ACCORDING TO THE OFFICIAL PLAT THEREOF.

EXCEPT THAT PORTION CONVEYED TO THE KERN COUNTY WATER AGENCY, A POLITICAL SUBDIVISION OF THE STATE OF CALIFORNIA, FOR THE CROSS-VALLEY CANAL BY FINAL ORDER OR CONDEMNATION, SUPERIOR COURT, KERN COUNTY, CASE NUMBER 126302, A CERTIFIED COPY THEREOF WAS RECORDED DECEMBER 1, 1981 IN BOOK 5421 PAGE 1531, OF OFFICIAL RECORDS.

.....

• 1

# EXHIBIT A

Page 13 Order No. 696028

#### DESCRIPTION

ALSO EXCEPT ALL OIL, GAS AND OTHER HYDROCARBONS AND ALL OTHER MINERALS OF WHATEVER KIND OR CHARACTER (ALL HEREIN COLLECTIVELY CALLED "MINERALS") NOW KNOWN TO EXIST OR HEREAFTER DISCOVERED (IT BEING INTENDED THAT THE WORD "MINERALS" AS USED HEREIN SHALL BE DEFINED IN THE BROADEST SENSE OF THE WORD AND SHALL INCLUDE, BUT NOT BE LIMITED TO OIL, GAS, OTHER HYDROCARBONS AND ALL OTHER MINERAL SUBSTANCES AND PRODUCTS, BOTH METALLIC AND NON-METALLIC, SOLID, LIQUID, OR GASEOUS), WHICH ARE UPON, IN, UNDER OR MAY BE PRODUCED FROM SAID REAL PROPERTY ALL SALT WATER (WATER CONTAINING OVER 10,000 P.P.M. T.D.S.) WHICH IS IN, UNDER OR MAY BE PRODUCED FROM SAID REAL PROPERTY; TOGETHER WITH THE SPECIFIC RIGHTS ENUMERATED AND MADE A PART OF THEREIN, ALL AS RESERVED BY TENNECO WEST, INC., A DELAWARE CORPORATION, IN DEED RECORDED AUGUST 31, 1988 IN BOOK 6158 PAGE 1098, OF OFFICIAL RECORDS.

PARCEL 24: (KRGW-3 UNIT A UNIT A2 AND UNIT B UNIT B2)

THE SOUTHWEST QUARTER OF SECTION 4, TOWNSHIP 30 SOUTH, RANGE 25 EAST, MOUNT DIABLO MERIDIAN, IN THE UNINCORPORATED AREA OF THE COUNTY OF KERN, STATE OF CALIFORNIA, ACCORDING TO THE OFFICIAL PLAT THEREOF.

EXCEPT THAT PORTION CONVEYED TO THE KERN COUNTY WATER AGENCY, A POLITICAL SUBDIVISION OF THE STATE OF CALIFORNIA, FOR THE CROSS-VALLEY CANAL BY FINAL ORDER OF CONDEMNATION, SUPERIOR COURT, KERN COUNTY, CASE NUMBER 126302, A CERTIFIED COPY THEREOF WAS RECORDED DECEMBER 1, 1981 IN BOOK 5421 PAGE 1531, OF OFFICIAL RECORDS.

ALSO EXCEPT ALL OIL, GAS AND OTHER HYDROCARBONS AND ALL OTHER MINERALS OF WHATEVER KIND OR CHARACTER (ALL HEREIN COLLECTIVELY CALLED "MINERALS") NOW KNOWN TO EXIST OR HEREAFTER DISCOVERED (IT BEING INTENDED THAT THE WORD "MINERALS" AS USED HEREIN SHALL BE DEFINED IN THE BROADEST SENSE OF THE WORD AND SHALL INCLUDE, BUT NOT BE LIMITED TO OIL, GAS, OTHER HYDROCARBONS AND ALL OTHER MINERAL SUBSTANCES AND PRODUCTS, BOTH METALLIC AND NON-METALLIC, SOLID, LIQUID, OR GASEOUS), WHICH ARE UPON, IN, UNDER OR MAY BE PRODUCED FROM SAID REAL PROPERTY ALL SALT WATER (WATER CONTAINING OVER 10,000 P.P.M. T.D.S.) WHICH IS IN, UNDER OR MAY BE PRODUCED FROM SAID REAL PROPERTY; TOGETHER WITH THE SPECIFIC RIGHTS ENUMERATED AND MADE A PART OF THEREIN, ALL AS RESERVED BY TENNECO WEST, INC., A DELAWARE CORPORATION, IN DEED RECORDED AUGUST 31, 1988 IN BOOK 6158 PAGE 1098, OF OFFICIAL RECORDS.

PARCEL 25: (KRGW-3 UNIT A UNIT A2 AND UNIT B UNIT B2)

PARCEL 2, IN THE UNINCORPORATED AREA OF THE COUNTY OF KERN, STATE OF CALIFORNIA, AS SHOWN ON AMENDED PARCEL MAP NNO. 1450 FILED FEBRUARY 6, 1974 IN THE OFFICE OF THE COUNTY RECORDER OF KERN COUNTY.

EXCEPT THAT PORTION CONVEYED TO THE KERN COUNTY WATER AGENCY, A POLITICAL SUBDIVISION OF THE STATE OF CALIFORNIA, FOR THE CROSS-VALLEY CANAL BY FINAL ORDER OF CONDEMNATION, SUPERIOR COURT, KERN COUNTY, CASE NUMBER 126302, A CERTIFIED COPY THEREOF WAS RECORDED DECEMBER 1, 1981 IN BOOK 5421 PAGE 1531, OF OFFICIAL RECORDS.

SAID LAND IS A DIVISION OF A PORTION OF THE EAST HALF OF SECTION 4, TOWNSHIP 30 SOUTH, RANGE 25 EAST, MOUNT DIABLO MERIDIAN.

EXCEPT ALL OIL, GAS AND OTHER HYDROCARBONS AND ALL OTHER MINERALS OF WHATEVER KIND OR CHARACTER (ALL HEREIN COLLECTIVELY CALLED "MINERALS") NOW KNOWN TO EXIST

# EXHIBIT A

DESCRIPTION

Page 14 Order No. 696028

OR HEREAFTER DISCOVERED (IT BEING INTENDED THAT THE WORD "MINERALS" AS USED HEREIN SHALL BE DEFINED IN THE BROADEST SENSE OF THE WORD AND SHALL INCLUDE, BUT NOT BE LIMITED TO OIL, GAS, OTHER HYDROCARBONS AND ALL OTHER MINERAL SUBSTANCES AND PRODUCTS, BOTH METALLIC AND NON-METALLIC, SOLID, LIQUID, OR GASEOUS), WHICH ARE UPON, IN, UNDER OR MAY BE PRODUCED FROM SAID REAL PROPERTY ALL SALT WATER (WATER CONTAINING OVER 10,000 P.P.M. T.D.S.) WHICH IS IN, UNDER OR MAY BE PRODUCED FROM SAID REAL PROPERTY; TOGETHER WITH THE SPECIFIC RIGHTS ENUMERATED AND MADE A PART OF THEREIN, ALL AS RESERVED BY TENNECO WEST, INC., A DELAWARE CORPORATION, IN DEED RECORDED AUGUST 31, 1988 IN BOOK 6158 PAGE 1098, OF OFFICIAL RECORDS.

PARCEL 26: (KRGW-3 UNIT A UNIT A3)

THAT PORTION OF THE SOUTH HALF OF SECTION 5, TOWNSHIP 30 SOUTH, RANGE 25 EAST, MOUNT DIABLO MERIDIAN, IN THE UNINCORPORATED AREA OF THE COUNTY OF KERN, STATE OF CALIFORNIA, ACCORDING TO THE OFFICIAL PLAT THEREOF, LYING NORTHEASTERLY OF THE NORTHEASTERLY LINE OF THE STATE HIGHWAY AS GRANTED TO THE STATE OF CALIFORNIA, BY DEED RECORDED MARCH 24, 1967 IN BOOK 4037 PAGE 193, OFFICIAL RECORDS.

EXCEPT THE SOUTHEAST QUARTER OF THE SOUTHEAST QUARTER OF SAID SECTION 5.

ALSO EXCEPT ALL OIL, GAS AND OTHER HYDROCARBONS AND ALL OTHER MINERALS OF WHATEVER KIND OR CHARACTER (ALL HEREIN COLLECTIVELY CALLED "MINERALS") NOW KNOWN TO EXIST OR HEREAFTER DISCOVERED (IT BEING INTENDED THAT THE WORD "MINERALS" AS USED HEREIN SHALL BE DEFINED IN THE BROADEST SENSE OF THE WORD AND SHALL INCLUDE, BUT NOT BE LIMITED TO OIL, GAS, OTHER HYDROCARBONS AND ALL OTHER MINERAL SUBSTANCES AND PRODUCTS, BOTH METALLIC AND NON-METALLIC, SOLID, LIQUID, OR GASEOUS), WHICH ARE UPON, IN, UNDER OR MAY BE PRODUCED FROM SAID REAL PROPERTY ALL SALT WATER (WATER CONTAINING OVER 10,000 P.P.M. T.D.S.) WHICH IS IN, UNDER OR MAY BE PRODUCED FROM SAID REAL PROPERTY; TOGETHER WITH THE SPECIFIC RIGHTS ENUMERATED AND MADE A PART OF THEREIN, ALL AS RESERVED BY TENNECO WEST, INC., A DELAWARE CORPORATION, IN DEED RECORDED AUGUST 31, 1988 IN BOOK 6158 PAGE 1098, OF OFFICIAL RECORDS.

PARCEL 27: (KRGW-3 UNIT A UNIT A4)

THE SOUTHEAST QUARTER OF THE SOUTHEAST QUARTER OF SECTION 5, TOWNSHIP 30 SOUTH, RANGE 25 EAST, MOUNT DIABLO MERIDIAN, IN THE UNINCORPORATED AREA OF THE COUNTY OF KERN, STATE OF CALIFORNIA, ACCORDING TO THE OFFICIAL PLAT THEREOF.

EXCEPT ALL OIL, GAS AND OTHER HYDROCARBONS AND ALL OTHER MINERALS OF WHATEVER KIND OR CHARACTER (ALL HEREIN COLLECTIVELY CALLED "MINERALS") NOW KNOWN TO EXIST OR HEREAFTER DISCOVERED (IT BEING INTENDED THAT THE WORD "MINERALS" AS USED HEREIN SHALL BE DEFINED IN THE BROADEST SENSE OF THE WORD AND SHALL INCLUDE, BUT NOT BE LIMITED TO OIL, GAS, OTHER HYDROCARBONS AND ALL OTHER MINERAL SUBSTANCES AND PRODUCTS, BOTH METALLIC AND NON-METALLIC, SOLID, LIQUID, OR GASEOUS), WHICH ARE UPON, IN, UNDER OR MAY BE PRODUCED FROM SAID REAL PROPERTY ALL SALT WATER (WATER CONTAINING OVER 10,000 P.P.M. T.D.S.) WHICH IS IN, UNDER OR MAY BE PRODUCED FROM SAID REAL PROPERTY; TOGETHER WITH THE SPECIFIC RIGHTS ENUMERATED AND MADE A PART OF THEREIN, ALL AS RESERVED BY TENNECO WEST, INC., A DELAWARE CORPORATION, IN DEED RECORDED AUGUST 31, 1988 IN BOOK 6158 PAGE 1098, OF OFFICIAL RECORDS.

PARCEL 28: (KRGW-3 UNIT A UNIT A5)

•.t .

**,** i

# EXHIBIT A

Page 15 Order No. 696028

#### DESCRIPTION

THAT PORTION OF THE SOUTHEAST QUARTER OF SECTION 6, TOWNSHIP 30 SOUTH, RANGE 25 EAST, MOUNT DIABLO MERIDIAN, IN THE UNINCORPORATED AREA OF THE COUNTY OF KERN, STATE OF CALIFORNIA, ACCORDING TO THE OFFICIAL PLAT THEREOF, LYING NORTHEASTERLY OF THE NORTHEASTERLY LINE OF THE STATE HIGHWAY AS GRANTED TO THE STATE OF CALIFORNIA, BY DEED RECORDED MARCH 24, 1967 IN BOOK 4037 PAGE 193 OF OFFICIAL RECORDS.

EXCEPT ALL OIL, GAS AND OTHER HYDROCARBONS AND ALL OTHER MINERALS OF WHATEVER KIND OR CHARACTER (ALL HEREIN COLLECTIVELY CALLED "MINERALS") NOW KNOWN TO EXIST OR HEREAFTER DISCOVERED (IT BEING INTENDED THAT THE WORD "MINERALS" AS USED HEREIN SHALL BE DEFINED IN THE BROADEST SENSE OF THE WORD AND SHALL INCLUDE, BUT NOT BE LIMITED TO OIL, GAS, OTHER HYDROCARBONS AND ALL OTHER MINERAL SUBSTANCES AND PRODUCTS, BOTH METALLIC AND NON-METALLIC, SOLID, LIQUID, OR GASEOUS), WHICH ARE UPON, IN, UNDER OR MAY BE PRODUCED FROM SAID REAL PROPERTY ALL SALT WATER (WATER CONTAINING OVER 10,000 P.P.M. T.D.S.) WHICH IS IN, UNDER OR MAY BE PRODUCED FROM SAID REAL PROPERTY; TOGETHER WITH THE SPECIFIC RIGHTS ENUMERATED AND MADE A PART OF THEREIN, ALL AS RESERVED BY TENNECO WEST, INC., A DELAWARE CORPORATION, IN DEED RECORDED AUGUST 31, 1988 IN BOOK 6158 PAGE 1098, OF OFFICIAL RECORDS.

PARCEL 29: (KRGW-3 UNIT A UNIT A6)

THAT PORTION OF SECTION 8, TOWNSHIP 30 SOUTH, RANGE 25 EAST, MOUNT DIABLO MERIDIAN, IN THE UNINCORPORATED AREA OF THE COUNTY OF KERN, STATE OF CALIFORNIA, ACCORDING TO THE OFFICIAL PLAT THEREOF, LYING NORTHEASTERLY OF THE NORTHEREASTERLY LINE OF THE STATE HIGHWAY AS GRANTED TO THE STATE OF CALIFORNIA, BY DEED RECORDED MARCH 24, 1967 IN BOOK 4037 PAGE 193, OF OFFICIAL RECORDS.

EXCEPT ALL OIL, GAS AND OTHER HYDROCARBONS AND ALL OTHER MINERALS OF WHATEVER KIND OR CHARACTER (ALL HEREIN COLLECTIVELY CALLED "MINERALS") NOW KNOWN TO EXIST OR HEREAFTER DISCOVERED (IT BEING INTENDED THAT THE WORD "MINERALS" AS USED HEREIN SHALL BE DEFINED IN THE BROADEST SENSE OF THE WORD AND SHALL INCLUDE, BUT NOT BE LIMITED TO OIL, GAS, OTHER HYDROCARBONS AND ALL OTHER MINERAL SUBSTANCES AND PRODUCTS, BOTH METALLIC AND NON-METALLIC, SOLID, LIQUID, OR GASEOUS), WHICH ARE UPON, IN, UNDER OR MAY BE PRODUCED FROM SAID REAL PROPERTY ALL SALT WATER (WATER CONTAINING OVER 10,000 P.P.M. T.D.S.) WHICH IS IN, UNDER OR MAY BE PRODUCED FROM SAID REAL PROPERTY; TOGETHER WITH THE SPECIFIC RIGHTS ENUMERATED AND MADE A PART OF THEREIN, ALL AS RESERVED BY TENNECO WEST, INC., A DELAWARE CORPORATION, IN DEED RECORDED AUGUST 31, 1988 IN BOOK 6158 PAGE 1098, OF OFFICIAL RECORDS.

PARCEL 30: (KRGW-3 UNIT A UNIT A7 AND UNIT B AND UNIT B3)

THAT PORTION OF SECTION 9, TOWNSHIP 30 SOUTH, RANGE 25 EAST, MOUNT DIABLO MERIDIAN, IN THE UNINCORPORATED AREA OF THE COUNTY OF KERN, STATE OF CALIFORNIA, ACCORDING TO THE OFFICIAL PLAT THEREOF, LYING NORTHEASTERLY OF THE NORTHEREASTERLY LINE OF THE STATE HIGHWAY AS GRANTED TO THE STATE OF CALIFORNIA, BY DEED RECORDED MARCH 24, 1967 IN BOOK 4037 PAGE 193, OF OFFICIAL RECORDS.

EXCEPT THAT PORTION CONVEYED TO THE KERN COUNTY WATER AGENCY, A POLITICAL SUBDIVISION OF THE STATE OF CALIFORNIA, FOR THE CROSS-VALLEY CANAL BY FINAL ORDER OF CONDEMNATION, SUPERIOR COURT, KERN COUNTY, CASE NUMBER 126302, A CERTIFIED COPY THEREOF WAS RECORDED DECEMBER 1, 1981 IN BOOK 5421 PAGE 1531, OF OFFICIAL RECORDS.

ъг <u>,</u>

### EXHIBIT A

Page 16 Order No. 696028

. P

#### DESCRIPTION

ALSO EXCEPT ALL OIL, GAS AND OTHER HYDROCARBONS AND ALL OTHER MINERALS OF WHATEVER KIND OR CHARACTER (ALL HEREIN COLLECTIVELY CALLED "MINERALS") NOW KNOWN TO EXIST OR HEREAFTER DISCOVERED (IT BEING INTENDED THAT THE WORD "MINERALS" AS USED HEREIN SHALL BE DEFINED IN THE BROADEST SENSE OF THE WORD AND SHALL INCLUDE, BUT NOT BE LIMITED TO OIL, GAS, OTHER HYDROCARBONS AND ALL OTHER MINERAL SUBSTANCES AND PRODUCTS, BOTH METALLIC AND NON-METALLIC, SOLID, LIQUID, OR GASEOUS), WHICH ARE UPON, IN, UNDER OR MAY BE PRODUCED FROM SAID REAL PROPERTY ALL SALT WATER (WATER CONTAINING OVER 10,000 P.P.M. T.D.S.) WHICH IS IN, UNDER OR MAY BE PRODUCED FROM SAID REAL PROPERTY; TOGETHER WITH THE SPECIFIC RIGHTS ENUMERATED AND MADE A PART OF THEREIN, ALL AS RESERVED BY TENNECO WEST, INC., A DELAWARE CORPORATION, IN DEED RECORDED AUGUST 31, 1988 IN BOOK 6158 PAGE 1098, OF OFFICIAL RECORDS.

PARCEL 31: (KRGW-3 UNIT B UNIT B4)

ALL OF SECTION 10, TOWNSHIP 30 SOUTH, RANGE 25 EAST, MOUNT DIABLO MERIDIAN, IN THE UNINCORPORATED AREA OF THE COUNTY OF KERN, STATE OF CALIFORNIA, ACCORDING TO THE OFFICIAL PLAT THEREOF.

EXCEPT ALL OIL, GAS AND OTHER HYDROCARBONS AND ALL OTHER MINERALS OF WHATEVER KIND OR CHARACTER (ALL HEREIN COLLECTIVELY CALLED "MINERALS") NOW KNOWN TO EXIST OR HEREAFTER DISCOVERED (IT BEING INTENDED THAT THE WORD "MINERALS" AS USED HEREIN SHALL BE DEFINED IN THE BROADEST SENSE OF THE WORD AND SHALL INCLUDE, BUT NOT BE LIMITED TO OIL, GAS, OTHER HYDROCARBONS AND ALL OTHER MINERAL SUBSTANCES AND PRODUCTS, BOTH METALLIC AND NON-METALLIC, SOLID, LIQUID, OR GASEOUS), WHICH ARE UPON, IN, UNDER OR MAY BE PRODUCED FROM SAID REAL PROPERTY ALL SALT WATER (WATER CONTAINING OVER 10,000 P.P.M. T.D.S.) WHICH IS IN, UNDER OR MAY BE PRODUCED FROM SAID REAL PROPERTY; TOGETHER WITH THE SPECIFIC RIGHTS ENUMERATED AND MADE A PART OF THEREIN, ALL AS RESERVED BY TENNECO WEST, INC., A DELAWARE CORPORATION, IN DEED RECORDED AUGUST 31, 1988 IN BOOK 6158 PAGE 1098, OF OFFICIAL RECORDS.

PARCEL 32: (KRGW-3 UNIT B UNIT B5)

ALL OF SECTION 11, TOWNSHIP 30 SOUTH, RANGE 25 EAST, MOUNT DIABLO MERIDIAN, IN THE UNINCORPORATED AREA OF THE COUNTY OF KERN, STATE OF CALIFORNIA, ACCORDING TO THE OFFICIAL PLAT THEREOF.

EXCEPT ALL OIL, GAS AND OTHER HYDROCARBONS AND ALL OTHER MINERALS OF WHATEVER KIND OR CHARACTER (ALL HEREIN COLLECTIVELY CALLED "MINERALS") NOW KNOWN TO EXIST OR HEREAFTER DISCOVERED (IT BEING INTENDED THAT THE WORD "MINERALS" AS USED HEREIN SHALL BE DEFINED IN THE BROADEST SENSE OF THE WORD AND SHALL INCLUDE, BUT NOT BE LIMITED TO OIL, GAS, OTHER HYDROCARBONS AND ALL OTHER MINERAL SUBSTANCES AND PRODUCTS, BOTH METALLIC AND NON-METALLIC, SOLID, LIQUID, OR GASEOUS), WHICH ARE UPON, IN, UNDER OR MAY BE PRODUCED FROM SAID REAL PROPERTY ALL SALT WATER (WATER CONTAINING OVER 10,000 P.P.M. T.D.S.) WHICH IS IN, UNDER OR MAY BE PRODUCED FROM SAID REAL PROPERTY; TOGETHER WITH THE SPECIFIC RIGHTS ENUMERATED AND MADE A PART OF THEREIN, ALL AS RESERVED BY TENNECO WEST, INC., A DELAWARE CORPORATION, IN DEED RECORDED AUGUST 31, 1988 IN BOOK 6158 PAGE 1098, OF OFFICIAL RECORDS.

PARCEL 33: (KRGW-3 UNIT B UNIT B6)

ALL OF SECTION 14, TOWNSHIP 30 SOUTH, RANGE 25 EAST, MOUNT DIABLO MERIDIAN, IN

· .

### EXHIBIT A

Page 17 Order No. 696028

٦,

DESCRIPTION

THE UNINCORPORATED AREA OF THE COUNTY OF KERN, STATE OF CALIFORNIA, ACCORDING TO THE OFFICIAL PLAT THEREOF.

EXCEPT THAT PORTION DESCRIBED AS:

BEGINNING AT THE IRON PIPE WITH A 4 INCH BRASS CAP (STAMPED R. E. 2312, 1937) MARKING THE NORTHWEST CORNER OF SECTION 14, TOWNSHIP 30 SOUTH, RANGE 25 EAST, MOUNT DIABLO MERIDIAN, AND RUNNING THENCE SOUTH 89° 39' EAST, ALONG THE NORTHERLY BOUNDARY LINE OF SAID SECTION 14, A DISTANCE OF 415.00 FEET; THENCE ALONG A LINE PARALLEL WITH THE WESTERLY BOUNDARY LINE OF SAID SECTION 14, THE FOLLOWING TWO COURSES AND DISTANCES, NAMELY: SOUTH 0° 17 1/2 WEST, 55.00 FEET TO A CONCRETE MONUMENT WITH A 3 INCH BRONZE CAP (MARKED PAC. GAS & ELECT. CO. PROP.); AND THENCE CONTINUING SOUTH 0° 17 1/2 WEST, 330.00 FEET TO A CONCRETE MONUMENT WITH A 3 INCH PIPE BRONZE CAP (MARKED PAC. GAS & ELECT. CO. PROP. COR.); THENCE ALONG A LINE PARALLEL WITH THE NORTHERLY BOUNDARY LINE OF SAID SECTION 14 THE FOLLOWING TWO COURSES AND DISTANCES, NAMELY; NORTH 89° 39' WEST, 360.00 FEET TO A CONCRETE MONUMENT WITH A 3 INCH BRONZE CAP (MARKED PAC. GAS & ELECT. CO. PROP.); AND THENCE CONTINUING NORTH 89° 39' WEST, 55.00 FEET TO A CONCRETE MONUMENT WITH A 3 INCH BRONZE CAP (MARKED PAC. GAS & ELECT. CO. PROP.); AND THENCE CONTINUING NORTH 89° 39' WEST, 55.00 FEET TO A POINT IN THE WESTERLY BOUNDARY LINE OF SAID SECTION 14; THENCE NORTH 0° 17 1/2 EAST, ALONG THE WESTERLY BOUNDARY LINE OF SAID SECTION 14, A DISTANCE OF 385.00 FEET TO THE POINT OF BEGINNING.

ALSO EXCEPT ALL OIL, GAS AND OTHER HYDROCARBONS AND ALL OTHER MINERALS OF WHATEVER KIND OR CHARACTER (ALL HEREIN COLLECTIVELY CALLED "MINERALS") NOW KNOWN TO EXIST OR HEREAFTER DISCOVERED (IT BEING INTENDED THAT THE WORD "MINERALS" AS USED HEREIN SHALL BE DEFINED IN THE BROADEST SENSE OF THE WORD AND SHALL INCLUDE, BUT NOT BE LIMITED TO OIL, GAS, OTHER HYDROCARBONS AND ALL OTHER MINERAL SUBSTANCES AND PRODUCTS, BOTH METALLIC AND NON-METALLIC, SOLID, LIQUID, OR GASEOUS), WHICH ARE UPON, IN, UNDER OR MAY BE PRODUCED FROM SAID REAL PROPERTY ALL SALT WATER (WATER CONTAINING OVER 10,000 P.P.M. T.D.S.) WHICH IS IN, UNDER OR MAY BE PRODUCED FROM SAID REAL PROPERTY; TOGETHER WITH THE SPECIFIC RIGHTS ENUMERATED AND MADE A PART OF THEREIN, ALL AS RESERVED BY TENNECO WEST, INC., A DELAWARE CORPORATION, IN DEED RECORDED AUGUST 31, 1988 IN BOOK 6158 PAGE 1098, OF OFFICIAL RECORDS.

PARCEL 34: (KRGW-3 UNIT B UNIT B7)

THAT PORTION OF SECTION 15, TOWNSHIP 30 SOUTH, RANGE 25 EAST, MOUNT DIABLO MERIDIAN, IN THE UNINCORPORATED AREA OF THE COUNTY OF KERN, STATE OF CALIFORNIA, ACCORDING TO THE OFFICIAL PLAT THEREOF, LYING NORTHEASTERLY OF THE NORTHEASTERLY LINE OF THE STATE HIGHWAY AS GRANTED TO THE STATE OF CALIFORNIA BY DEED RECORDED MARCH 24, 1967 IN BOOK 4037 PAGE 193, OF OFFICIAL RECORDS.

EXCEPT ALL OIL, GAS AND OTHER HYDROCARBONS AND ALL OTHER MINERALS OF WHATEVER KIND OR CHARACTER (ALL HEREIN COLLECTIVELY CALLED "MINERALS") NOW KNOWN TO EXIST OR HEREAFTER DISCOVERED (IT BEING INTENDED THAT THE WORD "MINERALS" AS USED HEREIN SHALL BE DEFINED IN THE BROADEST SENSE OF THE WORD AND SHALL INCLUDE, BUT NOT BE LIMITED TO OIL, GAS, OTHER HYDROCARBONS AND ALL OTHER MINERAL SUBSTANCES AND PRODUCTS, BOTH METALLIC AND NON-METALLIC, SOLID, LIQUID, OR GASEOUS), WHICH ARE UPON, IN, UNDER OR MAY BE PRODUCED FROM SAID REAL PROPERTY ALL SALT WATER (WATER CONTAINING OVER 10,000 P.P.M. T.D.S.) WHICH IS IN, UNDER OR MAY BE PRODUCED FROM SAID REAL PROPERTY; TOGETHER WITH THE SPECIFIC RIGHTS ENUMERATED AND MADE A PART OF THEREIN, ALL AS RESERVED BY TENNECO WEST, INC., A DELAWARE CORPORATION, IN DEED RECORDED AUGUST 31, 1988 IN BOOK 6158 PAGE 1098, OF OFFICIAL RECORDS. First American Title

ы.

Τ,

EXHIBIT A

Page 18 Order No. 696028 DESCRIPTION

PARCEL 35: ((KRGW-3 UNIT B UNIT B8)

THAT PORTION OF SECTION 16, TOWNSHIP 30 SOUTH, RANGE 25 EAST, MOUNT DIABLO MERIDIAN, IN THE UNINCORPORATED AREA OF THE COUNTY OF KERN, STATE OF CALIFORNIA, ACCORDING TO THE OFFICIAL PLAT THEREOF, LYING NORTHEASTERLY OF THE NORTHEASTERLY LINE OF THE STATE HIGHWAY AS GRANTED TO THE STATE OF CALIFORNIA BY DEED RECORDED MARCH 24, 1967 IN BOOK 4037 PAGE 193, OF OFFICIAL RECORDS.

EXCEPT ALL OIL, GAS AND OTHER HYDROCARBONS AND ALL OTHER MINERALS OF WHATEVER KIND OR CHARACTER (ALL HEREIN COLLECTIVELY CALLED "MINERALS") NOW KNOWN TO EXIST OR HEREAFTER DISCOVERED (IT BEING INTENDED THAT THE WORD "MINERALS" AS USED HEREIN SHALL BE DEFINED IN THE BROADEST SENSE OF THE WORD AND SHALL INCLUDE, BUT NOT BE LIMITED TO OIL; GAS, OTHER HYDROCARBONS AND ALL OTHER MINERAL SUBSTANCES AND PRODUCTS, BOTH METALLIC AND NON-METALLIC, SOLID, LIQUID, OR GASEOUS), WHICH ARE UPON, IN, UNDER OR MAY BE PRODUCED FROM SAID REAL PROPERTY ALL SALT WATER (WATER CONTAINING OVER 10,000 P.P.M. T.D.S.) WHICH IS IN, UNDER OR MAY BE PRODUCED FROM SAID REAL PROPERTY; TOGETHER WITH THE SPECIFIC RIGHTS ENUMERATED AND MADE A PART OF THEREIN, ALL AS RESERVED BY TENNECO WEST, INC., A DELAWARE CORPORATION, IN DEED RECORDED AUGUST 31, 1988 IN BOOK 6158 PAGE 1098, OF OFFICIAL RECORDS.

PARCEL 36: (KRGW-3 UNIT B UNIT B9)

THAT PORTION OF THE NORTHEAST QUARTER OF SECTION 22, TOWNSHIP 30 SOUTH, RANGE 25 EAST, MOUNT DIABLO MERIDIAN, IN THE UNINCORPORATED AREA OF THE COUNTY OF KERN, STATE OF CALIFORNIA, ACCORDING TO THE OFFICIAL PLAT THEREOF, LYING NORTHEASTERLY OF THE NORTHEASTERLY LINE OF THE STATE HIGHWAY AS GRANTED TO THE STATE OF CALIFORNIA BY DEED RECORDED MARCH 24, 1967 IN BOOK 4037 PAGE 193, OF OFFICIAL RECORDS.

EXCEPT ALL OIL, GAS AND OTHER HYDROCARBONS AND ALL OTHER MINERALS OF WHATEVER KIND OR CHARACTER (ALL HEREIN COLLECTIVELY CALLED "MINERALS") NOW KNOWN TO EXIST OR HEREAFTER DISCOVERED (IT BEING INTENDED THAT THE WORD "MINERALS" AS USED HEREIN SHALL BE DEFINED IN THE BROADEST SENSE OF THE WORD AND SHALL INCLUDE, BUT NOT BE LIMITED TO OIL, GAS, OTHER HYDROCARBONS AND ALL OTHER MINERAL SUBSTANCES AND PRODUCTS, BOTH METALLIC AND NON-METALLIC, SOLID, LIQUID, OR GASEOUS), WHICH ARE UPON, IN, UNDER OR MAY BE PRODUCED FROM SAID REAL PROPERTY ALL SALT WATER (WATER CONTAINING OVER 10,000 P.P.M. T.D.S.) WHICH IS IN, UNDER OR MAY BE PRODUCED FROM SAID REAL PROPERTY; TOGETHER WITH THE SPECIFIC RIGHTS ENUMERATED AND MADE A PART OF THEREIN, ALL AS RESERVED BY TENNECO WEST, INC., A DELAWARE CORPORATION, IN DEED RECORDED AUGUST 31, 1988 IN BOOK 6158 PAGE 1098, OF OFFICIAL RECORDS.

PARCEL 37: (KRGW-3 UNIT B UNIT B10)

THAT PORTION OF SECTION 23, TOWNSHIP 30 SOUTH, RANGE 25 EAST, MOUNT DIABLO MERIDIAN, IN THE UNINCORPORATED AREA OF THE COUNTY OF KERN, STATE OF CALIFORNIA, ACCORDING TO THE OFFICIAL PLAT THEREOF, LYING NORTHEASTERLY OF THE NORTHEASTERLY LINE OF THE STATE HIGHWAY AS GRANTED TO THE STATE OF CALIFORNIA BY DEED RECORDED MARCH 24, 1967 IN BOOK 4037 PAGE 193, OF OFFICIAL RECORDS.

EXCEPT ALL THAT PORTION THEREOF LYING SOUTHERLY OF THE NORTHERLY LINE OF PARCEL 2 AS DESCRIBED IN THE DEED TO THE CITY OF BAKERSFIELD, RECORDED DECEMBER 30, 1976 IN BOOK 4999 PAGE 436, OFFICIAL RECORDS, SAID LINE BEING DESCRIBED AS

â.

. 7

# EXHIBIT A

Page 19 Order No. 696028

#### DESCRIPTION

BEGINNING AT A POINT ON THE NORTHEASTERLY BOUNDARY LINE OF THE STATE HIGHWAY REFERRED TO ABOVE, AT "THE EAST-WEST CENTERLINE OF SAID SECTION 23; THENCE ALONG SAID CENTERLINE SOUTH 88° 41' 55" EAST, 2790.38 FEET; THENCE NORTH 55° 19' 28" EAST, 330.00 FEET; THENCE NORTH 74° 21' 35" EAST, 450.00 FEET, MORE OR LESS, TO THE EAST LINE OF SAID SECTION 23."

ALSO EXCEPT ALL OIL, GAS AND OTHER HYDROCARBONS AND ALL OTHER MINERALS OF WHATEVER KIND OR CHARACTER (ALL HEREIN COLLECTIVELY CALLED "MINERALS") NOW KNOWN TO EXIST OR HEREAFTER DISCOVERED (IT BEING INTENDED THAT THE WORD "MINERALS" AS USED HEREIN SHALL BE DEFINED IN THE BROADEST SENSE OF THE WORD AND SHALL INCLUDE, BUT NOT BE LIMITED TO OIL, GAS, OTHER HYDROCARBONS AND ALL OTHER MINERAL SUBSTANCES AND PRODUCTS, BOTH METALLIC AND NON-METALLIC, SOLID, LIQUID, OR GASEOUS), WHICH ARE UPON, IN, UNDER OR MAY BE PRODUCED FROM SAID REAL PROPERTY ALL SALT WATER (WATER CONTAINING OVER 10,000 P.P.M. T.D.S.) WHICH IS IN, UNDER OR MAY BE PRODUCED FROM SAID REAL PROPERTY; TOGETHER WITH THE SPECIFIC RIGHTS ENUMERATED AND MADE A PART OF THEREIN, ALL AS RESERVED BY TENNECO WEST, INC., A DELAWARE CORPORATION, IN DEED RECORDED AUGUST 31, 1988 IN BOOK 6158 PAGE 1098, OF OFFICIAL RECORDS.

PARCEL 38: (KRGW-5 UNIT A)

THAT PORTION OF THE SOUTH HALF OF SECTION 23, TOWNSHIP 30 SOUTH, RANGE 25 EAST, MOUNT DIABLO MERIDIAN, IN THE UNINCORPORATED AREA OF THE COUNTY OF KERN, STATE OF CALIFORNIA, ACCORDING TO THE OFFICIAL PLAT THEREOF, LYING NORTHEASTERLY OF THE NORTHEASTERLY LINE OF THE STATE HIGHWAY DESCRIBED THEREIN AS PARCEL 2 CONVEYED TO THE STATE OF CALIFORNIA BY DEED RECORDED MARCH 24, 1967 IN BOOK 4037 PAGE 193, OF OFFICIAL RECORDS.

EXCEPT THAT PORTION CONVEYED TO THE STATE OF CALIFORNIA BY DEED RECORDED MARCH 24, 1964 IN BOOK 4037 PAGE 193, OF OFFICIAL RECORDS, DESCRIBED THEREIN AS PARCEL 1.

ALSO EXCEPT THAT PORTION CONVEYED TO THE CITY OF BAKERSFIELD, A MUNICIPAL CORPORATION, BY DEED RECORDED DECEMBER 30, 1976 IN BOOK 4999 PAGE 436, OF OFFICIAL RECORDS.

ALSO EXCEPT ALL OIL, GAS AND OTHER HYDROCARBONS AND ALL OTHER MINERALS OF WHATEVER KIND OR CHARACTER (ALL HEREIN COLLECTIVELY CALLED "MINERALS") WHETHER NOW KNOWN TO EXIST OR HEREAFTER DISCOVERED (IT BEING INTENDED THAT THE WORD "MINERALS" AS USED HEREIN SHALL BE DEFINED IN THE BROADEST SENSE OF THE WORD AND SHALL INCLUDE, BUT NOT BE LIMITED TO, OIL, GAS, OTHER HYDROCARBONS AND ALL OTHER MINERAL SUBSTANCES AND PRODUCTS, BOTH METALLIC AND NON-METALLIC, SOLID, LIQUID, OR GASEOUS), WHICH ARE UPON, IN, UNDER OR MAY BE PRODUCED FROM SAID REAL PROPERTY; ALL SALT WATER (WATER CONTAINING OVER 10,000 P.P.M. T.D.S.) WHICH IS IN, UNDER OR MAY BE PRODUCED FROM SAID REAL PROPERTY, TOGETHER WITH THE SPECIFIC RIGHTS ENUMERATED AND MADE A PART OF THEREIN, ALL AS RESERVED BY TENNECO WEST, INC., A DELAWARE CORPORATION, IN DEED RECORDED AUGUST 31, 1988, IN BOOK 6158 PAGE 1098, OF OFFICIAL RECORDS.

PARCEL 39: (KRGW-7 UNIT A)

THAT PORTION OF THE WEST HALF AND THE SOUTHEAST QUARTER OF SECTION 25, TOWNSHIP 30 SOUTH, RANGE 25 EAST, MOUNT DIABLO MERIDIAN, IN THE UNINCORPORATED AREA OF THE COUNTY OF KERN, STATE OF CALIFORNIA, ACCORDING TO THE OFFICIAL PLAT THEREOF, LYING SOUTHERLY AND SOUTHWESTERLY OF THE SOUTHWESTERLY BOUNDARY OF THAT CERTAIN 12

# EXHIBIT A

Page 20 Order No. 696028

۰,

#### DESCRIPTION

PARCEL CONVEYED TO THE STATE OF CALIFORNIA FOR THE PURPOSES OF A FREEWAY RECORDED MARCH 24, 1967 IN BOOK 4037 PAGE 193, OF OFFICIAL RECORDS.

EXCEPT ALL OIL, GAS AND OTHER HYDROCARBONS AND ALL OTHER MINERALS OF WHATEVER KIND OR CHARACTER (ALL HEREIN COLLECTIVELY CALLED "MINERALS") WHETHER NOW KNOWN TO EXIST OR HEREAFTER DISCOVERED (IT BEING INTENDED THAT THE WORD "MINERALS" AS USED HEREIN SHALL BE DEFINED IN THE BROADEST SENSE OF THE WORD AND SHALL INCLUDE, BUT NOT BE LIMITED TO, OIL, GAS, OTHER HYDROCARBONS AND ALL OTHER MINERAL SUBSTANCES AND PRODUCTS, BOTH METALLIC AND NON-METALLIC, SOLID, LIQUID, OR GASEOUS), WHICH ARE UPON, IN, UNDER OR MAY BE PRODUCED FROM SAID REAL PROPERTY; ALL SALT WATER (WATER CONTAINING OVER 10,000 P.P.M. T.D.S.) WHICH IS IN, UNDER OR MAY BE PRODUCED FROM SAID REAL PROPERTY, TOGETHER WITH THE SPECIFIC RIGHTS ENUMERATED AND MADE A PART OF THEREIN, ALL AS RESERVED BY TENNECO WEST, INC., A DELAWARE CORPORATION, IN DEED RECORDED AUGUST 31, 1988, IN BOOK 6158 PAGE 1098, OF OFFICIAL RECORDS.

PARCEL 40: (KRGW-7 UNIT B)

THAT PORTION OF SECTION 36, TOWNSHIP 30 SOUTH, RANGE 25 EAST, MOUNT DIABLO MERIDIAN, IN THE UNINCORPORATED AREA OF THE COUNTY OF KERN, STATE OF CALIFORNIA, ACCORDING TO THE OFFICIAL PLAT THEREOF, LYING SOUTHWESTERLY OF THE SOUTHWESTERLY BOUNDARY OF THAT CERTAIN PARCEL CONVEYED TO THE STATE OF CALIFORNIA FOR THE PURPOSES OF A FREEWAY RECORDED MARCH 24, 1967 IN BOOK 4037 PAGE 193, OF OFFICIAL RECORDS.

EXCEPT THE WEST HALF OF THE SOUTHWEST QUARTER OF THE SOUTHWEST QUARTER OF SAID SECTION 36.

EXCEPT ALL OIL, GAS AND OTHER HYDROCARBONS AND ALL OTHER MINERALS OF WHATEVER KIND OR CHARACTER (ALL HEREIN COLLECTIVELY CALLED "MINERALS") WHETHER NOW KNOWN TO EXIST OR HEREAFTER DISCOVERED (IT BEING INTENDED THAT THE WORD "MINERALS" AS USED HEREIN SHALL BE DEFINED IN THE BROADEST SENSE OF THE WORD AND SHALL INCLUDE, BUT NOT BE LIMITED TO, OIL, GAS, OTHER HYDROCARBONS AND ALL OTHER MINERAL SUBSTANCES AND PRODUCTS, BOTH METALLIC AND NON-METALLIC, SOLID, LIQUID, OR GASEOUS), WHICH ARE UPON, IN, UNDER OR MAY BE PRODUCED FROM SAID REAL PROPERTY; ALL SALT WATER (WATER CONTAINING OVER 10,000 P.P.M. T.D.S.) WHICH IS IN, UNDER OR MAY BE PRODUCED FROM SAID REAL PROPERTY, TOGETHER WITH THE SPECIFIC RIGHTS ENUMERATED AND MADE A PART OF THEREIN, ALL AS RESERVED BY TENNECO WEST, INC., A DELAWARE CORPORATION, IN DEED RECORDED AUGUST 31, 1988, IN BOOK 6158 PAGE 1098, OF OFFICIAL RECORDS.

PARCEL 41: (KRGW-9 UNIT A)

THAT PORTION OF THE NORTHWEST QUARTER OF SECTION 31, TOWNSHIP 30 SOUTH, RANGE 26 EAST, MOUNT DIABLO MERIDIAN, IN THE UNINCORPORATED AREA, OF THE COUNTY OF KERN, STATE OF CALIFORNIA, ACCORDING TO THE OFFICIAL PLAT THEREOF, LYING SOUTH WESTERLY OF THE SOUTH-WESTERLY LINE OF THE STATE HIGHWAY AS GRANTED TO THE STATE OF CALIFORNIA, BY DEED RECORDED MARCH 24, 1967 IN BOOK 4037 PAGE 193, OF OFFICIAL RECORDS.

EXCEPT ALL OIL, GAS, AND OTHER HYDROCARBONS, AND ALL OTHER MINERALS OF WHATEVER KIND OR CHARACTER (ALL HEREIN COLLECTIVELY CALLED "MINERALS") NOW KNOWN TO EXIST OR HEREAFTER DISCOVERED (IT BEING INTENDED THAT THE WORD "MINERALS" AS USED HEREIN SHALL BE DEFINED IN THE BROADEST SENSE OF THE WORD AND SHALL INCLUDE, BUT NOT BE LIMITED TO OIL, GAS, OTHER HYDROCARBONS, AND ALL OTHER MINERAL SUBSTANCES ...

# EXHIBIT A

Page 21 Order No. 696028

#### DESCRIPTION

AND PRODUCTS, BOTH METALLIC AND NON METALLIC, SOLID, LIQUID, OR GASEOUS) WHICH ARE UPON, IN, UNDER, OR MAY BE PRODUCED FROM SAID REAL PROPERTY; ALL SALT WATER (WATER CONTAINING OVER 10,000 P.P.M., T.D.S.) WHICH IS IN, UNDER, OR MAY BE PRODUCED FROM SAID REAL PROPERTY, TOGETHER WITH THE SPECIFIC RIGHTS ENUMERATED AND MADE A PART OF THEREIN, ALL AS RESERVED BY TENNECO WEST, INC., A DELAWARE CORPORATION, IN DEED RECORDED AUGUST 31, 1988 IN BOOK 6158 PAGE 1098, OF OFFICIAL RECORDS.

PARCEL 42: (KRGW-11 UNIT A UNIT A1)

ALL OF SECTION 28, TOWNSHIP 30 SOUTH, RANGE 26 EAST, MOUNT DIABLO MERIDIAN, IN THE UNINCORPORATED AREA OF THE COUNTY OF KERN, STATE OF CALIFORNIA, ACCORDING TO THE OFFICIAL PLAT THEREOF.

EXCEPT THE NORTHWEST QUARTER, THE NORTHWEST QUARTER OF THE SOUTHWEST QUARTER, THE NORTHWEST QUARTER OF THE NORTHEAST QUARTER OF THE SOUTHWEST QUARTER AND THE NORTHWEST QUARTER OF THE SOUTHWEST QUARTER OF SAID SECTION.

ALSO EXCEPT ALL OIL, GAS AND OTHER HYDROCARBONS AND ALL OTHER MINERALS OF WHATEVER KIND OR CHARACTER (ALL HEREIN COLLECTIVELY CALLED "MINERALS") NOW KNOWN TO EXIST OR HEREAFTER DISCOVERED (IT BEING INTENDED THAT THE WORD "MINERALS" AS USED HEREIN SHALL BE DEFINED IN THE BROADEST SENSE OF THE WORD AND SHALL INCLUDE, BUT NOT BE LIMITED TO OIL, GAS, OTHER HYDROCARBONS AND ALL OTHER MINERAL SUBSTANCES AND PRODUCTS, BOTH METALLIC AND NON-METALLIC, SOLID, LIQUID, OR GASEOUS), WHICH ARE UPON, IN, UNDER OR MAY BE PRODUCED FROM SAID REAL PROPERTY ALL SALT WATER (WATER CONTAINING OVER 10,000 P.P.M. T.D.S.) WHICH IS IN, UNDER OR MAY BE PRODUCED FROM SAID REAL PROPERTY; TOGETHER WITH THE SPECIFIC RIGHTS ENUMERATED AND MADE A PART OF THEREIN, ALL AS RESERVED BY TENNECO WEST, INC., A DELAWARE CORPORATION, IN DEED RECORDED AUGUST 31, 1988 IN BOOK 6158 PAGE 1098, OF OFFICIAL RECORDS.

PARCEL 43: (KRGW-11 UNIT A UNIT A2)

THAT PORTION OF THE NORTH HALF OF SECTION 31, TOWNSHIP 30 SOUTH, RANGE 26 EAST, MOUNT DIABLO MERIDIAN, IN THE UNINCORPORATED AREA OF THE COUNTY OF KERN, STATE OF CALIFORNIA, ACCORDING TO THE OFFICIAL PLAT THEREOF LYING NORTHEASTERLY OF THE NORTHEASTERLY LINE OF THE STATE HIGHWAY CONVEYED TO THE STATE OF CALIFORNIA BY DEED RECORDED MARCH 24, 1967 IN BOOK 4037 PAGE 193, OF OFFICIAL RECORDS.

EXCEPT THE NORTHEAST QUARTER OF THE NORTHWEST QUARTER OF THE NORTHWEST QUARTER, THE NORTHEAST QUARTER OF THE NORTHWEST QUARTER, THE NORTHEAST QUARTER OF THE SOUTHEAST QUARTER OF THE NORTHWEST QUARTER, THE NORTHWEST QUARTER OF THE NORTHEAST QUARTER, THE NORTHEAST QUARTER OF THE NORTHEAST QUARTER AND THE NORTH HALF OF THE SOUTH HALF OF THE NORTHEAST QUARTER OF SAID SECTION.

ALSO EXCEPT ALL OIL, GAS AND OTHER HYDROCARBONS AND ALL OTHER MINERALS OF WHATEVER KIND OR CHARACTER (ALL HEREIN COLLECTIVELY CALLED "MINERALS") NOW KNOWN TO EXIST OR HEREAFTER DISCOVERED (IT BEING INTENDED THAT THE WORD "MINERALS" AS USED HEREIN SHALL BE DEFINED IN THE BROADEST SENSE OF THE WORD AND SHALL INCLUDE, BUT NOT BE LIMITED TO OIL, GAS, OTHER HYDROCARBONS AND ALL OTHER MINERAL SUBSTANCES AND PRODUCTS, BOTH METALLIC AND NON-METALLIC, SOLID, LIQUID, OR GASEOUS), WHICH ARE UPON, IN, UNDER OR MAY BE PRODUCED FROM SAID REAL PROPERTY ALL SALT WATER (WATER CONTAINING OVER 10,000 P.P.M. T.D.S.) WHICH IS IN, UNDER OR MAY BE PRODUCED FROM SAID REAL PROPERTY; TOGETHER WITH THE SPECIFIC . `

EXHIBIT A

Page 22 Order No. 696028

#### DESCRIPTION

RIGHTS ENUMERATED AND MADE A PART OF THEREIN, ALL AS RESERVED BY TENNECO WEST, INC., A DELAWARE CORPORATION, IN DEED RECORDED AUGUST 31, 1988 IN BOOK 6158 PAGE 1098, OF OFFICIAL RECORDS.

PARCEL 44: (KRGW-11 UNIT AUNIT A3)

ALL OF SECTION 32, TOWNSHIP 30 SOUTH, RANGE 26 EAST, MOUNT DIABLO MERIDIAN, IN THE UNINCORPORATED AREA OF THE COUNTY OF KERN, STATE OF CALIFORNIA, ACCORDING TO THE OFFICIAL PLAT THEREOF.

EXCEPT THE NORTH HALF OF THE NORTHWEST QUARTER, THE NORTH HALF OF THE SOUTH HALF OF THE NORTHWEST QUARTER, THE SOUTHWEST QUARTER OF THE NORTHWEST QUARTER OF THE NORTHEAST QUARTER, THE NORTH HALF OF THE NORTHWEST QUARTER OF THE NORTHEAST QUARTER AND THE NORTHWEST QUARTER OF THE NORTHEAST QUARTER OF THE NORTHEAST QUARTER OF SAID SECTION.

ALSO EXCEPT ALL OIL, GAS AND OTHER HYDROCARBONS AND ALL OTHER MINERALS OF WHATEVER KIND OR CHARACTER (ALL HEREIN COLLECTIVELY CALLED "MINERALS") NOW KNOWN TO EXIST OR HEREAFTER DISCOVERED (IT BEING INTENDED THAT THE WORD "MINERALS" AS USED HEREIN SHALL BE DEFINED IN THE BROADEST SENSE OF THE WORD AND SHALL INCLUDE, BUT NOT BE LIMITED TO OIL, GAS, OTHER HYDROCARBONS AND ALL OTHER MINERAL SUBSTANCES AND PRODUCTS, BOTH METALLIC AND NON-METALLIC, SOLID, LIQUID, OR GASEOUS), WHICH ARE UPON, IN, UNDER OR MAY BE PRODUCED FROM SAID REAL PROPERTY ALL SALT WATER (WATER CONTAINING OVER 10,000 P.P.M. T.D.S.) WHICH IS IN, UNDER OR MAY BE PRODUCED FROM SAID REAL PROPERTY; TOGETHER WITH THE SPECIFIC RIGHTS ENUMERATED AND MADE A PART OF THEREIN, ALL AS RESERVED BY TENNECO WEST, INC., A DELAWARE CORPORATION, IN DEED RECORDED AUGUST 31, 1988 IN BOOK 6158 PAGE 1098, OF OFFICIAL RECORDS.

PARCEL 45: (KRGW-11 UNIT A UNIT A4)

ALL OF SECTION 33, TOWNSHIP 30 SOUTH, RANGE 26 EAST, MOUNT DIABLO MERIDIAN, IN THE UNINCORPORATED AREA OF THE COUNTY OF KERN, STATE OF CALIFORNIA, ACCORDING TO THE OFFICIAL PLAT THEREOF.

EXCEPT ALL OIL, GAS AND OTHER HYDROCARBONS AND ALL OTHER MINERALS OF WHATEVER KIND OR CHARACTER (ALL HEREIN COLLECTIVELY CALLED "MINERALS") NOW KNOWN TO EXIST OR HEREAFTER DISCOVERED (IT BEING INTENDED THAT THE WORD "MINERALS" AS USED HEREIN SHALL BE DEFINED IN THE BROADEST SENSE OF THE WORD AND SHALL INCLUDE, BUT NOT BE LIMITED TO OIL, GAS, OTHER HYDROCARBONS AND ALL OTHER MINERAL SUBSTANCES AND PRODUCTS, BOTH METALLIC AND NON-METALLIC, SOLID, LIQUID, OR GASEOUS), WHICH ARE UPON, IN, UNDER OR MAY BE PRODUCED FROM SAID REAL PROPERTY ALL SALT WATER (WATER CONTAINING OVER 10,000 P.P.M. T.D.S.) WHICH IS IN, UNDER OR MAY BE PRODUCED FROM SAID REAL PROPERTY; TOGETHER WITH THE SPECIFIC RIGHTS ENUMERATED AND MADE A PART OF THEREIN, ALL AS RESERVED BY TENNECO WEST, INC., A DELAWARE CORPORATION, IN DEED RECORDED AUGUST 31, 1988 IN BOOK 6158 PAGE 1098, OF OFFICIAL RECORDS.

PARCEL 46: (KRGW-13 UNIT A)

THAT PORTION OF SECTION 25, TOWNSHIP 30 SOUTH, RANGE 25 EAST, MOUNT DIABLO MERIDIAN, IN THE UNINCORPORATED AREA OF THE COUNTY OF KERN, STATE OF CALIFORNIA, ACCORDING TO THE OFFICIAL PLAT THEREOF, LYING NORTHEASTERLY OF THE NORTHEASTERLY LINE OF THE STATE HIGHWAY CONVEYED TO THE STATE OF CALIFORNIA BY DEED RECORDED

et .

,ĩ

Page

23

Order No. 696028

# EXHIBIT A

#### DESCRIPTION

MARCH 24, 1967 IN BOOK 4037 PAGE 193, OF OFFICIAL RECORDS.

EXCEPT THE NORTHEAST QUARTER; THE NORTHEAST QUARTER OF THE SOUTHEAST QUARTER; THE NORTHEAST QUARTER OF THE NORTHWEST QUARTER OF THE SOUTHEAST QUARTER; AND THE NORTHEAST QUARTER OF THE SOUTHEAST QUARTER OF THE SOUTHEAST QUARTER OF SAID SECTION.

ALSO EXCEPT ALL OIL, GAS AND OTHER HYDROCARBONS AND ALL OTHER MINERALS OF WHATEVER KIND OR CHARACTER (ALL HEREIN COLLECTIVELY CALLED "MINERALS") NOW KNOWN TO EXIST OR HEREAFTER DISCOVERED (IT BEING INTENDED THAT THE WORD "MINERALS" AS USED HEREIN SHALL BE DEFINED IN THE BROADEST SENSE OF THE WORD AND SHALL INCLUDE, BUT NOT BE LIMITED TO OIL, GAS, OTHER HYDROCARBONS AND ALL OTHER MINERAL SUBSTANCES AND PRODUCTS, BOTH METALLIC AND NON-METALLIC, SOLID, LIQUID, OR GASEOUS), WHICH ARE UPON, IN, UNDER OR MAY BE PRODUCED FROM SAID REAL PROPERTY ALL SALT WATER (WATER CONTAINING OVER 10,000 P.P.M. T.D.S.) WHICH IS IN, UNDER OR MAY BE PRODUCED FROM SAID REAL PROPERTY; TOGETHER WITH THE SPECIFIC RIGHTS ENUMERATED AND MADE A PART OF THEREIN, ALL AS RESERVED BY TENNECO WEST, INC., A DELAWARE CORPORATION, IN DEED RECORDED AUGUST 31, 1988 IN BOOK 6158 PAGE 1098, OF OFFICIAL RECORDS.

PARCEL 47: (KRGW-13 UNIT B)

THAT PORTION OF SECTION 36, TOWNSHIP 30 SOUTH, RANGE 25 EAST, MOUNT DIABLO MERIDIAN, IN THE UNINCORPORATED AREA OF THE COUNTY OF KERN, STATE OF CALIFORNIA, ACCORDING TO THE OFFICIAL PLAT THEREOF, LYING NORTHEASTERLY OF THE NORTHEASTERLY LINE OF THE STATE HIGHWAY CONVEYED TO THE STATE OF CALIFORNIA BY DEED RECORDED MARCH 24, 1967 IN BOOK 4037 PAGE 193, OF OFFICIAL RECORDS.

EXCEPT ALL OIL, GAS AND OTHER HYDROCARBONS AND ALL OTHER MINERALS OF WHATEVER KIND OR CHARACTER (ALL HEREIN COLLECTIVELY CALLED "MINERALS") NOW KNOWN TO EXIST OR HEREAFTER DISCOVERED (IT BEING INTENDED THAT THE WORD "MINERALS" AS USED HEREIN SHALL BE DEFINED IN THE BROADEST SENSE OF THE WORD AND SHALL INCLUDE, BUT NOT BE LIMITED TO OIL, GAS, OTHER HYDROCARBONS AND ALL OTHER MINERAL SUBSTANCES AND PRODUCTS, BOTH METALLIC AND NON-METALLIC, SOLID, LIQUID, OR GASEOUS), WHICH ARE UPON, IN, UNDER OR MAY BE PRODUCED FROM SAID REAL PROPERTY ALL SALT WATER (WATER CONTAINING OVER 10,000 P.P.M. T.D.S.) WHICH IS IN, UNDER OR MAY BE PRODUCED FROM SAID REAL PROPERTY; TOGETHER WITH THE SPECIFIC RIGHTS ENUMERATED AND MADE A PART OF THEREIN, ALL AS RESERVED BY TENNECO WEST, INC., A DELAWARE CORPORATION, IN DEED RECORDED AUGUST 31, 1988 IN BOOK 6158 PAGE 1098, OF OFFICIAL RECORDS.

PARCEL 48: (KRGW-15 UNIT A UNIT A1)

THAT PORTION OF SECTION 24, TOWNSHIP 30 SOUTH, RANGE 25 EAST, MOUNT DIABLO MERIDIAN, IN THE UNINCORPORATED AREA OF THE COUNTY OF KERN, STATE OF CALIFORNIA, ACCORDING TO THE OFFICIAL PLAT THEREOF, LYING SOUTHERLY ON A LINE DESCRIBED AS FOLLOWS:

BEGINNING AT A POINT ON THE EAST LINE OF SAID SECTION 24, DISTANT THEREON SOUTH O0° 22' 38" EAST, 1526.351 FEET FROM THE NORTHEAST CORNER THEREOF, WHICH POINT LIES ON THE NORTHERLY BOUNDARY LINE OF THE KERN RIVER CANAL RIGHT OF WAY, AS HEREINAFTER DESCRIBED; THENCE ALONG SAID NORTHERLY BOUNDARY LINE, SOUTH 82° 29' 42" WEST, 1202.846 FEET TO THE WESTERLY TERMINUS OF THE CONCRETE LINED SECTION OF SAID CANAL; THENCE SOUTH 07° 30' 18" EAST, 100.00 FEET; THENCE ALONG THE SOUTHERLY BOUNDARY OF THE EARTHEN SECTION OF SAID CANAL, SOUTH 82° 29' 42" WEST, · ·

# EXHIBIT A

Page 24 Order No. 696028

. 1

#### DESCRIPTION

2181.995 FEET; THENCE, LEAVING SAID BOUNDARY SOUTH 39° 25' 12" WEST, 876.787 FEET; THENCE SOUTH 77° 55' 12" WEST, 1400.00 FEET, MORE OR LESS, TO A POINT ON THE WEST LINE OF SAID SECTION 24, DISTANT THEREON 340.00 FEET SOUTHERLY OF THE WEST ONE-QUARTER CORNER THEREOF.

EXCEPT THAT PORTION OF SAID SECTION GRANTED TO THE STATE OF CALIFORNIA, FOR FREEWAY PURPOSES, BY DEED RECORDED MARCH 24, 1967 IN BOOK 4037 PAGE 193 OF OFFICIAL RECORDS, MORE PARTICULARLY DESCRIBED THEREIN.

ALSO EXCEPT ANY PORTION THEREOF LYING NORTHERLY OF THE SOUTHERLY LINE OF THE KERN RIVER CANAL.

ALSO EXCEPT THE SOUTHEAST QUARTER OF THE SOUTHEAST QUARTER AND THE SOUTHEAST QUARTER OF THE SOUTHWEST QUARTER OF THE SOUTHEAST QUARTER OF SAID SECTION 24.

ALSO EXCEPT ALL OIL, GAS AND OTHER HYDROCARBONS AND ALL OTHER MINERALS OF WHATEVER KIND OR CHARACTER (ALL HEREIN COLLECTIVELY CALLED "MINERALS") NOW KNOWN TO EXIST OR HEREAFTER DISCOVERED (IT BEING INTENDED THAT THE WORD "MINERALS" AS USED HEREIN SHALL BE DEFINED IN THE BROADEST SENSE OF THE WORD AND SHALL INCLUDE, BUT NOT BE LIMITED TO OIL, GAS, OTHER HYDROCARBONS AND ALL OTHER MINERAL SUBSTANCES AND PRODUCTS, BOTH METALLIC AND NON-METALLIC, SOLID, LIQUID, OR GASEOUS), WHICH ARE UPON, IN, UNDER OR MAY BE PRODUCED FROM SAID REAL PROPERTY ALL SALT WATER (WATER CONTAINING OVER 10,000 P.P.M. T.D.S.) WHICH IS IN, UNDER OR MAY BE PRODUCED FROM SAID REAL PROPERTY; TOGETHER WITH THE SPECIFIC RIGHTS ENUMERATED AND MADE A PART OF THEREIN, ALL AS RESERVED BY TENNECO WEST, INC., A DELAWARE CORPORATION, IN DEED RECORDED AUGUST 31, 1988 IN BOOK 6158 PAGE 1098, OF OFFICIAL RECORDS.

PARCEL 49: (KRGW-15 UNIT A UNIT A3)

ALL THAT PORTION OF SECTION 19, TOWNSHIP 30 SOUTH, RANGE 26 EAST, MOUNT DIABLO MERIDIAN, IN THE UNINCORPORATED AREA OF THE COUNTY OF KERN, STATE OF CALIFORNIA, ACCORDING TO THE OFFICIAL PLAT THEREOF, LYING SOUTHERLY OF THE SOUTHERLY LINE OF THE KERN RIVER CANAL AS SAID CANAL IS DESCRIBED IN DEED RECORDED DECEMBER 30, 1976 IN BOOK 4999 PAGE 431 OF OFFICIAL RECORDS.

EXCEPT THE SOUTH HALF OF THE SOUTH HALF OF THE SOUTH HALF AND THE NORTHWEST QUARTER OF THE SOUTHWEST QUARTER OF THE SOUTHWEST QUARTER OF SAID SECTION 19.

ALSO EXCEPT ALL OIL, GAS AND OTHER HYDROCARBONS AND ALL OTHER MINERALS OF WHATEVER KIND OR CHARACTER (ALL HEREIN COLLECTIVELY CALLED "MINERALS") NOW KNOWN TO EXIST OR HEREAFTER DISCOVERED (IT BEING INTENDED THAT THE WORD "MINERALS" AS USED HEREIN SHALL BE DEFINED IN THE BROADEST SENSE OF THE WORD AND SHALL INCLUDE, BUT NOT BE LIMITED TO OIL, GAS, OTHER HYDROCARBONS AND ALL OTHER MINERAL SUBSTANCES AND PRODUCTS, BOTH METALLIC AND NON-METALLIC, SOLID, LIQUID, OR GASEOUS), WHICH ARE UPON, IN, UNDER OR MAY BE PRODUCED FROM SAID REAL PROPERTY ALL SALT WATER (WATER CONTAINING OVER 10,000 P.P.M. T.D.S.) WHICH IS IN, UNDER OR MAY BE PRODUCED FROM SAID REAL PROPERTY; TOGETHER WITH THE SPECIFIC RIGHTS ENUMERATED AND MADE A PART OF THEREIN, ALL AS RESERVED BY TENNECO WEST, INC., A DELAWARE CORPORATION, IN DEED RECORDED AUGUST 31, 1988 IN BOOK 6158 PAGE 1098, OF OFFICIAL RECORDS.

PARCEL 50: (KRGW-15 UNIT A UNIT A4)

ALL THAT PORTION OF SECTION 20, TOWNSHIP 30 SOUTH, RANGE 26 EAST, MOUNT DIABLO

.

۰,۱

# EXHIBIT A

Page 25 Order No. 696028

#### DESCRIPTION

MERIDIAN, IN THE UNINCORPORATED AREA OF THE COUNTY OF KERN, STATE OF CALIFORNIA, ACCORDING TO THE OFFICIAL PLAT THEREOF, LYING SOUTHERLY OF THE SOUTHERLY LINE OF THE KERN RIVER CANAL AS SAID CANAL IS DESCRIBED IN DEED RECORDED DECEMBER 30, 1976 IN BOOK 4999 PAGE 431 OF OFFICIAL RECORDS.

EXCEPT THE SOUTH HALF OF THE SOUTHEAST QUARTER, THE SOUTHEAST QUARTER OF THE NORTHWEST QUARTER OF THE SOUTHEAST QUARTER, THE SOUTH HALF OF THE SOUTH HALF OF THE SOUTH HALF OF THE SOUTH HALF OF THE SOUTHWEST QUARTER, THE NORTH HALF OF THE SOUTHEAST QUARTER OF THE SOUTHWEST QUARTER OF THE SOUTHWEST QUARTER OF THE SOUTHWEST OF SAID SECTION 20.

ALSO EXCEPT ALL OIL, GAS AND OTHER HYDROCARBONS AND ALL OTHER MINERALS OF WHATEVER KIND OR CHARACTER (ALL HEREIN COLLECTIVELY CALLED "MINERALS") NOW KNOWN TO EXIST OR HEREAFTER DISCOVERED (IT BEING INTENDED THAT THE WORD "MINERALS" AS USED HEREIN SHALL BE DEFINED IN THE BROADEST SENSE OF THE WORD AND SHALL INCLUDE, BUT NOT BE LIMITED TO OIL, GAS, OTHER HYDROCARBONS AND ALL OTHER MINERAL SUBSTANCES AND PRODUCTS, BOTH METALLIC AND NON-METALLIC, SOLID, LIQUID, OR GASEOUS), WHICH ARE UPON, IN, UNDER OR MAY BE PRODUCED FROM SAID REAL PROPERTY ALL SALT WATER (WATER CONTAINING OVER 10,000 P.P.M. T.D.S.) WHICH IS IN, UNDER OR MAY BE PRODUCED FROM SAID REAL PROPERTY; TOGETHER WITH THE SPECIFIC RIGHTS ENUMERATED AND MADE A PART OF THEREIN, ALL AS RESERVED BY TENNECO WEST, INC., A DELAWARE CORPORATION, IN DEED RECORDED AUGUST 31, 1988 IN BOOK 6158 PAGE 1098, OF OFFICIAL RECORDS.

PARCEL 51: (KRGW 15 UNIT A UNIT A2

ALL THAT PORTION OF SECTION 17, TOWNSHIP 30 SOUTH, RANGE 26 EAST, MOUNT DIABLO MERIDIAN, IN THE UNINCORPORATED AREA OF THE COUNTY OF KERN, STATE OF CALIFORNIA, ACCORDING TO THE OFFICIAL PLAT THEREOF, LYING SOUTHERLY OF THE SOUTHERLY LINE OF THE KERN RIVER CANAL AS SAID CANAL IS DESCRIBED IN GRANT DEED RECORDED DECEMBER 30, 1976 IN BOOK 4999 PAGE 431 OF OFFICIAL RECORDS.

EXCEPT ALL OIL, GAS AND OTHER HYDROCARBONS AND ALL OTHER MINERALS OF WHATEVER KIND OR CHARACTER (ALL HEREIN COLLECTIVELY CALLED "MINERALS") NOW KNOWN TO EXIST OR HEREAFTER DISCOVERED (IT BEING INTENDED THAT THE WORD "MINERALS" AS USED HEREIN SHALL BE DEFINED IN THE BROADEST SENSE OF THE WORD AND SHALL INCLUDE, BUT NOT BE LIMITED TO OIL, GAS, OTHER HYDROCARBONS AND ALL OTHER MINERAL SUBSTANCES AND PRODUCTS, BOTH METALLIC AND NON-METALLIC, SOLID, LIQUID, OR GASEOUS), WHICH ARE UPON, IN, UNDER OR MAY BE PRODUCED FROM SAID REAL PROPERTY ALL SALT WATER (WATER CONTAINING OVER 10,000 P.P.M. T.D.S.) WHICH IS IN, UNDER OR MAY BE PRODUCED FROM SAID REAL PROPERTY; TOGETHER WITH THE SPECIFIC RIGHTS ENUMERATED AND MADE A PART OF THEREIN, ALL AS RESERVED BY TENNECO WEST, INC., A DELAWARE CORPORATION, IN DEED RECORDED AUGUST 31, 1988 IN BOOK 6158 PAGE 1098, OF OFFICIAL RECORDS.

PARCEL 52: (KRGW-17 UNIT A UNIT A1)

SECTION 13, TOWNSHIP 30 SOUTH, RANGE 25 EAST, MOUNT DIABLO MERIDIAN, IN THE UNINCORPORATED AREA OF THE COUNTY OF KERN, STATE OF CALIFORNIA, ACCORDING TO THE OFFICIAL PLAT THEREOF.

EXCEPT THE SOUTH HALF OF THE SOUTHEAST QUARTER OF SAID SECTION 13.

ALSO EXCEPT THE SOUTH 1000 FEET OF THE WEST 1000 FEET OF THE SOUTHWEST QUARTER

. i

EXHIBIT A

Page 26 Order No. 696028

#### DESCRIPTION

OF THE NORTHWEST QUARTER OF SAID SECTION 13, CONTAINING AN AREA, AFTER SAID EXCEPTION, OF 540 ACRES, MORE OR LESS.

ALSO EXCEPT ALL OIL, GAS AND OTHER HYDROCARBONS AND ALL OTHER MINERALS OF WHATEVER KIND OR CHARACTER (ALL HEREIN COLLECTIVELY CALLED "MINERALS") NOW KNOWN TO EXIST OR HEREAFTER DISCOVERED (IT BEING INTENDED THAT THE WORD "MINERALS" AS USED HEREIN SHALL BE DEFINED IN THE BROADEST SENSE OF THE WORD AND SHALL INCLUDE, BUT NOT BE LIMITED TO OIL, GAS, OTHER HYDROCARBONS AND ALL OTHER MINERAL SUBSTANCES AND PRODUCTS, BOTH METALLIC AND NON-METALLIC, SOLID, LIQUID, OR GASEOUS), WHICH ARE UPON, IN, UNDER OR MAY BE PRODUCED FROM SAID REAL PROPERTY ALL SALT WATER (WATER CONTAINING OVER 10,000 P.P.M. T.D.S.) WHICH IS IN, UNDER OR MAY BE PRODUCED FROM SAID REAL PROPERTY; TOGETHER WITH THE SPECIFIC RIGHTS ENUMERATED AND MADE A PART OF THEREIN, ALL AS RESERVED BY TENNECO WEST, INC., A DELAWARE CORPORATION, IN DEED RECORDED AUGUST 31, 1988 IN BOOK 6158 PAGE 1098, OF OFFICIAL RECORDS.

PARCEL 53: (KRGW 17 UNIT A UNIT A2)

THE NORTHWEST QUARTER OF THE NORTHWEST QUARTER, AND THE WEST HALF OF THE WEST HALF OF THE NORTHEAST QUARTER OF THE NORTHWEST QUARTER OF SECTION 24, TOWNSHIP 30 SOUTH, RANGE 25 EAST, MOUNT DIABLO MERIDIAN, IN THE UNINCORPORATED AREA OF THE COUNTY OF KERN, STATE OF CALIFORNIA, ACCORDING TO THE OFFICIAL PLAT THEREOF, CONTAINING AN AREA OF 50 ACRES, MORE OR LESS.

EXCEPT ALL OIL, GAS AND OTHER HYDROCARBONS AND ALL OTHER MINERALS OF WHATEVER KIND OR CHARACTER (ALL HEREIN COLLECTIVELY CALLED "MINERALS") NOW KNOWN TO EXIST OR HEREAFTER DISCOVERED (IT BEING INTENDED THAT THE WORD "MINERALS" AS USED HEREIN SHALL BE DEFINED IN THE BROADEST SENSE OF THE WORD AND SHALL INCLUDE, BUT NOT BE LIMITED TO OIL, GAS, OTHER HYDROCARBONS AND ALL OTHER MINERAL SUBSTANCES AND PRODUCTS, BOTH METALLIC AND NON-METALLIC, SOLID, LIQUID, OR GASEOUS), WHICH ARE UPON, IN, UNDER OR MAY BE PRODUCED FROM SAID REAL PROPERTY ALL SALT WATER (WATER CONTAINING OVER 10,000 P.P.M. T.D.S.) WHICH IS IN, UNDER OR MAY BE PRODUCED FROM SAID REAL PROPERTY; TOGETHER WITH THE SPECIFIC RIGHTS ENUMERATED AND MADE A PART OF THEREIN, ALL AS RESERVED BY TENNECO WEST, INC., A DELAWARE CORPORATION, IN DEED RECORDED AUGUST 31, 1988 IN BOOK 6158 PAGE 1098, OF OFFICIAL RECORDS.

PARCEL 54: (KRGW-17 UNIT A UNIT A3)

THE NORTH HALF OF SECTION 18, TOWNSHIP 30 SOUTH, RANGE 26 EAST, MOUNT DIABLO MERIDIAN, IN THE UNINCORPORATED AREA OF THE COUNTY OF KERN, STATE OF CALIFORNIA, ACCORDING TO THE OFFICIAL PLAT THEREOF.

EXCEPT THEREFROM THE EASTERLY 1700 FEET OF THE SOUTH HALF OF THE SOUTH HALF OF THE NORTHWEST QUARTER; THE SOUTH HALF OF THE SOUTH HALF OF THE NORTHEAST . QUARTER; THE EASTERLY 900 FEET OF THE NORTHEAST QUARTER OF THE NORTHEAST QUARTER; AND THE EASTERLY 900 FEET OF THE NORTH HALF OF THE SOUTHEAST QUARTER OF THE NORTHEAST QUARTER OF SAID SECTION 18, CONTAINING AN AREA, AFTER SAID EXCEPTION, OF 222 ACRES, MORE OR LESS.

ALSO EXCEPT ALL OIL, GAS AND OTHER HYDROCARBONS AND ALL OTHER MINERALS OF WHATEVER KIND OR CHARACTER (ALL HEREIN COLLECTIVELY CALLED "MINERALS") NOW KNOWN TO EXIST OR HEREAFTER DISCOVERED (IT BEING INTENDED THAT THE WORD "MINERALS" AS USED HEREIN SHALL BE DEFINED IN THE BROADEST SENSE OF THE WORD AND SHALL INCLUDE, BUT NOT BE LIMITED TO OIL, GAS, OTHER HYDROCARBONS AND ALL OTHER ĩ,

# EXHIBIT A

Page 27 Order No. 696028

#### DESCRIPTION

MINERAL SUBSTANCES AND PRODUCTS, BOTH METALLIC AND NON-METALLIC, SOLID, LIQUID, OR GASEOUS), WHICH ARE UPON, IN, UNDER OR MAY BE PRODUCED FROM SAID REAL PROPERTY ALL SALT WATER (WATER CONTAINING OVER 10,000 P.P.M. T.D.S.) WHICH IS IN, UNDER OR MAY BE PRODUCED FROM SAID REAL PROPERTY; TOGETHER WITH THE SPECIFIC RIGHTS ENUMERATED AND MADE A PART OF THEREIN, ALL AS RESERVED BY TENNECO WEST, INC., A DELAWARE CORPORATION, IN DEED RECORDED AUGUST 31, 1988 IN BOOK 6158 PAGE 1098, OF OFFICIAL RECORDS.

PARCEL 55: (KRGW-19 UNIT A UNIT A1 AND UNIT B)

THE SOUTH HALF OF SECTION 1, TOWNSHIP 30 SOUTH, RANGE 25 EAST, MOUNT DIABLO MERIDIAN, IN THE UNINCORPORATED AREA OF THE COUNTY OF KERN, STATE OF CALIFORNIA, ACCORDING TO THE OFFICIAL PLAT THEREOF.

EXCEPT THAT PORTION CONVEYED TO THE KERN COUNTY WATER AGENCY, A POLITICAL SUBDIVISION OF THE STATE OF CALIFORNIA, FOR THE CROSS-VALLEY CANAL BY FINAL ORDER OF CONDEMNATION, SUPERIOR COURT, KERN COUNTY, CASE NUMBER 126302, A CERTIFIED COPY THEREOF WAS RECORDED DECEMBER 1, 1981 IN BOOK 5421 PAGE 1531 OF OFFICIAL RECORDS.

ALSO EXCEPT ALL OIL, GAS AND OTHER HYDROCARBONS AND ALL OTHER MINERALS OF WHATEVER KIND OR CHARACTER (ALL HEREIN COLLECTIVELY CALLED "MINERALS") NOW KNOWN TO EXIST OR HEREAFTER DISCOVERED (IT BEING INTENDED THAT THE WORD "MINERALS" AS USED HEREIN SHALL BE DEFINED IN THE BROADEST SENSE OF THE WORD AND SHALL INCLUDE, BUT NOT BE LIMITED TO OIL, GAS, OTHER HYDROCARBONS AND ALL OTHER MINERAL SUBSTANCES AND PRODUCTS, BOTH METALLIC AND NON-METALLIC, SOLID, LIQUID, OR GASEOUS), WHICH ARE UPON, IN, UNDER OR MAY BE PRODUCED FROM SAID REAL PROPERTY ALL SALT WATER (WATER CONTAINING OVER 10,000 P.P.M. T.D.S.) WHICH IS IN, UNDER OR MAY BE PRODUCED FROM SAID REAL PROPERTY; TOGETHER WITH THE SPECIFIC RIGHTS ENUMERATED AND MADE A PART OF THEREIN, ALL AS RESERVED BY TENNECO WEST, INC., A DELAWARE CORPORATION, IN DEED RECORDED AUGUST 31, 1988 IN BOOK 6158 PAGE 1098, OF OFFICIAL RECORDS.

PARCEL 56: (KRGW-19 UNIT A UNIT A2)

SECTION 12, TOWNSHIP 30 SOUTH, RANGE 25 EAST, MOUNT DIABLO MERIDIAN, IN THE UNINCORPORATED AREA OF THE COUNTY OF KERN, STATE OF CALIFORNIA, ACCORDING TO THE OFFICIAL PLAT THEREOF.

EXCEPT THE SOUTH HALF OF THE SOUTHWEST QUARTER OF SAID SECTION, CONTAINING AN AREA, AFTER SAID EXCEPTION, OF 561 ACRES, MORE OR LESS.

ALSO EXCEPT ALL OIL, GAS AND OTHER HYDROCARBONS AND ALL OTHER MINERALS OF WHATEVER KIND OR CHARACTER (ALL HEREIN COLLECTIVELY CALLED "MINERALS") NOW KNOWN TO EXIST OR HEREAFTER DISCOVERED (IT BEING INTENDED THAT THE WORD "MINERALS" AS USED HEREIN SHALL BE DEFINED IN THE BROADEST SENSE OF THE WORD AND SHALL INCLUDE, BUT NOT BE LIMITED TO OIL, GAS, OTHER HYDROCARBONS AND ALL OTHER MINERAL SUBSTANCES AND PRODUCTS, BOTH METALLIC AND NON-METALLIC, SOLID, LIQUID, OR GASEOUS), WHICH ARE UPON, IN, UNDER OR MAY BE PRODUCED FROM SAID REAL PROPERTY ALL SALT WATER (WATER CONTAINING OVER 10,000 P.P.M. T.D.S.) WHICH IS IN, UNDER OR MAY BE PRODUCED FROM SAID REAL PROPERTY; TOGETHER WITH THE SPECIFIC RIGHTS ENUMERATED AND MADE A PART OF THEREIN, ALL AS RESERVED BY TENNECO WEST, INC., A DELAWARE CORPORATION, IN DEED RECORDED AUGUST 31, 1988 IN BOOK 6158 PAGE 1098, OF OFFICIAL RECORDS. í,

EXHIBIT A

#### DESCRIPTION

Page 28 DESC Order No. 696028 PARCEL 57: (KRGW-19 UNIT A UNIT A3)

THAT PORTION OF SECTION 7, TOWNSHIP 30 SOUTH, RANGE 26 EAST, MOUNT DIABLO MERIDIAN, IN THE UNINCORPORATED AREA OF THE COUNTY OF KERN, STATE OF CALIFORNIA, ACCORDING TO THE OFFICIAL PLAT THEREOF, LYING SOUTHWESTERLY OF THE SOUTHWESTERLY LINE OF THE SOUTHERN PACIFIC RAILROAD ASPHALTO BRANCH, AS GRANTED TO SOUTHERN PACIFIC RAILROAD COMPANY, A CORPORATION, BY DEED RECORDED OCTOBER 21, 1893 IN BOOK 47 PAGE 356 OF DEEDS, RECORDS OF SAID COUNTY.

EXCEPT ALL OIL, GAS AND OTHER HYDROCARBONS AND ALL OTHER MINERALS OF WHATEVER KIND OR CHARACTER (ALL HEREIN COLLECTIVELY CALLED "MINERALS") NOW KNOWN TO EXIST OR HEREAFTER DISCOVERED (IT BEING INTENDED THAT THE WORD "MINERALS" AS USED HEREIN SHALL BE DEFINED IN THE BROADEST SENSE OF THE WORD AND SHALL INCLUDE, BUT NOT BE LIMITED TO OIL, GAS, OTHER HYDROCARBONS AND ALL OTHER MINERAL SUBSTANCES AND PRODUCTS, BOTH METALLIC AND NON-METALLIC, SOLID, LIQUID, OR GASEOUS), WHICH ARE UPON, IN, UNDER OR MAY BE PRODUCED FROM SAID REAL PROPERTY ALL SALT WATER (WATER CONTAINING OVER 10,000 P.P.M. T.D.S.) WHICH IS IN, UNDER OR MAY BE PRODUCED FROM SAID REAL PROPERTY; TOGETHER WITH THE SPECIFIC RIGHTS ENUMERATED AND MADE A PART OF THEREIN, ALL AS RESERVED BY TENNECO WEST, INC., A DELAWARE CORPORATION, IN DEED RECORDED AUGUST 31, 1988 IN BOOK 6158 PAGE 1098, OF OFFICIAL RECORDS.

PARCEL 58: (KRGW-30 UNIT A AND UNIT B)

THAT PORTION OF THE SOUTH HALF OF SECTION 6, TOWNSHIP 30 SOUTH, RANGE 26 EAST, MOUNT DIABLO MERIDIAN, IN THE UNINCORPORATED AREA OF THE COUNTY OF KERN, STATE OF CALIFORNIA, ACCORDING TO THE OFFICIAL PLAT THEREOF, LYING SOUTHWESTERLY OF THE SOUTHWESTERLY LINE OF THE SOUTHERN PACIFIC ASPHALTO BRANCH AS GRANTED TO THE SOUTHERN PACIFIC RAILROAD COMPANY, A CORPORATION, BY DEED RECORDED OCTOBER 21, 1893 IN BOOK 47 PAGE 356 OF DEEDS.

EXCEPT THAT PORTION CONVEYED TO THE KERN COUNTY WATER AGENCY, A POLITICAL SUBDIVISION OF THE STATE OF CALIFORNIA, FOR THE CROSS-VALLEY CANAL BY FINAL ORDER OF CONDEMNATION, SUPERIOR COURT, KERN COUNTY, CASE NUMBER 126302, A CERTIFIED COPY THEREOF WAS RECORDED DECEMBER 1, 1981 IN BOOK 5421 PAGE 1531 OF OFFICIAL RECORDS.

ALSO EXCEPT ALL OIL, GAS AND OTHER HYDROCARBONS AND ALL OTHER MINERALS OF WHATEVER KIND OR CHARACTER (ALL HEREIN COLLECTIVELY CALLED "MINERALS") NOW KNOWN TO EXIST OR HEREAFTER DISCOVERED (IT BEING INTENDED THAT THE WORD "MINERALS" AS USED HEREIN SHALL BE DEFINED IN THE BROADEST SENSE OF THE WORD AND SHALL INCLUDE, BUT NOT BE LIMITED TO OIL, GAS, OTHER HYDROCARBONS AND ALL OTHER MINERAL SUBSTANCES AND PRODUCTS, BOTH METALLIC AND NON-METALLIC, SOLID, LIQUID, OR GASEOUS), WHICH ARE UPON, IN, UNDER OR MAY BE PRODUCED FROM SAID REAL PROPERTY ALL SALT WATER (WATER CONTAINING OVER 10,000 P.P.M. T.D.S.) WHICH IS IN, UNDER OR MAY BE PRODUCED FROM SAID REAL PROPERTY; TOGETHER WITH THE SPECIFIC RIGHTS ENUMERATED AND MADE A PART OF THEREIN, ALL AS RESERVED BY TENNECO WEST, INC., A DELAWARE CORPORATION, IN DEED RECORDED AUGUST 31, 1988 IN BOOK 6158 PAGE 1098, OF OFFICIAL RECORDS.

PARCEL 59: (KWB-4-B)

THE SOUTH 1000 FEET OF THE WEST 1000 FEET OF THE SOUTHWEST QUARTER OF THE NORTHWEST QUARTER OF SECTION 13, TOWNSHIP 30 SOUTH, RANGE 25 EAST, MOUNT DIABLO MERIDIAN, ACCORDING TO THE OFFICIAL PLAT THEREOF.

а. 7 л <sup>а</sup>

EXHIBIT A

DESCRIPTION

Page 29 Order No. 696028

PARCEL 60: (KWB-5-A)

UNIT A

THE NORTH 385 FEET OF THE WEST 415 FEET OF SECTION 14, TOWNSHIP 30 SOUTH, RANGE 25 EAST, MOUNT DIABLO MERIDIAN, ACCORDING TO THE OFFICIAL PLAT THEREOF, CONTAINING AN AREA OF 3.67 ACRES, MORE OR LESS.

UNIT B

THAT PORTION OF THE EAST 5000 FEET OF THE NORTH HALF OF SECTION 1, TOWNSHIP 30 SOUTH, RANGE 25 EAST, MOUNT DIABLO MERIDIAN, ACCORDING TO THE OFFICIAL PLAT THEREOF, LYING SOUTHERLY OF THE NORTHERLY LINE OF THE PIONEER CANAL EASEMENT AS DESCRIBED IN PARCEL C, P-O CANAL EASEMENT DEED, RECORDED DECEMBER 6, 1978 IN BOOK 5159 PAGE 2217, OFFICIAL RECORDS OF SAID COUNTY.

UNIT C

THAT PORTION OF THE NORTHWEST QUARTER OF SECTION 6, TOWNSHIP 30 SOUTH, RANGE 26 EAST, MOUNT DIABLO MERIDIAN, ACCORDING TO THE OFFICIAL PLAT THEREOF, LYING SOUTHERLY OF THE NORTHERLY LINE OF THE PIONEER CANAL EASEMENT AS DESCRIBED IN PARCEL C, P-O CANAL EASEMENT DEED, RECORDED DECEMBER 6, 1978 IN BOOK 5159 PAGE 2217, OFFICIAL RECORDS OF SAID COUNTY.

EXCEPTING THEREFROM THAT PORTION OF SAID NORTHWEST QUARTER LYING NORTHEASTERLY OF THE SOUTHWESTERLY PROPERTY LINE OF THE SOUTHERN PACIFIC RAILROAD ASPHALTO BRANCH, AS GRANTED TO THE SOUTHERN PACIFIC RAILROAD COMPANY, A CORPORATION, BY DEED RECORDED OCTOBER 21, 1893, IN BOOK 47 PAGE 356 OF DEEDS, RECORDS OF SAID COUNTY.

UNIT D

THE SOUTH 1176.00 FEET OF THE WEST 165.00 FEET OF THE NORTHWEST QUARTER OF SECTION 1, TOWNSHIP 30 SOUTH, RANGE 25 EAST, MOUNT DIABLO MERIDIAN, ACCORDING TO THE OFFICIAL PLAT THEREOF.

PARCEL 61: (KRGW-29)

UNIT A

THAT PORTION OF THE WEST HALF OF THE WEST HALF OF SECTION 8, TOWNSHIP 30 SOUTH, RANGE 26 EAST, MOUNT DIABLO MERIDIAN, ACCORDING TO THE OFFICIAL PLAT THEREOF, LYING SOUTHERLY OF THE SOUTHWESTERLY PROPERTY LINE OF THE SOUTHERN PACIFIC RAILROAD ASPHALTO BRANCH, AS SAID RAILROAD IS DESCRIBED IN DEED RECORDED OCTOBER 21, 1893 IN BOOK 47 PAGE 356 OF DEEDS, RECORDS OF KERN COUNTY.

EXCEPTING THEREFROM THE SOUTHERLY 820 FEET OF THE SOUTHWEST QUARTER OF THE SOUTHWEST QUARTER OF SAID SECTION 8, AS GRANTED TO THE CITY OF BAKERSFIELD, A MUNICIPAL CORPORATION, BY DEED RECORDED DECEMBER 30, 1976 IN BOOK 4999 PAGE 436, OF OFFICIAL RECORDS.

SUBJECT TO ALL EXCEPTIONS, RESERVATIONS, TERMS, CONDITIONS, COVENANTS, AND RESTRICTIONS CONTAINED AND RECITED IN THAT CERTAIN OIL, GAS, AND/OR MINERAL INTEREST ASSIGNMENT AND CONVEYANCE FROM TENNECO WEST, INC., TO TENNECO OIL

\* 71 \*

# EXHIBIT A

#### DESCRIPTION

Page 30 Order No. 696028

COMPANY, RECORDED NOVEMBER 18, 1988 IN BOOK 6183 PAGE 1167 OF OFFICIAL RECORDS OF SAID COUNTY.

EXCEPTING AND RESERVING THEREFROM A PERPETUAL EASEMENT AND RIGHT OF WAY TO CONSTRUCT, OPERATE AND MAINTAIN A STATE HIGHWAY OVER, THROUGH AND ACROSS THOSE PORTIONS OF THE HEREINABOVE DESCRIBED SECTIONS 1, 11, 12, 13, 14, 23, 24, 25, 35 AND 36, TOWNSHIP 30 SOUTH, RANGE 25 EAST, MOUNT DIABLO MERIDIAN, ACCORDING TO THE OFFICIAL PLAT THEREOF, INCLUDED WITHIN THE LINES OF THE PARCELS OF LAND DESCRIBED IN DEED TO THE STATE OF CALIFORNIA, RECORDED DECEMBER 15, 1934 IN BOOK 547, PAGE 56; RECORDED AUGUST 22, 1935 IN BOOK 596, PAGE 34; RECORDED MAY 20, 1977 IN BOOK 5028, PAGE 2074 AND RECORDED MAY 20, 1977 IN BOOK 5028 PAGE 2077 ALL OF OFFICIAL RECORDS OF KERN COUNTY. (AFFECTS PARCELS 22, 32, 33, 37, 38, 40, 46, 48, 52, 55, 56, AND 59).

ALSO EXCEPTING AND RESERVING THEREFROM A PERPETUAL EASEMENT AND RIGHT OF WAY TO CONSTRUCT, OPERATE AND MAINTAIN A STATE HIGHWAY OVER, THROUGH AND ACROSS THOSE PORTIONS OF THE HEREINABOVE DESCRIBED SECTIONS 34, 35 AND 36, TOWNSHIP 30 SOUTH, RANGE 25 EAST, MOUNT DIABLO MERIDIAN, ACCORDING TO THE OFFICIAL PLAT THEREOF, INCLUDED WITHIN THE LINES OF PARCELS OF LAND DESCRIBED IN DEED TO THE STATE OF CALIFORNIA, RECORDED JANUARY 15, 1937, IN BOOK 683, PAGE 74, AND RECORDED JANUARY 2, 1964 IN BOOK 3677, PAGE 293 BOTH OF OFFICIAL RECORDS OF KERN COUNTY. (AFFECTS PARCELS 21, 22 AND 40).

ALSO EXCEPTING AND RESERVING THEREFROM A PERPETUAL EASEMENT AND RIGHT OF WAY TO CONSTRUCT, OPERATE AND MAINTAIN A STATE HIGHWAY OVER, THROUGH AND ACROSS THE SOUTH 30 FEET OF THE HEREINABOVE DESCRIBED SECTIONS 32 AND 33, TOWNSHIP 30 SOUTH, RANGE 26 EAST, MOUNT DIABLO MERIDIAN, ACCORDING TO THE OFFICIAL PLAT THEREOF. (AFFECTS PARCELS 44 AND 45).

BEARINGS AND DISTANCES USED IN THE ABOVE DESCRIPTION ARE BASED ON THE CALIFORNIA COORDINATE SYSTEM, ZONE V, 1927.

THE DEPARTMENT OF WATER RESOURCES, STATE OF CALIFORNIA, HEREBY 1) RESERVES TO ITSELF TITLE TO ONE-HALF OF THE LA HACIENDA PROGRAM WATER AND ONE-HALF OF THE BERRENDA MESA DEMONSTRATION PROGRAM WATER; AND 2) GRANTS TO KERN COUNTY WATER AGENCY ONE-HALF OF THE LA HACIENDA PROGRAM WATER, ONE-HALF OF THE BERRENDA MESA DEMONSTRATION PROGRAM WATER, ALL OF THE 1995 WATER, AND ALL OTHER WATER ON, IN OR UNDER THE REAL PROPERTY WHICH HAS NOT BEEN RESERVED TO THE STATE HEREIN. "BERRENDA MESA DEMONSTRATION PROGRAM WATER" SHALL MEAN 2,532 ACRE FEET OF GROUNDWATER THAT MAY BE EXTRACTED BY THE STATE WITHIN THE PROPERTY AS PART OF THE 1990 BERRENDA MESA DEMONSTRATION PROGRAM. "LA HACIENDA PROGRAM WATER" SHALL MEAN THE 83,127 ACRE FEET OF WATER THAT HAS NOT BEEN EXTRACTED BEFORE THE CLOSE OF ESCROW OF THE 98,005 ACRE-FEET OF THE GROUNDWATER PURCHASED BY THE STATE FROM THE KERN COUNTY WATER AGENCY, AND THE KERN COUNTY WATER AGENCY FROM LA HACIENDA, INC., IN 1991. "1995 WATER" SHALL MEAN ALL WATER ON, IN OR UNDER THE REAL PROPERTY UPON CLOSING THAT WAS DELIVERED TO AND SPREAD UPON THE REAL PROPERTY AT ANY TIME DURING 1995 OR THEREAFTER BY OR FOR THE KERN COUNTY WATER AGENCY OR ITS MEMBER UNITS OR THE MEMBERS OF THE KERN WATER BANK AUTHORITY.

Pacific Gas and Electric Company

# EXIBIT B

## GRANT OF EASEMENT DISCLOSURE STATEMENT

This Disclosure Statement will assist you in understanding your rights as a property owner when granting an easement to PG&E to accommodate your neighbor's new utility service extension. Please read this disclosure carefully before signing the Grant of Easement.

- You are under no obligation or threat of condemnation by PG&E to grant this easement.
- The granting of this easement is an accommodation to PG&E's applicant requesting the extension of PG&E utility facilities to the applicant's property or project, pursuant to the Line Extension Rules 15 and 16, as authorized by the California Public Utilities Commission. As this is an accommodation to a single customer or group of customers and not PG&E, the California Public Utilities Commission has not authorized PG&E to purchase such easements.
- By granting this easement to PG&E, the facilities installed within the easement across your property may be used to serve additional customers in the area.
- Removal and/or pruning of trees or other vegetation on your property may be necessary for the installation of PG&E facilities. You have the option of having PG&E or its contractors perform this work on your property, or having the applicant or the applicant's contractor perform this work.
- The description of the location in which the PG&E utility facilities are to be installed upon, in, on, or across your property must be satisfactory to you.
- The California Public Utilities Commission has authorized that the installation of certain utility facilities for utility service may be performed by the applicant. In addition to granting this easement to PG&E, you will need to give your consent to the applicant, or applicant's contractor, working on your property. Upon completion of the applicant's installation, the utility facilities will be inspected by PG&E. When the facility installation is determined to be acceptable the facilities will be conveyed to PG&E.

By signing the Grant of Easement, you are acknowledging that you have read this disclosure and understand that you are granting the easement to PG&E of your own free will. Please return the signed and notarized Grant of Easement and this Disclosure Statement to PG&E. The duplicate copy of the Grant of Easement and this Disclosure Statement is for your records.

#### **Pacific Gas and Electric Company**

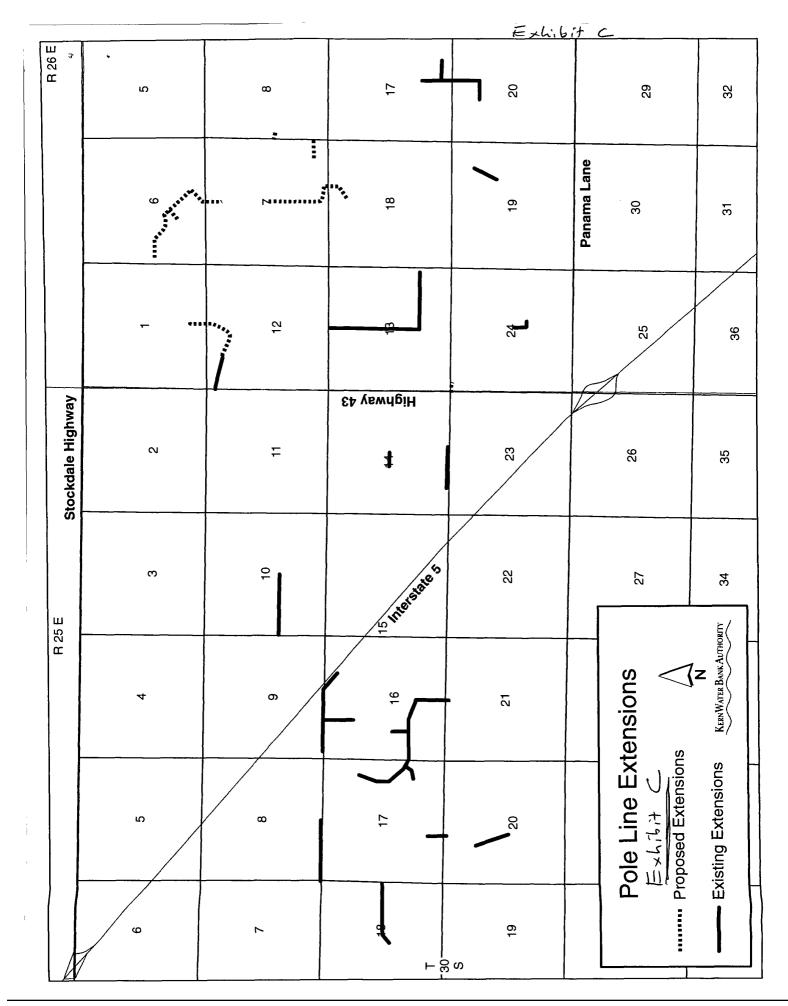
# EXIBIT B

## GRANT OF EASEMENT DISCLOSURE STATEMENT

This Disclosure Statement will assist you in understanding your rights as a property owner when granting an easement to PG&E to accommodate your neighbor's new utility service extension. Please read this disclosure carefully before signing the Grant of Easement.

- You are under no obligation or threat of condemnation by PG&E to grant this easement.
- The granting of this easement is an accommodation to PG&E's applicant requesting the extension of PG&E utility facilities to the applicant's property or project, pursuant to the Line Extension Rules 15 and 16, as authorized by the California Public Utilities Commission. As this is an accommodation to a single customer or group of customers and not PG&E, the California Public Utilities Commission has not authorized PG&E to purchase such easements.
- By granting this easement to PG&E, the facilities installed within the easement across your property may be used to serve additional customers in the area.
- Removal and/or pruning of trees or other vegetation on your property may be necessary for the installation of PG&E facilities. You have the option of having PG&E or its contractors perform this work on your property, or having the applicant or the applicant's contractor perform this work.
- The description of the location in which the PG&E utility facilities are to be installed upon, in, on, or across your property must be satisfactory to you.
- The California Public Utilities Commission has authorized that the installation of certain utility facilities for utility service may be performed by the applicant. In addition to granting this easement to PG&E, you will need to give your consent to the applicant, or applicant's contractor, working on your property. Upon completion of the applicant's installation, the utility facilities will be inspected by PG&E. When the facility installation is determined to be acceptable the facilities will be conveyed to PG&E.

By signing the Grant of Easement, you are acknowledging that you have read this disclosure and understand that you are granting the easement to PG&E of your own free will. Please return the signed and notarized Grant of Easement and this Disclosure Statement to PG&E. The duplicate copy of the Grant of Easement and this Disclosure Statement is for your records.



20. Exception\_21\_0206252506

WILL CALL

Recording Requested By and When Recorded Mail To:

Vintage Production California LLC P. O. Box 1001 28590 Highway 119 Tupman, CA 93276 Attn.: Land Department James W. Fitch, Assessor – Recorder Kern County Official Records Recorded at the request of Public Recorded at the request of Recorded at the request of Public

DOC#: 0206252506

Stat Types: 1	Pages: 3
Fees	13.00
Taxes	0.00
Others	3.00
PAID	\$16.00

THE UNDERSIGNED LESSEE DECLARES
DOCUMENTARY TRANSFER TAX IS \$ None
computed on the full value of the interest or property conveyed, or is
computed on the full value less the value of liess or
computed on the full value less the value of liess or
computed on the full value less the value of liess or
computed on the full value less the value of liess or
computed on the full value less the value of liess or
computed on the full value less the value of liess or
computed on the full value less the value of liess or
computed on the full value less the value of liess or
computed on the full value less the value of liess or
computed on the full value less the value of liess or
computed on the full value less the value of liess or
computed on the full value less the value of liess or
computed on the full value less the value of liess or
computed on the full value less the value of liess or
computed on the full value less the value of liess or
computed on the full value less the value of liess or
computed on the full value less the value of liess or
computed on the full value less the value of liess or
computed on the full value less the value of liess or
computed on the full value less the value of liess or
computed on the full value less the value of liess or
computed on the full value less the value of liess or
computed on the full value less the value of liess or
computed on the full value less the value of liess or
computed on the full value less the value of liess or
computed on the full value less the value of liess or
computed on the full value less the value of liess or
computed on the full value less the value of liess or
computed on the full value less the value of liess or
computed on the full value less the value of liess or
computed on the full value less the value of liess or
computed on the full value less the value of liess or
computed on the full value less the value of liess or
computed on the full value less the value of liess or
computed on the full value less the value of liess or
computed on the fu

APN: 524-110-01; 524-120-03, 04, & 05; 524-150-01, 02, 03, 04, 05, 06 & 07; 524-160-01

#### OIL, GAS, & MINERAL LEASE Canfield Ranch (Short Form) (No Warranty of Title)

THIS AGREEMENT, made and entered into October 10, 2006 by and between Vintage Production California LLC, hereinafter called "Lessor" (whether one or more) and Compass Global Resources, hereinafter called "Lessee,"

#### WITNESSETH:

Lessor hereby grants and leases to Lessee and Lessee hereby leases from Lessor the land hereinafter described, for the purposes and with the exclusive right of prospecting, exploring, mining, drilling and operating said land for oil, gas, other hydrocarbons, associated substances, sulfur, nitrogen, carbon dioxide, helium and other commercially valuable substances which may be produced through wells on said land, whether or not similar to the above-mentioned substances. The land hereby leased is situated in the County of Kern, State of California, and is more fully described in Exhibit "A" attached hereto and made a part hereof:

This lease is made for the term and upon and subject to each and all the terms, provisions, covenants and conditions set forth in the certain Oil, Gas and Mineral Lease (Long Form) hereinafter ("Lease") of even date herewith between the parties hereto covering the land hereinabove described, and said Oil, Gas and Mineral Lease is hereby incorporated herein with the same force and effect as though herein set forth at length.

Among the other terms contained in said Lease is a requirement for Lessor's prior written consent to any assignment by Lesser, whether in whole or in part, a restriction against mortgaging or otherwise pledging this lease to secure indebtedness, the right to Lessor's share of production in kind, and a preferential right to purchase Lessee's share of production derived from or attributable to the Leased Lands.

This lease may be executed in any number of counterparts and all such counterparts shall be deemed to constitute a single lease and the execution of one counterpart by any Lessor shall have the same force and effect as if he had signed all the other counterparts.

IN WITNESS WHEREOF, said parties have caused this lease to be duly executed as of the date first hereinabove written.

LESSOR

Vintage Production California LLC

By

Russell P. Ledbetter, Attorney-in-Fact

LESSEE

**Compass Global Resources** 

R. T. Budden, President

'n,

₽,

Exhibit "A" - Attached to and a Part of that certain Oil, Gas and Mineral Lease dated October 10, 2006 by and between Vintage Production California LLC, as Lessor and Compass Global Resources, as Lessee.

Section 26:	S/2SW/4+	80 acres	
Section 27:	SE/4NW/4	40 acres	
	SW/4NE/4	40 acres	
	S/2	320 acres	
Section 33:	NE/4	160 acres	
	N/2SE/4	80 acres	
	NE/4SW/4	40 acres	
	SE/4NW/4	40 acres	
Section 34:	N/2SW/4	80 acres	
	N/2	320 acres	
Section 35:	NW/4	160 acres	

SAVE and EXCEPT five (5) acres in the form of a square centered on and surrounding each existing well, whether active or inactive, which wells are located within the exterior boundaries of the Leased Lands, and SAVE and EXCEPT that 80 acre parcel located in Sections 33 and 34 and described as "Retained Lands" in that certain "Partial Surrender and Ouitclaim of Oil, Gas and Mineral Lease", dated December 28, 1998 executed by Sacramento Energy, Inc. and recorded at Document # 0198185643 in the Official Records of Kern County, California, said 80 acre tract being the well tract for the Sacramento Energy Inc. 1-34 well, API No. 0403009108.

All acreage numbers cited being estimates for the purpose of calculating rentals and minimum royalties and the actual acreage may be more or less than cited. There shall be no retroactive adjustment for any rental or minimum royalty paid in reliance up these estimates. Adjustment for actual acreages as the same maybe discovered shall be prospective only and apply only to sums not then due.

OIL, GAS, & MINERAL LEASE (Short Form)

STATE OF CALIFORNIA COUNTY OF Kern

) ) ss.

)

) ) ss.

)

On <u>Chible</u> 10, 2006, before me, <u>Hlatkik</u> Van <u>HKM</u>, Notary Public, personally appeared <u>E.T. Buddin</u>, personally known to me (or proved to me on the basis of satisfactory evidence) to be the person(s) whose name(s) is/are subscribed to the within instrument and acknowledged to me that he/she/they executed the same in his/her/their authorized capacity(ies), and that by his/her/their signature(s) on the instrument the person(s), or the entity upon behalf of which the person(s) acted, executed the instrument.

WITNESS my hand and official seal. HEATHER VAN ARKEL Commission # 1547016 Notary Public - California Kern County Comm. Expires Jan 23, 200 Notary Public

### STATE OF CALIFORNIA

COUNTY OF KERN

WITNESS my hand and official seal.

Notary



لللأفادها.

## 21. Exception\_22\_0206286186

ĩ

RECORDING REQUESTED BY AND WHEN RECORDED MAIL TO:

Vintage Production California LLC Attn: Teri Altenburger – Land Dept. P.O. Box 1002 Tupman, CA 93276

James W. Fitch, Assess Kern County Official Records Recorded at the request of Public	RAWSONM 11/17/2000 1:57 PM		
DOC#: 0206286186	Stat Types: 1	Pages:	5
	Fees Taxes Others PAID	00	9,00 .00 .00 .00 9.00

#### NOTICE OF INTENT TO PRESERVE MINERAL RIGHTS

THIS NOTICE OF INTENT TO PRESERVE MINERAL RIGHTS (this "Notice") is intended to preserve mineral rights from termination as dormant pursuant to Chapter 3 (commencing with Section 883.110) of Title 5 (commencing with Section 880.020) of Part 2 of Division 2 of the California Civil Code (Marketable Record Title).

Claimant: Vintage Production California LLC, a Delaware Limited Liability Company, successor in interest to OXY Resources California LLC, by Certificate of Amendment to Certificate of Formation executed on January 30, 2006 and recorded in the Official Records of Kern County on March 3, 2006 at Document number 0206052709.

Mailing Address: Vintage Production California LLC Attention: Legal Department P.O. Box 1001 Tupman, California 93276-1001

Interest: All of Claimant's rights in the oil, gas hydrocarbon substances and minerals of every kind owned by Claimant in, under or that may be produced from the real property located in the County of Kern, State of California, described on <u>Exhibit A</u> attached hereto and incorporated herein.

The undersigned, authorized signatory for Claimant, asserts under penalty of perjury that this Notice is not recorded for the purpose of slandering title to real property and is informed and believes that the information contained in this Notice is true. The undersigned, authorized signatory for Claimant, further asserts under penalty of perjury that he is authorized to act on behalf of Claimant.

Dated: November 14, 2006

DOCUMENTARY TRANSFER TAX <u>\$None</u> [A]Computed on full value of property conveyed [] or computed on full value less liens and encumbrances remaining at time of sale By A: A A

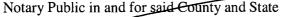
Vintage Production California LLC By: Russell P. Ledbetter

Its: Attorney – in – Fact

## STATE OF CALIFORNIA ) ) ss. COUNTY OF KERN )

On November 16, 2006, before me, Heather Van Arkel, Notary Public in and for said County and State, personally appeared RUSSELL P. LEDBETTER, personally known to me (or proved to me on the basis of satisfactory evidence) to be the person whose name is subscribed to the within instrument and who acknowledged to me that he executed the same in his authorized capacity, and that by his signature on the instrument the entity upon behalf of which he acted, executed the instrument.

NESS my hand and official seal.

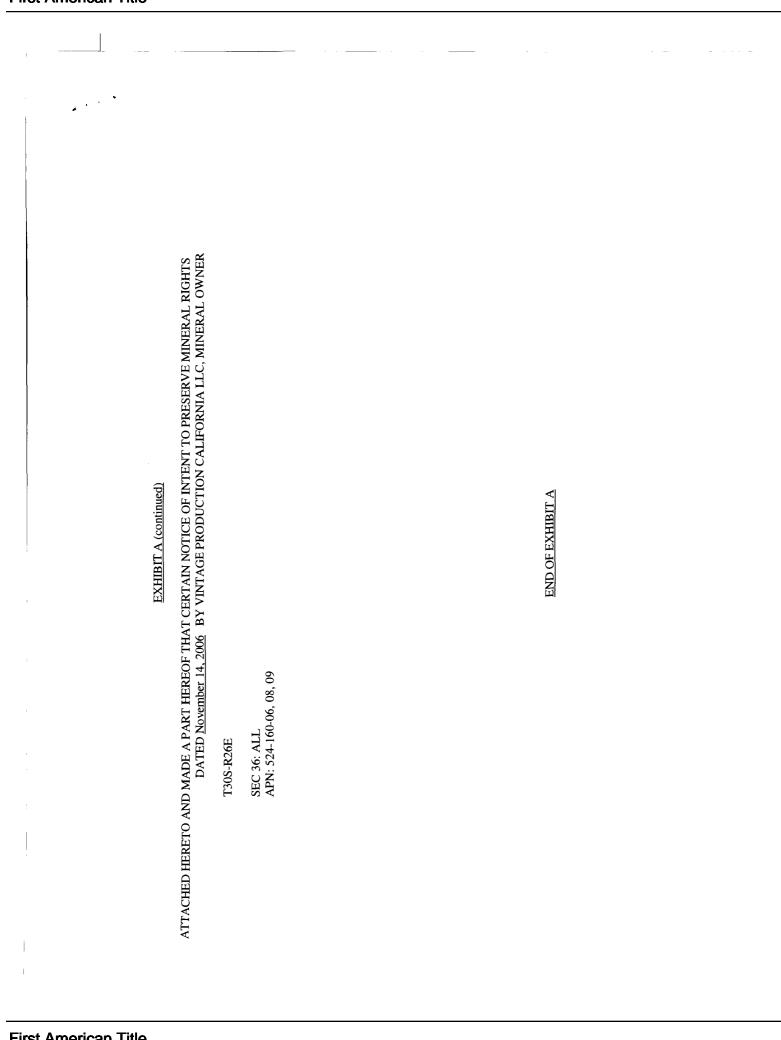




Signer is Representing: Vintage Production California LLC Capacity claimed by signer: Attorney-in-Fact

ATTACHED HERETO AND MADE A PART HEREOF THAT CERTAIN NOTICE OF INTENT TO PRESERVE MINERAL RIGHTS DATED <u>November 14, 2006</u> BY VINTAGE PRODUCTION CALIFORNIA LLC, MINERAL OWNER T30S-R26E	SEC 18: N2NW, NENE,NWNE, S2, S2NE, SENW, SWNW APN: 524-070-01, 02, 03 SEC 19: N/2, N/2SE, E/2NWSW, NESW ALL DEPTHS; W/2NWSW, S/2S/2 BELOW 9500° ONLY APN: 524-080-01, ptn 02, ptn 03, 04, 05	SEC 20: N/2, N/2N/2S/2, SWNWSE, S/2NESW, S/2NWSW, NWSWSW ALL DEPTHS; S/2NESE, SENWSE, S/2SE, SESW, E/2SWSW, SWSWSW SURF TO 7500' AND BELOW 8500' APN: 524-080-06, 07, 08, 09	SEC 28: NE, N/2SE, N/2S/2SE, S/2S/2SW, NENESW, ALL DEPTHS; NW, W/2NWSW, NWNESW, NENWSW SURF TO 7500' AND BELOW 8500'; S/2NESW, SENWSW, N/2S/2SW BELOW 9500' ONLY APN: 524-120-01, ptn 02	SEC 29: N2N2X, S2NENE, SESWNE, SENE, E2SE AND E2W2SE FROM THE SURFACE TO 7500 FEET AND BELOW 8500 FEET, LESS AND EXCEPT A 40 ACRE PARCEL DESCRIBED AS FOLLOWS: COMMENCING AT THE NORTHEAST CORNER OF SECTION 29, SOUTH 00 DEG 22 MINUTES 21 SECONDS WEST 2378 FEET ALONG THE EASTERLY BOUNDARY OF SECTION 29 TO POINT OF BEGINNING, THENCE CONTINUING ALONG SAID SECTION LINE SOUTH 00 DEG 22 MINUTES 21 SECONDS WEST 1320 FEET, THENCE SOUTH 89 DEG 56 MINUTES 06 SECONDS WEST 1320 FEET, THENCE NORTH 00 DEG 22 MINUTES 06 SECONDS EAST 1320 FEET, AND THENCE NORTH 89 DEG 56 MINUTES 06 SECONDS EAST 1320 FEET TON 29 POINT OF BEGINNING. A 40 ACRE PARCEL IN SECTION 29	

EXHIBIT A (continued)	ATTACHED HERETO AND MADE A PART HEREOF THAT CERTAIN NOTICE OF INTENT TO PRESERVE MINERAL RIGHTS DATED <u>November 14, 2006</u> BY VINTAGE PRODUCTION CALIFORNIA LLC, MINERAL OWNER	T30S-R26E	SEC 29: (continued) BELOW 9500 FEET ONLY DESCRIBED AS FOLLOWS: COMMENCING AT THE NE CORNER OF SEC 29, SOUTH 00 DEG 22 MINUTES 21 SECONDS WEST 2378 FEET ALONG THE EASTERLY BOUNDARY OF SECTION 29 TO THE POINT OF BEGINNING, THENCE CONTINUING ALONG SAID SECTION LINE SOUTH 00 DEG 22 MINUTES 21 SECONDS WEST 1320 FEET, THENCE SOUTH 89 DEGREES 56 MINUTES 06 SECONDS WEST 1320 FEET, THENCE NORTH 00 DEG 22 MINUTES 06 SECONDS WEST 1320 FEET, AND THENCE NORTH 00 DEG 22 MINUTES 06 SECONDS EAST 1320 FEET TO THE POINT 0F BEGINNING. S2NWNE, S2N2NW, S2NW, N2SWNE, SWSWNE, SW AND THE W2W2SE FROM THE SURFACE TO 1000 FEET AND BELOW 8500 FEET. APN: 524-130-05, 06	SEC 30: N/2 BELOW 9500' ONLY; SE, NESW, N/2SESW, SESESW SURF TO 1000' AND BELOW 8500'; W/2SW, SWSESW SURF TO 7500; AND BELOW 8500' SURF TO 7500; AND BELOW 8500' APN: 524-130-01, 02, 03, 04	SEC 31: S/2, S/2S/2N/2, N/2SWNW, NWSENW, W/2NWNW, SENWNW ALL DEPTHS NENWNW, NENW, NESENW, NWNE, W/2NENE, SENENE, N/2S/2NE, SURF TO 7500' AND BELOW 8500' NENENE SURF TO 1000' AND BELOW 8500' APN: 524-140-01, 02, 06, 07, 08, 09, 10, 11, 12, 15, 16, 18, 19	SEC 32: S/2, S/2S/2N/2, N/2S/2NE, S/2NENE, NENENE, SENWNE ALL DEPTHS; S/2N/2NW, N/2S/2NW, SWNWNE, N/2NWNE, NWNENE SURF TO 7500' AND BELOW 8500' N/2N/2NW SURF TO 1000' AND BELOW 8500' APN: 524-140-03, 04	SEC 33: ALL, LESS AND EXCEPT NE NE, S/2 S/2 NW NE, N/2 N/2 SW NE, N/2 NW SE NE APN: 524-150-01, pm 02, 05
-----------------------	---	-----------	---	--	---	--	--



# Appendix H

# 2019 Conservation Bank Transactions



This page intentionally left blank.



Ms. Julie Vance Regional Manager California Department of Fish and Wildlife 1234 East Shaw Avenue Fresno, CA 93710

> RE: Kern Water Bank Authority (KWBA) 2019 Conservation Credit Certificates and 2019 Endowment Fund for Credits Sold

Dear Ms. Vance:

Enclosed are two sets of Conservation Credit certificates for the conservation credits sold in 2019. I have enclosed a check for FORTY-FOUR THOUSAND TWO HUNDRED FIFTY DOLLARS, (\$44,250), representing the endowment funds for conservation credits sold in 2019. Per the Conservation Bank Agreement (Agreement), this payment is based on the sale of 118 credits at the rate of \$375.00 per credit. Paragraph 6.2 of the Agreement stipulates that KWBA should forward the endowment funds to:

 FASB, California Department of Fish and Wildlife 1416 Ninth Street, 12<sup>th</sup> Floor Sacramento, CA 95814 Attention: Cash Receipts Group
 Fund: KWB Conservation Bank Endowment

Based on previous conversations with CDFW staff, however, I am sending the payment to your attention. If you need anything further, please call.

Very truly yours,

KERN WATER BANK AUTHORITY

Jonathan Parker, General Manager

Enclosures (3)

cc: Patricia Cole, USFWS Craig Bailey, CDFW Lori Bono, CDFW

1620 Mill Rock Way Suite 500 Bakersfield, California 93311 Phone 661-398-4900 Fax 661-398-4959

	KERN WATER BANK AUTHORITY 1620 MILL ROCK WAY, SUITE 500 BAKERSFIELD, CA 93311	V UnionBank Payable at any Union Bank branch in 400 Californio St., San Francisco, CA (800) 1238-4486 unionba	ncluding 16-49/1220	022490
~				1/7/2020
PAY TO THE ORDER OF	California Department of Fish & Game			\$ <sup>**</sup> 44,250.00
Forty-Fo	ur Thousand Two Hundred Fifty and 00/100****	·····	*******	DOLLARS
	California Department of Fish & Game 1416 Ninth Street, 12th Floor Sacramento, CA 95814		S.	LZ
MEMO			- 0	
Er	dowment Fund for 2019 Conservation Credits الم 2 2 4 9 0 الله 1 2 2 2 4 9 0 الله 1 2 2 0 0 4 9	6. 0050197352m		
KERN WATE	R BANK AUTHORITY			022490
Ca Date 1/1/2020		nal Amt. Balance Due 1,250.00 44,250.00	1/7/2020 Discount Check Amount	Payment 44,250.00 44,250.00
)				
Other Re	evenue Endowment Fund for 2019 Con	servation Credits		44,250.00
KERN WATE	R BANK AUTHORITY			022490
	ifornia Department of Fish & Game		1/7/2020	
Date 1/1/2020		nal Amt. Balance Due 4,250.00 44,250.00	Discount Check Amount	Payment 44,250.00 44,250.00
		*		



Ms. Patricia Cole U.S. Fish & Wildlife Service 2800 Cottage Way W2605 Sacramento, CA 95825

> RE: Kern Water Bank Authority (KWBA) 2019 Conservation Credit Certificates and 2019 Endowment Fund for Credits Sold

Dear Ms. Cole:

Enclosed are two sets of Conservation Credit certificates for the conservation credits sold in 2019. I am also forwarding a check for FORTY-FOUR THOUSAND TWO HUNDRED FIFTY DOLLARS, (\$44,250), representing the endowment funds for conservation credits sold in 2019 to California Department of Fish and Wildlife.

If you need anything further, please call.

Very truly yours,

KERN WATER BANK AUTHORITY

Jonathan Parker, General Manager

Enclosure (3)

cc: Julie Vance, CDFW Craig Bailey, CDFW Lori Bono, CDFW



Mr. David M. Johnson Senior Environmental Planner Caltrans, District 6 1352 West Olive Fresno, California 93728

RE: Conservation Credit Certificate #2019-001

Dear Mr. Johnson:

Enclosed, please find the above captioned Conservation Credit Certificate confirming your prior purchase of 9 credits from the Kern Water Bank Authority Conservation Bank.

Original copies of this credit certificate are being forwarded to the United States Fish and Wildlife and the California Department of Fish and Wildlife.

We have forwarded the Endowment Fund (\$375.00 per credit) collected at the time of purchase to the California Department of Fish & Wildlife.

Please submit a report on your project, when completed, for inclusion in our Annual Report to California Department of Fish and Wildlife and United States Fish and Wildlife Service. We appreciate your interest in our conservation bank and hope we can be of service to you in the future.

Very truly yours,

KERN WATER BANK AUTHORITY

Jonathan Parker, General Manager

Enclosures (1)



# CONSERVATION CREDIT CERTIFICATE NO. 2019-001

## 9.0 CREDITS

Caltrans State Route 99 Rehabilitation Project, Kern County (USFWS O8ESMF00-2016-F-0998-R002-2)

This Conservation Credit Certificate certifies that Caltrans (the "Developer") has acquired nine (9) Conservation Credits in the Kern Water Bank Conservation Bank (the "Conservation Bank"), established pursuant to the Conservation Bank Agreement (the "Conservation Bank Agreement") dated October 2, 1997, by and among the United States Fish and Wildlife Service ("USFWS"), the California Department of Fish and Wildlife ("CDFW"), and Kern Water Bank Authority ("Bank Owner").

This Certificate may be used only in satisfaction of requirements identified by USFWS and/or CDFW relating to that project of the Developer whose project is identified in the letter from CDFW to Developer attached hereto.

This Conservation Credit Certificate is not transferable.

KERN WATER BANK AUTHORITY

By:

Jonathan Parker Authorized Representative of Bank Owner

Date: January 17, 2020



In Reply Refer to: 08ESMF00-2016-F-0998-R002-2

Jonathan Parker General Manager Kern Water Bank Authority 1620 Mill Rock Way, Suite 500 Bakersfield, California 93311

# United States Department of the Interior

FISH AND WILDLIFE SERVICE Sacramento Fish and Wildlife Office 2800 Cottage Way, Suite W-2605 Sacramento, California 95825-1846



SEP 1 0 2018

SEP 0 6 2018

Subject: Approval for Sale of Conservation Credits for the Bakersfield State Route 99 Rehabilitation Project, Kern County, California

Dear Mr. Parker

The California Department of Transportation (Caltrans) proposes to minimize the effects of the Bakersfield State Route 99 Rehabilitation Project (project) on the San Joaquin kit fox (*Vulpes macrotis mutica*) by purchasing 9 acres worth of San Joaquin kit fox conservation credits at the Kern Water Bank Authority (KWBA) in Kern County, California. The purchase of the credits will satisfy, in part, the San Joaquin kit fox conservation measures specified in the U.S. Fish and Wildlife Service's (Service) reinitiated biological opinion for the project (Service file number 08ESMF00-2016-F-0998-R001), dated January 26, 2018 and in the Service's second reinitiated biological opinion for the project (Service file number 08ESMF00-2016-F-0998-R002), dated July 17, 2018. The Service will consider Caltrans' proposed compensatory mitigation completed when we receive a letter from the KWBA confirming the credit purchase transaction.

If you have questions regarding this project, please contact Jen Schofield (jen\_schofield@fws.gov) or me (patricia\_cole@fws.gov) at the letterhead address, by email, or at (916) 414-6544.

Sincerely,

Patrice Colo

Patricia Cole Chief, San Joaquin Valley Division

cc: Dena Gonzalez, Caltrans District 6, Fresno, California

### Danelle Lopez

From: Sent: To: Subject: Jonathan Parker Thursday, December 13, 2018 10:39 AM Danelle Lopez FW: Past agreements and the Tulare to Goshen 6-Lane project

From: Johnson, David M@DOT <David.M.Johnson@dot.ca.gov> Sent: Thursday, December 13, 2018 10:37 AM To: Hulbert, Steven@Wildlife <Steven.Hulbert@wildlife.ca.gov> Cc: Jonathan Parker <jparker@kwb.org> Subject: RE: Past agreements and the Tulare to Goshen 6-Lane project

Thank you, Steven.

David M. Johnson Senior Environmental Planner Caltrans, District 6 Dcsk: (559) 445-6462 Cell: (559) 341-0737



Caltrans Mission: Provide a safe, sustainable, integrated, and efficient transportation system to enhance California's economy and livability.

Caltrans Vision: A performance-driven, transparent, and accountable organization that values its people, resources and partners, and meets new challenges through leadership, innovation, and teamwork.

From: Hulbert, Steven@Wildlife <<u>Steven.Hulbert@wildlife.ca.gov</u>> Sent: Thursday, December 13, 2018 10:35 AM To: Johnson, David M@DOT <<u>David.M.Johnson@dot.ca.gov</u>> Subject: RE: Past agreements and the Tulare to Goshen 6-Lane project

David and Jon, CDFW is OK with Caltrans purchasing KWB credits for the project.

## **Steven Hulbert**

Senior Environmental Scientist, Specialist California Department of Fish and Wildlife Region 4-Central, Habitat Conservation 1234 E. Shaw Ave. Fresno, CA 93710 <u>Steven.Hulbert@wildlife.ca.gov</u> (559) 243-4014 ext. 289 office (559) 575-6415 cell/text Every Californian should conserve water. Find out how at:



From: Johnson, David M@DOT <<u>David.M.Johnson@dot.ca.gov</u>> Sent: Thursday, December 13, 2018 9:21 AM To: Hulbert, Steven@Wildlife <<u>Steven.Hulbert@wildlife.ca.gov</u>> Subject: FW: Past agreements and the Tulare to Goshen 6-Lane project

Hi Steve,

I've attached a cooperative agreement we are finishing up with Kern Water Bank, to fulfill mitigation required from a USFWS BO. Is there someone at the Department that can provide myself or Jon with an email stating that the Department is ok with the transaction?

Thank you,

**David M. Johnson** Senior Environmental Planner Caltrans, District 6 Desk: (559) 445-6462 Cell: (559) 341-0737



Caltrans Mission: Provide a safe, sustainable, integrated, and efficient transportation system to enhance California's economy and livability.

Caltrans Vision: A performance-driven, transparent, and accountable organization that values its people, resources and partners, and meets new challenges through leadership, innovation, and teamwork.

From: Jonathan Parker <<u>iparker@kwb.org</u>> Sent: Thursday, December 13, 2018 8:52 AM To: Johnson, David M@DOT <<u>David.M.Johnson@dot.ca.gov</u>> Subject: RE: Past agreements and the Tulare to Goshen 6-Lane project

David,

Is there a contact at CDFW that can verify they are OK with Caltrans purchasing KWB credits for the project? I need to 'have something in my file for the transaction. An email is fine.

Thanks,

Jon Parker Kern Water Bank Authority Work 661-398-4900 Fax 661-398-4959 Cell 661-303-7069 jparker@kwb.org

CONFIDENTIALITY NOTICE: This communication and any accompanying attachments (collectively "Communication") may contain privileged and confidential information, including privileged attorney-client communications and/or attorney work product, which are intended for the sole use of the addressee(s). If you are not the intended recipient of or have received this Communication in error or by mistake, you are hereby advised that any disclosure, copying, distribution or the taking of any action in reliance upon this Communication is strictly prohibited and may violate applicable laws, including the Electronic Communications Privacy Act. Moreover, any such inadvertent disclosure shall not compromise or be construed as a waiver of any privilege attached to this Communication. If you are not the intended recipient or have received this Communication in error or by mistake, please immediately destroy it as well as any copies, and contact the sender at <u>iparker@kwb.org</u> or 661-398-4900. Thank you.

From: Johnson, David M@DOT <<u>David.M.Johnson@dot.ca.gov</u>> Sent: Wednesday, December 12, 2018 4:13 PM To: Jonathan Parker <<u>iparker@kwb.org</u>> Subject: RE: Past agreements and the Tulare to Goshen 6-Lane project

## Good Afternoon Jon,

Attached is executed Cooperative Agreement No. 1688 between the California Department of Transportation and Kern Water Bank Authority. Please send me an invoice for the total financial obligation set forth in the agreement within thirty (30) days of the agreement's execution date (December 12, 2018). A hard copy of this agreement has been placed in the mail to your attention.

I am available by phone or email at the contacts below should you have any questions.

Thanks so much,

David M. Johnson Senior Environmental Planner Caltrans, District 6 Desk: (559) 445-6462 Cell: (559) 341-0737



Caltrans Mission: Provide a safe, sustainable, integrated, and efficient transportation system to enhance California's economy and livability.

Caltrans Vision: A performance-driven, transparent, and accountable organization that values its people, resources and partners, and meets new challenges through leadership, innovation, and teamwork.

From: Jonathan Parker <<u>iparker@kwb.org</u>> Sent: Monday, November 5, 2018 9:46 AM To: Johnson, David M@DOT <<u>David.M.Johnson@dot.ca.gov</u>> Subject: RE: Past agreements and the Tulare to Goshen 6-Lane project

Hi David,



Mr. David M. Johnson Senior Environmental Planner Caltrans, District 6 1352 West Olive Fresno, California 93728

RE: Conservation Credit Certificate #2019-002

Dear Mr. Johnson:

Enclosed, please find the above captioned Conservation Credit Certificate confirming your prior purchase of 5 credits from the Kern Water Bank Authority Conservation Bank.

Original copies of this credit certificate are being forwarded to the United States Fish and Wildlife and the California Department of Fish and Wildlife.

We have forwarded the Endowment Fund (\$375.00 per credit) collected at the time of purchase to the California Department of Fish & Wildlife.

Please submit a report on your project, when completed, for inclusion in our Annual Report to California Department of Fish and Wildlife and United States Fish and Wildlife Service. We appreciate your interest in our conservation bank and hope we can be of service to you in the future.

Very truly yours,

KERN WATER BANK AUTHORITY

Jonathan Parker, General Manager

Enclosures (1)



# CONSERVATION CREDIT CERTIFICATE NO. 2019-002

## 5.0 CREDITS

## Caltrans State Route 119/43/Enos Lane Intersection Improvement Project, Kern County

This Conservation Credit Certificate certifies that Caltrans (the "Developer") has acquired five (5) Conservation Credits in the Kern Water Bank Conservation Bank (the "Conservation Bank"), established pursuant to the Conservation Bank Agreement (the "Conservation Bank Agreement") dated October 2, 1997, by and among the United States Fish and Wildlife Service ("USFWS"), the California Department of Fish and Wildlife ("CDFW"), and Kern Water Bank Authority ("Bank Owner").

This Certificate may be used only in satisfaction of requirements identified by USFWS and/or CDFW relating to that project of the Developer whose project is identified in the letter from CDFW to Developer attached hereto.

This Conservation Credit Certificate is not transferable.

KERN WATER BANK AUTHORITY

Date: January 17, 2020

By:

Jonathan Parker Authorized Representative of Bank Owner

## Danelle Lopez

From:	Daniska, Kari K@DOT <kari.daniska@dot.ca.gov></kari.daniska@dot.ca.gov>
Sent:	Wednesday, April 10, 2019 3:03 PM
То:	Danelle Lopez
Subject:	FW: [EXTERNAL] 06-0P900: BO F-0651: Mitigation Credit Purchase

FYI for 119/43 Enos Lane

From: Schofield, Jennifer <jen\_schofield@fws.gov> Sent: Wednesday, April 10, 2019 2:54 PM To: Cummings, Ronald@DOT <Ronald.Cummings@dot.ca.gov> Cc: Gonzalez, Dena@DOT <dena.gonzalez@dot.ca.gov>; Daniska, Kari K@DOT <Kari.Daniska@dot.ca.gov> Subject: Re: [EXTERNAL] 06-0P900: BO F-0651: Mitigation Credit Purchase

Hi Ron,

Since our BO for the project does not include a conservation measure pertaining to a conservation bank credit purchase, this doesn't really concern us. But as far as we're aware, the Kern Water Bank has the available credits to sell and we acknowledge your intention to purchase five credits there for impacts to TKR and SJKF habitat in order to fulfill your requirement under CDFW's ITP.

Jen

Jen Schofield Contract Biologist - Caltrans Liaison U.S. Fish and Wildlife Service, Sacramento FWO Endangered Species Program - San Joaquin Valley Division

2800 Cottage Way, Room W-2605, Sacramento, CA 95825 Office: (916) 414-6604; Jen\_Schofield@fws.gov

On Wed, Apr 10, 2019 at 12:02 PM Cummings, Ronald@DOT <<u>Ronald.Cummings@dot.ca.gov</u>> wrote:

Good Day Jen:

Caltrans is purchasing a total of 5 conservation credits from the Kern Water Bank (KWB) as required under the Incidental Take Permit # 2081-2018-054-04 for impacts to Tipton kangaroo rat and San Joaquin kit fox habitat due to the SR 119/43 Roundabout Project. I have attached the Cooperative Agreement for your information. Even though the BO did not require mitigation credits, the KWB requires documentation of agreement from both the CDFW and the USFWS. Could I please get a statement from your agency either concurring with this purchase, or stating that you have no objections? A prompt reply would be most appreciated. Thank you Jen! **Consulting Biologist** 

Caltrans, Region 6, Environmental Division

855 M Street, Suite 200

Fresno, CA 93721-2753

Office: 559-445-6260

Fax: 559-445-6236

Cell: 805-698-9715

Ronald.cummings@dot.ca.gov

### Danelle Lopez

From: Sent: To: Subject:

Jonathan Parker Monday, April 8, 2019 11:03 AM Danelle Lopez FW: SR 119/ 43/ Enos Lanes Intersection

From: Daniska, Kari K@DOT <Kari.Daniska@dot.ca.gov> Sent: Thursday, March 14, 2019 9:45 AM To: Jonathan Parker <jparker@kwb.org> Subject: FW: SR 119/ 43/ Enos Lanes Intersection

Goodmorning Jon-

Will the email below be sufficient for Cooperative Agreement 06-1696? Or is a formal letter required?

Kari

From: Hulbert, Steven@Wildlife <<u>Steven.Hulbert@wildlife.ca.gov</u>> Sent: Thursday, March 14, 2019 9:38 AM To: Gonzalez, Dena@DOT <<u>dena.gonzalez@dot.ca.gov</u>> Cc: Mendez, Javier@Wildlife <<u>Javier.Mendez@Wildlife.ca.gov</u>> Subject: FW: SR 119/ 43/ Enos Lanes Intersection

Good morning Dena. As outlined in ITP No. 2081-2018-051-04, the Department will consider credits purchased from the Kern Water Bank Authority Conservation Bank fulfillment of Caltrans' mitigation obligation under the ITP, as amended.

### **Steven Hulbert**

Senior Environmental Scientist, Specialist California Department of Fish and Wildlife Region 4-Central, Habitat Conservation 1234 E. Shaw Ave. Fresno, CA 93710 <u>Steven.Hulbert@wildlife.ca.gov</u> (559) 243-4014 ext. 289 office (559) 575-6415 cell/text

Every Californian should conserve water. Find out how at:



From: Mendez, Javier@Wildlife Sent: Thursday, March 14, 2019 9:26 AM To: Hulbert, Steven@Wildlife <<u>Steven.Hulbert@wildlife.ca.gov</u>> Subject: FW: SR 119/ 43/ Enos Lanes Intersection

From: Gonzalez, Dena@DOT <<u>dena.gonzalez@dot.ca.gov</u>> Sent: Wednesday, March 13, 2019 9:51 AM To: Mendez, Javier@Wildlife <<u>Javier.Mendez@Wildlife.ca.gov</u>> Cc: Cummings, Ronald@DOT <<u>Ronald.Cummings@dot.ca.gov</u>>; Daniska, Kari K@DOT <<u>Kari.Daniska@dot.ca.gov</u>> Subject: SR 119/ 43/ Enos Lanes Intersection

Hi Javier,

We are getting close to finalizing the COOP with Kern Water Bank for the mitigation purchase requirement of the ITP. Can you please send me something that identifies that CDFW approves of Caltrans purchasing the credits at the Kern Water Bank.

Thank you for your help!

Dena Suzanne Gonzalez California Department of Transportation Central Region Environmental Division Biology Branch Chief 855 M. Street, Suite 200 Fresno, CA 93721 (559) 445-6406 Office (559) 978-6865 Cell

We are a professional team that fosters a positive work environment, values integrity and strives for excellence!!!



January 17, 2020

Ms. Kari K. Daniska Senior Environmental Planner Caltrans, District 6 855 M Street, Suite 200 Fresno, California 93712

RE: Conservation Credit Certificate #2019-003

Dear Ms. Daniska:

Enclosed, please find the above captioned Conservation Credit Certificate confirming your prior purchase of 21 credits from the Kern Water Bank Authority Conservation Bank.

Original copies of this credit certificate are being forwarded to the United States Fish and Wildlife and the California Department of Fish and Wildlife.

We have forwarded the Endowment Fund (\$375.00 per credit) collected at the time of purchase to the California Department of Fish & Wildlife.

Please submit a report on your project, when completed, for inclusion in our Annual Report to California Department of Fish and Wildlife and United States Fish and Wildlife Service. We appreciate your interest in our conservation bank and hope we can be of service to you in the future.

Very truly yours,

KERN WATER BANK AUTHORITY

Jonathan Parker, General Manager

Enclosures (1)



### CONSERVATION CREDIT CERTIFICATE NO. 2019-003

## 21.0 CREDITS

Caltrans State Route 190 Lairds Rehabilitation Project, Tulare County (USFWS O8ESMF00-2012-F-0669-R001)

This Conservation Credit Certificate certifies that Caltrans (the "Developer") has acquired twenty-one (21) Conservation Credits in the Kern Water Bank Conservation Bank (the "Conservation Bank"), established pursuant to the Conservation Bank Agreement (the "Conservation Bank Agreement") dated October 2, 1997, by and among the United States Fish and Wildlife Service ("USFWS"), the California Department of Fish and Wildlife ("CDFW"), and Kern Water Bank Authority ("Bank Owner").

This Certificate may be used only in satisfaction of requirements identified by USFWS and/or CDFW relating to that project of the Developer whose project is identified in the letter from CDFW to Developer attached hereto.

This Conservation Credit Certificate is not transferable.

KERN WATER BANK AUTHORITY

Date: January 17, 2020

By:

Jonathan Parker Authorized Representative of Bank Owner

From:	Schofield, Jennifer	
Tot	<u>Fryer, Emma R@DOT</u>	
Cc:	Almaguer, Javier R@DOT; Daniska, Kari K@DOT; Phongsavanh, Som@DOT	
Subject:	Re: [EXTERNAL] Lairds Rehab (06-46150, 08ESMF00-2012-F-0669-R001):	
Date:	Tuesday, February 26, 2019 2:14:38 PM	

#### Hi Emma,

Given that your project falls appropriately within the Kern Water Bank's service area and the bank sells SJKF credits, your proposed purchase of 21 ac worth of SJKF credits there would fulfill your compensatory mitigation obligations for the project.

Jen

Jen Schofield Contract Biologist - Caltrans Liaison U.S. Fish and Wildlife Service, Sacramento FWO Endangered Species Program - San Joaquin Valley Division

2800 Cottage Way, Room W-2605, Sacramento, CA 95825 Office: (916) 414-6604; Jen\_Schofield@fws.gov\_

On Tue, Feb 26, 2019 at 7:16 AM Fryer, Emma R@DOT < Emma Fryer@dot.ca.gov> wrote:

Hi Jen,

We're in the process of preparing the document necessary to purchase 21 acres worth of San Joaquin kit fox mitigation credits from the Kern Water Bank per the Biological Opinion (08ESMF00-2012-F-0669-R001, Conservation Measure 11), compensating for 18.44 acres lost potential foraging habitat at a 1.1:1 compensation ratio.

l wanted to check in to confirm with you that this purchase (and mitigation bank) would fulfill out mitigation requirements before we complete the document and purchase.

Thanks,

Emma Fryer

**Consultant Biologist** 

Caltrans Central Region Environmental Planning

855 M Street, Suite 200

### Danelle Lopez

From:	Daniska, Kari K@DOT <kari.daniska@dot.ca.gov></kari.daniska@dot.ca.gov>
Sent:	Thursday, May 16, 2019 1:01 PM
То:	Danelle Lopez
Cc:	Fryer, Emma R@DOT
Subject:	FW: Mitigation Purchase Approval

See below

From: Hulbert, Steven@Wildlife <Steven.Hulbert@wildlife.ca.gov> Sent: Thursday, May 16, 2019 12:55 PM To: Daniska, Kari K@DOT <Kari.Daniska@dot.ca.gov> Subject: RE: Mitigation Purchase Approval

Good morning Kari. In response to your request, the Department has no objection to Caltrans' purchase of these credits as you indicate they are required by the Service.

### **Steven Hulbert**

Senior Environmental Scientist, Specialist California Department of Fish and Wildlife Region 4-Central, Habitat Conservation 1234 E. Shaw Ave. Fresno, CA 93710 <u>Steven.Hulbert@wildlife.ca.gov</u> (559) 243-8147 office (new) (559) 575-6415 cell/text

Every Californian should conserve water. Find out how at:



From: Daniska, Kari K@DOT <<u>Kari.Daniska@dot.ca.gov</u>> Sent: Thursday, May 16, 2019 12:31 PM To: Hulbert, Steven@Wildlife <<u>Steven.Hulbert@wildlife.ca.gov</u>> Subject: RE: Mitigation Purchase Approval

No, it is for a USFWS BO (08ESMF00-2012-F-0669).

From: Hulbert, Steven@Wildlife <<u>Steven.Hulbert@wildlife.ca.gov</u>> Sent: Thursday, May 16, 2019 11:51 AM To: Daniska, Kari K@DOT <<u>Kari.Daniska@dot.ca.gov</u>> Subject: RE: Mitigation Purchase Approval

Good morning Kari. Was this work done under an CDFW ITP, or 1600 Agreement?

steve

From: Daniska, Kari K@DOT <<u>Kari.Daniska@dot.ca.gov</u>> Sent: Thursday, May 16, 2019 11:23 AM To: Hulbert, Steven@Wildlife <<u>Steven.Hulbert@wildlife.ca.gov</u>>; Mendez, Javier@Wildlife <<u>Javier.Mendez@Wildlife.ca.gov</u>> Cc: Fryer, Emma R@DOT <<u>Emma.Fryer@dot.ca.gov</u>>; Danelle Lopez <<u>dlopez@kwb.org</u>> Subject: Mitigation Purchase Approval

Steve and Javier-

Caltrans is purchasing 21 credits from the Kern Water Bank Authority (KWBA) for the SR 190 Lairds Rehab Project (EA 06-46150).

The purchase of 21 Conservation Credits for SJKF will satisfy the US Fish and Wildlife Service mitigation requirements, and a letter of approval to purchase the credits has been received from the Service.

In order to purchase these credits from the KWBA, the KWBA has requested that the CDFW concur or respond saying that there is no objection to the purchase of these credits as they are required by the Service.

An email response is acceptable.

If you need any more information let me know.

Thank you,

Kari Kyler Daniska

Senior Environmental Planner (Mitigation Specialist) and Fish Passage Coordinator



Central Region - District 6 Environmental 855 M Street Suite 200 Fresno, CA 93712 Office: (559) 445-6133 Office Hours: Mon-Friday 830AM-500PM

Caltrans Mission: Provide a safe, sustainable, integrated, and efficient transportation system to enhance California's economy and livability.

Caltrans Vision: A performance-driven, transparent, and accountable organization that values its people, resources and partners, and meets new challenges through leadership, innovation, and teamwork.



January 17, 2020

Ms. Kari K. Daniska Senior Environmental Planner Caltrans, District 6 855 M Street, Suite 200 Fresno, California 93712

RE: Conservation Credit Certificate #2019-004

Dear Ms. Daniska:

Enclosed, please find the above captioned Conservation Credit Certificate confirming your prior purchase of 80 credits from the Kern Water Bank Authority Conservation Bank.

Original copies of this credit certificate are being forwarded to the United States Fish and Wildlife and the California Department of Fish and Wildlife.

We have forwarded the Endowment Fund (\$375.00 per credit) collected at the time of purchase to the California Department of Fish & Wildlife.

Please submit a report on your project, when completed, for inclusion in our Annual Report to California Department of Fish and Wildlife and United States Fish and Wildlife Service. We appreciate your interest in our conservation bank and hope we can be of service to you in the future.

Very truly yours,

KERN WATER BANK AUTHORITY

Jonathan Parker, General Manager

Enclosures (1)



## CONSERVATION CREDIT CERTIFICATE NO. 2019-004

### 80.0 CREDITS

Caltrans Tulare to Goshen 6-Lane Project on State Route 99, Tulare County (USFWS 81420-2009-F-1172-R001)

This Conservation Credit Certificate certifies that Caltrans (the "Developer") has acquired eighty (80) Conservation Credits in the Kern Water Bank Conservation Bank (the "Conservation Bank"), established pursuant to the Conservation Bank Agreement (the "Conservation Bank Agreement") dated October 2, 1997, by and among the United States Fish and Wildlife Service ("USFWS"), the California Department of Fish and Wildlife ("CDFW"), and Kern Water Bank Authority ("Bank Owner").

This Certificate may be used only in satisfaction of requirements identified by USFWS and/or CDFW relating to that project of the Developer whose project is identified in the letter from CDFW to Developer attached hereto.

This Conservation Credit Certificate is not transferable.

### KERN WATER BANK AUTHORITY

By:

Jonathan Parker Authorized Representative of Bank Owner

Date: January 17, 2020



In Reply Refer to: 81420-2009-F-1172-R001

Jonathan Parker General Manager Kern Water Bank Authority 1620 Mill Rock Way, Suite 500 Bakersfield, California 93311

## United States Department of the Interior

FISH AND WILDLIFE SERVICE Sacramento Fish and Wildlife Office 2800 Cottage Way, Suite W-2605 Sacramento, California 95825-1846



SEP 1 0 2018

SEP 0 7 2018

Subject: Approval for Sale of Conservation Credits for the Tulare to Goshen 6-Lane Project on State Route 99, Tulare County, California

Dear Mr. Parker:

The California Department of Transportation (Caltrans) proposes to minimize the effects of the Tulare to Goshen 6-Lane Project on State Route 99 (project) on the San Joaquin kit fox (*Vulpes macrotis mutica*) by purchasing 80 acres worth of San Joaquin kit fox conservation credits at the Kern Water Bank Authority (KWBA) in Kern County, California. The purchase of the credits will satisfy, in part, the San Joaquin kit fox conservation measures specified in the U.S. Fish and Wildlife Service's (Service) original biological opinion for the project (Service file number 1-1-07-F-0352), dated February 21, 2008, and in the Service's reinitiated biological opinion for the project (Service will consider Caltrans' proposed compensatory mitigation completed when we receive a letter from the KWBA confirming the credit purchase transaction.

If you have questions regarding this project, please contact Jen Schofield (jen\_schofield@fws.gov) or me (patricia\_cole@fws.gov) at the letterhead address, by email, or at (916) 414-6544.

Sincerely,

Patricia Cole

Patricia Cole Chief, San Joaquin Valley Division

cc:

Javier Almaguer, Caltrans District 6, Fresno, California

### Danelle Lopez

From:	Daniska, Kari K@DOT <kari.daniska@dot.ca.gov></kari.daniska@dot.ca.gov>
Sent:	Wednesday, April 10, 2019 11:27 AM
То:	Danelle Lopez
Subject:	FW: Mitigation Purchase Approval

See below for Tulare to Goshen (061696)

From: Hulbert, Steven@Wildlife <Steven.Hulbert@wildlife.ca.gov> Sent: Wednesday, April 10, 2019 11:22 AM To: Daniska, Kari K@DOT <Kari.Daniska@dot.ca.gov> Cc: Mendez, Javier@Wildlife <Javier.Mendez@Wildlife.ca.gov> Subject: RE: Mitigation Purchase Approval

Good morning Kari. The Department has no objection to the purchase of these credits, as they are described below.

### **Steven Hulbert**

Senior Environmental Scientist, Specialist California Department of Fish and Wildlife Region 4-Central, Habitat Conservation 1234 E. Shaw Ave. Fresno, CA 93710 <u>Steven.Hulbert@wildlife.ca.gov</u> (559) 243-4014 ext. 289 office (559) 575-6415 cell/text

Every Californian should conserve water. Find out how at:



SaveOurWater.com · Drought.CA.gov

From: Daniska, Kari K@DOT <<u>Kari.Daniska@dot.ca.gov</u>> Sent: Wednesday, April 10, 2019 10:42 AM To: Hulbert, Steven@Wildlife <<u>Steven.Hulbert@wildlife.ca.gov</u>>; Mendez, Javier@Wildlife <<u>Javier.Mendez@Wildlife.ca.gov</u>> Subject: Mitigation Purchase Approval

Steve and Javier-

Caltrans is purchasing 80 credits from the Kern Water Bank Authority (KWBA) for the Tulare to Goshen 6-Lane Widening Project (EA 06-36021).

The purchase of 80 Conservation Credits for SJKF will satisfy the US Fish and Wildlife Service mitigation requirements, and a letter of approval to purchase the credits has been received from the Service.

In order to purchase these credits from the KWBA, the KWBA has requested that the CDFW concur or respond saying that there is no objection to the purchase of these credits as they are required by the Service.

An email response is acceptable.

If you need any more information let me know.

Thank you,

Kari Kyler Daniska

Senior Environmental Planner (Mitigation Specialist) and Fish Passage Coordinator



Central Region - District 6 Environmental 855 M Street Suite 200 Fresno, CA 93712 Office: (559) 445-6133 Office Hours: Mon-Friday 830AM-500PM

Caltrans Mission: Provide a safe, sustainable, integrated, and efficient transportation system to enhance California's economy and livability.

Caltrans Vision: A performance-driven, transparent, and accountable organization that values its people, resources and partners, and meets new challenges through leadership, innovation, and teamwork.



January 17, 2020

Mr. Kerry Zemp Production Engineer Valley Resources, LLC 80 South Eudora Street Denver, CO 80246

RE: Conservation Credit Certificate #2019-005

Dear Mr. Kemp:

Enclosed, please find the above captioned Conservation Credit Certificate confirming your prior purchase of 2 credits from the Kern Water Bank Authority Conservation Bank.

Original copies of this credit certificate are being forwarded to the United States Fish and Wildlife and the California Department of Fish and Wildlife.

We have forwarded the Endowment Fund (\$375.00 per credit) collected at the time of purchase to the California Department of Fish & Wildlife.

Please submit a report on your project, when completed, for inclusion in our Annual Report to California Department of Fish and Wildlife and United States Fish and Wildlife Service. We appreciate your interest in our conservation bank and hope we can be of service to you in the future.

Very truly yours,

KERN WATER BANK AUTHORITY

Jonathan Parker, General Manager

Enclosures (1)



### CONSERVATION CREDIT CERTIFICATE NO. 2019-005

## 2.0 CREDITS

### Valley Resources, LLC Shideler Oil Exploratory Drilling Project, Kern County (USFWS O8ESMF00-2019-TA-1664)

This Conservation Credit Certificate certifies that Valley Resources, LLC (the "Developer") has acquired two (2) Conservation Credits in the Kern Water Bank Conservation Bank (the "Conservation Bank"), established pursuant to the Conservation Bank Agreement (the "Conservation Bank Agreement") dated October 2, 1997, by and among the United States Fish and Wildlife Service ("USFWS"), the California Department of Fish and Wildlife ("CDFW"), and Kern Water Bank Authority ("Bank Owner").

This Certificate may be used only in satisfaction of requirements identified by USFWS and/or CDFW relating to that project of the Developer whose project is identified in the letter from CDFW to Developer attached hereto.

This Conservation Credit Certificate is not transferable.

### KERN WATER BANK AUTHORITY

Date: January 17, 2020

By:

Jonathan Parker Authorized Representative of Bank Owner

### RECEIVED

OCT 0 4 2019



In Reply Refer to: 08ESMF00-2019-TA-1664-1

## United States Department of the Interior

FISH AND WILDLIFE SERVICE Sacramento Fish and Wildlife Office 2800 Cottage Way, Suite W-2605 Sacramento, California 95825-1846



OCT 0 1 2019

Mr. Paul Rosebush South Valley Biology Consulting LLC 4900 California Avenue, Suite 201B Bakersfield, California 93309

Subject:

Amendment to the Request for Authorization to Purchase Conservation Credits from the Kern Water Bank Authority for the Shideler Oil Exploratory Drilling Project

#### Dear Mr. Garcia:

This letter is in response to your September 12, 2019, request to amend the March 30, 2019 request for authorization from the U.S. Fish and Wildlife Service (Service) request to purchase 6 conservation credits from the Kern Water Bank Authority (KWBA) for impacts resulting from the Shideler Oil Exploratory Drilling Project (Project) as proposed by Valley Resources LLC (Valley Resources). Since the original letter was prepared requesting the purchase of 6 credits, Valley Resources has opted to move forward with the purchase of 2 conservation credits from the KWBA and the establishment of a Performance Security under the direction of the California Department of Fish and Wildlife (CDFW). Valley Resources is currently in the process of establishing this Security in the amount of \$263,632.55. This amount was determined by CDFW based on the rationale provided below regarding the cost of acquisition, protection and perpetual management of appropriate lands.

- Land acquisition costs for HM lands estimated at \$6,250/acre for 5.985 acres: \$37,406.25. Land acquisition costs are estimated using local fair market current value for lands with habitat values meeting mitigation requirements and associated real estate broker and escrow fees;
- Start-up costs for HM lands, including initial site protection and enhancement costs estimated at \$37,253.57;
- Interim management period funding estimated at \$13,211.70;
- Long-term management funding estimated at \$27,361.91/acre for 5.985 acres: \$163,761.03. This is an initial estimate of the long-term management funding for implementation of HM lands management and will be finalized through the development of the final management plan and calculation of the endowment fund;
- Related transaction fees including but not limited to account set-up fees, administrative fees, title and documentation review and related title transactions, expenses incurred from other state agency reviews, and overhead related to transfer of HM lands to CDFW estimated at \$12,000.00.

Valley Resources intends to provide this Performance Security until an approved mitigation or conservation bank becomes available to purchase mitigation land/credits for both species prior to the release of this Security. Although a conservation bank is expected to be the best option to fully mitigate for impacts to these species, Valley Resources understands that habitat acquisition and protection has also been provided by CDFW as an option to fully mitigate.

The Service authorizes Valley Resources to use credits purchased from the Kern Water Bank Authority and the Performance Security to compensate for project-related effects to the blunt-nosed leopard lizard and San Joaquin kit fox. The purchase of credits from the KWBA must be completed in full and a copy of the fully executed credit sales agreement received by the Service prior to any surface disturbance associated with the Project.

If you have questions regarding this action, please contact Tim Ludwick (timothy\_ludwick @fws.gov) or Patricia Cole (patricia\_cole@fws.gov), at the letterhead address or at (916) 414-6551.

Sincerely,

Patuera Colo

Patricia Cole Chief, San Joaquin Valley Division

cc:

Jonathan Parker, Kern Water Bank Authority, Bakersfield, CA Craig Bailey, California Department of Fish and Wildlife, Fresno, CA



State of California – Natural Resources Agency DEPARTMENT OF FISH AND WILDLIFE Central Region 1234 East Shaw Avenue Fresno, California 93710 (559) 243-4005 www.wildlife.ca.gov



October 10, 2019

Kerry Zemp Production Engineer Valley Resources, LLC 80 South Eudora Street Denver, Colorado 80246 kerryzemp@gmail.com

### Subject: Request for Authorization to Purchase Conservation Credits from the Kern Water Bank Authority for the Valley Resources, LLC Shideler Oil Exploratory Drilling Project

Dear Mr. Zemp:

This letter authorizes Valley Resources, LLC, to purchase two conservation credits from the Kern Water Bank Authority (KWBA) for impacts resulting from the Shideler Oil Exploratory Drilling Project (Project) in accordance with Kern Water Bank Conservation Bank Habitat Conservation Plan/Natural Community Conservation Plan pursuant to section 10(a)(1)(B) of the Federal Endangered Species Act (ESA) and Fish and Game Code section 2800, respectively.

The proposed Project consists of the construction of one drilling pad with two access points to drill one initial exploratory oil well followed by two additional oil producing wells within two years, if the exploratory well is deemed successful, within a 1.995-acre Project site. The Project activities include site preparation activities, mobilization/drilling activities, completion activities, and possible well plugging and abandonment activities if the initial well is deemed unsuccessful after 12 months of testing. The Project is located within the existing California Division of Oil, Gas, and Geothermal Resources (DOGGR) Administrative Boundaries of North Belridge Oil Field in the Belridge Producing Complex in the unincorporated portion of western Kern County approximately 9.4 miles southwest of the community of Lost Hills and approximately 1.35 miles from State Route (SR) 33 in Township 27 South, Range 20 East, Section 28.

The Project is expected to cause the permanent loss of 1.985 acres of habitat for the State threatened and federally endangered San Joaquin kit fox (*Vulpes macrotis mutica*) and the State threatened San Joaquin antelope squirrel (*Ammospermophilus nelsoni*). Due to the presence of San Joaquin antelope squirrel and San Joaquin kit fox within the Project site, Valley Resources, LLC, has acquired State Incidental Take Permit (ITP) No. 2081-2019-009-04, pursuant to Fish and Game Code section 2081(b) because take of these species likely cannot be avoided.

Conserving California's Wildlife Since 1870

Kerry Zemp Valley Resources, LLC October 10, 2019 Page 2

In a letter dated October 1, 2019, the United States Fish and Wildlife Service authorized Valley Resources, LLC, to purchase two conservation credits from the KWBA to compensate for Project-related effects to the San Joaquin kit fox. The purchase of credits from the KWBA must be completed in full and a copy of the fully executed credit sales agreement received by CDFW prior to any surface disturbance associated with the Project. Please note that this letter does not grant Incidental Take Authority under the California Endangered Species Act for this Project under the State Incidental Take Permit held by the KWBA. Refer to the ITP discussed above for take minimization measures that are required by CDFW to be implemented during Project implementation.

Pursuant to Condition of Approval 8 of the ITP, Valley Resources, LLC is required to purchase 5.985 acres of Covered Species credits from a CDFW-approved mitigation or conservation bank with habitat credits or provide for both the permanent protection and management of 5.985 acres of Habitat Management lands for all Covered Species impacts. Condition of Approval 8 is a separate approval and this credit purchase does not fulfill that requirement.

If you have any questions regarding this letter, please contact Sarah Bahm, Senior Environmental Scientist (Specialist), at the letterhead address or at (559) 243-4014, extension 306.

Sincerely,

nucc

Julie A. Vance Regional Manager

cc: Jonathan Parker Kern Water Bank Authority 1620 Mill Rock Way # 500 Bakersfield, California 93311 jparker@kwb.org

> Timothy Ludwick United States Fish and Wildlife Service 2800 Cottage Way, Suite W-2605 Sacramento, California 95825 timothy\_ludwick@fws.gov

ec: Etan Golubtchik (Etan@byloenergy.com) Chris Boyd (cbgofrogs@att.net) Paul Rosebush (prosebush@southvalleybiology.com)



January 17, 2020

Ms. Renee Nygaard Environmental Manager Torrance Valley Pipeline Company 12851 E 166<sup>th</sup> Street Cerritos, CA 90703

RE: Conservation Credit Certificate #2019-006

Dear Ms. Nygaard:

Enclosed, please find the above captioned Conservation Credit Certificate confirming your prior purchase of 1 credit from the Kern Water Bank Authority Conservation Bank.

Original copies of this credit certificate are being forwarded to the United States Fish and Wildlife and the California Department of Fish and Wildlife.

We have forwarded the Endowment Fund (\$375.00 per credit) collected at the time of purchase to the California Department of Fish & Wildlife.

Please submit a report on your project, when completed, for inclusion in our Annual Report to California Department of Fish and Wildlife and United States Fish and Wildlife Service. We appreciate your interest in our conservation bank and hope we can be of service to you in the future.

Very truly yours,

KERN WATER BANK AUTHORITY

Jonathan Parker, General Manager

Enclosures (1)



### CONSERVATION CREDIT CERTIFICATE NO. 2019-006

## 1.0 CREDIT

Torrance Logistics Company LLC M55 Integrity Repairs Project, Kern County (USFWS O8ESMF00-2020-TA-0142)

This Conservation Credit Certificate certifies that Torrance Logistics Company LLC (the "Developer") has acquired one (1) Conservation Credit in the Kern Water Bank Conservation Bank (the "Conservation Bank"), established pursuant to the Conservation Bank Agreement (the "Conservation Bank Agreement") dated October 2, 1997, by and among the United States Fish and Wildlife Service ("USFWS"), the California Department of Fish and Wildlife ("CDFW"), and Kern Water Bank Authority ("Bank Owner").

This Certificate may be used only in satisfaction of requirements identified by USFWS and/or CDFW relating to that project of the Developer whose project is identified in the letter from CDFW to Developer attached hereto.

This Conservation Credit Certificate is not transferable.

KERN WATER BANK AUTHORITY

Date: January 17, 2020

By:

Jonathan Parker Authorized Representative of Bank Owner



In Reply Refer to:

08ESMF00-

2020-TA-0142

## United States Department of the Interior

FISH AND WILDLIFE SERVICE Sacramento Fish and Wildlife Office 2800 Cottage Way, Suite W-2605 Sacramento, California 95825-1846



NOV 2 1 2019

Mr. Paul D. Rosebush South Valley Biology Consulting, LLC 4900 California Avenue, Suite 201B Bakersfield, California 93309

### Subject: Authorization to Purchase Conservation Credits from the Kern Water Bank Authority for Temporary Impacts to Allscale Scrub Habitat for the M55 Integrity Repairs Project

Dear Mr. Rosebush:

This letter is in response to your October 3, 2019, request on behalf of Torrance Logistics Company, LLC (Torrance) for authorization from the U.S. Fish and Wildlife Service (Service) request to purchase one (1) conservation credit from the Kern Water Bank Authority (KWBA) for impacts resulting from the M55 Integrity Repairs Project (project).

Torrance is proposing to purchase 1 credit from the Kern Water Bank Authority to minimize project-related adverse effects to the blunt-nosed leopard lizard (*Gambelia sila*, BNLL) and San Joaquin kit fox (*Vulpes macrotis mutica*) from implementation of the project.

The project occurs within western Kern County, California, on both private and public owned lands. The Allscale scrub habitat at both dig sites is known to contain suitable foraging and potential denning opportunity for the federally listed as endangered San Joaquin Kit Fox. South Valley Biology Consulting also completed protocol-level blunt-nosed leopard lizard surveys during the 2019 survey season. Surveys were completed using the methods prescribed in the California Department of Fish and Wildlife 2004 Approved Survey Methodology for the Blunt-Nosed Leopard Lizard which resulted in the detection of BNLL occupancy near Dig Site 1.

The Project consists of the temporary exposure of 2 segments of the M55 pipeline that will result in the loss of Allscale Scrub habitat. More specifically, the project is separated along the M55 pipeline into two repair areas, Dig Site 1 and Dig Site 6. Dig Site 1 occurs on United States Bureau of Land Management (BLM) surface owned land and is located approximately four miles north of McKittrick within Section 32, Township 29 South, Range 22 East, Mount Diablo Base and Meridian (MDBM). Dig Site 6 is located on privately owned land and is located approximately three quarters of a mile south of McKittrick within the north eastern ¼ of Section 29, Township 30 South, Range 22 East MDBM. The total area of disturbance for both Dig Sites has been estimated at a total of 0.239 acres. Dig site 1 will result in 0.092 acres of temporary disturbance and Dig Site 6 will accumulate 0.147 acres of temporary disturbance to Allscale scrub habitat. In total, it is anticipated that the Project will impact 0.239 acres. Based on the proposed impacts to Allscale scrub habitat,

Torrance has been granted authority by the BLM to obtain federal incidental take coverage under the Programmatic Biological Opinion on Oil and Gas Activities on Bureau of Land Management Lands in the San Joaquin Valley (BLM BO) for both dig sites.

Pursuant to the 2017 BLM BO, a replacement acre will be required at a 1:1 ratio for impacts that occur on BLM surface within reserve areas. This will be in addition to the permanent compensation ratio of 3:1 Dig Site 1 occurs within the Lokern Reserve area which will require the additional 1:1 replacement acre component. As a result, Torrance will be required to provide a total of 0.809 acres of compensation to mitigate for these proposed impacts.

Because the Project is being authorized under the BLM BO, Torrance will implement all of the conservation measures included in the BLM BO as a condition of this authorization.

The Service concludes that credits at the KWBA are appropriate for this project and authorizes Torrance to use credits purchased from the Kern Water Bank Authority to compensate for projectrelated effects to the blunt-nosed leopard lizard and San Joaquin kit fox. The purchase of credits from the KWBA must be completed in full and a copy of the fully executed credit sales agreement received by the Service prior to any surface disturbance associated with the Project.

If you have questions regarding this action, please contact Matthew Nelson (matthew\_nelson@fws.gov) or Patricia Cole (patricia\_cole@fws.gov), at the letterhead address or at (916) 414-6551.


Sincerely,

Patricia Col

Patricia Cole Chief, San Joaquin Valley Division

cc:

Jonathan Parker, Kern Water Bank Authority, Bakersfield, CA Craig Bailey, California Department of Fish and Wildlife, Fresno, CA





State of California – Natural Resources Agency DEPARTMENT OF FISH AND WILDLIFE Central Region 1234 East Shaw Avenue Fresno, California 93710 (559) 243-4005 www.wildlife.ca.gov

RECEIVED

October 29, 2019

**IFORN** 

NOV 0 4 2019

Rachel Brossman Torrance Logistics Company LLC 12851 East 166th Street Cerritos, California 90703 RACHEL.BROSSMAN@pbfenergy.com

# Subject: Request for Authorization to Purchase Conservation Credits from the Kern Water Bank Authority for the M55 Integrity Repairs Project

Dear Ms. Brossman:

This letter authorizes Torrance Logistics Company LLC (Torrance) to purchase one conservation credit from the Kern Water Bank Authority (KWBA) for impacts resulting from the M55 Integrity Repair Project (Project) in accordance with Kern Water Bank Conservation Bank Habitat Conservation Plan/Natural Community Conservation Plan pursuant to section 10(a)(1)(B) of the Federal Endangered Species Act (ESA) and Fish and Game Code section 2800, respectively.

The proposed Project includes repairs to two segments of the M-55 pipeline that carries heavy crude oil from Kern County to the Torrance refinery in the city of Torrance, California. The 12-inch M-55 pipeline segments where repairs will be conducted are comprised of partially buried pipeline spanning stream channels. These segments will be further exposed using backhoes and hand tools to a depth of five feet, depending on the amount of soil erosion that has occurred within the stream channel.

Pipeline repairs will include clearing vegetation and pipeline excavation to allow necessary equipment and vehicles access to repair the pipeline. Repairs to the pipeline through vegetation clearing, excavation, and subsequent vehicle and equipment traffic will result in approximately 0.239 acres of temporary disturbance. The repairs are located in western Kern County, California, at the southern end of the San Joaquin Valley. They are situated east of the Temblor Mountain Range near the town of McKittrick, California. The Project is separated into two repair areas, Dig Site 01 and Dig Site 06. Dig Site 01 is located approximately 4 miles north of McKittrick within Section 32, Township 29 South, Range 22 East, Mount Diablo Base and Meridian (MDBM) on Bureau of Land Management-owned land and occurs within the Department of Oil, Gas, and Geothermal Resources (DOGGR) administrative boundary of the Cymric Oil Field in the Reward United States Geological Survey (USGS) 7.5 minute quadrangle. Dig Site 06 is located approximately 0.75 mile south of McKittrick within the

Conserving California's Wildlife Since 1870

Rachel Brossman Torrance Logistics Company LLC October 29, 2019 Page 2

northeast ¼ of Section 29, Township 30 South, Range 22 East, MDBM on privatelyowned surface estate. Dig Site 06 occurs within the DOGGR administrative boundary of the McKittrick Oil Field and within the Reward USGS 7.5-minute topographic quadrangle.

The Project is expected to cause the temporary loss of 0.239 acre of habitat for the State threatened and federally endangered San Joaquin kit fox (*Vulpes macrotis mutica*). Torrance proposes to compensate for the 0.239 acre of temporary disturbance at a ratio of 1.1:1 totaling 0.263 acres. Pursuant to the 2017 Programmatic Biological Opinion on Oil and Gas Activities on Bureau of Land Management Lands in the San Joaquin Valley (BLM BO), Dig Site 1's impact area of 0.092 acre will require additional replacement acreage at a 1:1 ratio due to impacts occurring on BLM surface within the designated Lokern Reserve area (Red Zone), in addition to the temporary compensation ratio of 1.1:1, for a total of 0.355 acre of compensation. Furthermore, pursuant to State Incidental Take Permit No. 2081-2019-010-04, Torrance will be compensating for impacts to San Joaquin antelope squirrel (*Ammospermophilus nelsoni*) either by purchasing 0.263 acre of Covered Species credit from a CDFW-approved mitigation bank with habitat credits for San Joaquin antelope squirrel, or by providing for both the permanent protection and management of 0.263 acre of Habitat Management lands with San Joaquin antelope squirrel occupied habitat.

The purchase of the credit from the KWBA must be completed in full and a copy of the fully executed credit sales agreement received by the California Department of Fish and Wildlife prior to any surface disturbance associated with the Project. Please note that this letter does not grant Incidental Take Authority under the California Endangered Species Act for this Project individually or under the State Incidental Take Permit held by the KWBA.

If you have any questions regarding this letter, please contact Craig Bailey, Senior Environmental Scientist (Supervisor), at the letterhead address or at (559) 243-4014, extension 227.

Sincerely, hecel

Julie A. Vance Regional Manager

cc: See Page Three

Rachel Brossman Torrance Logistics Company LLC October 29, 2019 Page 3

cc: Jonathan Parker Kern Water Bank Authority 1620 Mill Rock Way # 500 Bakersfield, California 93311

> Patricia Cole United States Fish and Wildlife Service 2800 Cottage Way, Suite W-2605 Sacramento, California 95825

ec: Paul D. Rosebush South Valley Biology Consulting LLC. prosebush@southvalleybiology.com

## Appendix I

## **Draft Conservation Easement**



This page intentionally left blank.

#### RECORDING REQUESTED BY AND WHEN RECORDED MAIL TO:

General Counsel California Department of Fish and Wildlife 1416 Ninth Street Sacramento, California 94814

The undersigned declares that this document is recorded for the benefit of the California Department of Fish and Wildlife, an agency of the State of California, and is therefore exempt from the payment of the recording fee pursuant to Government Code Section 6103 and from the payment of the documentary transfer tax pursuant to Revenue and Taxation Code Section 922.

By:

Authorized Representative for Agency

## <u>GRANT OF KERN WATER BANK CONSERVATION EASEMENT</u> (32 Acre Parcel)

THIS PERMANENT CONSERVATION EASEMENT (the "Grant") is made this 1<sup>st</sup> day of May, 2016 by and between the Kern Water Bank Authority, a joint powers authority ("Grantor"), and the State of California, acting by and through its Department of Fish and Wildlife, a subdivision of the California Resources Agency ("Grantee"), with reference to the following facts:

### **RECITALS:**

A. Grantor is the sole owner in fee simple of certain real property in the County of Kern, State of California, more particularly described in <u>Exhibit A</u> attached hereto and incorporated by this reference (the "Conservation Easement Property"). The Conservation Easement Property totals approximately 32 Acres.

B. The Conservation Easement Property possesses open space and other habitat values which are important to the conservation of the certain sensitive species and also possesses attributes (collectively, "conservation values") of great importance to Grantee and the people of the State of California. Such conservation values provide habitat for threatened and endangered, and other sensitive species.

C. Grantor is a joint powers authority formed by certain public agencies and other entities in the County of Kern pursuant to California Government Code section 6500 et seq. for the purpose of operating a water bank project.

D. Under the California Endangered Species Act ("CESA") and other State law, Grantee has jurisdiction over the conservation, protection, restoration, enhancement and management of fish, wildlife, native plants, and habitat necessary for biologically sustainable populations of those species. Grantee is also the manager and trustee of fish and wildlife resources and their habitat pursuant to California Fish and Wildlife Code section 1802.

E. Grantor intends to convey to Grantee the right to preserve, enhance and protect the conservation values of the Conservation Easement Property in perpetuity subject to the terms of this Grant.

F. Grantor has prepared and Grantee, along with the United States Fish and Wildlife Service (the "FWS"), has approved a long-term habitat conservation plan ("Habitat Conservation Plan") dated October 2, 1997 with regard to the Conservation Easement Property and other property. The Habitat Conservation Plan identifies uses of the Conservation Easement Property that are consistent with preserving the conservation values of the Conservation Easement Property. While the Habitat Conservation Plan is in effect (for an initial period of 75 years), Grantor shall have the right to use the Conservation Easement Property for the uses set forth in the Habitat Conservation Plan and accompanying Implementation Agreement.

G. Pursuant to the Implementation Agreement, Grantor is required to develop and have approved by Grantee and FWS a Permanent Management Plan for the Conservation Easement Property prior to the expiration of the Habitat Conservation Plan. After the Habitat Conservation Plan, related Implementation Agreement, and associated permits and authorizations have expired, the Conservation Easement Property shall be managed in accordance with this Grant and the Permanent Management Plan in perpetuity.

H. The Conservation Easement Property is adjacent to certain real property owned by Grantor on which Grantor has previously conveyed a conservation easement to Grantee.

NOW, THEREFORE, in consideration of the above and mutual covenants, terms, conditions and restrictions contained herein, Grantor and Grantee agree as follows, and Grantor hereby grants and conveys to Grantee an easement in perpetuity over the Conservation Easement Property of the nature and character and to the extent hereinafter set forth (the "Easement").

1. Purpose.

It is the purpose of the Easement to assure that the Conservation Easement Property will be retained forever in an open space condition (subject to those uses permitted in Sections 2 and 4 of this Grant) and for the conservation of threatened, endangered and other sensitive species and related purposes and to prevent any use of the Conservation Easement Property that will impair or interfere with the conservation values of the Conservation Easement Property other than as set forth herein. Grantor intends and agrees that the Easement shall limit the use of the Conservation Easement Property, subject to the uses permitted in this Grant, to such activities, including without limitation those involving the management of the Conservation Easement Property, that protect or enhance the conservation values of the Conservation Easement Property. While the Habitat Conservation Plan is in force, the Conservation Easement Property may be subject to the additional uses and limitations imposed by the Habitat Conservation Plan. Since the Easement is in perpetuity, nothing in the Habitat Conservation Plan shall be construed to impose a limit on the duration of the Easement. When the Permanent Mitigation Plan is put in place, the Conservation Easement Property may be subject to additional uses and/or limitations imposed by the Permanent Mitigation Plan.

2. Rights of Grantee and Character of Easement.

(a) <u>Rights Conveyed.</u> To accomplish the purpose of the Easement, the following rights and obligations are hereby conveyed to and accepted by Grantee by the grant contained herein:

- (I) To preserve, enhance and protect the conservation values of the Conservation Easement Property; and
- (ii) To enter upon the Conservation Easement Property to carry out the purposes of the Easement.

(b) <u>Use of Surface and Subsurface.</u> The use of the surface of the Conservation Easement Property for conservation values is the exclusive use for the Conservation Easement Property subject to those other purposes set forth in Section 4 below. With respect to the subsurface of the property comprising the Conservation Easement Property, Grantor retains the right to reasonable access to and use thereof for the use and maintenance of Grantor's existing wells and waterlines and canals, so long as Grantor's exercise of such retained rights does not materially disturb, disrupt or interfere with the Easement; provided, however, that any such access and use shall be consistent with the purposes set forth herein. Grantee recognizes that this Grant is not binding upon the third-party owners of the mineral rights underlying the Conservation Easement Property.

(c) <u>Prohibited Uses.</u> The following uses by Grantor, its agents, and all third parties, are expressly prohibited, unless specifically authorized in the Habitat Conservation Plan while it is in effect, the Permanent Mitigation Plan while it is in effect or necessarily incident to the exercise by Grantor of its reserved rights under Section 4 below:

- (I) Unseasonable watering, use of herbicides and/or rodenticides, weed abatement activities, incompatible fire protection activities and any and all other uses which may adversely affect the purposes of the Easement;
- (ii) Use of off-road vehicles;
- (iii) Erecting of any building, billboard or sign;
- (iv) Depositing of soil, trash, ashes, garbage, waste, bio-solids or any other material;
- Excavating, dredging or removing of soil, loam, gravel, rock, sand or other material;
- (vi) Altering the general topography of the Conservation Easement Property, including construction of roads; and
- (vii) Removing, destroying, or cutting of trees, shrubs or other vegetation, except as required by law for (1) fire breaks, (2) maintenance of existing foot trails or roads, or (3) prevention or treatment of disease.

<u>Use By General Public</u>. No use of the Conservation Easement Property by the (d) general public is authorized hereunder without the express prior written consent of Grantor, Grantee and FWS, or their respective successors in interest in the Conservation Easement Property, and Grantor, Grantee and FWS shall not encourage or permit the general public to use or enter upon the Conservation Easement Property. For purposes of this subparagraph, the term "general public" shall not include persons accompanied by Grantor, Grantee or FWS or their employees, agents, representatives, contractors or subcontractors and entering onto the Conservation Easement Property for purposes related to the conservation values of the Conservation Easement Property and the purposes set forth in Section 4. Notwithstanding the foregoing, Grantor and Grantee acknowledge that representatives of the Grantee and FWS shall have a right of access onto the Conservation Easement Property for purposes associated with the conservation values hereof upon 24 hours' notice to Grantor. In addition, so long as Grantee is a subdivision of the State of California, it shall have the right to administer a managed hunting program ("Hunting Program") on the Conservation Easement Property, provided that Grantee submits to Grantor and FWS for approval by Grantor and FWS, a description of such Hunting Program and specifying measures to insure that such Hunting Program will not interfere with, or damage, the Reserved Rights and Uses described in Section 4 or create a hazard to Grantor's officers, employees or agents. Without limiting in any way California Civil Code section 846, in the event that Grantor approves the Hunting Program, such approval, or any actions of Grantor pursuant to such approval, does not thereby (a) extend any assurance by Grantor that the Conservation Easement Property is safe for hunting purposes, or (b) impute or otherwise

establish any person to whom access is provided pursuant to the Hunting Program to be an invitee or licensee to whom a duty of due care is owed by Grantor, or (c) assume responsibility by Grantor for, or incur liability by Grantor for, any injury to person or property caused by any act of such person to whom permission has been granted pursuant to the Hunting Program. The approval of the Hunting Program by Grantor does not create a duty of care for Grantor or a ground for liability against Grantor for injury to person or property.

(e) <u>Reservation of Rights.</u> Grantee's rights under this Easement are expressly made subject to Grantor's reserved rights under Section 4 and all other easements, covenants, conditions, restrictions, reservations, rights and rights-of-way of record, apparent or of which Grantee has actual notice as of the date of recordation of this Grant.

(f) <u>Assignment by Grantee.</u> Grantee may assign its rights and obligations under this Grant only to an organization that is (1) approved by the Grantor and FWS which approval shall not be unreasonably withheld, and (2) a public agency or a qualified organization at the time of transfer under section 170(h) of the Internal Revenue Code of 1986, as amended (26 U.S.C. § 170(h), or any successor provision applicable), and the applicable regulations thereunder, and (3) authorized to acquire and hold a conservation easement under California Civil Code Section 815 et seq. (or any successor provision then applicable).

(g) <u>No Abandonment.</u> Grantee shall not abandon its rights and obligations under this
 Grant. In the event Grantee is unwilling or unable to carry out Grantee's obligations under this
 Grant, then Grantee shall transfer the Easement to a public entity or qualified organization
 willing to assume Grantee's rights and obligations, in accordance with Section 2(f)(1), (2) and
 (3). Any transfer of the Easement shall be approved by FWS and Grantor.

### 3. No Encumbrances.

Neither Grantor nor Grantee shall suffer or permit to be enforced against the Conservation Easement Property, or any portions thereof, any mechanics', material men's, contractors' or subcontractors' liens or any claim for damage arising from any services, supplies, labor or materials furnished or alleged to have been furnished to or for Grantor or Grantee at or for use on the Conservation Easement Property, and each party shall promptly pay or cause to be paid all of said liens, claims or demands caused by such party before any action is brought to enforce the same. If any such lien shall at any time be recorded against the Conservation Easement Property as a result of the foregoing, and the party causing the same shall fail, within 60 days after such recording, to either (I) pay and discharge the underlying claim and cause a lien release to be recorded or (ii) furnish to the other party a surety bond or other security reasonably satisfactory to the other party protecting the other party against liability for such lien and holding the

Conservation Easement Property free from the effect of such lien, then the other party may, but shall not be obligated to, take such action or pay such amounts as may be necessary to remove such lien, and the failing party shall immediately pay to the other party the amount so expended, together with interest thereon at the rate of 10% per annum accruing from the date of such payment until paid in full. Notwithstanding the foregoing, for so long as Grantee is the State of California, nothing herein shall be deemed to affect Grantor's obligation or duty to pay any claims for money or damages that are governed by the Tort Claims Act, Government Code section 810 et seq.

4. Reserved Rights and Uses and Responsibilities of Grantor.

(a) <u>Utilities and Uses.</u> The Easement is subject to the easements, covenants, conditions, restrictions, reservations, rights and rights-of-way of record, apparent or of which Grantee has actual notice, and Grantor's use and maintenance of existing wells, appurtenant structures, waterlines, canals and roadways as of the date this Grant is recorded in the Official Records of the County of Kern, and such additional easements, wells, appurtenant structures, waterlines, canals and roadways as Grantor shall designate at any time after the date of recordation of this Grant, subject to the prior written approval of Grantee and FWS, which approval shall not be unreasonably withheld, and compliance with all applicable laws and regulations.

(b) <u>Water Storage and Extraction.</u> Grantor shall have the right to install, construct, repair, maintain, and operate water recovery and water conveyance facilities, including, but not limited to, water wells, pipelines, recovery canals, pumps, and appurtenant facilities such as pump sheds, fences and access roads, as permitted under the Habitat Conservation Plan. Grantor shall have the right to store water in the subsurface of the Conservation Easement Property. Grantor shall have the right to drill additional extraction wells in the Conservation Easement Property, and build the improvements and infrastructure necessary to support the additional extraction wells, such as pump sheds, fences, access roads, pipelines and canals, as permitted under the Habitat Conservation Plan.

(c) <u>Grazing.</u> Grantor shall have the right to use the Conservation Easement Property for grazing purposes, or to permit grazing, if permitted by, and in accordance with, the Habitat Conservation Plan while it is in effect and in accordance with the Permanent Management Plan while it is in effect.

(d) <u>Prevention of Trespass; Fencing</u>. Grantor shall undertake all reasonable actions to prevent the unlawful entry or trespass by persons whose activities may degrade or harm the conservation values of the Conservation Easement Property. Fencing shall be installed and

maintained only in accordance with the Habitat Conservation Plan while it is in effect and in accordance with the Permanent Management Plan while it is in effect.

(e) <u>Costs of Management.</u> Grantor retains all responsibilities and shall bear all costs of any kind relating to the ownership, operation, upkeep, and maintenance of the Conservation Easement Property. The obligation to provide adequate funding to maintain the conservation values of the Conservation Easement Property shall be perpetual. Pursuant to the KWB HCP and related Implementation Agreement, Grantee has established a non-wasting Endowment Account to assure funding. The Implementation Agreement requires Grantor to commence preparing five years prior to the termination of the associated permits and authorizations, and have approved by Grantee and FWS, a Permanent Management Plan for the Conservation Easement Property and certain other property. After the Habitat Conservation Plan, Implementation Agreement and associated permits and authorizations have expired, the Conservation Easement Property will be managed in accordance with the terms of this Grant and the Permanent Management Plan.

### 5. Sale of Fee Interest.

Grantor may transfer the fee title interest or grant a security interest in the Conservation Easement Property provided it gives Grantee and FWS not less than 30 days prior written notice of its intent to transfer such fee title interest. Notice shall be given in the manner required in this Grant. Grantor agrees to incorporate the terms of this Grant in any deed or other legal instrument by which Grantor divests itself of any interest in all or a portion of the Conservation Easement Property. The failure of Grantor to perform any act required by this section shall not impair the viability of this Grant or limit its enforceability in any way. Grantor may lease the Conservation Easement Property, or any portion thereof, for grazing purposes and may convey other interests in such lands only as expressly permitted by the Habitat Conservation Plan and related Implementation Agreement by and among FWS, Grantee and Grantor and related Conservation Bank Agreement by and among FWS, Grantee and Grantor.

6. Insurance.

(a) <u>Requisite Coverages.</u> For so long as Grantor is KWBA, Grantee shall, at all times during Grantor's ownership of the Conservation Easement Property, at its sole cost and expense, obtain and thereafter maintain comprehensive general liability and automobile insurance (including non-owned auto), which shall provide a 30-day notice to Grantor in the event of cancellation or any material change in coverage. The foregoing insurance policies shall reflect that the policy is primary insurance as respects any claim, loss or liability arising directly or indirectly from any of Grantee's activities on the Conservation Easement Property, and any other insurance maintained by Grantor shall be considered noncontributing. This liability insurance

must be in a form satisfactory to Grantor and written with limits of liability not less than \$1,000,000 combined single limit bodily injury and property damage liability per occurrence covering the activities and obligations contemplated of Grantee under this Grant. Grantee shall furnish a Certificate of Insurance (or, if requested by Grantor, copy of the policy) evidencing the foregoing coverage to Grantor for approval. Grantee shall also maintain workers' compensation insurance in an amount required by law, together with employers' liability insurance. Grantee shall provide Grantor with evidence of the worker's compensation and employer's liability insurance coverage, with a waiver of subrogation agreement by the insurance carrier as respects Grantor. Nothing in this paragraph shall limit Grantee's obligations under the other provisions of this Grant. Any policies required hereunder may be made a part of a blanket policy of insurance, so long as such blanket policy contains all of the provisions required herein and does not in any way reduce the coverage, impair the rights of Grantor hereunder or negate the requirements of this Grant.

(b) <u>Self-Insurance.</u> So long as Grantee is a subdivision of the State of California and the State of California self-insures, Grantee's liability shall be governed by the laws of the State of California relating to the payment of claims against the State and Grantee shall not be required to obtain insurance or furnish evidence of insurance. If at any time Grantee is not a subdivision of the State of California, Grantee shall not self-insure any portion of the insurance required under this section without the express written consent of Grantor, which consent may be withheld by Grantor in its sole and absolute discretion.

(c) <u>Release/Waiver of Subrogation.</u> Grantee, for itself and its successors, hereby releases and discharges Grantor from all claims and liabilities arising from or caused by any hazard covered by the insurance coverage required herein in connection with the activities conducted by Grantee on the Conservation Easement Property pursuant to this Grant, regardless of the cause of the damage or loss.

(d) <u>Obligations.</u> Nothing herein shall limit Grantee's obligations under the other provisions of this Grant. The insurance required to be maintained hereunder shall insure against any acts or omissions of Grantee, provided nothing herein shall be interpreted to waive any rights Grantor may have as to any of Grantee's insurance nor shall Grantor be required to make a claim against any such Grantor's insurance.

(e) <u>Grantor's Obligations.</u> To the extent Grantor enters the Conservation Easement Property under the Easement, then Grantor shall comply with the insurance provisions of this section 6 applicable to Grantee prior to its entry onto the Conservation Easement Property.

7. Taxes.

Grantor shall pay before delinquency all taxes, assessments, fees, and charges of whatever

description levied on or assessed against the Conservation Easement Property by competent authority (collectively "taxes"), except that Grantor shall have no obligation to pay any taxes or assessments which may be levied against the Easement itself, as opposed to the underlying fee and Grantor shall furnish Grantee with satisfactory evidence of payment of taxes and assessments upon request. Grantee shall be responsible regarding the imposition of any taxes or assessments levied against the Easement itself, it being understood that while the Easement is held by a governmental entity for public benefit purposes, such Easement should be exempt from all such taxes and assessments.

# 8. Notices.

Any notice, demand, request, covenant, approval, or other communication to be given by a party to the other(s) shall be given by personal service, telegram, or express mail, Federal Express, DHL or any other similar form of airborne/overnight delivery service, or mailing in the United States mail, postage prepaid, certified and return receipt requested, addressed to the parties at their respective addresses as follows:

To Grantor:	Kern Water Bank Authority 1620 Mill Rock Way, Suite 500 Bakersfield, CA 933
With a copy to:	Robert D. Thornton, Esq. Nossaman LLP 18101 Von Karman, Suite 1800 Irvine, California 92612
To Grantee:	California Department of Fish and Wildlife Regional Manager, Region 4 1234 East Shaw Avenue Fresno, California 93710 Attention: Director
With a copy to:	General Counsel California Department of Fish and Wildlife 1416 Ninth Street Sacramento, California 94814
To FWS:	U.S. Fish and Wildlife Service 2800 Cottage Way, Room W2605 Sacramento, CA 95825

With a copy to:

## Regional Solicitor 2800 Cottage Way Sacramento, CA 95825

Any such notice shall be deemed to have been given upon delivery or forty-eight (48) hours after deposit in the mail as aforesaid. Either party may change the address at which it desires to receive notice upon giving written notice of such request to the other parties.

9. Recordation.

Grantee shall promptly record this instrument in the official records of Kern County, California.

10. Miscellaneous Provisions.

(a) <u>Controlling Law.</u> This Grant shall be governed by and interpreted in accordance with the laws of the State of California and applicable Federal laws.

(b) <u>Liberal Construction</u>. Any general rule of construction to the contrary notwithstanding, this Grant shall be liberally construed in favor of the grant to effect the purpose of this Grant and the policy and purpose of Civil Code Section 815 et seq. If any provision in this instrument is found to be ambiguous, an interpretation consistent with the purposes of this Grant that would render the provision valid shall be favored over any interpretation that would render it invalid.

(c) <u>Severability</u>. If any provision of this Grant, or the application thereof to any person or circumstances, is found to be invalid, the remainder of the provisions of this Grant, or the application of such provision to persons or circumstances other than those as to which it is found to be invalid, as the case may be, shall not be affected thereby.

(d) <u>No Rights in Public.</u> Nothing herein contained shall be deemed to be a gift or dedication of any portion of the Conservation Easement Property to or for the general public, it being the intention of the parties hereto that this Grant shall be strictly limited to and for the purposes herein expressed.

(e) <u>Waiver; Remedies.</u> No delay on the part of any party hereto in exercising any right, power or privilege hereunder shall operate as a waiver thereof, nor shall any waiver on the part of any party hereto of any right, power or privilege hereunder operate as a waiver of any other right, power or privilege hereunder, nor shall any single or partial exercise of any right, power or privilege hereunder preclude any other or further exercise thereof or the exercise of any other right, power or privilege hereunder.

(f) <u>Successors.</u> The covenants, terms, conditions and restrictions of this Grant shall be binding upon and inure to the benefit of the parties hereto and each of their respective successors and assigns, and shall continue as a servitude running in perpetuity with the Conservation Easement Property. This Grant shall be binding upon and shall inure to the benefit of Grantor and its successors and assigns and Grantee and its assigns.

(g) <u>Captions.</u> The captions in this Grant have been inserted solely for convenience of reference and are not a part of this Grant and shall have no effect upon construction or interpretation.

(h) <u>Counterparts.</u> The parties may execute this Grant in two or more counterparts, which shall, in the aggregate, be signed by both parties; each counterpart shall be deemed an original.

(I) <u>No Other Obligations.</u> This Grant imposes no other obligations or restrictions on Grantor and neither its successors nor any person or entity claiming under them shall be in any way restricted from using the Conservation Easement Property in a customary manner except as provided herein.

(j) <u>Entire Agreement.</u> This instrument sets forth the entire agreement of the parties with respect to the grant of easement and supersedes all prior discussions, negotiations, understandings or agreements relating to the grant.

# Remedies.

If Grantee or FWS determines that Grantor is in violation of the terms of this Grant or that a violation is threatened, Grantee or FWS shall give written notice to Grantor of such violation and demand corrective action sufficient to cure the violation and, where the violation involves injury to the easement resulting from any use or activity inconsistent with the purpose of this Grant, to restore the portion of the Easement so injured. If Grantor fails to cure the violation within 15 days, or fails to continue diligently to cure such violation until finally cured, Grantee and/or FWS may bring an action at law or in equity in a court of competent jurisdiction to enforce the terms of this Grant, to enjoin the violation ex parte as necessary, by temporary or permanent injunction to recover any damages to which Grantee and/or FWS may be entitled for violation of the terms of this Grant, or injury to any conservation values protected by this Grant, including adverse impacts to any threatened or endangered species, or sensitive species, and to require the restoration of the Easement to the condition that existed prior to any such injury. If Grantee and/or FWS determines that circumstances require immediate action to prevent or to mitigate significant damage to the conservation values of the Easement, Grantee and/or FWS may pursue its remedies under this paragraph without prior notice to Grantor or without waiting for the period provided for cure to expire. The rights of Grantee and FWS under this paragraph apply equally in the event of either actual or threatened violations of the terms of this Grant, and Grantor agrees that Grantee's and FWS's remedies at law for any violation of the terms of this Grant are inadequate and that Grantee and/or FWS shall be entitled to the injunctive relief described in this section, both prohibitive and mandatory, in addition to such other relief to which Grantee and/or FWS may be entitled, including specific performance of the terms of this Grant, without the necessity of proving either actual damages or the inadequacy of otherwise available legal remedies. Grantee's and FWS's remedies described in this paragraph shall be cumulative and shall be in addition to all remedies now or hereafter existing at law or in equity. Furthermore, the provisions of Civil Code Section 815 et seq. are incorporated herein by this reference and this Grant is made subject to all of the rights and remedies set forth therein. If at any time in the future, Grantor or its successors and assigns or any subsequent transferee uses or threatens to use such lands for purposes not in conformance with the stated conservation purposes contained herein, notwithstanding Civil Code Section 815 et seq., California Attorney General and FWS each have standing as an interested party in any proceeding affecting this Grant. If Grantor or if Grantee and/or FWS fails to exercise any right or fails to enforce any obligation of this Grant, such failure shall not be deemed to waive any other right which Grantor or Grantee and/or FWS may hold, including subsequent exercise of the same right to subsequent enforcement of the same obligation. Nothing contained in this Grant shall be construed to entitle Grantee and/or FWS to bring any action against Grantor for any injury to or change in the easement resulting from causes beyond Grantor's control, including, without limitation, fire, flood, storm, earth movement or from any prudent action taken by Grantor under emergency conditions to prevent, abate or mitigate significant injury to the Easement resulting from such causes.

IN WITNESS WHEREOF, Grantor and Grantee have entered into this Grant as of the day and year first above written.

GRANTOR: KERN WATER BANK AUTHORITY, a joint powers authority

By:

William D. Phillimore Chairman APPROVED AS TO FORM: Nossaman LLP

By:

Robert Thornton, Authority Counsel

GRANTEE: CALIFORNIA DEPARTMENT OF FISH AND WILDLIFE

By:\_\_\_\_\_

Title:

APPROVED AS TO FORM:

By: Agency Counsel

AGREED: UNITED STATES FISH AND WILDLIFE SERVICE

By:\_\_\_\_\_

Title:

APPROVED AS TO FORM:

By:\_\_\_\_\_\_Agency Counsel

# EXHIBIT A

# KERN WATER BANK AUTHORITY

# 2013 CONSERVATION EASEMENT PARCEL LEGAL DESCRIPTION

# CERTIFICATE OF ACCEPTANCE

This is to certify that the interest in real property conveyed by the within Conservation Easement to the California Department of Fish and Wildlife is hereby accepted by the undersigned officer on behalf of the Grantee.

CALIFORNIA DEPARTMENT OF FISH AND WILDLIFE

By:\_\_\_\_\_

Title:\_\_\_\_\_

## AMENDMENT NO. 16 TO THE ENVIRONMENTAL INDEMNITY

This Amendment No. 16, dated May 1, 2016, to the Environmental Indemnity Agreement dated October 2, 1997 by Kern Water Bank Authority as indemnitor in favor of the California Department of Fish and Wildlife (the "Environmental Indemnity") is made by Kern Water Bank Authority, a California joint powers authority as Indemnitor ("Indemnitor") in favor of the California Department of Fish and Wildlife ("Indemnitee").

# RECITALS

A. It is the intent of Indemnitor and Indemnitee that the Environmental Indemnity apply to all land within the Kern Water Bank on which Indemnitor has granted a conservation easement to Indemnitee.

B. Pursuant to the Kern Water Bank Natural Community Conservation Plan / Habitat Conservation Plan Conservation Bank Agreement, Indemnitor is concurrently herewith granting a conservation easement to Indemnitee on approximately 32 Acres of land ("Conservation Easement Land") within the Kern Water Bank.

## AGREEMENT

NOW, THEREFORE, for valuable consideration, the receipt and sufficiency of which are acknowledged by Indemnitee, Indemnitor agrees, represents and warrants for the benefit of Indemnitee, its successors and assigns that the Environmental Indemnity is hereby amended such that the obligations of Indemnitor under the Environmental Indemnity apply to the Conservation Easement Land.

## KERN WATER BANK AUTHORITY

# Appendix J

# **Financial Statements**



This page intentionally left blank.

Financial Statements

December 31, 2019 and 2018

# CONTENTS

	Page(s)
Independent Auditor's Report	1 - 2
Management's Discussion and Analysis (Required Supplementary Information)	3 - 9
Basic Financial Statements	
Statements of Net Position	10 - 11
Statements of Revenues, Expenses and Changes in Net Position	12
Statements of Cash Flows	13 - 14
Notes to Basic Financial Statements	15 - 34
Supplementary Information	
Schedules of Revenues	35
Schedules of Expenses	36
Independent Auditor's Report on Internal Control over Financial Reporting and on Compliance and Other Matters Based on an Audit of the Basic Financial	
Statements Performed in Accordance with Government Auditing Standards	37 - 38

CERTIFIED PUBLIC ACCOUNTANTS

BROWN

BAKERSFIELD OFFICE (MAIN OFFICE)

4200 TRUXTUN AVENUE SUITE 300 BAKERSFIELD, CA 93309 TEL 661.324.4971 FAX 661.324.4997 EMAIL info@bacpas.com

#### **FRESNO OFFICE**

10 RIVER PARK PLACE EAST SUITE 208 FRESNO, CA 93720 TEL 559.476.3592

#### **STOCKTON OFFICE**

1919 GRAND CANAL BLVD SUITE C6 STOCKTON, CA 95207 TEL 888.565.1040

WWW.BACPAS.COM

REGISTERED with the Public Company Accounting Oversight Board and MEMBER of the American Institute of Certified Public Accountants

# BROWN ARMSTRONG

Certified Public Accountants

## **INDEPENDENT AUDITOR'S REPORT**

Board of Directors Kern Water Bank Authority Bakersfield, California

## **Report on the Financial Statements**

We have audited the accompanying Statement of Net Position of the Kern Water Bank Authority (the Authority) as of December 31, 2019 and 2018; the related Statements of Revenues, Expenses and Changes in Net Position for the fiscal years then ended; and the related notes to the financial statements, which collectively comprise the Authority's basic financial statements as listed in the table of contents.

### Management's Responsibility for the Financial Statements

Management is responsible for the preparation and fair presentation of these basic financial statements in accordance with accounting principles generally accepted in the United States of America; this includes the design, implementation, and maintenance of internal control relevant to the preparation and fair presentation of basic financial statements that are free from material misstatement, whether due to fraud or error.

### Auditor's Responsibility

Our responsibility is to express opinions on these basic financial statements based on our audits. We conducted our audits in accordance with auditing standards generally accepted in the United States of America and the standards applicable to financial audits contained in *Government Auditing Standards*, issued by the Comptroller General of the United States. Those standards require that we plan and perform the audits to obtain reasonable assurance about whether the basic financial statements are free from material misstatement.

An audit involves performing procedures to obtain audit evidence about the amounts and disclosures in the basic financial statements. The procedures selected depend on the auditor's judgment, including the assessment of the risks of material misstatement of the basic financial statements, whether due to fraud or error. In making those risk assessments, the auditor considers internal control relevant to the Authority's preparation and fair presentation of the basic financial statements in order to design audit procedures that are appropriate in the circumstances, but not for the purpose of expressing an opinion on the effectiveness of the Authority's internal control. Accordingly, we express no such opinion. An audit also includes evaluating the appropriateness of accounting policies used and the reasonableness of significant accounting estimates made by management, as well as evaluating the overall presentation of the basic financial statements.

We believe that the audit evidence we have obtained is sufficient and appropriate to provide a basis for our audit opinion.

## Opinions

In our opinion, the basic financial statements referred to above present fairly, in all material respects, the respective net position of the Authority as of December 31, 2019 and 2018, and the respective changes in net position and cash flows thereof for the fiscal years then ended in accordance with accounting principles generally accepted in the United States of America.

#### **Other Matters**

#### Required Supplementary Information

Accounting principles generally accepted in the United States of America require that the management's discussion and analysis on pages 3 through 9 be presented to supplement the basic financial statements. Such information, although not a part of the basic financial statements, is required by the Governmental Accounting Standards Board who considers it to be an essential part of financial reporting for placing the basic financial statements in an appropriate operational, economic, or historical context. We have applied certain limited procedures to the required supplementary information in accordance with auditing standards generally accepted in the United States of America, which consisted of inquiries of management about the methods of preparing the information and comparing the information for consistency with management's responses to our inquiries, the basic financial statements, and other knowledge we obtained during our audit of the basic financial statements. We do not express an opinion or provide any assurance on the information provide any assurance.

#### Other Supplementary Information

Our audits were conducted for the purpose of forming an opinion on the financial statements that collectively comprise the Authority's basic financial statements. The other supplementary information, as noted in the table of contents, is presented for purposes of additional analysis and is not a required part of the basic financial statements.

The other supplementary information is the responsibility of management and was derived from and relates directly to the underlying accounting and other records used to prepare the basic financial statements. Such information has been subjected to the auditing procedures applied in the audit of the basic financial statements and certain additional procedures, including comparing and reconciling such information directly to the underlying accounting and other records used to prepare the basic financial statements or to the basic financial statements themselves, and other additional procedures in accordance with auditing standards generally accepted in the United States of America. In our opinion, the other supplementary information, as noted in the table of contents, is fairly stated, in all material respects, in relation to the basic financial statements as a whole.

### Other Reporting Required by Government Auditing Standards

In accordance with *Government Auditing Standards*, we have also issued our report dated April 24, 2020, on our consideration of the Authority's internal control over financial reporting and on our tests of its compliance with certain provisions of laws, regulations, contracts, and grant agreements and other matters. The purpose of that report is to describe the scope of our testing of internal control over financial reporting and compliance and the results of that testing, and not to provide an opinion on internal control over financial reporting or on compliance. That report is an integral part of an audit performed in accordance with *Government Auditing Standards* and should be considered in assessing the results of our audits.

BROWN ARMSTRONG ACCOUNTANCY CORPORATION

Brown Armstrong Accountancy Corporation

Bakersfield, California April 24, 2020

# Management's Discussion and Analysis

As management of the Kern Water Bank Authority (the Authority), we offer readers of the Authority's financial statements this narrative overview and analysis of the Authority's financial performance during the fiscal years ended December 31, 2019 and 2018. Please read it in conjunction with the Authority's financial statements, which follow this section.

The Authority is a Joint Powers Authority, established October 16, 1995, under the Joint Exercise of Powers Act. The Authority operates the Kern Water Bank (KWB), which is an area of land (approximately 20,600 acres) located in the southwest portion of the San Joaquin Valley uniquely suited for water recharge, water recovery and habitat preservation.

The Authority is a public agency, whose participants are the Kern County Water Agency, water storage districts, water districts and a mutual water company. The Authority oversees the day-to-day operations of the KWB on behalf of the Participants.

The Authority recharges, recovers and stores water on behalf of the Participants. The Authority's governing body is a seven-member Board of Directors (Board), comprised of Participant representatives, which includes a Chairman and a Vice-Chairman.

Participants receive water from a number of sources including the State Water Project (SWP), the Central Valley Project, and the Kern River. Participants recognized the benefit of developing the KWB lands and constructed recharge basins, recovery wells, canals and other banking facilities on a portion of the KWB lands while preserving the land for habitat conservation. Participants, under the Authority, utilize these banking facilities to create a more reliable water supply.

Hydrological patterns tend to be cyclical, often creating multiple years of abundant water supply followed by multiple years of water supply shortage. Participants have, or acquire, water surplus to their annual needs in wet years and place it in storage in the KWB for future recovery. This provides Participants with a unique water supply regulation tool.

Wet conditions returned in 2019 and the Authority was able to recharge approximately 337,000 acrefeet of water from February through December.

Conditions in 2018 were dry, but water available from the previous year helped alleviate conditions. The Authority recharged approximately 13,000 acre-feet of water in January and February and recovered approximately 38,000 acre-feet of water from March through September 2018.

# Management's Discussion and Analysis

# Financial Highlights

The Authority's long-term debt decreased by \$152,000 from \$10.9 million to \$10.7 million. This was due to acquiring a new loan in 2019 with MUFG Union Bank, NA (Union Bank) to eliminate the debt owed to the bond investors, to the State of California Department of Water Resources (DWR), and to terminate the swap agreement. See Note 4 of the financial statements regarding Long-Term Debt.

The Authority's total assets decreased by \$1.5 million, or 2.03%, over the course of 2019, largely because of the decrease in restricted assets due to the elimination of reserve funds required by previous debt.

The Authority's total revenues decreased from \$8.3 million to \$6.6 million because the Participant assessment for the bond payment was not required, due to debt being retired, and there was a decrease in fees charged for operations. There was also a reduction in capital improvement assessments from the Participants (revenue) as working capital was used to fund construction. Total expenses decreased from \$7.8 million to \$7.6 million because of decreased electricity charged for operations.

# **Overview of the Financial Statements**

This annual financial report includes this management's discussion and analysis, the independent auditor's report, the basic financial statements of the Authority and selected supplementary information. The financial statements also include notes that explain in more detail some of the information in the financial statements.

# **Required Financial Statements**

The financial statements of the Authority report information of the Authority using accounting methods similar to those used by private sector companies. These statements offer short and long-term financial information about its activities. The Statement of Net Position includes all of the Authority's assets, deferred outflows of resources, liabilities and deferred inflows of resources and provides information about the nature and amounts of investments in resources (assets) and the obligations to Authority creditors (liabilities). It also provides the basis for evaluating the capital structure of the Authority and assessing the liquidity and financial flexibility of the Authority.

All of the current year's revenues and expenses are accounted for in the Statement of Revenues, Expenses and Changes in Net Position. This statement can be used to determine whether the Authority has successfully recovered all of its costs through its user fees and other charges, its profitability, and its credit worthiness. It also reconciles the beginning net position balance to the ending net position balance.

The final required financial statement is the Statement of Cash Flows. This statement reports cash receipts, cash payments, and net changes in cash resulting from operations, financing, and investing activities and provides answers to such questions as where did cash come from, what was cash used for, and what was the change in the cash balance during the reporting period.

# Financial Analysis of the Authority

One of the most important questions asked about the Authority's finances is, "Has the Authority met all of its financial obligations in 2019?" The Statement of Net Position and the Statement of Revenues, Expenses and Changes in Net Position report information about the Authority's activities in a way that will help answer this question. These statements report the net position of the Authority and the changes in it. One can think of the Authority's net position - the difference between assets, deferred inflows of resources, deferred outflows of resources and liabilities - as one way to measure financial health or financial position. However, one will need to consider other non-financial factors such as changes in economic conditions, population growth, and new or changed government legislation.

# Net Position

To begin our analysis, a summary of the Authority's Statements of Net Position is presented in the following table.

# Condensed Statements of Net Position December 31, 2019 and 2018 (000's)

	20	)19	 2018	Dollar Thange	Percentage Change
Current Assets Capital Assets - Net Restricted Assets		7,059 54,402 -	\$ 8,233 63,092 1,614	\$ (1,174) 1,310 (1,614)	(14.26) % 2.08 % (100.00) %
Total Assets Deferred Outflows of Resources		-	 72,939 372	 (1,478) (372)	(2.03) % (100.00) %
	\$ 7	71,461	\$ 73,311	\$ (1,850)	(2.52) %
Current Liabilities Long-Term Debt Total Liabilities		5,139 10,721 15,860	\$ 5,900 10,873 16,773	\$ (761) (152) (913)	(12.90) % (1.40) % (5.44) %
Net Investment in Capital Assets Restricted Unrestricted Total Net Position		53,681 - 1,920 55,601	 50,842 1,614 4,082 56,538	 2,839 (1,614) (2,162) (937)	5.58 % (100.00) % (52.96) % (1.66) %
	\$ 7	71,461	\$ 73,311	\$ (1,850)	(2.52) %

# Management's Discussion and Analysis

The decrease in current assets from the year ended 2018 to 2019 of 14.26% is largely due to a decrease in cash at year-end. The increase in capital assets is due to offsetting investments in facilities and depreciation. The decrease in restricted assets is because the Union Bank loan does not require a reserve. The bond reserve was used to redeem the bonds and the DWR Loan reserve was used to pay off the DWR loan. The decrease in total liabilities of 5.44% is due, primarily, to a decrease in the current maturities of long-term debt at year end.

The following chart summarizes the Comparative Statements of Revenues, Expenses and Changes in Net Position.

# Condensed Statements of Revenues, Expenses and Changes in Net Position For the Years Ended December 31, 2019 and 2018 (000's)

	 2019	 2018	Dollar hange	Percentage Change
Operating Revenues, Net Nonoperating Revenues	\$ 6,315 304	\$ 7,110 1,163	\$ (795) (859)	(11.18) % (73.86) %
Total Revenues	 6,619	 8,273	 (1,654)	(19.99) %
Operating Expenses Nonoperating Expenses Total Expenses	 6,634 922 7,556	 7,227 591 7,818	 (593) 331 (262)	$ \begin{array}{r} (8.21) \% \\ 56.01 \% \\ (3.35) \% \end{array} $
Change in Net Position	(937)	455	(1,392)	
Net Position, Beginning of Year	 56,538	 56,083	 455	
Net Position, End of Year	\$ 55,601	\$ 56,538	\$ (937)	

Operating revenues in 2019 were \$6.3 million compared to \$7.1 million in 2018. The decrease in revenues is because of a decrease in fees charged for operations. Operating expenses in 2019, which included \$1.8 million of depreciation expense, were \$6.6 million. This is a decrease of 8.21% from the 2018 operating expenses of \$7.2 million, which included \$1.7 million of depreciation expense. The decrease in expenses is due to decreased electricity charges for operations. Total expenses exceeded total revenues in 2019.

# **Budgetary Highlights**

The Authority adopts an annual budget to project the coming year's administrative, land management, and general maintenance operations. The budget includes the proposed expenses and the means of financing them. The Authority's budget remains in effect the entire year. Budget-to-actual comparisons were analyzed by management throughout the year; however, it is not reported on, nor shown in, the financial statements section of this report.

A December 31, 2019 budget-to-actual comparison is presented in the following table:

# General and Administrative (G&A) Budget vs. Actual Comparison For the Year Ended December 31, 2019 (000's)

	Actual		B	Budget	Var	riance
G&A Revenues	\$	2,750	\$	2,750	\$	-
Other G&A Revenues		186		85		101
Total G&A Revenues		2,936		2,835		101
G&A Expenses		3,002		2,835		167
Net Loss	\$	(66)	\$	_	\$	(66)

The Authority collected semi-annual G&A assessments for the year ended December 31, 2019. The G&A revenues were over budget by \$101,000, which is due to higher than expected grazing income, easement fees, and interest income. The G&A expenses are administrative expenses, such as payroll and benefits, equipment and supplies, general maintenance, and legal fees. The 2019 G&A actual expenses were more than expected largely due to higher than anticipated legal bills.

The Authority collects estimated fees from Participants for their recharge and recovery activity based on usage. These fees and expenses, in addition to offsetting debt service assessments and payments, are not included in the annual G&A budget.

# Management's Discussion and Analysis

## Capital Assets

As of December 31, 2019, the Authority had invested \$90.7 million in total capital assets as shown in the following table:

# Capital Assets December 31, 2019 and 2018 (000's)

	 2019	 2018	Dollar hange	Percentage Change	_
Land	\$ 25,916	\$ 25,916	\$ -	-	%
Wells - Recovery	40,060	40,058	2	-	%
Canals and Related Facilities	12,900	12,900	-	-	%
Earthwork - Recharge	7,216	6,087	1,129	18.55	%
Pumps - Recharge	568	568	-	-	%
Roads and Fences	1,028	972	56	5.76	%
Equipment	160	160	-	-	%
Office Equipment and Furniture	51	51	-	-	%
Trucks and Autos	261	216	45	20.83	%
Buildings and Structures	207	207	-	100.00	%
Construction in Progress	 2,330	 479	 1,851	386.43	%
Total Capital Assets	90,697	87,614	3,083	3.52	%
Less: Accumulated Depreciation	 26,295	 24,522	 1,773	7.23	%
Total Net Capital Assets	\$ 64,402	\$ 63,092	\$ 1,310	2.08	%

Total capital assets net of depreciation increased from \$63.1 million at December 31, 2018 to \$64.4 million at December 31, 2019. This change reflects the balance of investments in facilities and depreciation.

# Debt Service Requirements

At the April 2, 2019 Board meeting, the Authority's Board approved establishing a term loan (\$25,000,000 line of credit) and a revolving loan (\$5,000,000 line of credit) with Union Bank. It closed on April 5, 2019. The DWR loan, the variable rate demand bonds, and the swap agreement were paid off and terminated. See next page and Note 4 of the financial statements. The current outstanding balance for the term loan is \$10,721,000 and nothing has been drawn on the \$5,000,000 revolving account. The loan is to be repaid with annual principal payments beginning January 31, 2021, based on a twenty-three year amortization schedule, and is to be repaid in full on March 31, 2026.

# Management's Discussion and Analysis

Between 1999 and 2002, the Authority received a \$5 million loan from the DWR. The proceeds of this loan were used to complete a portion of the Master Plan Construction Project, and the Authority made monthly deposits into a fiscal service agent account for semi-annual principal and interest payments. On April 2, 2019, the loan was paid in full. As of December 31, 2019, the outstanding principal on this loan was \$-0-.

On November 25, 2003, the Authority received \$27 million in proceeds from the issuance of two series of variable rate demand bonds, Series 2003A (tax exempt) and Series 2003B (taxable). The proceeds from this bond issuance were designated to pay off a 1999 Bank of America loan, fund the Authority's 50% match for a DWR Proposition 13 grant to construct the River Area well and pipeline project, enhance recharge basin capacities, expand security fencing and roads, and possibly build an office facility on the Kern Water Bank property.

As part of the bond issuance, Zions First National Bank, Trustee, established restricted cash accounts, including a \$1 million Reserve Fund. The remainder of the bond proceeds was placed, primarily, in the Project Fund to be used for the construction projects. The final requisition was drawn in 2007.

Principal was payable in annual installments, or mandatory redemptions, of \$1.08 million due on July 1, beginning in 2004 and were to end in 2028 (maturity). Variable interest on the two series of bonds was accrued weekly and paid monthly. On April 5, 2019, the bonds were redeemed. The principal amount owed on the bond issuances as of December 31, 2019 was \$-0-.

On July 27, 2005, the Authority entered into an Interest Rate Master Agreement with Wells Fargo Bank, N.A. which established a fixed interest rate swap on the outstanding balance of the Series A and Series B bonds through July 1, 2023, in which the Authority paid interest at 3.86% and 4.75%, respectively, in exchange for receiving a Bond Market Association (BMA) rate and a London Interbank Offered Rate (LIBOR), respectively. Payments were made monthly. On April 4, 2019, the swap termination fees were paid and the swap agreement was terminated.

# Kern Integrated Regional Water Management Implementation Grant

In 2014, the Kern Integrated Regional Water Management project proposal received final approval by the DWR. The Authority's portion of the project had an estimated cost of \$3 million, of which a 25% match was provided by the Authority. The Authority was the lead agency with the DWR on the project. The Authority's portion of the grant was finished in 2018, however, staff continued to be the lead agency for the project. On March 7, 2019, DWR issued a grant closure letter notifying the Authority that the contractual obligations for the grant had been fulfilled.

# Contacting the Authority's Management

This annual financial report is designed to provide our customers and creditors with a general overview of the Authority's finances and to demonstrate the Authority's accountability for the money it receives. If you have questions about this report or need additional financial information, contact the Kern Water Bank Authority, 1620 Mill Rock Way, Suite 500, Bakersfield, CA 93311.

# Statements of Net Position December 31, 2019 and 2018

ASSETS AND DEFERRED OUTFLOWS OF RESOURCES	2019	2018
Current Assets		
Cash and cash equivalents	\$ 6,396,513	\$ 7,818,288
Accounts receivable	657,318	395,546
Prepaid expenses	5,316	6,250
Interest receivable	34	12,695
	7,059,181	8,232,779
Capital Assets, net of accumulated depreciation	64,401,713	63,091,743
Restricted Assets		1,613,950
Total Assets	71,460,894	72,938,472
Deferred Outflows of Resources		
Deferred outflow of interest rate swap		371,834

\$ 71,460,894 \$ 73,310,306

See Notes to Basic Financial Statements.

LIABILITIES AND NET POSITION	2019	2018
Current Liabilities	٩	
Current maturities of long-term debt	\$ -	\$ 1,377,796
Accounts payable	1,178,761	1,212,293
Accounts payable, water transfers	1,308,978	934,823
Participant reimbursements payable	2,257,399	2,029,990
Accrued interest payable	33,881	7,284
Mitigation funds payable	360,141	338,076
	5,139,160	5,900,262
<b>T T T T T T T T T T</b>		
Long-Term Liabilities	10 501 000	
Line of credit	10,721,000	-
Long-term debt, less current maturities	-	10,500,638
Fair value of interest rate swap	-	371,834
	10,721,000	10,872,472
Total Liabilities	15,860,160	16,772,734
Net Position		
Net investment in capital assets	53,680,713	50,841,475
Restricted for debt service		1,613,950
Unrestricted	1,920,021	4,082,147
	55,600,734	56,537,572
	\$ 71,460,894	\$ 73,310,306

# Statements of Revenues, Expenses and Changes in Net Position For the Years Ended December 31, 2019 and 2018

	2019	2018
Operating revenues, net of participant refunds Operating expenses	\$ 6,314,669 (6,633,788)	\$ 7,110,452 (7,227,352)
Operating loss	(319,119)	(116,900)
Nonoperating revenues	303,941	1,162,703
Nonoperating expenses	(921,660)	(591,109)
Nonoperating income/(loss)	(617,719)	571,594
Change in net position	(936,838)	454,694
Net Position, beginning of year	56,537,572	56,082,878
Net Position, end of year	\$ 55,600,734	\$ 56,537,572

See Notes to Basic Financial Statements.

# Statements of Cash Flows For the Years Ended December 31, 2019 and 2018

	2019	2018
Cash flows from operating activities:		
Receipts from customers and participants	\$ 6,413,157	\$ 8,949,580
Payments to other suppliers for goods and services	(3,381,815)	(5,494,014)
Payments to employees for services	(656,595)	(645,933)
Net cash provided by operating activities	2,374,747	2,809,633
Cash flows from capital and related financing activities:		
Payments on long-term debt	(11,878,434)	(1,369,985)
Receipt of funds from line of credit	10,721,000	-
Payments for construction of water		
banking facilities and capital assets	(3,791,565)	(4,327,565)
Interest paid on long-term debt	(762,556)	(425,167)
Reimbursement from Participants		
for interest on construction loan	209,495	36,506
Reimbursement from Participants for annual bond fees	-	339,480
Grant payments from DWR		569,731
Net cash used in capital and related financing activities	(5,502,060)	(5,177,000)
Cash flows from investing activities:		
Receipt of interest	91,588	199,323
Net decrease in cash and cash equivalents	(3,035,725)	(2,168,044)
Cash and cash equivalents at beginning of the year	9,432,238	11,600,282
Cash and cash equivalents at end of the year	\$ 6,396,513	\$ 9,432,238

See Notes to Basic Financial Statements.

	2019	2018
<b>Reconciliation of operating loss to net cash</b> <b>provided by operating activities:</b> Operating loss	\$ (319,119)	\$ (116,900)
Adjustments to reconcile operating loss to net		
cash provided by operating activities:		
Depreciation	1,814,892	1,665,612
Loss on disposal of assets	110,785	-
Other expense	(6,203)	(135,484)
Change in operating assets and liabilities:		
Accounts receivable	(261,772)	4,010,236
Prepaid expenses	934	99,896
Accounts payable	639,010	(3,148,932)
Accounts payable, water transfers	374,155	346,443
Advanced mitigation funds	22,065	88,762
Net cash provided by operating activities	\$ 2,374,747	\$ 2,809,633
Supplemental disclosures of cash flow information:		
Reconciliation of cash and cash equivalents:		
Unrestricted cash	\$ 6,396,513	\$ 7,818,288
Restricted cash	-	1,613,950
	\$ 6,396,513	\$ 9,432,238
Noncash capital, investing and financing activities: Capital assets purchased through issuance of accounts payable	\$ 413,107	\$ 858,240
Participant refund through issuance of accounts payable	\$ 2,257,399	\$ 2,029,990
Change in fair value of interest rate swap liability	\$ 371,834	\$ 238,559

# Kern Water Bank Authority Notes to Basic Financial Statements

# Note 1. Summary of Significant Accounting Policies

# The reporting entity:

In 1995, the Monterey Agreement was signed which, among other things, modified how State Water Project water supplies are allocated and how users are charged. One of the components of the Monterey Agreement was the transfer of Kern Fan Element lands from the California Department of Water Resources (DWR) to local ownership.

Kern Water Bank Authority (the Authority) was established October 16, 1995 under the Joint Exercise of Powers Act, as amended by the First Amended and Restated Joint Powers Agreement (JPA) signed July 19, 1999. The Authority is a public agency comprised of the Kern County Water Agency, water storage districts, water districts, and a mutual water company (Participants). Water is stored in aquifers during times of surplus and recovered during times of shortage. The Authority oversees all day-to-day operations of these facilities. As organized, the Authority does not own the stored water, but rather, acts on behalf of the Participants.

# Kern Water Bank Authority Participants:

The Participants and their percentage of ownership shares are:	
Tejon-Castac Water District	2.00%
Semitropic Water Storage District	6.67%
Dudley Ridge Water District	9.62%
Kern County Water Agency	9.62%
Wheeler Ridge-Maricopa Water Storage District	24.03%
Westside Mutual Water Company	48.06%

# Management and Board of Directors:

The Authority has a full time staff to administer the day-to-day operations. The Authority's governing body is its seven-member Board of Directors (Board), which includes a Chairman and a Vice-Chairman. The joint powers agreement directs that voting is based on each member's ownership in the Authority.

# Financial reporting:

The Authority prepares its financial statements in accordance with the provisions of Governmental Accounting Standards Board (GASB) Statement No. 34, "Basic Financial Statements - and Management's Discussion and Analysis - for State and Local Governments," as amended by GASB Statement No. 63, which requires the classification of net position into three components – net investment in capital assets, restricted components of net position, and unrestricted components of net position. These classifications are defined as follows:

*Net investment in capital assets* - This component of net position consists of capital assets, including restricted capital assets, net of accumulated depreciation and reduced by the outstanding balances of any bonds, mortgages, notes, or other borrowings that are attributable to the acquisition, construction, or improvement of those assets. If there are significant unspent related debt proceeds at year end, the portion of the debt attributable to the unspent proceeds is not included in the calculation of investment in capital assets, net of related debt. Rather, that portion of the debt is included in the same net position component as the unspent proceeds.

*Restricted component of net position* - This component of net position consists of amounts with constraints placed on net position use through external constraints imposed by creditors (such as through debt covenants), grantors, contributors, or laws or regulations of other governments or constraints imposed by the law through constitutional provisions or enabling legislation.

*Unrestricted component of net position* - This component of net position consists of net position that does not meet the definition of "restricted" or "net investment in capital assets."

# Derivatives:

The Authority reports its interest rate swap in accordance with the provisions of GASB Statement No. 53, "Accounting and Financial Reporting for Derivative Instruments," as amended by GASB Statement No. 64, "Derivative Instruments: Application of Hedge Accounting Termination Provisions." GASB Statement No. 53 requires governments to measure derivative instruments, which include interest rate swaps, at fair value.

# Deferred outflows/inflows of resources:

The Authority reports increases/decreases in net position that relate to future periods as deferred outflows/inflows of resources in a separate section of the statements of net position. Deferred outflows and inflows of resources reported in the statements of net position are the results of value adjustments made for the fair value of the interest swap rate after the year end and will be recognized as a reduction of the fair value of interest rate swap liability in the following year.

# Fund accounting:

The Authority utilizes a proprietary enterprise fund category to account for its activities. Enterprise funds are used to account for operations (a) that are financed and operated in a manner similar to private business enterprises - where the intent of the governing body is that the costs (expenses, including depreciation) of providing goods or services to the general public on a continuing basis be financed or recovered primarily through user charges or (b) where the governing body has decided that periodic determination of revenues earned, expenses incurred, and/or net income is appropriate for capital maintenance, public policy, management control, accountability or other purposes. Other items not properly included among operating revenues are reported as nonoperating revenues. All assets and liabilities associated with an enterprise fund's activities are included on its statement of net position.

# **Basis of accounting**:

The accompanying financial statements are reported using the economic resources measurement focus and the accrual basis of accounting, in conformity with the uniform system of accounts prescribed for water districts by the Controller of the State California. Revenues are recognized when earned and expenses are recognized when a liability is incurred regardless of the timing of related cash flows.

When the Authority has both unrestricted and restricted resources available for Authority purposes, it is the Authority's practice to first expend restricted resources, subsequently utilizing unrestricted resources as needed.

# Use of estimates:

The preparation of financial statements in conformity with accounting principles generally accepted in the United States of America requires management to make estimates and assumptions that affect the reporting of assets and liabilities and revenue and expenses in the financial statements and accompanying notes. Actual results could differ from those estimates.

# Retirement plan:

Employees of the Authority may participate in the 457 deferred compensation plan, and employees with at least one year of service are eligible for the 401(a) employer match program. Maximum annual contributions to the 457 plan are established by the Internal Revenue Service. The employer match by the Authority is 100% of the employee's annual deferred compensation, up to 6% of the employee's annual salary. Subject to eligibility requirements, employees are vested in the 401(a) employer match contribution at 25% per year of employment, whereby they are fully vested at the end of the fourth year of employment. For the years ended 2019 and 2018, the plan expense was \$33,401 and \$31,397, respectively.

# Capital assets and depreciation:

Capital assets are capitalized at cost and updated for additions and retirements during the year. The straight-line method has been used to determine depreciation based on the following estimated useful lives:

	Years
Wells - recovery	39
Canals and related facilities	20-50
Earthwork - recharge	20-50
Pumps - recharge	15-25
Roads and fences	10-50
Equipment	7
Office equipment and furniture	5
Trucks/autos	5

The Authority maintains a capitalization threshold of \$10,000. Maintenance and repairs of capital assets that do not add to the value of the asset or materially extend the asset's life are charged to operations; major improvements are capitalized. Upon retirement, sale or other disposition of capital assets, the cost and accumulated depreciation are eliminated from the accounts, and the gain or loss is included in operations.

# Deposits and investments:

# Cash and cash equivalents

For purposes of reporting cash flows, the Authority considers highly liquid investments (including restricted assets) with an original maturity of three months or less when purchased to be cash equivalents. The Authority utilizes a financial institution to service bonded debt as principal and interest payments come due. The balances in these accounts are presented on the statement of net position as Restricted Assets. Cash and cash equivalents also include cash on hand and amounts deposited with banks and the County of Kern's (the County) investment pool money fund. Investments are reported at fair value, which is based on quoted market prices.

# Cash deposits

The Authority's cash deposits at December 31, 2019 and 2018 were either entirely insured by appropriate federal depository insurance, partially insured up to the federal limit and the remainder collateralized, or fully collateralized with collateral held by the pledging financial institution's trust department or agent in the Authority's name in accordance with provisions of the California Government Code.

	2019			2018				
		Carrying Amount	• •		• •	Bank Balance		
Insured	\$	250,000	\$	250,000	\$	250,000	\$	250,000
Uninsured and collateralized with securities held by the pledging financial								
institution County of Kern's		6,146,403		6,237,969		1,415,655		1,530,877
investment pool		110		110		7,766,583		7,810,116
	\$	6,396,513	\$	6,488,079	\$	9,432,238	\$	9,590,993

The carrying amount and bank balance of the Authority's deposits at December 31, 2019 and 2018 are as follows:

Cash funds deposited with the County of Kern are in a pooled money fund. Funds are pooled with other agencies in the County. Investments are made in accordance with California Government Code Sections 53601 and 53635.

Pooled funds may be invested in: (1) direct obligations of the United States government, the payment of which the full faith and credit of the United States government is pledged, (2) certificates of deposit at savings and loan associations and federally insured banks when secured by acceptable collateral, and (3) savings accounts at savings and loan associations and banks, to the extent fully insured.

# Cash flows

GASB Statement No. 9, "Reporting Cash Flows of Proprietary and Nonexpendable Trust Funds and Governmental Entities That Use Proprietary Fund Accounting" states, for purposes of preparing the statement of cash flows, all transactions not classified as capital and related financing activities or investing activities are classified as operating activities. The adjustments to reconcile operating income (loss) to net cash provided by (used in) operating activities include other income (expense) which consists of nonoperating revenues and expenses.

# Concentration of credit risk:

A significant majority of the credit extended is in the form of accounts receivable to the Participants.

## Accounts receivable:

Trade accounts receivable are stated at the amount management expects to collect from balances outstanding at year end. Consistent with the JPA, the Authority can suspend access to KWB facilities and voting rights after 90 days of nonpayment and foreclose on the Participants' shares and stored water after one year of nonpayment. There were no such delinquent accounts for the 2019 and 2018 calendar years. Accordingly, no allowance for doubtful accounts is required.

## Water banking revenue and assessments:

# Water banking revenue

Water banking revenue, to cover the costs of recharging and recovering water, is recognized upon receipt from the Participants. The amount charged per acre-foot recharged or recovered is set after considering actual cost incurred in the most recent year for recharge and recovery operations. Any revenue collected in excess of actual expenses is refunded to the Participants in the following year. If the amount collected is less than the recharge and recovery expenses incurred by the Authority, the Participants will be billed for their proportionate share of the shortage.

In 1999, the Authority began billing the Participants capital fees for their recharge and recovery use of the facilities. These fees are distributed annually to the Participants based on their ownership shares in the Authority.

## General administrative assessment revenue

General administrative assessment revenue, for general and administrative, general maintenance, and land management expenses, is recognized upon receipt from the Participants. The amount of the assessment is determined by the Board based on the operating budget and the amount of cash that is available. Each Participant pays its proportionate share of the operating assessments based on ownership shares. For each of the years ended 2019 and 2018, the Authority recorded general administrative assessment revenue of \$2,750,000.

# Note 2. Capital Assets

Capital assets consist of land and the accumulated costs to build the basins and roads used for collection and storage of the water; wells used for recovery of the water; canals, pump station, pipelines, pumps, and equipment used for transportation of the water; and office equipment and furniture.

Title transfer of assets from the DWR to the Authority was completed on August 9, 1996. Upon the exchange of water entitlements by the Participants to the DWR, reflected as contribution of capital in the amount of \$27,858,500 by the respective Participants, the Participants received Kern Fan Element lands and 42,830 acre-feet of banked water. The 42,830 acre-feet of water was subsequently transferred to each of the Participants in proportion to their ownership shares in the Authority.

	Assets-At Cost						
	Balance 12/31/18		Additions		ransfers/ tirements	Balance 12/31/19	
Land	\$ 25,916,306	\$	-	\$	(683)	\$ 25,915,623	
Wells-recovery	40,058,113		121,048		(119,189)	40,059,972	
Canals and related facilities Earthwork –	12,899,933		-		-	12,899,933	
recharge	6,086,826		1,128,786		_	7,215,612	
Pumps – recharge	568,841		-		-	568,841	
Roads and fences	971,423		56,940		-	1,028,363	
Equipment	159,754		-		-	159,754	
Office equipment							
and furniture	51,027		-		-	51,027	
Trucks/autos	215,552		78,377		(33,056)	260,873	
Building/structures	206,902		-		-	206,902	
Construction in							
progress	479,649		2,330,559		(479,381)	2,330,827	
	\$ 87,614,326	\$	3,715,710	\$	(632,309)	\$ 90,697,727	
		Accumulated Depreciation					
	Balance					Balance	
	12/31/18		Expense	-	tirements	12/31/19	
Wells-recovery	\$ 14,307,761	\$	1,027,652	\$	(8,404)	\$ 15,327,009	
Canals and related facilities	7,820,052		479,391		-	8,299,443	
Earthwork –							
recharge	1,430,704		129,855		-	1,560,559	
Pumps – recharge	270,257		24,117		-	294,374	
Roads and fences	526 010		60,210			597,129	
	536,919		00,210		-	397,129	
Equipment	10,073		15,352		-	25,425	
Equipment Office equipment					-		
Equipment					-		
Equipment Office equipment	10,073				- - -	25,425	
Equipment Office equipment and furniture	10,073 51,028		15,352		(33,057)	25,425 51,028	

The following is a summary of changes in the Authority's capital assets for the years ended December 31, 2019 and 2018:

	Assets-At Cost							
	Balance 12/31/17		Additions		ransfers/ tirements	Balance 12/31/18		
Land	\$ 23,613,500	\$	2,302,806	\$	-	\$ 25,916,306		
Wells-recovery	35,971,109		4,087,004		-	40,058,113		
Canals and related								
facilities	12,487,266		412,667		-	12,899,933		
Earthwork –								
recharge	4,338,427		1,748,399		-	6,086,826		
Pumps – recharge	568,841		-		-	568,841		
Roads and fences	971,423		-		-	971,423		
Equipment	6,235		153,519		-	159,754		
Office equipment								
and furniture	51,027		-		-	51,027		
Trucks/autos	127,616		117,427		(29,491)	215,552		
Building/structures	-		206,902		-	206,902		
Construction in								
progress	4,475,589		442,824		(4,438,764)	479,649		
	\$ 82,611,033	\$	9,471,548	\$	(4,468,255)	\$ 87,614,326		
	Accumulated Depreciation							
	Balance					Balance		
	12/31/17		Expense	Re	tirements	12/31/18		
Wells-recovery	\$ 13,332,414	\$	975,347	\$	-	\$ 14,307,761		
Canals and related								
facilities	7,354,160		465,892		-	7,820,052		
Earthwork –								
recharge	1,325,161		105,543		-	1,430,704		
Pumps – recharge	246,140		24,117		-	270,257		
Roads and fences	474,761		62,158		-	536,919		
Equipment	6,235		3,838.00		-	10,073		
Office equipment								
and furniture	49,831		1,197		-	51,028		
Builidng/structures	-		6,897		-	6,897		
Trucks/autos	97,760		20,623		(29,491)	88,892		
	\$ 22,886,462	\$	1,665,612	\$	(29,491)	\$ 24,522,583		

## Note 3. Restricted Assets

Restricted assets are cash and cash equivalents whose use is limited by legal requirements.

## **Restricted cash:**

As part of the Authority's 2000 loan agreement with the DWR, the Authority executed a Fiscal Services Agent Agreement with Bank of America to collect monthly deposits for the semi-annual principal and interest payments to DWR. The Authority also agreed to accumulate a Reserve Fund equal to at least two semi-annual payments within the first ten years of the repayment period. In 2015, Bank of America discontinued offering Fiscal Services Agent services for clients. When Zions First National Bank agreed to perform the services, the cash was transferred to accounts at that bank.

As part of the Authority's 2003 Bond Indenture for two series of variable rate demand bonds, the Authority agreed to maintain a debt service reserve of \$1,000,000 with the bond trustee, Zions First National Bank. This reserve was funded as part of the bond closing in November 2003.

In 2019, the DWR loan and the variable rate demand bonds were paid off and terminated. The associated restricted bank accounts were closed as of December 31, 2019. The Union Bank loan does not require a restricted cash account reserve.

The following schedule summarizes the restricted assets at December 31, 2019 and 2018:

	2019		2018
Cash, Wells Fargo Bank - debt retirement	\$	-	\$ 147,577
Cash, Zions First National Bank - debt			
retirement		-	25,300
Cash, Zions First National Bank - reserve fund		-	1,000,000
Cash, Zions First National Bank - debt			
retirement		-	110,137
Cash, Zions First National Bank - reserve		-	 330,936
	\$	_	\$ 1,613,950

# Note 4. Long-Term Debt

# Credit Agreement MUFG Union Bank. N.A.:

In April 2019, the Authority and Union Bank executed a tax-exempt and taxable nonrevolving Line of Credit, the proceeds of which were used for the purposes of retiring existing indebtedness at Wells Fargo Bank, reimbursing the Authority for costs of retiring the DWR loan (noted below), bond redemption and payoff, and financing the expansion of the Authority.

As part of the \$25,000,000 Line of Credit (LOC), Union Bank extended a taxable term loan of \$6,433,000 and a tax-exempt term loan of \$4,288,000. The term loans bear interest at variable rates determined and paid monthly to the lender. The Participants are assessed semi-annually for their proportionate share of the interest due. The term loan interest rate (Cost of Funds Rate) as of December 31, 2019 was 3.67%. Interest expense for the year ended December 31, 2019 was \$296,188. The loan is to be repaid with annual principal payments beginning January 31, 2021, based on a twenty-three year amortization schedule, and is to be repaid in full on March 31, 2026. All of the revenues of the Authority are pledged to secure the payment of principal and interest on this direct borrowing. If the Authority defaults on the term loans, Union Bank may accelerate the payment of the principal or interest. As of December 31, 2019, the Authority has an unused line of credit of \$14,279,000.

The Authority also has a \$5,000,000 revolving LOC with Union Bank as of December 31, 2019; nothing has been drawn on this revolving LOC.

The Authority is required to meet certain loan covenants. At December 31, 2019, the Authority was in compliance with these covenants.

# Loans for Master Plan:

# DWR Proposition 204 Construction Loan

In March 2000, the Authority and the DWR executed a contract for a \$5,000,000 "Groundwater Recharge Construction Loan under the Safe, Clean, Reliable Water Supply Act."

After all conditions were met, the DWR began disbursing the loan commitment to the Authority in 2001. At December 31, 2002, the DWR had advanced the full loan commitment to the Authority. For the years ended December 31, 2019 and 2018, interest expense on the loan principal balance was \$7,235 and \$33,040, respectively.

The interest rate was 2.7% per annum on the unpaid balance, and the DWR billed the Authority's Fiscal Services Agent, Zions First National Bank, for semi-annual principal and interest payments until the principal was repaid. Principal repayment commenced upon completion of the initial project and continued at semi-annual intervals. On April 2, 2019, the DWR loan was paid in full.

## Variable Rate Demand Revenue Bonds - Series "A" and "B"

On November 25, 2003, the Authority issued Series 2003A (tax exempt) and Series 2003B (taxable) variable rate demand revenue bonds, pursuant to an Indenture of Trust dated November 1, 2003 between the Authority and Zions First National Bank, as Trustee. The 2003 Bonds were identified in the Official Statement as:

A. Series 2003A	\$10,800,000 – CUSIP:	492291	AA7
B. Series 2003B	\$16,200,000 – CUSIP:	492291	AB5

The 2003 Bonds were issued to provide funds to (a) prepay in full the principal amount owed by the Authority to Bank of America under the 1999 Loan Agreement; (b) finance certain capital expenditures of the Authority; (c) fund a \$1,000,000 Reserve Fund; (d) fund a deposit to the Interest Fund to pay capitalized interest on the bonds; and (e) pay costs of issuance. The bonds were redeemed and paid off on April 5, 2019.

The Indenture of Trust, executed by the Authority and Zions First National Bank, as Trustee, documented that the Trustee received \$27,870,412 on the date of closing as the aggregate purchase price of the bonds, including \$1,000,000 relating to repayment of the Bank of America loan. The Trustee transferred \$19,000,000 as repayment of the principal for the Bank of America loan, and the remaining proceeds were deposited by the Trustee as follows:

Project Fund	\$ 6,166,332
Reserve Fund	\$ 1,000,000
Costs of Issuance Fund	\$ 704,080
Interest Fund	\$ 1,000,000

The bonds had interest at variable rates determined weekly which was paid semi-annually to the Trustee for the benefit of the bond holders. The Participants were assessed semi-annually for their proportionate share of the interest due to bond holders. Interest expense for the years ended December 31, 2019 and 2018 was \$485,727 and \$390,169, respectively. The interest rate in effect as of December 31, 2018 for Series 2003A (tax exempt) bonds was 1.55%. The interest rate in effect as of December 31, 2018 for Series 2003B (taxable) bonds was 2.40%.

On July 27, 2005, the Authority entered into an Interest Rate Master Agreement with Wells Fargo Bank, N.A. which established a fixed interest rate swap on the outstanding balance of the Series 2003A and Series 2003B bonds through July 1, 2023 at 3.86% and 4.75%, respectively. These rates were used to calculate the interest rate swap, net in the "Summary of long-term debt" schedule of this note. Also, see Note 5 regarding derivatives.

Equal portions of the bonds were subject to mandatory redemption annually, on July 1, until they would reach maturity in 2028. The bonds were selected by lot and were redeemed by Authority revenues at a redemption price equal to the principal amount to be redeemed. The annual redemption amount for Series 2003A (tax exempt) and Series 2003B (taxable) bonds was \$432,000 and \$648,000, respectively.

While the bonds were outstanding, the Authority was required, with certain exceptions, to maintain a Letter of Credit to provide security and/or liquidity. A Wells Fargo Letter of Credit was issued for \$27,434,959. The Letter of Credit was automatically extended every year on November 1 unless notice was given by Wells Fargo Bank to the contrary. The Authority was required to meet certain loan covenants. As of December 31, 2019, the Series 2003A and 2003B revenue bonds had been redeemed and paid in full and the associated swap agreements were paid in full and terminated.

## Summary of long-term liabilities:

The following summarizes long-term liabilities transactions for the years ended December 31, 2019 and 2018:

	Payable 12/31/18	Additions	Deletions	Payable 12/31/19	Amount Due Within One Year
Direct Borrowings:	¢ 1.070.424	¢	¢ (1.070.424)	¢	¢
Loan, DWR	\$ 1,078,434	\$ -	\$ (1,078,434)	\$ -	\$ -
LOC, Union Bank	-	10,721,000	-	10,721,000	-
	1,078,434	10,721,000	(1,078,434)	10,721,000	-
Bond principal	10,800,000	-	(10,800,000)	-	-
Fair value of interest rate swap	371,834	-	(371,834)	-	-
	\$ 12,250,268	\$ 10,721,000	\$ (12,250,268)	\$ 10,721,000	\$ -

	Payable 12/31/17	Ada	litions		Deletions	Payable 12/31/18	Amount Due Within One Year
Direct Borrowings: Loan, DWR	\$ 1,368,419	\$	-	\$	(289,985)	\$ 1,078,434	\$ 297,796
Bond principal Fair value of interest rate swap	11,880,000 610,393		-	_	(1,080,000) (238,559)	10,800,000 371,834	1,080,000
	\$ 13,858,812	\$	-	\$	(1,608,544)	\$ 12,250,268	\$ 1,377,796

Annual payment requirements for all debt that is outstanding as of December 31, 2019 are as follows:

Years Ending December 31,	Pr	Principal		Interest
2020	\$	-	\$	393,461
2021		466,130		377,779
2022		466,130		360,672
2023		466,130		343,565
2024		466,130		326,458
2025-2026		8,856,480		383,482
	\$	10,721,000	\$	2,185,417

#### Note 5. Derivatives

The Authority accounted for derivatives under GASB Statement No. 53. The objectives and terms of the Authority's hedging derivative instruments outstanding at December 31, 2018 are listed below:

Type	Objective	Notional Amount	Effective Date	Maturity Date	Terms	Fair Value
Pay-fixed interest rate swap	Hedge of changes in interest rates of the Series 2003A Bonds	\$ 2,700,000	8/1/2005	7/1/2023	Pay 3.86%, receive BMA	\$ (140,172)
Pay-fixed interest rate swap	Hedge of changes in interest rates of the Series 2003B Bonds	\$ 4,050,000	8/1/2005	7/1/2023	Pay 4.75%, receive LIBOR	(231,662)
						\$ (371,834)

The fair values of the interest rate swaps were estimated using the zero-coupon method. This method calculates the future net settlement payments required by the swap, assuming that the current forward rates implied by the yield curve correctly anticipate future spot interest rates. These payments are then discounted using the spot rates implied by the current yield curve for hypothetical zero-coupon bonds due on the date of each future net settlement on the swaps. The above swaps were classified as deferred outflows of resources on the Statements of Net Position. The total change in fair value for the years ended December 31, 2019 and 2018 was \$(371,834) and \$(238,559), respectively, and the balances at December 31, 2019 and 2018 were \$-0- and \$371,834, respectively. As disclosed previously, the swap agreement was terminated in April 2019.

#### Risks:

*Credit Risk* - Credit risk is the risk that Wells Fargo Bank cannot fulfill the terms and obligations specified in the swap agreements. Because the swaps had a negative fair value, the Authority did not have exposure related to credit risk on its swaps with Wells Fargo Bank. However, the Authority would have had exposure related to credit risk in the amount of the swaps' positive fair value if interest rates increased to cause the fair value of the swaps to become positive. The credit ratings of Wells Fargo Bank were A+ and Aa2 by Standard and Poor's and Moody's Investors Service, respectively.

*Basis Risk* - The Authority was exposed to basis risk on its pay-fixed interest rate swaps because the variable rate payments received were based on an index other than the interest rates the Authority paid on its Series 2003A and 2003B revenue bonds. As of December 31, 2018, the weighted average interest rate on the Authority's hedged variable rate bonds was 1.67% and 2.43%, respectively, while the Bond Market Association (BMA) rate was 1.55% and the London Interbank Offered Rate (LIBOR) was 2.40%.

*Market Access Risk* - The Authority did not issue variable rate debt to coincide with the Wells Fargo fair value interest swap.

Rollover Risk - The Authority was not exposed to rollover risk.

*Foreign Currency Risk* - All derivatives were denominated in U.S. dollars and therefore, the Authority was not exposed to foreign currency risk.

*Termination Risk* - Neither party could terminate the transaction prior to its maturity date, unless the Authority or Wells Fargo Bank failed to make any payment when due or otherwise failed to perform any of its obligations with respect to the swap agreement. The non-defaulting party could terminate the swap agreement. If at the time of termination, a derivative instrument was in a liability position, the Authority would be liable to Wells Fargo Bank for a payment equal to the liability, plus interest. As of December 31, 2019, the Series 2003A and 2003B revenue bonds had been redeemed and paid off. The associated swap agreements were terminated and the Authority paid termination fees of \$374,900.

#### Note 6. Self-Insurance

The Authority is a member of the Association of California Water Agencies, Joint Powers Insurance Authority (JPIA). JPIA is a group of California Water Districts who have pooled funds to provide self-insurance coverage as follows:

	Limits per Occurrence						
Type of Coverage	rage Self-Insurance			Excess Insurance			
General, automobile							
and public officials liability	\$	5,000,000	\$	50,000,000			
Buildings, fixed equipment,							
personal property and	\$	100,000	\$	500,000,000			
licensed vehicles							
Fidelity coverage	\$	100,000	\$	-			
Workers' compensation	\$	2,000,000	\$	2,000,000			
Buildings, fixed equipment, personal property and licensed vehicles Fidelity coverage	\$ \$	100,000 100,000	\$ \$	500,000,000			

The Authority is in a group that has a \$2,500 retention level (deductible) per occurrence for property damage due to theft and natural causes. Property includes buildings, personal property, fixed equipment, mobile equipment, licensed vehicles, and turbine generators and transformers. For mechanical damages to turbines, generators and transformers, the deductible ranges from \$25,000 to \$50,000. For fidelity coverage, the deductible is \$1,000. Claims over the retention levels are insured by the group up to the self-insurance limits (see above) and by policies purchased by JPIA from the Lloyd's of London/Brit-Scion Insurance Company, Great American Insurance Company/Markel Global, Great American E&S Insurance Company, Safety National Casualty Corporation, Hallmark Specialty Insurance Company, General Security Indemnity Company of Arizona, and Everest Reinsurance Company for the excess.

JPIA bills the Authority a deposit premium at the beginning of each policy year, which is placed in a reserve fund to cover the self-insurance portion of any claim. Settlements and/or expenses related to claims during the year are charged against the reserve. If the balance of the reserve at the end of the year is deemed too low in relation to the amount of outstanding claims, the Authority is retrospectively billed for additional premiums. When the claims are fully settled, any amounts remaining in the reserve are refunded to the Authority.

## Note 7. Commitments

#### Leases:

The Authority leases office space under an agreement that expires in 2023. Total rent expense for the years ended December 31, 2019 and 2018 was \$62,698 and \$75,001, respectively.

Future minimum lease payments are as follows:

Years Ending December 31,	
2020	65,413
2021	67,366
2022	69,319
2023	58,037
	\$ 260,135

# Note 8. Contingent Liabilities

## **Covered Species Viability Fund:**

On October 2, 1997, the Authority received a 75-year Federal Fish and Wildlife Permit, the purpose of which is to authorize incidental "take" of endangered species subject to the terms and conditions of the Kern Water Bank Authority Habitat Conservation Plan/Natural Community Conservation Plan (KWBA HCP/NCCP) and the California Endangered Species Act Management Authorization, also executed on October 2, 1997. In accordance with the Implementation Agreement (IA) of the KWBA HCP/NCCP, in 1997 the Authority established the KWBA Covered Species Viability Fund (Viability Fund) with the Treasurer of Kern County for \$50,000. The Wildlife Agencies may draw up to \$10,000 per year, not to exceed \$75,000, from this account to fund preservation of covered species not undertaken by the Authority. If necessary, on January 1 of each year during the term of the KWBA HCP/NCCP, the Authority will deposit up to \$10,000 to restore this fund to \$50,000, however, the Authority is not obligated to make additional deposits above a cumulative contribution of \$75,000. As of December 31, 2019, the Wildlife Agencies had made no withdrawals from this fund and no additional principal had been deposited by the Authority. Interest earned on the required \$50,000 principal may be withdrawn by the Authority annually. No withdrawals were made during the years ended December 31, 2019 or 2018. In 2019 and 2018, interest earned was \$943 and \$804, respectively.

#### Financial guarantees:

The KWBA HCP/NCCP is designed to achieve both water conservation and environmental objectives, including protection of the sensitive habitat. In addition to the agreement with the United States Fish and Wildlife Service and the California Department of Fish and Game (Wildlife Agencies), and in accordance with the KWBA HCP/NCCP and IA, the Authority executed financial guarantees with the Wildlife Agencies in 1997. The purpose of the guarantees is to ensure the Authority's performance of mutually agreed upon covenants, conditions, and obligations. The guarantees include two promissory notes with principal amounts of \$200,000 and \$300,000 which are secured by Deeds of Trust and Subordination Agreements.

The \$200,000 Ongoing Management Note requires the Authority to pay principal and interest on demand if the Authority violates any provision of the KWBA HCP/NCCP or IA while the 75-year permit is in effect.

The \$300,000 Permanent Management Note requires the Authority to pay principal and interest if the Wildlife Agencies choose to call the note after the 75-year permit terminates, or following revocation of the permit, or following the Authority's relinquishment of the permit, whichever occurs first

#### Litigation:

The Authority was involved in the mediation phase process regarding litigation involving the propriety of a series of amendments to the contracts between the State Water Project contractors and the DWR in 1995. In 2003, the trial court (the Court) approved a settlement agreement which, among other things, confirms that the Authority will continue to own and control the Kern Water Bank. Pursuant to the settlement, the Plaintiffs agreed to dismiss the validation cause of action without prejudice and to not re-file it if conditions of the settlement agreement were fulfilled. A new Environmental Impact Report (EIR) was finalized in May 2010 by the DWR. Litigation challenging the new EIR and amendments was filed. The first phase of that litigation, again challenging the propriety of the contract amendments and transfer of the Kern Fan Element lands to the Kern County Water Agency (which was in turn transferred to the Authority), was dismissed by the Court on January 25, 2013 for not being timely filed. The second phase was regarding the adequacy of the EIR and on March 5, 2014, the Court rejected all Plaintiff's claims that the new EIR was deficient, except as to a claim that the EIR was deficient in not adequately evaluating future impacts of operation of the Kern Water Bank on groundwater. On September 5, 2014, the Court held a hearing on the remedy for the deficient EIR. On October 2, 2014, the Court issued its ruling and subsequently issued a writ of mandate (2014 Writ) confirming that DWR would prepare a Revised EIR to address the groundwater issues and that the Kern Water Bank could continue to operate pursuant to an interim operating plan that was developed by the Authority and neighboring districts that were Plaintiffs in the action. Certain of the Plaintiffs appealed the Court decision. The Authority and others filed a protective cross-appeal. The appeals were fully briefed. In September 2016, DWR certified a Revised EIR and filed its return to the 2014 Writ. On October 21, 2016, Plaintiffs filed a new lawsuit against DWR challenging the Revised EIR. On February 10, 2017, the Court issued an order for briefing and a joint hearing on August 18, 2017, to resolve all issues raised by the Plaintiffs concerning the adequacy of the Revised EIR and any objections to the Court discharging the 2014 Writ. After considering the parties' briefs and arguments at the August 18, 2017 hearing on the merits, the Court issued a ruling denying the Center for Food Safety (CFS) petition in its entirety, and subsequently discharged the writ of mandate and issued judgment in favor of DWR and the real parties in interest including the Authority and its member entities. Near the end of 2017, certain Plaintiffs filed an appeal of the judgment.

No party filed a cross-appeal. In early 2018, DWR filed a motion to consolidate the Central Delta 1 and appeals and cross-appeal, which Plaintiffs/Appellants opposed. The Authority joined in support of the motion to consolidate. The motion to consolidate was granted, consolidating the appeals for purposes of oral argument and decision only. All appeals have been fully briefed. Oral argument has not yet been scheduled by the Court of Appeal.

On January 14, 2019, Buena Vista Water Storage District filed a Petition for Writ of Mandate against the Authority and its member entities, challenging the Authority's final EIR for its Conservation and Storage Project relating to its application to appropriate Kern River water. The member entities have been dismissed. The case was transferred from Kern County Superior Court to Ventura County Superior Court on April 15, 2019. The administrative record has been prepared by the Authority and the matter is fully briefed and awaiting a California Environmental Quality Act (CEQA) merits hearing. The CEQA merits hearing is currently scheduled for April 29, 2020. However, due to the COVID-19 impact on the courts, it is expected that the hearing will be rescheduled for some later date. Because the ultimate outcome of the litigation and the impact on the Authority are unknown at this time, no specific reserve for any potential liability has been recorded.

#### Note 9. Fair Value of Financial Instruments

The Authority categorizes its fair value measurements within the fair value hierarchy established by generally accepted accounting principles. Fair value is the price that would be received to sell an asset or paid to transfer a liability in an orderly transaction between market participants at the measurement date. The hierarchy is based on the valuation inputs used to measure the fair value of the assets. Level 1 inputs are quoted prices in active markets for identical assets or liabilities; Level 2 inputs are quoted market prices for similar assets or liabilities, quoted market prices in markets that are not active, or other inputs that are observable or can be corroborated by observable market data of substantially the full term of the assets or liabilities; Level 3 inputs are significant unobservable inputs for assets or liabilities. The Authority's recurring fair value measurements as of December 31, 2018 consisted of its interest rate swaps which were estimated using the zero-coupon method with observable inputs (Level 2). As of December 31, 2019, the interest rate swaps had been terminated.

#### Note 10. Kern Integrated Regional Water Management Implementation Grant

In 2014, the Kern Integrated Regional Water Management project proposal received final approval by the DWR. The Authority's portion of the project had an estimated cost of \$3 million. The Authority requested \$2,311,458 in grant funding and provided a 25% match of \$770,572. The Authority was the lead agency with the DWR on the project. During the year ended December 31, 2018, \$569,731 of grant funds were approved by the DWR and were received by the Authority in 2018, including the project retention, which closed out the grant for the Authority's project.

#### Note 11. Subsequent Events

The date to which events occurring after December 31, 2019 have been evaluated for possible adjustments to the financial statements or disclosures is April 24, 2020, which is the date that the financial statements were available to be issued. On March 11, 2020, the World Health Organization declared the outbreak of a coronavirus (COVID-19) pandemic. As a result of the spread of the COVID-19, economic uncertainties have arisen which are likely to negatively impact the changes in net position. Other financial impacts could occur, though such potential impacts are unknown at this time.

Supplementary Information

# Kern Water Bank Authority


# Schedules of Revenues For the Years Ended December 31, 2019 and 2018

	2019	2018
Operating revenues:		
Recharge/recovery revenues:		
Water banking O & M	\$ 1,576,924	\$ 496,630
Water banking capital use fees	1,324,480	861,317
Energy fees	689,655	3,367,327
Third party conveyance	468,762	87,045
	4,059,821	4,812,319
Other operating revenues:		
Assessments - general and administrative	2,750,000	2,750,000
Cattle and sheep grazing	44,102	41,564
Easements	58,145	26,574
Conservation credits	1,660,000	140,000
Loan principal charges received from Participants	-	1,369,985
	4,512,247	4,328,123
Total operating revenues	8,572,068	9,140,442
Participant refunds:		
Participant refund	(2,257,399)	(2,029,990)
Net operating revenues	6,314,669	7,110,452
Nonoperating revenues:		
Grant revenue	-	569,731
Loan interest charges received from Participants	209,495	36,506
Line of credit bond fees from Participants	-	339,480
Interest income	78,927	184,571
Other nonoperating income	15,519	32,415
Total nonoperating revenues	303,941	1,162,703
Total revenues	\$ 6,618,610	\$ 8,273,155

# Kern Water Bank Authority

# Schedules of Expenses For the Years Ended December 31, 2019 and 2018

	 2019	 2018
Operating expenses:		
General and administrative	\$ 1,396,592	\$ 1,467,038
Depreciation	1,814,892	1,665,612
Operating and maintenance - Participants	1,824,368	2,782,327
Operating and maintenance - general	 1,597,936	 1,312,375
Total operating expenses	 6,633,788	 7,227,352
Nonoperating expenses:		
Interest expense	789,153	423,210
Loss on asset disposals	110,785	-
Finance charges	 21,722	 167,899
Total nonoperating expenses	 921,660	 591,109
Total expenses	\$ 7,555,448	\$ 7,818,461



BAKERSFIELD OFFICE (MAIN OFFICE)

4200 TRUXTUN AVENUE SUITE 300 BAKERSFIELD, CA 93309 TEL 661.324.4971 FAX 661.324.4997 EMAIL info@bacpas.com

#### FRESNO OFFICE

10 RIVER PARK PLACE EAST SUITE 208 FRESNO, CA 93720 TEL 559.476.3592

#### **STOCKTON OFFICE**

1919 GRAND CANAL BLVD SUITE C6 STOCKTON, CA 95207 TEL 888.565.1040

WWW.BACPAS.COM

REGISTERED with the Public Company Accounting Oversight Board and MEMBER of the American Institute of Certified Public Accountants

# BROWN ARMSTRONG

Certified Public Accountants

#### INDEPENDENT AUDITOR'S REPORT ON INTERNAL CONTROL OVER FINANCIAL REPORTING AND ON COMPLIANCE AND OTHER MATTERS BASED ON AN AUDIT OF THE BASIC FINANCIAL STATEMENTS PERFORMED IN ACCORDANCE WITH GOVERNMENT AUDITING STANDARDS

Board of Directors Kern Water Bank Authority Bakersfield, California

We have audited, in accordance with the auditing standards generally accepted in the United States of America and the standards applicable to financial audits contained in *Government Auditing Standards* issued by the Comptroller General of the United States, the financial statements of the Kern Water Bank Authority (the Authority) as of and for the fiscal year ended December 31, 2019, and the related notes to the financial statements, which collectively comprise of the Authority's basic financial statements, and have issued our report thereon dated April 24, 2020.

#### **Internal Control Over Financial Reporting**

In planning and performing our audit of the basic financial statements, we considered the Authority's internal control over financial reporting (internal control) to determine the audit procedures that are appropriate in the circumstances for the purpose of expressing our opinion on the basic financial statements, but not for the purpose of expressing an opinion on the effectiveness of the Authority's internal control. Accordingly, we do not express an opinion on the effectiveness of the Authority's internal control.

A *deficiency in internal control* exists when the design or operation of a control does not allow management or employees, in the normal course of performing their assigned functions, to prevent, or detect and correct, misstatements on a timely basis. A *material weakness* is a deficiency, or a combination of deficiencies, in internal control, such that there is a reasonable possibility that a material misstatement of the Authority's basic financial statements will not be prevented, or detected and corrected, on a timely basis. A *significant deficiency* is a deficiency, or a combination of deficiencies, in internal control that is less severe than a material weakness, yet important enough to merit attention by those charged with governance.

Our consideration of internal control was for the limited purpose described in the first paragraph of this section and was not designed to identify all deficiencies in internal control that might be material weaknesses or significant deficiencies. Given these limitations, during our audit we did not identify any deficiencies in internal control that we consider to be material weaknesses. However, material weaknesses may exist that have not been identified.

#### **Compliance and Other Matters**

As part of obtaining reasonable assurance about whether the Authority's basic financial statements are free of material misstatement, we performed tests of its compliance with certain provisions of laws, regulations, contracts, and grant agreements, noncompliance with which could have a direct and material effect on the determination of basic financial statement amounts. However, providing an opinion on compliance with those provisions was not an objective of our audit and, accordingly, we do not express such an opinion. The results of our tests disclosed no instances of noncompliance or other matters that are required to be reported under *Government Auditing Standards*.

#### Purpose of this Report

The purpose of this report is solely to describe the scope of our testing of internal control and compliance and the results of that testing, and not to provide an opinion on the effectiveness of the Authority's internal control or on compliance. This report is an integral part of an audit performed in accordance with *Government Auditing Standards* in considering the Authority's internal control and compliance. Accordingly, this communication is not suitable for any other purpose.

> BROWN ARMSTRONG ACCOUNTANCY CORPORATION

Brown Armstrong Accountancy Corporation

Bakersfield, California April 24, 2020